



COIMISIÚN LÁIMHSCRÍBHINNÍ NA HÉIREANN IRISH MANUSCRIPTS COMMISSION

# THE

# CIVIL SURVEY A.D. 1654-1656

# VOL. VIII COUNTY OF KILDARE

Prepared for Publication with Introductory Notes and Appenaices

BY ROBERT C. SIMINGTON



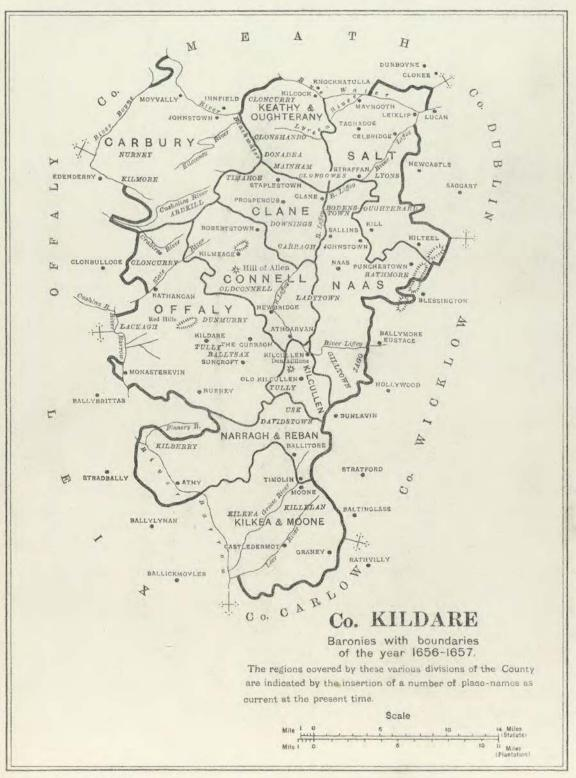
DUBLIN STATIONERY OFFICE

1952

To be purchased directly from GOVERNMENT PUBLICATIONS SALE OFFICE, G.P.O. ARCADE, DUBLIN or through any bookseller

NUT AND MADE AND A DATE OF THE AND A DATE OF THE AND A DATE OF THE ADDRESS OF THE

Price : £2 10s. 0d.



Ordnance Survey Office 1951.



# INTRODUCTION The Civil Survey

THE immediate circumstances leading to the taking of the Civil Survey (1654-6) were the statutory commitments of successive Parliaments, in England, in respect of advances of money, by way of adventure, and of the arrears of pay due by the Commonwealth Government to its own officers and soldiers. These obligations were to be satisfied in allotments of Irish land and, as a preliminary measure of enquiry, a survey of the country, founded upon the authentic information of the old inhabitants was directed to be made. The barony was selected as the territorial basis of the survey, as it was to be the ultimate area in which the allotments to the interests concerned were to lie. The extensive information required was of a geographical, proprietorial and economic nature and, for this purpose, the most able of the residents were to be constituted juries. These were to be empanelled by local commissioners appointed under commission.<sup>1</sup>

In more than one of the commissions authorizing the survey, and directing the procedure to be followed, the survey to be made was distinctly named the Civil Survey. It was to be made under the jurisdiction of special courts called Courts of Survey. These Courts were to determine and record the possessions of the proprietors of lands and the tenures and titles of their respective estates. For this purpose, power was given to summon, and examine upon oath, such persons as might be considered competent to assist in the discovery of the facts ; and further, to demand the production of such evidence of title as was considered necessary. Here, an analogy may be found to those courts which take cognizance of questions of fact only, arising between man and man in his civil capacity. Allowing that the Survey was made under the Civil Authorities, and also, that it was made by the people, or their most knowledgeable men, it is suggested that the Civil Survey was so called because it would be essentially a testified record of the facts concerning the possessions of the subjects, the citizens, and declared to on oath before courts appointed to ascertain such facts.

The Civil Survey was begun in June, 1654, and commissions continued to be issued during 1655 and 1656. Through the zeal and industry of the late W. H. Hardinge, Esq., M.R.I.A., its territorial extent, the names of the commissioners, and the dates of their commissions can be ascertained.<sup>2</sup> As to the extent of the Civil Survey, it comprehended the whole of Leinster, the whole of Ulster, with the exception of the barony of Farney, in the county of Monaghan; the whole of Munster, with the exception of Clare; in Connacht, only the county of Leitrim was surveyed. This represented in all a Civil Survey of twenty-seven counties. For the remaining five, the earlier survey, called Strafford's survey, was available. According to the Book of Distribution, the Gross Survey—the Survey immediately preceding the Civil Survey, was utilised for the barony of Farney.

What has survived of the Civil Survey extends to parts of three provinces, namely, for Munster—Tipperary, Limerick, Waterford, the barony of Muskerry, Co. Cork and part of one barony in Kerry; for Leinster—Dublin (except New Castle and Upper

<sup>&</sup>lt;sup>1</sup>See specimen of Commission and Instructions, p. XXXI

<sup>&</sup>lt;sup>2</sup> See Mr. Hardinge's Memoir on Manuscript, Mapped and other Surveys (1640 to 1688), vol. XXIV., Trans. R.I.A.

Cross), Kildare (except Ophaley), Meath, Wexford (except Forth) and the city of Kilkenny; for Ulster-Donegal, Londonderry and Tyrone.

From this survival of the Civil Survey, and from the Commission and Instructions which have been preserved, the functions of the commissioners, the duties of the juries, and the method of exhibiting their survey may be learned.

The functions of the Commissioners included the holding of Courts of Survey, and in having their ascertained particulars engrossed in one or more books, each barony by itself. These engrossments were to be returned, attested under the hands of three or more of the Commissioners, to the Surveyor-General and a duplicate, in like manner, fairly engrossed, attested and sealed up to the Registrar for Forfeited Lands. It appears from the list of the Commissioners for each county, that the same set operated in several counties. Thus, in Ulster, the identical Commissioners were appointed for Antrim, Armagh and Down, and likewise another similar set for Derry, Donegal and Tyrone. In the south and east the same Commissioners were appointed for Waterford and Queen's County ; and again the one set for King's County and Longford.

Before the Civil Survey was begun, it was recommended that the Commissioners to be appointed should be the Commissioners of Revenue "upon the place" or "other able and knowing men in the countrey." The names, which have been preserved, can be identified with the family names associated with the landed settlements in Ireland, for a period considerably more than fifty years prior to the Survey. In the north, particularly, the Commissioners would appear to have been proprietors of land. From time to time, new Commissioners were appointed, as the attestations to the Survey, which has survived, show. Mr. Hardinge's list is that of the original Commissioners.

The duties of the local juries were of the widest and most responsible nature. They were to be given "in charge to inquire and find out all and every the particulars " required to be ascertained. They were, when necessary, "to view and tread the meets and bounds of the premises, and to forme all such other matters and things as are perfectly inquirable in courts of survey . . ." These juries were composed as was indeed attested "of "the most able and ancient Inhabitants of the country." Their names have survived for all the baronies of two counties—Tipperary and Limerick. It is possible to identify some of these jurors as proprietors, and it would not be an unreasonable conjecture to assume, in most cases, that they were relatives of proprietors—brothers or elder sons. The juries for corporate towns appear to have been composed of the mayor, aldermen and burgesses, together with representatives of the professional and business interests. Additional jurors were added as assistants by special order. The name of the clerk appointed by two of the Limerick juries is given at the end of the lists of jurors for the barony of Pobblebrien and of the Liberties of Limerick.

Distinct juries were appointed for each barony and were selected as stated for their special knowledge of the territories within which they resided. The number comprising each jury varied. In Limerick they ranged from twenty-four to fortyfive for each barony; in Tipperary, from ten to twenty-three. For the distinct

surveys to be made of Crown and Church lands the same jurors, in the latter county, were appointed.

The survey of each barony opens with a description of its meares and bounds. and, frequently, with an exposition of the nature of its soil. Its content according to the old land measure is set down, and the description concludes with an account of the parishes, manors and castles within the barony.<sup>1</sup> The boundaries of the parish follow, and at the end of each description, or elsewhere throughout the texts of the various counties, there is usually a statement as to the value of the tithes. The lands comprising the parish, their owners, estimated area, what was profitable and unprofitable, and the respective valuations are then set out in tabular form, intersected by further descriptive particulars relating to the tenures or titles under which each denomination was held. Here the ancestral tenures of the Gael, and the Norman, existing either in 1640 or 1641, are exhibited and recorded, as well as titles "by patent from the Crowne."

Instances of the former will be found in the barony of Ikerrin within the text of volume one. There, the whole parish of Killea is shown to have been individually and "movetively" distributed between numerous proprietors "all descended out of the house of O'Magher whose title they clayme (viz.) by fee from their ancestors." It is recorded of each that he was the proprietor of the fractional proportion specified by descent from his ancestors. These inherited divisions, the meares of which could "by no way be set forth distinctly" represented, doubtless, the shares to which the proprietors were entitled, individually, in the productivity of the soil. Whether the division was in pursuance of a Brehon decree, or family arrangement, is not recorded. But there is extant for certain lands in the neighbouring barony of Lower Ormond a copy of a Brehon judgment, dated 8th October, 1584, regulating the tenures thereof, and which directs "an honest, equal, brotherly division with each other according to the custom of their ancestors."2

In addition to the tenures, the description of the lands includes an account of their amenities. The area under timber, its distance from the nearest port, the presence of mills, and the varying succulence of rivers and streams, according to the season of the year, are amongst the particulars recorded<sup>a</sup> in this section of the Civil Survey. And so, until every parish in the barony was completed.

Thus emerged the "old inhabitants" survey of their country, of its place-names, rendered phonetically into English of the time, of its ancient tenures, of its land measures and territorial divisions. It extended far beyond the discovery of forfeited lands, Crown lands, Church lands, the lands of the English and of Protestant lands, their owners and estimated areas. It revealed and preserved the memory of the ancient bounds, place-names, and antiquities of three provinces. It comprehended the detection of the wealth and valuation of the country in every form under and above the surface of the land. The Civil Survey is not limited to defining the boundaries of forfeited lands; it records the boundaries of baronies " and the course that

<sup>&</sup>lt;sup>1</sup> The descriptive contents are fuller for some areas, particularly Tipperary, than others. The description

of the rivers passing through, or by, the barony is a feature of the Limerick and other texts. <sup>2</sup> 29th Report Deputy Keeper Public Records, Ireland (1897). The judgment was transcribed and rendered into English by Mr. M. J. McEnery, M.R.I.A.

<sup>&</sup>lt;sup>3</sup> Notably for the southern counties.

the said meets and bounds doe runne." It gives independent dealings with lands, transfers by sale, bequests by testament, mortgages, and marriage settlements. It is a description of the physical features of the land from the highest to the lowest denominations—a geography of its mountains, its high roads, its rivers and streamlets, and simultaneously a record of the ownership and title to the lands which these natural boundaries surrounded or divided.

The purpose of the survey has been stated by Mr. Hardinge : "Many persons are under an impression that the Civil Survey was designed as the basis of the satisfactions afterwards made to the soldiers for arrears of pay due to them, and that it was rejected by the Government in consequence of complaints of its inaccuracy. Such an impression is altogether erroneous. This survey was not designed for the purpose assumed. It was a preliminary work, essential to the discovery and description in a legitimate and solemn manner of the forfeited lands, and from which lists technically called 'terriers' were afterwards supplied to the several surveyors for their admeasurement and mapping.

"It was by these maps, and their index sheets, when approved by the Surveyor-General, and sanctioned by Government, and not by the Civil Survey, that the land satisfactions were made to the soldiers and adventurers, as well as to the other interests afterwards let in by the Acts of Settlement and Explanation."

In the indexing of each barony, a uniform method was adopted throughout. The proprietors were distinguished by separate indexes, that of the English usually coming first, and the Irish next. An index of the lands followed these<sup>1</sup>, and then an index of "Observations."<sup>2</sup> The place-names, however, in the barony and parish descriptions were not indexed; nor were the personal names referred to in the descriptive particulars relating to the title to lands by descent, through patent or conveyance. A full index will be forthcoming with the complete publication of the text for each county.

The pagination, in one respect, was also uniform. Each page was numbered at the top of the right-hand corner, and the index was based on this pagination. In some baronies, however, there is recorded a second pagination, on alternate pages. It occurs either at the bottom or side of the page, and suggests a reference to the folios in which the first entries may have been made.

As directed, a number of the Commissioners, usually three, attested or certified the survey of each barony. Their names appear at the end, appended to statements certifying how and when the Survey was made. A statement as to the holding of the Courts of Survey, followed by the names of the jurors, precedes the description of each barony n Tipperary. The names of the Limerick jurors, "sworn and empanelled to enquire and return an exact Survey" appear after those of the Commissioners at the end of the baronies. The jurors for County Dublin are described as "the most knowing and sufficient men," though their names are not returned. The jurors for Waterford though not specified, are described as "the most able and ancient inhabitants of the country." The northern Commissioners certified that the Survey was taken by them, and recorded the date.

<sup>&</sup>lt;sup>1</sup> As this index was not furnished by the text for the northern counties one has been prepared specially and appears as an Appendix to Volume III.

<sup>&</sup>lt;sup>2</sup> This is not forthcoming for the Limerick, Waterford and Dublin texts.

When completed, as already indicated, the Civil Survey was to be forwarded to the Surveyor-General, and a duplicate sent to the Registrar for Forfeited Lands. The former set, according to Mr. Hardinge, unquestionably reached its destination. He refers to the statement of Surveyor-General Stone that it was consumed in the fire of 1711. "This statement implies," says Mr. Hardinge, " that the set was complete, and in this office when the fire occurred, but the statement is inaccurate. A large portion of the set had been removed from the Surveyor-General's office . . . before the close of the year 1667-and was not afterwards restored." He then refers to the discovery, in 1817, by the Irish Record Commissioners, of eighty-four "original Civil Survey Barony Books" in the library of Viscount Headfort at Kells, County Meath.

The subsequent history of these books is related in the Statement (see page xxxvii) of Mr. M. J. McEnery, M.R.I.A., Deputy Keeper of Records, and Keeper of State Papers, 1914-1921. Acquired by the Commissioners of Woods, Forests and Land Revenues, they were deposited in the Ouit Rent Office, and ultimately transferred to the Public Record Office. Mr. McEnery points out the importance of this addition to the latter office, where it was available for public inspection. Copies of the volumes were then supplied by the Record Office to the Ouit Rent Office. A separate statement shows the counties and baronies which these represent (see page xxxviii). With other documents from the Ouit Rent Office collection these copies have now been lodged in the Public Record Office.

As to the duplicate set of Civil Survey barony books, destined for the office of the Registrar of Forfeited Lands, Mr. Hardinge says : "The set of barony books, which must be presumed to have reached the office of Registrar of Forfeitures, should have been transferred to the Auditor-General, as the other records of that office were, under the 60th section of the Instructions annexed to the Act of Settlement, about the year 1678 ; but there exists no evidence whatever from which to infer such a transfer ; and I am of opinion that this set of barony books were appropriated antecedently to that year by some person officially, or otherwise, closely connected with the Office of Registrar of Forfeitures; and that at this moment they are reposing in some private library . . . . "

The hope expressed in 1862 by Mr. Hardinge, that the publication of his Memoir, on the Manuscript and other Surveys of Ireland, would evoke inquiry, especially in England, may now be renewed.

The legal framework within which the Civil Survey was begun and completed will now be referred to briefly.

The source of authority for the taking of the Civil Survey, resides in that code of English Acts and Ordinances-passed between the years 1642 and 1653-contemporaneous with the wars begun in Ireland towards the close of 1641. A survey of forfeited lands was contemplated from the outset, and the opening Act of the code prescribed the measure to be taken when the English Parliament should declare the existence of conditions which would permit of the survey being made.<sup>1</sup> By an Act passed in August, 1652, it was declared that a position had been reached when a settlement of the Irish nation might be effected.<sup>2</sup> " Early in 1653, when the Commis-

<sup>&</sup>lt;sup>1</sup> Scobel : Acts and Ordinances : 17 Chas. I. c. 34, pp. 26-31. <sup>2</sup> "An Act for the Setling of Ireland," Acts and Ordinances of the Interregnum, Firth and Rait pp. 598-603.

sioners of the Parliament of England, for the affairs of Ireland, felt themselves in a condition to proceed with a survey of the forfeited lands, they had, as a necessary preliminary, to decide upon the manner of its execution. The ancient modes known in law were two :-- 1st, by inquisition out of the Chancery or Exchequer, after the precedents of the surveys of the Desmond forfeitures : 2nd, by commission under the great seal, after the precedent set by James I. in the survey of the six escheated counties. The latter mode was adopted."1 On the 22nd June, 1653, a Commission, with Instructions, under the Great Seal of England<sup>2</sup> was addressed to Charles Fleetwood, Esg., Lieutenant-General of the Army in Ireland, Edmund Ludlow, Esg., Lieutenant-General of the Horse, Miles Corbet, Esg., and John Jones.\* It constituted them Commissioners for putting in execution the instructions, thereto attached, for a perfect survey and admeasurement of various classifications of lands. They were authorised to appoint Surveyor-Generals, and "Surveyors under them," and "to constitute a fit person of integrity for the Office of Registrar." This Commission, with Instructions, was ratified and confirmed by the Act for the "Satisfaction of Adventurers and Soldiers" passed on the 26th September, 1653.4

The Instructions, accompanying this Commission, prescribed the procedure to be followed, and the personnel to be employed in the three surveys directed to be taken-namely, a survey by inquisition, a survey by admeasurement, and what was called a "Gross Survey." Under-Surveyors, to be appointed by the Surveyors-General, were directed to "enquire and find out" the landed interests of the inhabitants, and also what were Crown lands and Church lands; for this purpose they were empowered to hold Courts of Survey. For the survey by admeasurement "persons skilled in the art of surveying " were to be appointed, subject to the approval of the Commissioners, under the warrant of the Surveyors-General.

On the grounds of the utmost urgency, the "Gross Survey" though the last to be named, was directed to be made first, irrespective of what the instructions provided, as to the other surveys. Commissions for this survey were issued, simultaneously, in August, 1653, to the public officers acting as commissioners of revenue, within the fifteen precincts into which the country had been divided. So unsatisfactory, however, were the returns from the Gross Survey.<sup>5</sup> that official directions were given for the taking of abstracts from the Strafford surveys, and such "other papers, returns, or county books," as were available. The Gross Survey continued, however, until the following year, when it was suddenly stopped.<sup>6</sup> Then, by an Order, dated the 14th April, 1654, addressed to the Surveyor-General, Benjamin Worsley, Esg., the other

<sup>&</sup>lt;sup>1</sup> Hardinge's Memoir, op. cit. p. 9. <sup>2</sup> Acts and Ordinances, Firth and Rait, op. cit. p. 741. <sup>3</sup> Three of these were the Commissioners of the Parliament of England, appointed in 1650, for the purposes <sup>3</sup> Three of these were the Commissioners of the Parliament of England, appointed in 1650, for the purposes of the Civil Government of Ireland. They were then empowered to put in execution in Ireland, all laws, in force in England for "the sequestration of papists' and delinquints' estates." The administration of justice the encouragement of learning, and the improvement of the revenue were to be the subjects of their considera-tion Dunlop : Cal. Doc. No. 1. <sup>4</sup> Acts and Ordinances, Firth and Rait, pp. 722-53. <sup>5</sup> The Gross Survey has been defined as "a measurement of the surround of whole baronies." Larcom: Pethy's History of the Down Survey, p. 313; see also contribution by Professor R. Dudley Edwards, Irish Times, October 2, 1943. <sup>6</sup> Harding : ante, p. 12.

surveys, authorised by the Commission, with Instructions, of 22nd June, 1653, were directed to be begun.1

The initial proceeding under this Order would appear to have been the consideration of the instructions to be issued for the making of the Civil Survey, and the Survey by admeasurement. A Committee was appointed for the purpose, by the General Council of Officers, and it reported on the 11th May, 1654.<sup>2</sup> This report was mainly concerned with the principles and the methods to be adopted and followed in the admeasurement of estates and their surrounds. As to the Civil Survey, the procedure had been already fully indicated by the Instructions of June, 1653, and the Committee then added nothing to these save a recommendation on the subject of the Courts of Survey. For "their better performance," the Committee advised that the instructions to be issued should be directed to the "Commissioners of Revenue uppon the place " or "other able and knowing men in the country." Whether by virtue of this recommendation or not. Commissions, with Instructions, began to be addressed, in the following month, to sets of Commissioners for each county in Ireland, excepting the counties of Clare, Galway, Mayo, Roscommon and Sligo. With regard to these counties "the Strafford survey, then extant, contained as specific an account of the lands, their proprietors and possessors, as any new work of the kind could do."3

The sequence in which the Commissions, with Instructions, were sent to the local Commissioners was based on the priority of the appropriations of the counties of Ireland specified in the Act of Satisfaction of September, 1653. Ten counties, in the first place, were set aside for the satisfaction of the Adventurers and Soldiers, and the earliest Commissions, with Instructions, were issued in respect of these counties. Fortunately, specimens have been preserved and are reproduced (see page xxxi). It is from the examination of these that the magnitude of the Civil Survey will be learned.

Within this legal framework, the Civil Survey was begun. The last date of which there is any record for the issue of a Commission is the 1st September, 1656, for county Monaghan. Eighteen Commissions were issued in 1654, covering the same number of counties. There is strong evidence to support the opinion that the survey of these was completed before the summer of 1655, and a statement by Mr. Hardinge on this point will be quoted presently. Two-thirds of the work would, therefore have been completed in about twelve months. For the remaining nine counties, seven Commissions were issued between 1655 and 1656; the Commissions for two counties-Cavan and Fermanagh, have not been found. While no definite date can be assigned for the completion of the Civil Survey, the year 1656 may be said to have witnessed the issue of the final Commissions under which its far-reaching enquiries were made.

It has already been stated that in more than one of the Commissions, the Surveys to be taken were distinctly named "The Civil Survey,"4 This is the specific and official appellation. Mapped admeasurements, contemporaneous with the Civil Survey, were at times also brought within this designation. "It was the unsatisfactory nature

<sup>&</sup>lt;sup>1</sup> Dunlop : Cal. of Doc 485, vol. II., pp. 418-419. <sup>2</sup> Larcom's Hist. Down Survey, pp. 4-6.

<sup>&</sup>lt;sup>a</sup> Harding's Memoir, pp. 13-20.
<sup>4</sup> Vide Digest appended to Hardinge's Memoir, p. 55 and p. 64, where attention is directed to this fact in the particulars for the Counties of Louth and Wicklow.

of the survey taken under this Order-the so-called Civil Survey-which led Petty to offer to undertake a more exact admeasurement of the forfeited lands in Ireland."<sup>1</sup> This Order has been previously noticed. It was the Order dated 14th April, 1654, which, on the failure of the Gross Survey, directed the taking of the other surveys authorized in June, 1653. In pursuance of this Order, and by virtue of the Act of September, 1653, two distinct sets of instructions were issued : one to the local Commissioners. for the taking of the Civil Survey, and the other, some time later, to the surveyors who were to admeasure the forfeited lands according to certain rules. The Report of the Committee appointed "to consider the business of the Surveys." dated September 24th, 1654, clearly shows that it was the considered inadequacy of these rules that led to Petty's proposals "for a more exact admeasurement."<sup>1</sup> The Civil Survey had been placed in other hands four months previously, and proceeded to a conclusion, in the manner first appointed, as what has survived of it definitely attests. Neither in authorship nor correction can Petty be identified distinctly with it. Rather his total dependence on the Civil Survey is a distinguishing feature of its history.

The Instructions to the Local Commissioners directed that out of the surveys taken, abstracts containing the names of lands, and their boundaries, should be delivered to those authorized to make the admeasurements. Petty's contract of the 11th December, 1654, left this procedure undisturbed.<sup>3</sup> But time was the essence of this contract, so far as Dr. Petty was concerned. He had contracted to perform the work of admeasurement " within one year and one month next " after the date of his agreement. Immediately pressure began to be employed for one return or another. On the 20th December, it was ordered "that all commissioners which are employed in the civil survey do take care with all speed to furnish Dr. Petty or his assigns, with the abstracts of all the forfeited lands in each county and barony . . . to the end the said Dr. may be directed unto all and every of the said lands to be surveyed by him."\* On the 25th December, the "Committee touching the manner of Surveys" requested the Lord Deputy to obtain from the Committee "for the Civil Survey" an estimate of all the forfeited lands both profitable and unprofitable.<sup>5</sup> On the 12th February following a further Order was issued : " Ordered, that it be referred to the committee for removing obstructions in the surveys undertaken by Dr. Petty, to meet . . . and consider of the proceedings of the commissioners for the civil survey, and how the concealments of lands may be remedied, how far the present surveys may be of use, and what course is to be taken for having true and full civil surveys returned to remain of record for public use. And they are to treat with the commissioners-general concerning abstracts to be given of the civil survey."6 The explanation of the urgency that had arisen is manifest from Dr. Petty's "Humble Remonstrance concerning his extraordinary Grievances." :"

<sup>&</sup>lt;sup>1</sup> Dunlop: Cal. Doc. Note to Document No. 485, p 418. <sup>2</sup> Larcom: Petty's Hist. Down Survey, p. 10. <sup>3</sup> Larcom: op. cit. pp. 23-29. <sup>4</sup> Larcom: op. cit. pa. 38.

<sup>&</sup>lt;sup>5</sup> Larcom : op. cit. pp. 40-41.

<sup>&</sup>lt;sup>6</sup> Larcom : *op. cit.* pa. 389. <sup>7</sup> Larcom : *op. cit.* pp. 120-124. Dr. Petty's Remonstrance was addressed to the Council in March, 1656, p. 331, op. cit.

"And first," he complained, "your petitioner sheweth that through the backwardness of the Civil Survey, and want of abstracts, he was exceedingly damnifyed. At first, that having none at all ready at the first sealing of his contract hee, notwithstanding, out of zeale to promote the service sett out sixty instruments to enquire of the country, which proved soe confused, as that the whole charge of what was done untill the latter end of February was wholly lost." That Dr. Petty required more than abstracts is evident from the continued expression of his grievances, thus :

"For want of the bookes of the Civil Survey your petitioner hath been often put to the trouble and charge of two or three admeasurements instead of one." And, finally, he complained : "Your petitioner after long sollicitation finding noe hopes of having the civil survey of the countyes of Carlow and Wicklow, hath notwithstanding adventured to survey and measure them . . . to the end of the season for doeing the same might not slipp and bee lost, to the prejudice of the Commonwealth and the Army." In whatever quarter the delay may have rested, it can scarcely be ascribed to those charged with the taking and attesting of the Civil Survey. That, for the County Tipperary, for example, was completed, with the exception of two baronies, before the end of October, 1654, two months before the signing of Dr. Petty's contract. This will be seen from the separate statement on this county (see Vol. I., page xi). According to Mr. Hardinge, who had all the records at his disposal, "the Civil Survey of most of the baronies included within the said articles (Petty's agreement) was returned . . . before March 1655, and many of them before the date of Petty's articles of undertaking; so that no impediment interposed to prevent his making an immediate commencement of the admeasurement and mapping work." This certainly clears the jurors and local commissioners. It may be pointed out, however, that the Civil Survey was required for another purpose at this time. In the same month that Dr. Petty's agreement was made-December, 1654-Commissioners commonly called the Athlone Commissioners, were appointed in connection with the Transplantation proceedings. "As the whole nation was declared guilty of rebellion it lay on each claimant to prove the extent and nature of his estate. To check the claimants the Commissioners were furnished with, amongst other books, the Civil Survey."1

Whatever may have been the cause of the "backwardness" of which Dr. Petty complained, his "grievances" may be interpreted, perhaps, as being amongst the earliest tributes to the Civil Survey. It is to be apprehended, however, that if some of the surveys were to prove less informative in descriptive detail than others, the deficiency was to be related to the pressure residential either in Petty's contractual obligations for the performance of his own survey, or in the requirements of "The Court of the Commissioners for the Claims and Qualifications of the Irish." and a second of the second second

A DESCRIPTION OF THE STORE OF STORE OF

37

# THE CIVIL SURVEY OF KILDARE

THE Civil Survey of Kildare was made under the authority of a Commission, with Instructions, dated the 20th September 1654.1 Though the Commission and Instructions, are not available, specimens of those issued for another county have been preserved and are included in this volume (see p. xxxi). It may be presumed that the terms of the Commission and Instructions were alike for all counties in respect of which they were issued. Some particulars of the original Kildare Commission as to the names of the Commissioners, the baronies to be surveyed, the date of the Commission and Instructions have been preserved by Hardinge in his paper on Surveys in Ireland 1640-88.2 According to this authority the Civil Survey of all Kildare baronies was directed to be made : Carbury, Clane, Great Connell, Ikeathy and Oughterany, Kilcullen, Kilkea and Moone, Naas, Narragh and Reban, Salt, and Offaly. The present volume includes the Civil Survey of these baronies with the exception of that for the last-named territory.

Though the text for Offaly is not available save for a small section relating to Church lands, being part of a separate return (p. 219) for the whole county, evidence that the Survey of the barony was made is afforded by the Kildare Book of Survey and Distribution compiled some years after the Restoration. Particulars there recorded of proprietorship within this region, as at the year 1641 with details of lands and acreages have been abstracted and are printed as Appendix B (p. 237). It may be added that the origin and history of Books of Survey and Distribution with an account of the various surveys and other documents from which they were compiled are features of the Introduction to the Roscommon volume-the first in this new series-published by the Irish Mss. Commission.

The distinct Civil Survey made of each of the baronies was attested in accordance with their Instructions by Commissioners appointed to hold Courts of Survey in the baronies of the county. With the appropriate regional name inserted the text of each barony is introduced by the statement : "The Survey or Estimate of the Barony of [Salt] taken by us whose names are hereafter subscribed by virtue of a Commission from ye Right Honble, the Lord Deputy & Councell bearing date the XXth of September 1654."

The same set of commissioners certified for all the baronies including the separate return of Church lands printed at p. 219: Sa. Nichols, Ja. Peisley and Hen. Makepeace.\* The last two are included in Hardinge's list of Civil Survey commissioners for the county which also included the names of Wm. Sands, Francis Spicer and adding "and others." It is regrettable that the names of the jurors have not been preserved.

 <sup>&</sup>lt;sup>1</sup> See opening page of each barony.
 <sup>2</sup> R. I. A. *Trans.* vol. XXIV., pp. 48-9.
 <sup>3</sup> This name is rendered "Makespeare" (p. 33 at Salt bar.

No date, however, was furnished as to when the Survey was made, the Commissioners merely appending their names at the end of each baronial return. According to Petty. no part of the Civil Survey was available at the date of the sealing of his contract-11th December 1654 ; the first abstracts of the Survey as a whole that he did receive. it may be noted, were in respect of Kildare county but "they were so few" that he could not "sett forth his instruments."4 The opinion may be ventured, however, that the Kildare returns were well advanced, if not completed, by the summer of 1655. In support of this may be advanced the measures taken during the same year for the creation of a new Pale<sup>5</sup> and the repeated statement throughout the text of several baronies-relative to the inability to obtain certain information-that "most of the ancient inhabitants" were "either dead or transplanted into Connaught." This calls for further reference at a later stage. It may also be observed that the year "1655" has been inscribed on two of the Kildare Down Survey barony maps-Salt and Naas-and it is not unlikely that it was with one or other of these regions the Civil Survey of the county began.

The pagination of each barony is distinct in itself and on it was based the indexes supplementing the respective baronial returns. Certain pages (verso) throughout the text, though numbered, were not utilised ; where this occurs attention has been called in a foot-note. Collation with the Kildare Book of S. & D. is confirmatory of a complete text in these instances. There is the further reassurance of the indexes which have been tested for entries against the pagination of the blank pages. It may be recalled here that these indexes are of (I) proprietors in 1641 distinguished by their qualifications as defined by the text—" Irish Papist "-" English Protestant " -(2) of "Townes Names" (3) of "Timber Woods and Commons" and (4) "Observations." Care must be exercised in the use of these indexes which do not include names of parties to deeds recited in the course of the text, or of claimants to land by purchase or otherwise. Likewise are omitted the names of the owners of tithes ; these are set out at the end of each parochial return save in certain instances to which further reference will be made. Particular caution is called for in regard to the "Index of Townes Names"; here where numerous lands are listed against a proprietor, the first place-name only may have been indexed ; some emendations in these connections are indicated by square brackets.

Though the value of lands as they were " worth to be let " is given in the text in respect of the year 1640, no year has been ascribed to the proprietorship specified in the first column of the statistical sections. This must be regarded as "1641" in accordance with the Commission issued for the taking of the Survey." Otherwise the particulars called for by Government were furnished in the form required, barony by barony. Forfeited lands are distinguished by the proprietor's qualification-

<sup>&</sup>lt;sup>4</sup> Hist. The Down Survey, ed. Larcom, pp. 120-1; the editor (p. 332) states that Petty "had surveyed Carlow and Kildare without the aid of the Civil Survey at all." <sup>5</sup> To consist of the counties, or parts thereof, of Dublin, Wicklow, Kildare, Carlow and Wexford; cf. Dunlop, Commonwealth, Docs. 621, 652, 739 &c.; see also Prendergast, Cromwellian Settlement p. 269. <sup>6</sup> See specimen printed with this vol.

"Irish Papist"; land belonging to persons falling within the description "English Protestant" are similarly distinguished, whereas "Church lands" are the subject of a separate return. An account is given of buildings, quarries, woods, commons and soforth. The frequent references to the existence of mills-corn and cloth-in each of the baronies will be noted. Excluding Offaly-the largest of the Kildare baroniessome 93 mills are listed for the remaining nine baronies, no less than 26 being returned for Salt. The high proportion of land returned in these baronies as "Arable" is significant in this connection. The table of "Observations", in the index section of each barony provides a convenient guide to the location of the mills.

Some parishes of the text extend into other counties and many into more than one barony of the county itself-over one hundred parishes are comprehended by the present volume. For these part parishes notes have been provided guiding the investigator. Nearly two centuries subsequent to the taking of the Civil Survey the eastern and western boundaries of Kildare were extended to include parishes formerly appertaining to other counties, the transfer involving an addition of considerably over 15,000 statute acres.<sup>8</sup> This followed on the requirements of Government expressed in the Acts 6, Geo. IV. c. 99 and 6 and 7 Wm. IV, c. 84, at the period of the inauguration of the Ordnance Survey and General Valuation of Ireland. At the same time new parochial locations of lands were authorised to which also a measure of guidance is afforded at the opening pages of the baronial returns. Reference may here, perhaps, be made to an instance of parochial revision, under the legislation cited, in respect of one historic region of the county-the Curragh of Kildare-apostrophised "the plain of the beautiful sward.""

Though unhappily the Civil Survey for the barony of Offaly in which the Curragh is located, is not available, the *Kildare* Book of S. & D. provides an alternative source. There the Curragh is returned within the parish of Tully as will be seen at page 241 of the present volume (Appendix B); it is likely that the missing Civil Survey text provides a similar location. A certified copy of a fragment of the original Down Survey map of Tully, in the Quit Rent Office collection, likewise indicates the Curragh as being within this parish.<sup>10</sup> On reference, however, to the relative 6" Ordnance Survey

<sup>a</sup> For papers on the history of The Curragh, see R. I. A. *Proc.* vol. IX (1864-66) pp. 343-55 by W. M. Hennessy and the Kildare Arch. Soc. *Journal*, vol. III (no. 1) by Lord Walter FitzGerald. The former refers to the "Descriptive account of the County of Kildare" drawn up for Sir William Petty by Mr. T. Monk between 1660 and 1664.

<sup>10</sup> Hennessy in the article cited in the previous note states : "A few years previously, i.e. in 1657, the Commrs. apptd. to carry out the Act of Settlement returned the Curragh as a pasturage common to various commiss append to carry out the Act of Settlement returned the Curragin as a pastingle common to various towns altho' in reigns of Jas. I and Chas. I, the right of pasturage thereon was granted to certain patentees, but it would seem these were regrants of rights previously forfeited." Abstracts of these grants may be consulted in the Appendix to the 16th *Report* of the Dep. Keeper P.R.O.I. (Eliz. *Fiants*) and in the Calendar of the Patent Rolls of James I. An example is here given from the Eliz. *Fiants* No. 5355 : Lease to Daniel Neylande, bishop of Kildare of the lands of Silliet with liberty of common on the Common of Kildare Brukingen Insergery Insergery Insergery and Shordone Collegiand in the Greaters of Kildare Curragh of Kildare, Bralissan, Insegrey, Inseneloher, and Shenclone, Coliersland in the Greyfreers of Kildare, lands pertaining to the late Whitefriars of Kildare, with a liberty of common on the Curragh of Kildare and Tippernan all in co. Kildare, possessions of Davd Sutton attainted, lately re-entered for non-payment of rent. To hold for 21 years. Rent £25:10:0. Maintaining one English horseman."

<sup>&</sup>lt;sup>1</sup> Cf., Introduction, Roscommon Book of S. & D. p. x; the careful inquiries by the C. S. commissioners under the head of "Qualifications" are illustrated by textual notes at pp. 150 & 183 with regard to George Aylmer of Hartwell and Edward Bermingham of Grange. <sup>8</sup> Census of Ireland 1841, pp. 42 & 3; see, also, Parliamentary Gazetteer, 1845. The eastern boundary of Kildare was extended to include three parishes of Uppercross bar. Dublin—Ballybought, Ballymore Eustace

<sup>&</sup>amp; Tipperkevin; likewise on the western side, Harristown parish and other lands transferred from King's co. to barony of East Ophaley.

maps of 1837 (Sheets 22, 23 & 28) a new parochial arrangement is found. The Curragh is shown as consisting of two townlands each with a distinct parochial assignment : the townland of Curragh in the parish of Kildare containing 2,744 statute acres and the townland of Curragh in the parish of Ballysax-2,141 statute acres. It is no doubt to the first of these divisions Comerford refers in his Collections for the Dioceses of Kildare and Leighlin, when he states that "the old parochial district of Tully or Coghlanstown" was partly "in the present parish of Kildare." As regards Ballysax parish, investigations disclosed that between the years 1836 and 1841 its area had been considerably augmented<sup>11</sup> and for an explanation of this it became necessary to refer to the Ordnance Survey authorities. It would appear that at the time the Ordnance Survey of the county was being prepared certain parts of the Curragh were then found to be outside the bounds of adjacent parishes. The Assistant Director, Colonel MacNeill, very kindly intimated that on the Ms. plan, drawn from the original survey, the part of the Curragh included in the Ballysax parish was shown thus: "Part of the parish of Ballysax-Extra Parochial"; likewise the northern portion of the Curragh was shown as "Part of the parish of Kildare-Extra Parochial." Parochial conflict between respective surveys of the 17th and 19th centuries may thus, in at least one instance, be illustrated.

It is quite a different problem to determine the boundaries or ascertain the parochial contents of the "County of Kildare" said to have been formed by King John in the year 1210. "Vagueness of the territorial divisions and of the shrievalties associated with them was characteristic of all the so-called counties of King John."<sup>12</sup> It would seem however that it was not until 1297 that Kildare acquired statutory recognition as an independent county. The statute 25 Edw. 1. enacts that "the county of Kildare which was formerly a liberty intentive to the county of Dublin be henceforth a county by itself, together with the Crosslands and other lands of the parceners of the lordship of Leinster, contained within the precinct of the same totally discharged from the jurisdiction of the sheriff of Dublin ….."<sup>13</sup> While this statute leaves everything to be determined as to the regions comprising this county, the research of zealous investigators discloses that it extended far beyond the limits of the present county into the modern counties of King's, Queen's and Wicklow : "Thus in 1297 a list of coroners of Kildare shows that county to have included Offaly, Leix and

<sup>11</sup> The area of the par, of Ballysax given in the *Eccl. Revenues Report* of 1837 is 4,995 stat. acres; in the *Census* of 1841 it is shown as 7,208 acres.

a

13 Stat. & Ord. King John to Hen. V. (ed. H. F. Berry).

xvi

<sup>&</sup>lt;sup>12</sup> "The Counties of Ireland " by C. Litton Falkiner; R. I. A., *Proc.* vol. XXIV, sec. c. p. 178 : "It is clear," Mr. Falkiner states "that the liberty of Leinster was confirmed in right of Strongbow's daughter to William Marshall, Earl of Pembroke, by King John, and that on the division of Leinster, among the five co-heireses of the latter, the five divisions of Carlow, Kilkenny, Wexford, Kildare and Leix were regarded as separately enjoying, within their respective territories, the same palatine privileges which had pertained to the undivided liberty of Leinster. That Leinster was long regarded as preserving its palatine privileges may be seen by the Statute 25 Ed. I., in which ' the whole community of Leinster ' is referred to as ' lately but one liberty '."

Arklow."<sup>14</sup> The ancient county, it may well have been, extended into some five dioceses; it will be recalled that in addition to that of Kildare the modern county forms part also of the dioceses of Dublin and Leighlin.

The precise date at which the boundaries of the county, as presented by the Civil Survey, received their definition is not easy to fix; it may be inferred, however, that the formation of the adjoining King's and Queen's counties in pursuance of the Act 3 & 4 Philip & Mary c.11 (1556) determined in large measure the delimitation of Kildare as it was known in 1654 and substantially at the present day; allowance should be made for possible revision of the eastern boundaries following the delimitation of Dublin, the erection of Wicklow county in 1606 and, of course, so far as later times are concerned, the Ordnance Survey revisions of nearly a century ago.

As thus formed the county represented the ancient territories of Cairbre Ui Ciardha or Carbury, Uí Faeláin or Offelan, Ui Muireadhaigh or OMurethi and about half Uí Failghe or Offaly, these territories representing respectively the inheritances of the OKearys, OBvrnes, OConnors Falv and OTooles.<sup>15</sup> A letter in the O.S. collection (R.I.A.) contains, according to O'Hanlon,<sup>18</sup> a "long and most valuable dissertation on the ancient territories of the county of Kildare, with an accurate ancient map of these territories elegantly executed with pen and ink and signed J. O'Donovan." There is also available in this connection a paper by Lord Walter FitzGerald accompanied by a map which the author states had been "compiled from John O'Donovan's works."<sup>17</sup> In a further paper<sup>18</sup> based principally on his examination of the Elizabethan Fiants, Inquisitions and Funeral Entries, Lord Walter specifies the names of ancient Anglo-Norman families who, as at the year 1600, had held great possessions in the county. As a result of the wars begun in 1641, he asserts, they had altogether disappeared with the exception of the house of Leinster; history had repeated itself in so far that 500 years earlier " these same Anglo-Norman families had overcome and driven out the original lords of the soil."

Besides the FitzGeralds, Berminghams, Eustaces, Suttons, Wogans, Wellesley or

Queen's and Wicklow counties.

In the Journal of the Kildare Arch. Soc. vol. III. pp. 336-7, Lord Walter FitzGerald gives a list of Kildare (2) Otmy (3) Maynotheslee, (4) Del Sant. He suggests that (1) may have been the present text are (1)Donlost, Narragh & Rheban which lies on the Queen's co. side of the Barrow & adjoining which are the townlands of Dunbrin Upr. & Lr.; (2) he identifies as the present bar. of Clane and (3) & (4) as the present baronies of North & South Salt.

Catalogue of Pipe Rolls, VIII. Ed. II (1315-16) 39th *Rep.* D.K.P.R.I. (p. 67) refers to the barony of Clonconry, to the barony of Kill as also to that of Kilka. <sup>15</sup> Journal Kildare Arch. Soc., vol. 1, p. 159—paper by Lord Walter FitzGerald. <sup>16</sup> Trans. Kilkenny A. S., vol. 1, (New Series) p. 294-5.

17 See note at 15.

<sup>&</sup>lt;sup>14</sup> Falkiner, op. cit. p. 178; see, also, Ware's Antiquities of Irel., vol. II, p. 33 et seq (ed. Harris) where from the Black Book of the Exch. (Ireland) "and sundry Pipe Rolls" numerous places are mentioned formerly reputed to be in Kildare: "the manor of Geashill now in the King's county was the ancient formerly reputed to be in Kildare: "the manor of Geashill now in the King's county was the ancient inheritance of the Earls of Kildare and anciently reputed to stand in co. Kildare as is manifest from an inquisition taken at Naas 3, Edw. II, ... that the territory of Offaly... is charged with twelve Knight's Fees... in the co. of Kildare. So in a Plea Roll 6, Ed. III ... twelve ploughlands lying in the remotest part of Leix, now a barony of the Queen's co., as then lying in the co. Kildare. So the manor of Sion (now called Shane) held ... as of the manor of Donemaske. A Plea Roll of 21 Edw. III. shows that Connel O Moore of Leix... acknowledged that he held his manor of Bellet ... of Roger Mortimer as of his manor of Dunamaske; and by the whole tenor of the Record it appears that these lands were then in the county of Kildare." It will be recalled that the Diocese of Kildare includes baronies and parishes forming part of King's,

<sup>&</sup>lt;sup>18</sup> Journal Kildare Arch. Soc., vol. III pp. 118-22,

Weslys and others of old Anglo-Norman stock, whose long seignorial association with the county may, perhaps, partly be explained by a strict entail of their estates,1" the Civil Survey includes some "New English" proprietors under the well-known names of Adam Loftus, Lord Viscount of Ely, Sir James Ware, Sir William Parsons, and the Earl of Strafford. The dissolution of religious houses and the attainder of James Eustace, Viscount Baltinglass and others brought to the Crown numerous lands which led to the creation of new proprietors. 20 While the Civil Survey does not distinguish lands which had thus come to the Crown the subsequent grants made thereof frequently recite their former proprietorship. In addition to the Fiants Henry VIII-Elizabeth. and the Calendars of Patent Rolls, there is happily available in the Dublin Public Record Office the series entitled " Records of the Rolls " included in Lodge's Mss. Of this valuable collection there is a description in the 55th Report (pp. 116-22) by the former Deputy Keeper, Mr. James F. Morrissey. Within this series comprising many volumes are abstracts of the enrolments on the Patent and Close Rolls "from the 31st year of King Edward I to the 31st year of King George II." Besides indexes of names of persons (surnames only), separate indexes are provided for manors, abbeys, rectories, advowsons, fishings, weares, ferries, etc., under the several counties.

That other sources should be consulted is illustrated by the history of one Kildare family whose proprietorial association with the county dated from the 16th to the 18th century. "The last of the Alens connected with St. Wolstans [Sir Luke] spent a good deal of his time in France where he was called the Count de St. Wolstan. He was an officer in the regiment of Berwick, and fought with the Irish Brigade in the battle of Fontenoy in 1745. In consequence of the active part he had taken with the French in their wars with the English, both in Europe and India, he lost all rights to his Irish possessions and they were sold in 1752 by the Court of Exchequer."21 The association with St. Wolstan's began in 1536 when John Alen. Master of the Rolls, received a grant of the "scite, circuit, and lands of the late monastery of St. Wolstans" with the manors of Donaghcumper, Kildrought and other lands for ever.22 These

(p. 226 & 7).
 <sup>20</sup> Lodge's Abstracts of the Rolls (P.R.O.) should always be consulted as they may be found to contain fuller information than the Fiants. As regards Kildare estates forfeited under the "Act for the attainder of James Eustace, late Viscount Baltinglas and others" (27, Eliz. c.1) see Carew S. P. (1575-88) pp. 370 & 421.
 <sup>21</sup>The following papers relative to St. Wolstan's may be consulted: Journal Kildare A. S., vol. I, p. 340 by H. J. B. Clement; ditto, vol. II., pp. 286-7 by W. T. Kirkpatrick J.P.; Eccles. Record, March 1892 by Rev. M. F. Hogan; paper by Col. Claude Cane read before R.S.A., Sept. 1918 and Biographical Dictionary of Irishmen in France by Dr. R. Hayes, Dublin, 1949
 <sup>22</sup> Fiant, Hen. VIII, no. 57.

<sup>&</sup>lt;sup>19</sup> See chapter on the "Peculiarity in the descent of the feudal baronies of Ireland" in Lynch's *Legal Institutions*. This instance is quoted at p. 223 : "The settlement made by Lord Rochford (de Rupeforti) in the year 1299 may be cited . . . This Baron settled his estates of Karrick, Maynam, Rathcoffy and 'his whole Barony of O'Kethy with the inhabitants, English and Irish, there living, on himself and the heirs male of his body as fully as his father the Baron of O'Kethy had the same ; & in default of such heirs male, remainder to Henry son of Lord Simon de Rochfort, and the heirs male of his body ; & should this Henry son of Lord Simon die, leaving a daughter or daughters such . . . to have a year's value of the estates towards their marriage ; but should he die without heirs male begotten then the 'nobilior, dignior, fortior, et laudabilior de puro sanguine et cognomine Rochefordeyns. extractus a sanguine Domini Walteri de Rupeforti et Dominae Evae de Hereford uxoris suae' should inherit the barony and lordships ; so that the inheritance never should pass to daughters, 'ita quod ad filias nunquam transeat hereditas'." Lynch points out that queen Elizabeth seeing the numerous intermarriages that had taken place before her time between the Irish and her nobles and the consequent possibility of large districts vesting through females (p. 226 & 7). 19 See chapter on the "Peculiarity in the descent of the feudal baronies of Ireland" in Lynch's (p. 226 & 7)

lands are set out by the present text (p. 17) as in the possession of Lady Alen; it is stated that the "stone house" at St. Wolstan's was worth \$2,000 in 1640 "but long since burned is now valued at three hundred pounds."

Is it to be presumed that the sale of the Alen estate by the Court of Exchequer was in consequence of the Irish Act passed in 1745 (19 Geo. 2, c. 7) " for the more effective preventing his Majesty's subjects from entering into foreign service .... "? Under this Act any person who without licence was an officer, soldier or mariner in the service of the French King or the King of Spain would from and after the 8th October 1746 be deemed to have been disabled to hold any manors or lands or any estate whatever personal as well as real either by descent or purchase or otherwise. The Act further provided that any estate which belonged on March 25th, 1746 to any such person " shall and may be sued for at law, or by bill in equity for discovery and relief and be recovered by any protestant or protestants in such manner as any lands . . . conveyed to or in trust for papists may be sued for and recovered by virtue of an Act " of the 8th year of Oueen Anne.<sup>23</sup> The method of procedure thus laid down has precluded, doubtless, the compilation of a return of whatever other estates, if any, were confiscated in Kildare or elsewhere in Ireland under the Fontenov Act of 1745.

As regards the Alen estate the Repertories to the Exchequer Decrees (1624-1804) in the P.R.O. should be consulted. Several decrees between 1739 and 1743 directed a sale of so much inter alia of St. Wolstan's and Donaghcomper as would satisfy the payment of monies claimed, under deeds of settlement, to be due. This was not effected apparently for some considerable time. A memorial of a deed dated 27 May 1756 (Registry of Deeds Office) recites the sale of these lands to Robert (Clayton) Bishop of Clogher for £10,500 paid by him to the Court of Exchequer. Apart from the Fontenoy Act of 1745, the existing laws against Roman Catholics would, in the circumstances, have deprived Sir Luke Alen, Comte de St. Wolstan of his inheritance.24

Historically, the most interesting name perhaps returned by the present text (p. 175) is that of "Mr. Roger Moore of Ballina." This was none other than Colonel Rory O'More who for his participation in the wars begun in 1641 was declared by the Commonwealth Act of 1652, with his brother Lysagh, incapable of pardon for life and estate. The confiscation so enacted comprehended inter alia the lands of "Ballynae" (Ballina), situate in the barony of Carbury, granted in 1574 by Queen Elizabeth to "Calloghe O'More, Gentleman, son and heir of Rorie O'More deceased "; such lands were returned by the Civil Survey jurors as being in the possession of Mr. Roger Moore in 1641. The unexpected presence of an O'More among Kildare proprietors-under patent from the Crown-may perhaps best be understood in the light of the varying methods expressed in State documents, for the expulsion of the family from its native territory.

A century previous to the Act of 1652, nearly to the year, the countries of the "Seven Septs of Leix," of which the O'Mores were one, 25 had-by the Acts 3 & 4

<sup>&</sup>lt;sup>23</sup> Entitled "An Act for explaining and amending an Act intituled An Act to prevent the further growth

of Popery "-2 Anne, c.6. <sup>24</sup> Francis Alen of St. Wolstan's M.P. for co. Kildare, 1719-27, died July 7, 1741, his male line failing soon afterwards; a son of Sir Patrick Alen, who had raised a body of troops for James II, he had conformed to the Established Church in 1709. Jrnl. Kildare Archae. Soc. vol. IV, p. 104—H. L. Denny. <sup>25</sup> The other septs were O'Kellys, O'Lalors, O'Devoys, McEvoys, O'Dorans and O'Dowlings—History

of the Queen's Co. by Daniel O'Byrne, Dublin, 1856.

Philip & Mary, c. I & 2-been confiscated and shired as the Kings' and Queens' counties. Leases by the Crown (lemp. Edwd. VI) had been granted on the condition that the lessees should not "cause any of the lands to be inhabited by any of the name of O'More or of such sirname as were possessors in the country of Leix."28 Elizabethan grants made under the authority of the legislation of Philip and Mary contained new and revised restrictions for grantees of which one was the prohibition to maintain "any man of Irish blood accustomed to bear arms born outside the county without license ..., "27 What followed on this plantation has been succinctly described by the editors of the State Papers (I) 1608-10 (p. LXXIII): "These counties (Kings and Queens) presented a nearly continual scene of warfare between the colonists and ancient inhabitants, the Moores and the other septs having risen in insurrection and been suppressed no less than eighteen times between Queen Mary's settlement and the accession of James I. In 1607 they were brought so low that Sir Arthur Chichester concluded they might be easily compelled to transplant. If not transplanted he thought, they would be utterly extingusihed."

Deportations to Kerry, Thomond and Connacht, under agreements, followed in due course. 28

State policy of expulsion from Leix proceeded on different lines as regards the princely family of O'More; it was characterised by a Crown grant, as already indicated, of a substantial estate in the neighbouring county of Kildare. The terms of the grant to "Calloghe O'More" are fuller in Lodge's Abstracts of the Rolls than in the Eliz. Fiant 2448 and may here be given : "In consideration of his good services and that he and his heirs for the future might behave themselves faithfully to the Crown the Queen pursuant to Letters dated at Greenwich 22 April 1574 granted thereby to him and his heirs for ever the Lordship and Manor of Ballynaa, Colnoghe, Thomastown, Cadameston, Ballynemone, Norney, Cloneaghe and Toneragye Co Kildare with all rents services customs and temporal hereditaments to the said manor belongingthe Estate of Walter Delahyde attainted. To hold to him and his heirs by the tenth part of a knight's fee rent £27 : 8 : 0-3 August 1574."

The possessions so granted to Calloghe O'More were on his death in 1618<sup>29</sup> inherited by his eldest son Roger or Rory who on the 22 October 1641 was indicted of high treason, his right and title to the estates being declared forfeited.<sup>30</sup> Described as

<sup>&</sup>lt;sup>26</sup> Cf., for example Fiant Edwd. VI, no. 724. <sup>27</sup> Cf., Eliz. Fiants no. 474.

<sup>&</sup>lt;sup>27</sup> Cf., Eliz. Fiants no. 474. <sup>28</sup> Agreements to transplant were signed on the 17 March 1607; the removal was not effected until June 1609. See Preface Cal. S.P. (1608-10) already cited. <sup>29</sup> In O'Hart's Irish Pedigrees the date of death is given as 1601; in the copy of this work, in the writer's possession, formerly that of Lord Walter FitzGerald, 1618 has been substituted in pencil by Lord Walter. <sup>30</sup> Cf., Inquisitions Leinster, (Kildare), 4 Car. II.; See also, Collections, Dioc. of Kildare & Leighlin, Comerford, vol. II, pp. 67-9 where T. D'Arcy McGee is quoted thus: "he [Rory O'More] was the heir of a line of brave ancestors, whose father and grandfather had both died in defence of their Church and country. Carried into Spain when a child, he returned soon after Charles's accession... His favourite project was to unite the Milesian and Anglo-Norman Catholics in one brotherhood.... So clearly did the people understand his labours that this was their watchword—"Our trust is in God, and our Lady, and Rory O'More." For religious foundations by the O'Mores see Collections cited, vol. III, under par. of Abbey-leix (o. 55) and under par. of Stradbally (Oughaval) p. 356. leix (p. 55) and under par. of Stradbally (Oughaval) p. 356.

the chief military figure of the Confederate Catholics in the reign of Charles I., Rory OMore has also been credited as being "the most humane of Irish leaders." \*\*

Under a grant of the Commission of Grace dated 16th October 1686 the manor of Ballyna was restored to "Charles Moore Esq." 22 If still available the papers relevant to this grant should throw light on the history of the family between 1652 and its date.38

In a note at p. 80 of the Description of Ireland, 1598, by the editor, Father Edmund Hogan, S.J., it is stated that from "Ruary O'More, Prince of Leix in 1555, is descended the Right Hon. R. More-O'Ferrall of Ballyna."

The explanation for the absence, in particular instances, from the Kildare Civil Survey of returns directed to be made as to the ownership and value of tithes is provided by the text itself : "that most of the inhabitants were either dead or transplanted into Connaught"; in one instance it is the "most ancient inhabitants" who had disappeared. This statement will frequently be found throughout the baronies of Ikeathy and Oughterany (pp. 197-218), Narragh and Reban (pp. 81-102) and Kilcullen (pp. 73-80). The opinion may be ventured that, apart from the general Transplantation Order of 14th October 1653,<sup>34</sup> the removal from Kildare was accelerated and intensified by the proceedings to establish a new English Pale of which Kildare was to form a part with five other counties.<sup>35</sup> These may be very briefly noticed.

By an order of the Commissioners of the Commonwealth dated 17th July 1654, part of the counties of Dublin, Kildare and Carlow and the whole of the counties of Wexford and Wicklow were declared to be "Out of protection." as South of the Liffey and within the Barrow "no Irish whatsoever" were to reside without special licence. It was directed that this defined region " should be thoroughly and seasonably planted and inhabited by Protestants of this and the English nation." The removal of the inhabitants was to be effected by the 20th October 1654 but numerous petitions from Protestant proprietors requesting that they might retain their own tenants and servants led to the date of departure being extended until May 1655. A further extension until October was allowed provided licences were obtained from the Army officers appointed for the purpose.37

It is conjectured that the inability of the Civil Survey Commissioners to obtain the information indicated was due to the exodus from Kildare under these orders; there is the further inference that it was at this time the Civil Survey of the county was made. Other documents however must be noticed in conjunction with the textual explanation that inhabitants had been transplanted into Connacht. Doubtless

<sup>32</sup> I. R. Commn. publications. <sup>33</sup> Date of Rory O'More's death uncertain; he was alive in 1652; according to D.N.B. he had been driven into island of Bofn; said to have escaped to Scotland, but perhaps perished in Ireland. His daughter Anne was the mother of Patrick Sarsfield, Earl of Lucan.

<sup>34</sup> Printed by Gardiner in his article "The Transplantation to Connaught" (English Historical Review, Oct., 1899.)

35 See note 5.

37 Ibid. Doc. 679.

<sup>31</sup> D. N. B.

<sup>&</sup>lt;sup>36</sup> Dunlop, Ireland under the Commonwealth, vol. 11, Doc. 836.

this statement can be confirmed in some instances; it may be suggested however that for many people "Connacht" connoted any place-far or near-of likely refuge. There is for example the significant order of 10th June 1656: "Divers of the Irish nation have of late removed themselves out of the neighbouring counties into the county Wicklow whereby that fast country is likely to become a nest . . . of loose and dangerous persons who, from the great fastnesses there, may have the means and opportunity to disturb the peace and quiet of that county ... " 38 The "List of Transplanted Irish 1655-1659" may also be cited. \*\* This document signed by the Deputy Surveyor-General sets out, in juxtaposition to the names of transplanters, the acreages decreed to them in Connacht. Among the thousands of names returned in this list only about six of old Kildare families, with addresses within the county, can be found. It may be added that several Roscommon baronies had been assigned in 1655 for the benefit of transplanters from Kildare and elsewhere and there is available for research in this connection the Headfort set of Books of S & D, now located in the Dublin P.R.O.; the survival of these books provides a useful source for collation with the "List of Transplanters" mentioned above. 40

Relaxation of the severity of the Commonwealth orders for the clearance of Kildare is indicated by certain proceedings occurring within a few years subsequent to the Civil Survey and which suggest (I) the return of inhabitants to their homes and (2) the existence of conditions for obtaining information not previously available. As regards (I) it will be noted from documents published in Comerford's Collections<sup>41</sup> that at a Sessions held in 1658, at Naas, more than 100 persons residing within the baronies of Kilkea and Moone and of Clane "all Popish Recusants" were convicted for refusing the Commonwealth oath of abjuration; as to (2) a copy of a Kildare inquisition, 20th October 1657 (T.C.D. Mss) giving inter alia returns of ecclesiastical revenues of Kildare parishes, recites that it was taken at Naas on the "Oaths of good and lawful men of the County " and by the " testimony of divers ancient and credible witnesses."42

The Inquisition just quoted provides material for collation with the Civil Survey notably as regards tithes and place-names; it calls for notice here since, so far as at present known, this copy is the only evidence of the holding of this particular inquiry.

In the Catalogue of Mss., Trinity College, indexed under "Inquisitions," the copy contains according to the numeration of the text, 26 pages (f'scap); actually there are 27 pages two having been given the same numeration. Closely written in a small neat hand, the source from which the copy was made is not shown by any certificate or statement on the face of the document. The terms of a Commission dated 30th July 1657 are first recited, these comprehending a wide range of subjects foreshadowing the great ecclesiastical commissions of two centuries later. A brief summary of the terms may here be given :

<sup>&</sup>lt;sup>38</sup> Ibid, Doc. 836.

<sup>39</sup> Hist. Mss. Commn. Reports (Ormonde Mss.), 1899, vol. II, pp. 114-176.

<sup>&</sup>lt;sup>40</sup> Introduction, Roscommon Book of S. & D.
<sup>41</sup> Dioceses of Kildare & Leighlin, Collections vol. 1, pp. 320-3.
<sup>42</sup> I am indebted to Mr. William O'Sullivan, Asst. Librarian T.C.D. for calling my attention to this inquisition. There is also an almost complete copy, from the Groves collection, in the library of The Rep. Church Body.

To enquire (1) what and how many parishes, parsonages, vicarages and presentations and whatsoever other spiritual and ecclesiastical benefices were within Kildare county (2) the names of the patrons and of the present incumbents and of what and how many towns such parishes were comprised (3) in what part of each parish the church or chapel was situated, the condition of repair, and the distance of the farthest part of the parish therefrom (4) the yearly value of the glebes and tithes before the rebellion in 1640 (5) the names of unauthorised persons who had received revenues without having accounted to the Commonwealth (6) the then value of such glebes and tithes (7) what parishes required division or amalgamation (8) what parishes were impropriate and what allowances were made by the impropriators for maintenance of the churches (9) what free schools alms houses and hospitals were in existence before the rebellion and then existing and (10) what "Popish" schoolmasters were within the county, their names and places of abode.

The order in which these inquiries were answered may first be noted. Having found that the county was divided into nine baronies and a half and that it contained 97 parishes "all consisting of impropriations and appropriations with their several endowments . . . " the Inquisition describes the respective baronies with the names of the parishes contained in each. A second specification of parishes, with their rectorial equations, follows in which (I) the names of the lands comprising each are returned (2) the acreages and values of the endowments in lands, glebes and tithes in 1640 and in 1657 respectively and (3) particulars of the names of patrons, condition of churches and other relative information called for by the Commission. This section occupies 19 of the 27 pages of the inquisition ; it is followed by a brief return as to schools and concludes with recommendations as to the erection of churches and the amalgamation of parishes.

Returns in respect of two parishes may be quoted here as typical of the particulars furnished. First as regards the parish of Kildare, barony of Ophaly :

"Item the said Jury do further say upon their oaths that the parish of Kildare in the barony aforesaid extending in the towns of Kildare (except the abbys) Bralistowne, Relickstowne, Mooretowne, Rathwalkin, Knocknagalliagh, Knavanstown, Cairne, Kilbride, Agarvan, Green Hill, Dunmurchill, Cloghoroy Is a Rectory belonging to the Bishoprick Dean and Chapter of Kildare with all the great and small tithes and 96 acres of glebe and other tenements and gardens in Kildare, one moiety of Carne being 60 acres and 200 acres in Knavinstown and Killaurent and 17 acres and a mill in Agarvan belonging to the bishop alone worth £260 in the yeare 1640 and £83 at present; the State enjoyeth all the profitts, his Highness patron; the Church out of repair; Christopher Gulburne a preaching minister there."

For collation with the foregoing there is available two sections in the present volume the appendix containing an abstract of the Book of S. & D. for the barony of Ophaly (p. 237) and the Civil Survey return of Church lands (p. 219).

As an instance of the return made by the Inquisition in respect of a parish concerning which the Civil Survey commissioners were unable to obtain prescribed particulars, the finding for that of Mainham, barony of Ikeathy and Oughterany is given :

"The parish of Mainham in the said Barony extending itself in the Towns of

Borchole, Maynham, Clongoweswood, Rickardstown, Daniellstown, Moretown, and Birchballagh Is an Intire Rectory paying thirteen pecks of Corn to the Castle of Dublin ; hath eleven acres of glebe and severall places worth £50 in the year 1640, worth flo at present ; the State enjoyeth the profitts. Nicholas Barnewall of Turvey, patron : the church ruined. Mr. Henry Usher Incumbent by patent."

While the Inquisition purports to be a return of all Kildare parishes, collation with the Civil Survey is desirable. At p. 5 of the former it is stated : "In the Barony of Carbrey two parishes, namely, the parish of Carbrey and the parish of Kilreney." At p. 15 where the revenues of these two parishes are set out it is observed that lands belonging to other parishes are included with those of the parish of Carbury. The Civil Survey (p. 169) returns nine parishes within this barony supplementing the particulars with the following note : "Two-thirds of the tithes of all and singular the parishes and towns in the aforesaid barony of Carbrie (excepting the parish of Killreenny) are enjoyed by Sir George Blundell Knight and were worth to be let in the year 1640 two hundred pounds per annum."

The findings in other matters may be briefly noticed. There were only two free " or other schools of learning " in the county-one at Naas " Kept by John Berkett " and one at Woodstock "Kept by Edward Harvey" both protestant schoolmasters; there were also two schoolmistresses. The jury knew "of no popish schoolmasters or popish schoolmistresses in the said county."

At Straffan, Leixlip, Timolin and Naas there were in all five alms houses or hospitals.

The recommendations as to the amalgamation of parishes-that for Mavnooth may here be instanced<sup>43</sup>—presaged the proceedings of some five years later when the Act 14 & 15 Chas. II cap. 10-the first relating to unions in Ireland-became law. Finally may be given the joint recommendation of the commissioners and jury as to the erection of churches:

" Item that the said Commissioners as well of their own knowledge and information as also by the concurrence of the Jury do humbly offer it as their opinion that there should be twenty and five churches erected and maintained in the said county for the inhabitants to resort unto to hear the word of God taught and for preaching ministers to live upon in the same."

The names of places where the churches should be erected are given.

There can be little doubt that this Inquisition was the outcome of contemporaneous proceedings for the establishment " of an able and Godly ministry " in all parts of the country. Already powers had been conferred for both the reduction and enlargment of parishes and for the appointment for this purpose of commissioners in every county. These powers are recited in the Additional Instructions of the Protector to the Lord Deputy and Council of 27 March 1656.44 It was later recommended that "Orthodox ministers settled by the State in any parish " should receive the whole tithes and also the profits of the glebe lands.45

<sup>44</sup> Dunlop, op. cit., Doc. 804. <sup>45</sup> Ibid, Doc. 926.

<sup>&</sup>lt;sup>43</sup> " And that to the said Church of Maynooth the several parishes and towns following should be united viz. the whole parish of Laraghbrine, the whole parish of Taghtow, the towns of Barbystowne, Belbus, and Donaghmore formerly of the par. of Straffan should be united, the farthest distance from the said church being not three miles, and valued now to be worth in glebes and tithes  $f_{120}$  p. ann."

In collating this Inquisition with the Civil Survey it will be observed in the extract from the former, printed above, for the parish of Kildare that See lands are included. As already indicated, the Civil Survey contains a distinct return in respect of such lands and while there is substantial agreement between the two returns there is some conflict as to acreages. The outstanding distinction is that the Civil Survey gives the names of the lessees and the number of acres held by each. There is the further contrast of the "Bishops land" being there shown distinctively from that of "Dean and Chapter land." The very brief returns under the former head in the Civil Survey and the Inquisition is explained by the extensive alienation of See lands in the previous century. The lands so alienated are set out in the main body of the present text and to facilitate their identification the licence for this purpose of 2nd June 1562 is here quoted.48

This subject has been treated historically by Father Matthew Devitt, S.J. in the Journal of the Kildare Archaeological Society.<sup>47</sup> The earliest return of See lands printed by Father Devitt is from the Pipe Roll 4 Edward I covering the period from April 1272, when the See of Kildare became vacant by the death of Simon de Kilkenny, to 28 September 1276. This shows that revenues were derived from See lands and interests within five manors. Though without their manorial location, a more detailed specification as to names<sup>6</sup> of places is given by an inquisition of December 1549 to which Father Devitt refers; this was taken on the death in the previous year of William Miagh the first bishop appointed to Kildare by Henry VIII. On the extensive alienation some thirteen years later of the See lands, many of which, states Fr. Devitt, originated as such in St. Brigid's time, the reverend author comments : "Alexander Craik has been severely censured for this wholesale alienation which was practically a disendowment of the bishopric. The blame however must be shared with the Queen to whose policy he conformed." On the authority of Blackstone and Hallam he adds : "That policy was deliberately directed to the spoliation of the bishoprics and the acquisition of their possessions either for her own use or to be granted out again to her favourites whom she thus gratified without any expense to herself."

The assignee of the See lands was Patrick Sarsfield of Bagotrath in the county of the city of Dublin.<sup>48</sup> In this connection attention may be called to the Sarsfield-Vesey papers in the Dublin P.R.O. Of these documents there is a comprehensive account by the Deputy Keeper, Mr. James F. Morrissey in the 56th Report, Appendix IV (p. 342). No less than 287 deeds ranging in date from 1414 to 1818 are listed. "They form perhaps the most interesting collection" states Mr. Morrissey "among the recent acquisitions of the Record Office." 20

A former land measure recorded by the present text is the ploughland. Within the barony of Carbury (p. 169) nearly all denominations, or groups thereof, are so

 <sup>&</sup>lt;sup>46</sup> Eliz. Fiant, no. 421 : "Licence to Alexander, bishop of Kildare, to alienate with consent of the Chapter of S. Brigid of Kildare, to Patrick Sarsfield of Bagotrath, co. of the city of Dublin ; the manors and lands of Busshoppescourte by Aynliffe, of Busshopperscourte by Woghterade, Carne, Ballynadrinane, Clwon-currie, Nurnie, Beeston, Corbaily, Athgarvane, Kappinarged, Lilieghmore, Kyllorance, Ballylogas, Relickstowne and Clongory co. Kildare. To be held for ever. Fine [[3]."
 <sup>47</sup> Vol. IX (1918-21) p. 358 et seq.
 <sup>48</sup> Eliz. Fiant no. 422.

equated and similarly, though to a lesser extent, those of the baronies of Narragh and Reban (p. 81) and Kilcullen (p. 73). A feature of the barony of Kilkea and Moone (p. 103) is the specification of the number of acres contained in each denomination according to "Extent or Country Measure." In some instances the ratio has been found to be one acre of "Country measure" to five of the estimated acreage set out as "Arable" in the adjoining table. For the remaining baronies however, none of the old land measures are indicated, though the ploughland as the unit of subsidy assessment and local taxation was in general use in the county as will presently be seen, from the 15th to the middle of the 10th century. An alternative source for the county as a whole is Rawson's Statistical Survey of Kildare drawn up for the Dublin Society and published in 1807. Here a series of tables provides the number of ploughlands in each barony, with parochial sub-divisions and names of "towns," the total number of ploughlands in the county being given as 1623. The acreable content of each barony, in presumably I.P.M. is likewise stated, the acreages in "Bog" and "Arable" being distinguished. The sources from which these particulars were drawn are not given but it is thought they were among the muniments of the Grand Jury archives. A map of the county made in 1752 by Noble & Keenan does not provide any table of areas, but a later map, circa 1794, by Major Alexander Taylor contains a list similar to that in the Dublin Society volume.

Though Kildare had acquired statutory recognition as an independent county in A.D. 129749 it would appear from an Act of 1497 that no "extent" of its ploughlands had been made up to the latter year; it was accordingly directed that certain gentlemen of the county should "extend said ploughlands, payment of the subsidy to be made according to that extent."50 Further research may disclose whether the returns of ploughlands printed in the Dublin Society volume agree with the "extent" which presumably was made in pursuance of this Act. It has likewise to be determined whether they represent measures of value rather than of area. In his Preface to the Statute Rolls Edward IV, part 2 (p. LXXIII), the editor states: "The use of the ploughland as a measure of value rather than of area is shown by various enactments." Examples from the text of the reduction of assessments, quoted by Mr. Morrissey, include that of Athboy manor which was reduced from 4 to 2 ploughlands, the reason being that the heavy charges were causing "the inhabitants to leave their holdings." Again, in regard to the county Louth "containing but 4 baronies" which had always been extended at 18 score ploughlands, it was directed that this number should be moderated by a new "extent" and reduced to 12 score. It is understood that a particular writ of execution was called an extent or extendi facias because the sheriff was to cause the lands &c in question to be valued to their full extended value.<sup>51</sup> Caution, therefore, should govern the attribution of any acreable content to the tables of ploughlands printed either in

<sup>50</sup> Statute Rolls of Irel. XIX and XX Ed. IV (p. 731) (ed. Morrissey). <sup>51</sup> "Extend (*Extendere*) Is to value the lands or tenements of one bound by a Statute, who hath forfeited his bond, at such an indifferent rate as by the yearly rent the creditor may in time be paid his debt." Extendi Facias, A writ of extent whereby the value of lands is commanded to be made and levied— Jacob's Law Dic.

<sup>&</sup>lt;sup>49</sup> See previous reference at note 13.

the Dublin Society volume or, for that matter, in the Civil Survey. A statement appended to one of the tables in the former is significant in this connection : "The barony of Carbery assessed for seventeen ploughlands." This agrees approximately with the number of ploughlands returned by the Civil Survey for the same region and which, for this purpose, is the only comparable unit of the county.

A characteristic feature of this land measure has been its inequality in size. In his project for the equalisation of ploughlands and the imposition of a fixed charge in lieu of H.M. cess and "the lords uncertain exactions," Sir John Perrott in 1585 stated that the opposition came from "those in the Pale who had great freedoms and large ploughlands, some are 300 or 100 (?400) acres and some but 120."52 Again, in the Lambeth Ms. (Carew Collection), quoted by Larcom, the varying acreable contents of ploughlands in different counties are set out thus: "Meath about 600 acres; in Louth about 300 acres; in the County of Dublin about 200; in Kildare about 200 acres."53

While the acreable content of the ploughland is thus shown to have varied in different counties, it has been regarded in general as containing 120 acres. Exponents of the subject, however, do not always specify the particular kind of acres. Hardinge, for example, in his paper on the Mapped Surveys states "that the ploughland had been estimated to contain 120 acres of arable land over and above pasture, hills, rivers, woods wastes and bogs." Other sources must therefore be consulted.

"The Irish Seisreach" wrote Professor W. K. O'Sullivan "was the extent of land which occupied one plough and represented the ploughland or carrucate of England and the Saxon hide of land. According to some ancient records the hide contained 120 acres ... "54 O'Donovan defining the ballybetagh states that it "contained four quarters or seisreaghs each seisragh containing 120 acres of the large Irish measure."55 On the basis of the seisreagh representing the ploughland, this definition permits a qualified estimation to be made.

In most instances examined of Kildare grants of land-Edward VI-Jas. I-as abstracted by Lodge from the Patent Rolls, one acre of great country measure is expressed as equivalent to three acres of "standard measure;" occasionally the equivalent is four acres. On the more general average this gives 360 acres as the content of the seisreach or ploughland.

Dr. Reeves in his well-known paper "On the Townland Distribution of Ireland" states that the "shesragh or plowland contained six score acres of native measure, that it was ascertained by estimation, not measurement; that it denoted the extent of ground a six-horse plough would turn up in a year " and that it was " the division best represented in our present allotment." He directed attention to the remarkable approximation of the number of "seisreachs or plowlands" in Ireland-66,600-to the number of townlands laid down by the Ordnance Survey-62,205. "In the former case," he states," the average acreable extent of the plowland would be 304.8,

 <sup>&</sup>lt;sup>52</sup> Analecta Hibernica, No. 12, p. 25 & p. 27.
 <sup>53</sup> Larcom's paper is prefixed to the Irish Relief Correspondence in the Board of Works series (London, 1847). The Eliz. Fiants should also be consulted; see for example no. 6717.
 <sup>54</sup> Introd. p. xciv Manners & Customs of the Ancient Irish (O'Curry).
 <sup>55</sup> A. F. M., vol. III, p. 27 note g.

while in the latter it is about 326.4." If Dr. Reeves had multiplied the total number of seisreachs by the former figure, instead of 120—(" native acres ")—he would have obtained—and to his liking—a more remarkable approximation to the area of the entire country, namely some twenty million acres.

Finally, examination of the present text failed to disclose any consistent acreage for the ploughland. It was based on the supposition that the "ploughland" denoted tilled land or land fit for tillage and that the description "Arable" in the Civil Survey bore a like connotation. While in the barony of Narragh and Reban 320 acres was a fairly frequent equation, elsewhere in the text, particularly in the barony of Carbury, the variations were so great as to rule out any acreable significance whatsoever. The number of ploughlands given in the text and in the Dublin Society volume (viz. 17) for this latter barony, as already stated, closely approximate. There are some 30,000 plantation acres in this barony with a statute equivalent of 48,264. Making allowance for a substantial acreage described as "unprofitable" the conclusion is reached that the "ploughlands" returned by the Civil Survey represented some former measure of valuation.

It may be added that though numerous Acts of the Irish Parliament from A.D. 1556 had directed the extending and making of ploughlands of "like rate, estimate and quantity" their inequality largely persisted as the basis of local taxation until the middle years of the 19th century. To the enquiry of the Select Committee of 1824 as to how a specific sum if presented to the county at large would be apportioned on the several baronies, the Kildare treasurer replied : "The several baronies are each rated at so many ploughlands, and these are again subdivided into minor denominations on which the sum to be raised is apportioned. In some baronies the minor denominations are rated by the acre, in others an old *modus* is established on the townlands."<sup>56</sup>

In the Journal of the Archaeological Society of Kildare the student has available the results of the research of many zealous investigators of the history of the county and its families. The Ordnance Survey Ms. Collection (R.I.A.) constitutes a further useful source which has been described for this county by O'Hanlon in the Journal of the Kilkenny Archaeological Society (New Series, vol. I, p. 294). At the conclusion of this contribution the author wrote in connection with the O.S. Memoir Papers for northern counties: "It is much to be regretted that the Government should allow all these valuable materials to remain in Ms., as, after the expense of compilation and collection has been defrayed it would only require the superintendence and direction of a few literary and scientific men and antiquaries to put them in a shape for publication . . ."

Old place-names and customs emerge in "The Rental Book of Gerald Fitzgerald, ninth Earl of Kildare Begun in the year 1518" and printed under the editorship of H. F. Hore in the Journal of the Kilkenny Archaeological Society (vols. V. VII. and VIII. consecutive). At page 110 (vol. VII.) it is stated: "We do not think it necessary to print in detail the various items comprised under the headings"—and there are

# xxviii

<sup>56</sup> Report Select Com. on Survey & Valn. of Irel. 1824.

many—therein specified. "These entries throw considerable light on the private affairs of the Earl, show how widely extended were his possessions, and ought to find a place in any future history of the house of Kildare." It is understood that the Director of the National Library (Dr. R. J. Hayes) has now acquired a micro-film of the entire rental.

A note is called for here on the subject of an article by Lord Walter Fitzgerald relative to the proprietors of "Monasterevin" in the 16th century (*Journal* Kildare Arch. Soc. vol. IX-1918-21). "It is stated," he says "in Harris's edition of Ware's Antiquities of Ireland (vol II p. 274) and in Archdall's *Monasteron Hibernicum* (p. 334) that on the suppression of the Cistercian Monastery of Monasterevin, its scite, precints and lands in Co. Kildare were granted by the Crown to George, Lord Audley, who assigned them to Sir Adam, Viscount Loftus of Ely. This statement is quite incorrect, and it has been unfortunately repeated in every work dealing with Monasterevin that has since been published... As a matter of fact there was no such person as George, Lord Audley, at this period..."

While Lord Walter gives the names of the Crown lessees from 1551 it may be pointed out here for the guidance of investigators that, according to Lodge's *Records of the Rolls*, a grant was made to "Sir George Tuchett Knt., Lord Awdeley," for ever of the late monastery or manor of "St. Evinus alias Rosglas" by patent dated 20th July 1605 under Privy Seal of 16 Feb. 1604.<sup>57</sup> An abstract of the grant is printed in the *Calendar* of Patent Rolls, James I, p. 74.

It is hoped that the present publication may lead to the recovery of the missing volume of the Civil Survey for the barony of "Ophaley" as likewise indeed of the duplicate set of the entire text believed to be in some private library. Certified copies, too, relating to baronies, parishes or lands would be of great worth.

I have to express my thanks to Mr. James F. Morrissey, former Deputy Keeper of the Public Record Office, for reading this introduction in Ms. To Mr. Breandán MacGiolla Choille, likewise, for his collaboration in the preparation of the Appendices. I am also indebted to Mr. Edward Keane, Genealogical Searcher, for the examination of memorials at the Registry of Deeds Office relative to the Alen estate.

R. C. S.

57 Records of the Rolls vol. II (vol. I of James I to 1610) ; the grant is indexed under the name "Audley."

#### COLUMPROSE AN

1423

# Specimen

# Commission for Surveying of Lands.<sup>1</sup>

THE said Commissioners,<sup>a</sup> by virtue of the authority and trust committed unto them in and by one Act of Parliament,<sup>3</sup> entitled, "An Act for the speedy and effectuall Satisfaction of the Adventurers for Lands in Ireland, and of the Arreares due to the Souldiery there, and of other publique Debts," do hereby authorize and appoint Henry Waddington, James Shane, Henry Greenoway, and Sebastian Brigham, Esgrs.,4 or any three or more of them, to hold and keep one or more courts of survey, for inquiring and finding out of all and every the honors, baronies, castles, mannors, messuages, lands, tenements, rents, annuities, reversions, remainders, possessions, and other hereditaments whatsoever, which at any time since the twenty-third day of October, in the year 1641, did belong unto any person or persons, whose lands upon the said 23rd day of October were, or at any time since are forfeited to the Commonwealth by vertue of an Act of Parliament, entituled, " An Act for the speedy and effectual Reducing of the Rebels in his Majestie's Kingdome of Ireland to their due Obedience to his Majestie and the Crown of England,"<sup>5</sup> or by any other Act or Acts of Parliament, <sup>6</sup> and likewise to inquire of and find out all such honors, baronies, castles, manors, lands, tenements, rents and hereditaments belonging unto the Crown in the year 1630, or at any time since; and also to inquire of and find out all honors, baronies, castles, mannors, lands, tenements, rents, or other hereditaments, lately belonging to any archbishop, bishop, dean, dean and chapter, or other officer, belonging to that hierarchy in Ireland, in the right of his archbishoprick, bishoprick, deanery or office aforesaid, within any of the baronies of Kilkeny, Rathconrath, Demifoore, Moyashell or Moycashell, Moygoish, Corkerry, Delvin, Ffarbill, territory of Birrawny, lands of Moydrum, within the county of Westmeath, together with all houses, edifices, timber, woods, mines, and other appurtenances belonging to all and every the premises within the county and places aforesaid; and to survey the same and make returne thereof distinctly by themselves, that is to say, forfeited lands, with the appurtenances, by themselves; Crown lands, with the appurtenances by themselves; and lands belonging to the said hierarchy' by themselves. In the holding and keeping of which courts of survey, the said Henry Waddington, &c., or any three or more of them, are hereby authorized and required to send for such persons as they shall judge any way able to informe them concerning the premises to come before them, and examine the said persons, upon oath, for the

<sup>&</sup>lt;sup>1</sup> Taken from Petty's *History of the Down Survey*, Edited by T. A. Larcom, pp. 382-386. <sup>2</sup> Charles Fleetwood, Miles Corbett, John Jones.

<sup>&</sup>lt;sup>3</sup> 26th September, 1653.

<sup>&</sup>lt;sup>4</sup> These names agree with those set out by Hardinge Surveys in Ireland, pp. 60-61.

<sup>5 17</sup> Charles I.

<sup>•</sup> The Acts are recited in the Commission of 22nd June, 1653 (Firth and Rait : Acts and Ordin. : p. 741).

# COMMISSION FOR SURVEYING OF LANDS

better discovery of what they know in and about the said premises. And it is further ordered, that in making returns of the said survey the said Henry Waddington, &c., doe observe and put in execution the instructions hereunto annexed; and that before they doe act anything by vertue of this commission, they doe take the oath ensuing, viz.: "You shall faithfully promise and swear, in the presence of the great and mighty God, that you shall well and truly execute the power and trust to you committed, by vertue of this commission and instructions, according to the best of your skill and knowledge." And the said Henry Waddington and James Shane are to administer the said oath each unto other. And they, or any one or more of them, having so taken the said oath, are hereby authorized to administer the same unto the rest of the persons hereby appointed for the execution of this commission and instructions, as aforesaid.

## DATED AT DUBLIN, THE 2ND OF JUNE, 1654.

Instructions to be observed by Henry Wadington, James Shane, Henry Greenoway, and Sebastian Brigham, Esqrs., in the Holding and Keeping of Courts of Survey of the Honors, Baronies, Castles, Lands, Tenements and Hereditaments, in and by the annexed Commission given them in Charge to survey, and in the surveying of the same accordingly.

You are forthwith, upon receipt of your commission, to meet in some convenient place within the said county, to take the oath prescribed in your said commission, for the due execution of the trust thereby committed unto you, and to consider in what barony or place you shall judge it most convenient to appoint the first court of survey to bee kept, in order to the prosecution of your said commission, and accordingly to appoint time and place for that end. And for the more effectual performance of the said service, you are authorized to adjourne from time to time, and from place to place, in such manner as you shall judge to bee most conducible to the speedy and effectuall discharge of the said work. And in the first place you are to survey, according to the tenor of your commission and these instructions, the baronies of Clonlownan, Moycashell, Moygoish, Corkerry, Delvin, Ffarbill, territory of Birawny, and lands of Moydrum adjoyning thereunto, being the baronies that are fallen by lot to the souldiery within the said county.

You are with all convenient speed to enter into and upon all and every the honors, baronies, mannors, castles, messuages, and other the lands, tenements, and hereditaments whatsoever mentioned in your commission, lying within the said county of Westmeath. And by your oathes of good and lawfull men, and by all other lawfull wayes and meanes, you are to inquire and find out the premises, and every of them, with their and every of their appurtenances. And you are to view and survey the same, or cause the same to be viewed and surveyed, so as the premises and every of them may (either by your own view, or by the view and testimony of good and lawfull persons, upon oath) bee certainly, distinctly, and entirely known from other lands, by their respective qualities, quantities, or number of acres by estimation (according to one and twenty foot to the perch, and one hundred and sixty perches to the acre), also by their names, scituacion, parish, or place where the same doe lye, with their respective meets and bounds ; the bogs, woods, and barren mountains,

xxxii

belonging to the respective premises, or any of them, being mentioned, and the quantity thereof estimated and distinguished from the profitable lands in the said survey. And for the better execution of your said commission, you are, as often as you see cause, to summon one or more juries, and to give them in charge to inquire and find out all and every the particulars of these instructions, and to cause such juries, when and as often as you shall judge if necessary, to view and tread the meets and bounds of the premises, and to forme all such other matters and things as are perfectly inquirable in courts of survey, as you shall give the same in charge unto them.

You are, by the like waies and meanes, to inquire of and find out the true yearly value of the premisses, and of every of them, as the same were lett for, or worth to be lett, in the year 1640, or at any time before; and also what part of the premisses are chargeable with any pious and charitable use or uses; and also to inquire of and survey, or cause to be surveyed, the buildings, houses, edifices, timber, woods, open quarries, or mines, upon the premisses—and to make true and particular returns of the same in your bookes of survey.

You are to call before you all such persons as now are, or formerly have been, stewards, bayliffs, reeves, or collectors of rents, issues, revenues or profits of the premises, or any part thereof; and likewise all such persons as now are, or formerly have been, tenants of the premises, or any part thereof, and also such other persons as you conceive may best know the premisses, or any of them, or as many of the said persons as you can conveniently summon to appear before you, and to examine them upon oath concerning the meets and bounds of the premisses, and concerning the rents, issues, profits, valuations, royalties, perquisites of courts, tythe, or impropriations, rights, titles, and other emoluments unto the premises, or any of them, belonging or appertaining, or held, or enjoyed with the same, as parte, parcell, or member thereof, or appendant to the same, together with their and every of their particular values, which you are distinctly to returne in your bookes of survey as aforesaid.

You are further strictly to inquire and examine as aforesaid what court-rolls, rentalls, bookes of survey, books of accompts, or what other records, evidences, or writings touching every the premises or any part of them, any of the said persons have come to the knowledge of ; and where and in whose custody the same do remayne ; which said court-rolls, rentalls, bookes of accompt, or other records, evidences, and writings you are to demand and receive into your custody.

In returning your survey of any honors, mannors, lands, tenements, or hereditaments, belonging to the Crown, or to archbishops, bishops, deans, deans and chapters, or other officers belonging to that hierarchy, you are particularly to inquire, by your waies and means aforesaid, what leases are in being of any part of the said last-mentioned premisses, when the same did respectively commence, for what terme granted, to whom the same were so granted, what rents and other duties were reserved thereupon, who are the present tenants of such lands so granted, and in whose right they hold the same, and when and from whom such right is or hath been made over unto them, or unto the persons for or from whom they hold the same respectively.

In case you find variance in the evidence which shall be given, touching the extent or valuation of the premises, or any part of them, or any other particular given in

C

## COMMISSION FOR SURVEYING OF LANDS

charge, and if the said variation or difference bee considerable, or if you conceive the evidence to differ from truth to the prejudice of the Commonwealth, or any other person, you are in those cases, as well by your own view as by such other good waies and meanes as you judge fitt, to informe yourselves of the truth in such particulars, and to certify as well the said evidence at large as your own judgment touching those particulars with the reasons inducing you to vary from such evidence.

Where you shall find no possibility, by reason of the wastnes or depopulation of the country, to make so particular a survey as is directed, or to inform yourselves so exactly of the meets, bounds, or other certenties of the premisses, or any of them, as is before required, you are in such cases to use your best wayes and meanes you can for the discovery of all and every the particulars herein given you in charge, and to certify upon all such particulars the manner of your proceedings and the causes why you cannot returne the said survey of them according to the instructions given you.

And because it is required that the quantity or number of acres contained in the premisses, and in every part or parcell of them, should be distinctly and particularly admeasured, you are, therefore, out of the survey taken by you of the premises, and every part of the same, to cause an abstract to bee drawn, containing the names of all and every such parcells of land as shall bee by you surveyed in every respective barony, according to the tenor of your commission, with their respective bounds and meets, and the parishes or places where the same do respectively lie, not mentioning the quantity or value of the same ; and the said abstract so drawn you are to deliver to such persons as shall be authorized and commissioned to admeasure the same. In which abstract you are to distinguish which of the said lands are forfeited lands, and also which lands are Crown lands, and which lands are lands lately belonging to any archbishop, bishop, dean, dean and chapter, or other officers of that hierarchy to the end the same may be distinctly admeasured, and distinct plotts returned of the same.

And for the better assistance of the said persons who shall be appointed to admeasure the premisses, or any part of them, you are hereby authorized and required by warrants under your hand, to appoint (out of the inhabitants of the said county), such and so many fitt persons as shall be judged necessary to attend the said surveyors in admeasuring of the premises, or any parts thereof, for to show and tread out the meets and bounds of any of the said lands respectively; and also to informe and make known, as often as there shall be occasion, the meets of the several baronies and parishes, and the course that the said meets and bounds doe runne.

And for the more full and better discovery of the interest of the Commonwealth in or out of lands in the said county, you are further authorized and appointed to inquire what other lands in any of the baronies aforesaid are claymed by any English or Protestants, how meared, scituate, and bounded, and in what parishes or places respectively the said lands doe lye, what number of acres such lands so claymed do respectively conteine by estimation, according to the measure of 21 floot to the pole, and 160 poles to the acre ; what leases, annuities, rents or other profits are made off, or is issuing or of right ought to issue out of the same to the Commonwealth, in right of any person or persons who have forfeited their interests in the same to the Common-

xxxiv

wealth; which you are likewise to return in your survey, therein setting down the particular yearly values of every such lease, annuity, rent, or other profitt.

Having finished the survey of every the said baronies within the said county, according to the aforementioned rules and instructions given you, you are to cause the same to bee fairly ingrossed in one or more bookes, setting down the survey of each barony by itself, and to return the same, attested under your hands, or the hands of any three or more of you, together with this Commission, and instructions, close sealed up, to the surveyor-generall, and a duplicate thereof, in like manner fairly ingrossed, attested and sealed up, to the register for forfeited lands in Ireland,—at Dublin, together with all records, evidences, and writings which shall come to your hands concerning the premisses or any part of them. In the returne, transcription or making up of which survey, or in any other thing relating to the premisses, you are further to observe such instructions as shall bee sent you by the said commissioners of the Commonwealth, or by the surveyor-generall.

You are to use all expedition in the execution of the aforementioned instructions, that the service of the Commonwealth may not bee retarded thereby; and for the more effectual performance of the severall duties herein directed, you are hereby authorized to employ such and so many persons under you for writing, ingrossing, and transcribing of such dispositions, surveys, and duplicates, as you are to take and returne by vertue of the above said commission, and to give to each of them such allowance as you shall think fit, provided no unnecessary or immediate charge bee contracted thereby upon the Commonwealth; and that no one person receive for his paines in writing or transcribing the depositions and surveys as aforesaid above the rate of twenty shillings per week.

Lastly, you are not without speciall lycense or order in writing from the said commissioners to discover to any person the particular values, extent, or the like certeinties of the premisses to bee by you surveyed, according to this commission, other than what was before directed to such as shall bee appointed to admeasure any part of the said premisses, nor to keep any coppies of the same with your selves or with any of those that shall bee employed by you.

DUBLIN, 2 JUNE, 1654.

C. F. (CHARLES FLEETWOOD). M.C. (MILES CORBETT). J. J. (JOHN JONES).

### COULD BE ROY TO BUE YOU ROUP INTO S

1000

# Note on the MS. Materials for the Civil Survey of 1654-56.

(Public Record Office and Quit Rent Office, Ireland).

In the Headfort Collection of Records purchased by the Commissioners of Woods Forests and Land Revenues of the Crown in 1837 there were several volumes (portion of a complete set) of the Civil Survey made of certain counties of Ireland in the year 1654-5; these volumes were then deposited in their Quit Rent Office, Dublin.

This Quit Rent Office collection of Survey Books included all the barony volumes for the Counties of Donegal, Limerick, Londonderry, Meath, Tipperary, Tyrone, Waterford, Dublin (except Newcastle and Uppercross), Kildare (except Ophaley), and Wexford (except Forth). Detailed lists of these barony volumes are given in a report on the Headfort Collection, printed in the Reports of the Irish Record Commissioners, Vol. II, pp. 21-24.

The Civil Survey was undertaken for seventeen other counties; but it would appear that any Surveys for these counties perished in the fire in the Surveyor-General's Office (Essex Street, Dublin), in 1711.

The Civil Survey consists of Returns of the extent and value of the forfeited lands. It contains very many facts not noted in the particulars and tables accompanying the subsequent mapped Down Survey which was throughout facilitated by the Abstracts made from the Civil Survey.

The Commissioners of Woods, Forests and Land Revenues, at the instance of Mr. J. Harper Scaife, the Superintendent of their Dublin Office, offered this Quit Rent Office Collection of Civil Survey Volumes to the Public Record Office of Ireland, on condition that copies of these Volumes should be prepared in the Public Record Office and furnished to them for constant use in the Quit Rent Office, Dublin.

Mr. James Mills, Deputy Keeper of the Records, gladly accepted the offer. Copies were prepared at the Public Record Office during the years 1900-1910, fresh batches of Civil Survey volumes being deposited there after copies of volumes in the previous batch had been furnished to the Quit Rent Office. By the close of 1910, this work was completed; all the original Civil Survey Books were deposited in the Public Record Office, and copies of them, as stipulated, had been furnished to the Quit Rent Office.

The Quit Rent Office also received a copy of an official copy of the Civil Survey of the barony of Clanmorris, Co. Kerry, presented to the Public Record Office during the above period; the original Survey is not forthcoming.

These volumes were a very important addition to the Records of the Land Settlement under the Commonwealth already in the Public Record Office. They were then available for public inspection, with every facility. They were highly useful as regards local history

## xxxviii MANUSCRIPT MATERIALS FOR THE CIVIL SURVEY OF 1654-56.

and as to certain questions of title. They were specially valuable for topography, the Surveys of some counties being particularly rich in boundary names and place names now often obsolete, or till now unknown.

The principal reason for their transfer was that Records of such value ought to be deposited in the Public Record Office. There they perished in the Summer of 1922.

Happily the Civil survey copies furnished to the Quit Rent Office, and now deposited there, substantially counter-balance that loss; some of them were compared with the originals by Mr. James Mills, then Deputy-Keeper of the Records, and the remainder by the writer of this Note, then Certifying Officer. All may be accepted as true and authentic copies o the originals destroyed in the year 1922.

# MICHAEL J. MCENERY,

Certifying Officer, P.R.O., 1899–1910 Assistant Deputy-Keeper, 1912–1914. Deputy Keeper of Records and Keeper of State Papers, 1914–1921.

11 March, 1931.

# MS. MATERIALS FOR THE CIVIL SURVEY OF 1654-56.

THE CIVIL SURVEY (1654-6) was made for twenty-seven counties and comprehended the whole of Munster, with the exception of county Clare, the whole of Ulster, with the exception of the barony of Farney, county Monaghan, all of Leinster, and part of Connacht, namely, the county of Leitrim. What has survived, so far as can be ascertained, is exhibited in the following statement comprehending the whole or part of eleven counties. To this list is now added the Civil Survey of the barony of Muskerry, Co. Cork, that of Kilkenny city and that of part of Clanmaurice barony, Co. Kerry.

PROVINCE	County and Baronies	Date of Commission	Dates of Inquisitions	Observations
MUNSTER	TIPPERARY Ikerin Eliogarty Illeagh Slievardagh and Compsy Middlethird Iffa and Offa Upper Ormond Lower Ormond Kilnamanagh Kilnalongurty Clanwilliam Arra and Owny Town of Clonmel Church and Crown Lands (Fourteen volumes)	2nd June 1654	26th July 1654 24th ,, ,, ,, 24th ,, ,, ,, 2nd October 1654 28th July 1654 21st February 1654-5 13th September 1654 5th September 1654 6th October 1654 25th February 1654-5 24th July 1654 20th August 1655 {24th 26th 27th and 28th July 1654	Complete baronial

# MANUSCRIPT MATERIALS FOR THE CIVIL SURVEY OF 1654-56 xxxix

Province	County and Baronies	Date of Commission	Dates of Inquisitions	OBSERVATIONS
MUNSTER— Con.	LIMERICK Clanwilliam	2nd June 1654	danc g	There is no separate volume for Crown and Church lands in this collection.
	Connelloe Cuanagh Coshmay Costlea Kenry Owthynbegg Pobblebrien Small County Kilmallock Town		22nd August 1655	
	and Liberties Limerick Liberties (North and South) (Twelve volumes)	-		
	WATERFORD Coshmore and Coshbride Deacyes Galtier Glanehery Middlethird Upperthird Liberties of Waterford	2nd June 1654	ıst February 1654–5	Though in the Head- fort collection before its purchase by the Commrs. of Woods and Forests the Civi Survey of the Crown and Church lands was not amongst the vol- umes transferred. It
	(Seven volumes) KERRY Clanmaurice (one volume) (part)	28th July 1654	(Date not disclosed in Quit Rent Office copy of certified copy which was presented to the Record Office)	reached the Record Office ultimately, however, but was not copied for Q.R.O. See Hardinge, Surveys in Ireland, page 17.
ULSTER	TYRONE Clogher Dungannon Omagh Strabane (Four volumes)	28th July 1654	8th March 1654-5	The Church lands are included in each vol- ume.
	DONEGAL Boylagh and Bannagh Ennishowen KilmcCrenan Raphoe Tirhugh (Five volumes)	28th July 1654	8th March 1654-5	ditto ditto
	DERRY Town and Liber- ties and barony of Coleraine, Ken- aght, Loughins- holin, Tirkerin and Liberties of Derry (Four volumes)	28th July 1654	8th March, 1654-5	ditto ditto

# x1 MANUSCRIPT MATERIALS FOR THE CIVIL SURVEY OF 1654-56

Province	County and Baronies	Date of Commission	Dates of Inquisitions	Observations
LEINSTER	DUBLIN Balrothery Castleknock Coolock Nethercross Rathdown (Five volumes)	4th October, 1654	3rd November 1655	Baronies of Newcastle and Upper Cross wanting. The Church lands are included in each volume.
	KILDARE Carbury Clane Connell Ikeathy and Oughterenny Kilcullen Kilkea and Moone Naas Narragh and Reban Salt Church Lands (Ten volumes)	20th September, 1654	Certificates signed by three commissioners in each instance, but date not recorded.	Barony of Ophaley wanting.
	MEATH Deece Dunboyne Duleek Half-Foore Kells Mohergallion Moyfenrath Navan Ratoath Skreeen {Slane and the ten poles in County Cavan Lune (Twelve volumes)	2nd June 1654	23rd March 1654-5	There is also in this collection a "Valua- tion and return of ye towne of Kells" taker under instructions dated "18th day of ffebruary in fifteent year of his Matie Raigne." In all thir teen volumes for the County. At the end of the volume for the barony of Mohergal lion, there is a list o the lands belonging in the See of Armagh.
	WEXFORD Ballagheene Bantry Bargy Gorey Scarawalsh and Enniscorthy town and Liberties Shillbyrne Shillbyrne Shillbyrne Shillbyrne Shillbyrne Shillbyrne Shillbyrne Shillbyrne Shillbyrne Shillbyrne Shillbyrne Shillbyrne	26th July 1654	29th January, 1654-5	Barony of Forth wanting.

# Civil Survey of Kildare, Vol. VIII.

# TABLE OF CONTENTS

.

PAGE

I

THE BARONY OF SALT

PARISHES :

PAG	E	PAGE		PAGE
LARAGHBRINE .	4 STRAFFAN	. 15	CASTLEDELAN .	25
TEIGHTOOE .	9 DONOGHCOMPER	. 17	KILL .	26
LEIXLIP . I	2 KILDROUGHT	. 20	KILHILE [KILTEEL	] 29
Confy . 1	3 KILLADOWEN	. 23	OUGHTERARD .	30
INDEX OF PROPRIETO	ORS (" Irish Papist ")			34
INDEX OF PROPRIETO	ORS (English Protesta	unt) .		34
INDEX OF LANDS				35
INDEX OF WOODS AN	ID OF COMMONS	• • •	menose: in	36
INDEX OF OBSERVAT	IONS	sy esor.	TORYTORY TO ST	37
101				
THE BARONY OF NAM	AS		Partent in 24	39
PARISHES :				
PAG	E	PAGE		PAGE
RATHMORE . 4	2 YEOGOGSTOWNE	· 54	Bowdingstowne	61
TIPPER 4	6 BRENOCKSTOWNE	55	Sherlockstowne	63
KILL 4	8 COTLANDSTOWNE	56	CARDIFFSTOWNE .	64
KILLISHAE , 4	9 GILTOWNE	• 57	Johnstowne .	64
CARNALLWAY . 5	2 WHITE CHURCH	• 59	NAAS	65

xlii T.	ABLE OF CONTENTS		
INDEX OF BRODDIETORS	(((T.:.) D		PAGE
INDEX OF PROPRIETORS		• • • •	69
INDEX OF PROPRIETORS	6 (English Protestant)		69
INDEX OF LANDS	and the second second		70
INDEX OF WOODS AND	OF COMMONS	uno nali	71
INDEX OF OBSERVATION	ís		71
THE HALF BARONY OF	KILCULLEN		73
PARISHES :			
Kilcullen	PAGE . 76   TULLY .		PAGE
			78
INDEX OF PROPRIETORS			80
INDEX OF PROPRIETORS	(English Protestant)		80
INDEX OF LANDS			80
INDEX OF OBSERVATION	ís		80
THE BARONY OF NARRA	GH AND REBAN .		81
TITTOTTO			
PARISHES:	I tokali okoj j 2900		
PAGE	PAGE	an and the second	PAGE
PAGE CHURCHTOWNE . 84	Kilberry . 87	Timolin	.96
PAGE CHURCHTOWNE . 84 St. John's Hospital 85	Kilberry . 87 Pontstowne . 91	USKE	.96 97
PAGE CHURCHTOWNE . 84	Kilberry . 87		.96
PAGE CHURCHTOWNE . 84 ST. JOHN'S HOSPITAL 85 ST. MICHAEL'S . 86	Kilberry . 87 Pontstowne . 91 Narraghmore . 92	USKE	96 97 98
PAGE CHURCHTOWNE . 84 ST. JOHN'S HOSPITAL 85 ST. MICHAEL'S . 86 INDEX OF PROPRIETORS	KILBERRY . 87 PONTSTOWNE . 91 NARRAGHMORE . 92 S ("Irish Papist")	USKE	96 97 98 100
PAGE CHURCHTOWNE . 84 ST. JOHN'S HOSPITAL 85 ST. MICHAEL'S . 86 INDEX OF PROPRIETORS INDEX OF PROPRIETORS	KILBERRY . 87 PONTSTOWNE . 91 NARRAGHMORE . 92 S ("Irish Papist")	USKE	96 97 98 100 100
PAGE CHURCHTOWNE . 84 ST. JOHN'S HOSPITAL 85 ST. MICHAEL'S . 86 INDEX OF PROPRIETORS INDEX OF PROPRIETORS INDEX OF LANDS.	KILBERRY       .       87         PONTSTOWNE       .       91         NARRAGHMORE       .       92         6       (" Irish Papist ")       .         6       (English Protestant)       .	USKE	96 97 98 100
PAGE CHURCHTOWNE . 84 ST. JOHN'S HOSPITAL 85 ST. MICHAEL'S . 86 INDEX OF PROPRIETORS INDEX OF PROPRIETORS	KILBERRY       .       87         PONTSTOWNE       .       91         NARRAGHMORE       .       92         6       (" Irish Papist ")       .         6       (English Protestant)       .	USKE	96 97 98 100 100
PAGE CHURCHTOWNE . 84 ST. JOHN'S HOSPITAL 85 ST. MICHAEL'S . 86 INDEX OF PROPRIETORS INDEX OF PROPRIETORS INDEX OF LANDS . INDEX OF OBSERVATION	KILBERRY.87PONTSTOWNENARRAGHMORE5("Irish Papist").6(English Protestant)	USKE	96 97 98 100 100 101 102
PAGE CHURCHTOWNE . 84 ST. JOHN'S HOSPITAL 85 ST. MICHAEL'S . 86 INDEX OF PROPRIETORS INDEX OF PROPRIETORS INDEX OF LANDS . INDEX OF OBSERVATION THE BARONY OF KILKA	KILBERRY.87PONTSTOWNENARRAGHMORE5("Irish Papist").6(English Protestant)	USKE	96 97 98 100 100
PAGE CHURCHTOWNE . 84 ST. JOHN'S HOSPITAL 85 ST. MICHAEL'S . 86 INDEX OF PROPRIETORS INDEX OF PROPRIETORS INDEX OF LANDS. INDEX OF OBSERVATION THE BARONY OF KILKA PARISHES:	KILBERRY       .       87         PONTSTOWNE       .       91         NARRAGHMORE       .       92         S       ("Irish Papist")       .         S       (English Protestant)       .         NS       .       .         E       AND MOONE       .	USKE	96 97 98 100 100 101 102 103
PAGE CHURCHTOWNE . 84 ST. JOHN'S HOSPITAL 85 ST. MICHAEL'S . 86 INDEX OF PROPRIETORS INDEX OF PROPRIETORS INDEX OF LANDS . INDEX OF OBSERVATION THE BARONY OF KILKA PARISHES : PAGE	KILBERRY       .       87         PONTSTOWNE       .       91         NARRAGHMORE       .       .         S       ("Irish Papist")       .         S       (English Protestant)       .         IS       .       .         PAGE       .       .	Uske	96 97 98 100 100 101 102 103 PAGE
PAGE CHURCHTOWNE . 84 ST. JOHN'S HOSPITAL 85 ST. MICHAEL'S . 86 INDEX OF PROPRIETORS INDEX OF PROPRIETORS INDEX OF LANDS . INDEX OF OBSERVATION THE BARONY OF KILKA PARISHES : PAGE CASTLEDERMOTT 106	KILBERRY       .       87         PONTSTOWNE       .       91         NARRAGHMORE       .       92         S       ("Irish Papist")       .         S       (English Protestant)       .         NS       .       .         E       AND       MOONE         GRANY       .       .	Uske Davidstowne	96 97 98 100 100 101 102 103 PAGE 120
PAGE CHURCHTOWNE . 84 ST. JOHN'S HOSPITAL 85 ST. MICHAEL'S . 86 INDEX OF PROPRIETORS INDEX OF PROPRIETORS INDEX OF LANDS . INDEX OF OBSERVATION THE BARONY OF KILKA PARISHES : PAGE	KILBERRY       .       87         PONTSTOWNE       .       91         NARRAGHMORE       .       .         S       ("Irish Papist")       .         S       (English Protestant)       .         IS       .       .         PAGE       .       .	Uske	96 97 98 100 100 101 102 103 PAGE 120 121
PAGE CHURCHTOWNE . 84 ST. JOHN'S HOSPITAL 85 ST. MICHAEL'S . 86 INDEX OF PROPRIETORS INDEX OF PROPRIETORS INDEX OF LANDS . INDEX OF OBSERVATION THE BARONY OF KILKA PARISHES : PAGE CASTLEDERMOTT 106 DONMONACKE . 109	KILBERRY       .       87         PONTSTOWNE       .       91         NARRAGHMORE       .       92         S       ("Irish Papist")       .         S       (English Protestant)       .         NS       .       .         E       AND MOONE       .         GRANY       .       .         KILLELAN       .       .	Uske	96 97 98 100 100 101 102 103 PAGE 120 121 122
PAGE CHURCHTOWNE 84 ST. JOHN'S HOSPITAL 85 ST. MICHAEL'S 86 INDEX OF PROPRIETORS INDEX OF PROPRIETORS INDEX OF LANDS. INDEX OF OBSERVATION THE BARONY OF KILKA PARISHES: PAGE CASTLEDERMOTT 106 DONMONACKE 109 TANKARDSTOWNE 111	KILBERRY       .       87         PONTSTOWNE       .       91         NARRAGHMORE       .       92         S       ("Irish Papist")       .         S       (English Protestant)       .         NS       .       .         E       AND MOONE       .         GRANY       .       .         KILLELAN       .       .         MOONE       .       .	Uske Davidstowne	96 97 98 100 100 101 102 103 PAGE 120 121 122

TABLE OF CONTENTS	xliii
	PAGE
	123
INDEX OF PROPRIETORS (English Protestant)	123
INDEX OF LANDS	123
INDEX OF OBSERVATIONS	124
CHI	Q.m
THE BARONY OF CONNELL	125
PARISHES:	- 4
PAGE     PAGE       GREAT CONNELL     128       LADYTOWNE     130       OULD CONNELL     132       (Island of Allen)         PAGE       Image: Page	PAGE 135 138
INDEX OF PROPRIETORS ("Irish Papist")	140
INDEX OF PROPRIETORS (English Protestant)	140
INDEX OF LANDS	140
INDEX OF OBSERVATIONS	141
It we want was selected at the	CI ILI
Six an absolute and the second so an	
THE BARONY OF CLANE	143
PARISHES :	143
PARISHES : PAGE PAGE P	AGE
PARISHES: PAGE PAGE PAGE P CLANE . 147 CAROUGH . 156 TYMOCHOE .	AGE 160
PARISHES : PAGE PAGE P	AGE
PARISHES : PAGE PAGE PAGE P CLANE . 147 CAROUGH . 156 TYMOCHOE . BRIDE'S CHURCH 152 DOWNEINGS . 158 BALLYNEFAE .	AGE 160
PARISHES : PAGE PAGE PAGE P CLANE . 147 CAROUGH . 156 TYMOCHOE . BRIDE'S CHURCH 152 DOWNEINGS . 158 BALLYNEFAE .	AGE 160 162
PARISHES:       PAGE	AGE 160 162 165
PARISHES:       PAGE	AGE 160 162 165 165 166
PARISHES:       PAGE	AGE 160 162 165 165 166 167
PARISHES:       PAGE	AGE 160 162 165 165 166
PARISHES:       PAGE	AGE 160 162 165 165 166 167 167
PARISHES:       PAGE       PAGE       PAGE       F         CLANE       147       CAROUGH       156       TYMOCHOE       F         BRIDE'S CHURCH       152       CAROUGH       158       TYMOCHOE       F         INDEX OF PROPRIETORS ("Irish Papist")	AGE 160 162 165 165 166 167 167
PARISHES:       PAGE	AGE 160 162 165 165 166 167 167 169 2AGE
PARISHES:       PAGE       PAGE       PAGE       F         CLANE       147       CAROUGH       156       TYMOCHOE       BALLYNEFAE       F         BRIDE'S CHURCH       152       DOWNEINGS       158       TYMOCHOE       BALLYNEFAE       F         INDEX OF PROPRIETORS ('' Irish Papist '')       .       .       .       .       .       .         INDEX OF PROPRIETORS (English Protestant)       .       .       .       .       .       .         INDEX OF LANDS       .       .       .       .       .       .       .       .         INDEX OF VOODS AND OF COMMONS       .       .       .       .       .       .       .       .         INDEX OF OBSERVATIONS       .       .       .       .       .       .       .       .       .         INDEX OF OBSERVATIONS       . <td< td=""><td>AGE 160 162 165 165 166 167 167 169 PAGE 185</td></td<>	AGE 160 162 165 165 166 167 167 169 PAGE 185
PARISHES:       PAGE	AGE 160 162 165 165 166 167 167 167 169 PAGE 185 187

xliv TA	BLE OF CONTENTS		
INDEX OF PROPRIETORS	(" Irish Papist ")		PAGE
INDEX OF PROPRIETORS			. 191
INDEX OF LANDS		Caller La Sta	. 191
INDEX OF WOODS AND (	OF COMMONS		. 192
INDEX OF OBSERVATIONS			. 193
THE BARONY OF IKEATH	IY AND OUGHTERENNY		. 195
PARISHES :	15 marsh 19		
PAGE CLONCURRY . 198	PAGE DONEDAE . 204	CLONSHANBOE	PAGE . 211
SKULLOGSTOWNE 203	MAYNHAM . 206	KILCOCK	. 212
DONMURCHILL . 204	BALRAINE . 208		
COMMONS AND WOODS B		RONY .	. 216
INDEX OF PROPRIETORS		10002-01-02	. 217
INDEX OF PROPRIETORS	(English Protestant) .	avertano teu	. 217
INDEX OF LANDS			. 217
INDEX OF OBSERVATIONS	5	as in view	. 218
CHURCH LANDS-COUNTY	KILDARE .		. 219
BARONIES :			
PAGE	PAGE	Caller	PAGE
KILKEA AND MOONE 221 NARRAGH & REBAN 221	KILCULLEN . 224 CARBRIE 224	CLANE . NAAS .	· 225 · 226
OFFALY . 222	CONNELL 224	Salt .	. 227
IKEATHY	AND OUGHTERENNY PAGE	229.	
APPENDIX A:			
INDEX OF CHURCH LAN	NDS		. 234
INDEX OF LESSEES			. 235
APPENDIX B:			
THE BARONY OF OPHA			
	k of Survey and Distributio	n	. 237
INDEX OF LANDS	10 m m m m m m m m m m m m m m m m m m m		. 243
INDEX OF PROPRIETOR	RS (A.D. 1641)	• and the sector	. 244

# LIST OF ABBREVIATIONS

al	P. Rug			alias
I.p. Ir. pa	. }			Irish papist
pcell.	-		÷	parcel •
pt.				part
Ptest				protestant
qr.	•			quarter
sd.				said
sevall				several
sterg				sterling
wch.	Ten, Cat	-		which
W <sup>th</sup>	per f			with
ym				them
yt				that
		-	23.	
				the fail and Pape
C.S.	1.10	•	•	Civil Survey
0.S.				Ordnance Sheet
P.R.C	).		1	Public Record C
0.00				Onit Dant Office

O.S...Ordnance SheetP.R.O...Public Record OfficeQ.R.O...Quit Rent OfficeS. & D...Survey & Distribution

The manual reaction build on the second state

# NOTE ON MAPS

The outline Map of Kildare, showing Boundaries of Baronies A.D. 1655-56, prefixed to this volume, is intended to aid the historical student by showing the relative positions and extent of these historic divisions. A few modern place-names have been added to serve as additional guiding points.

The Civil Survey, A.D. 1654-56, was followed by the Maps of The Down Survey A.D. 1655-58 made under the direction of Dr. (later Sir) William Petty, Surveyor-General.

As for other counties, the ten large-scale Barony Maps of The Down Survey for Kildare have been reproduced, full size, from the set now in the Bibliotheque Nationale, Paris. They will be found most useful in connection with the Civil Survey *Prices* :—Uncoloured 3s. 6d. each; coloured as in the Paris Maps 7s. 6d. each.

The following Ordnance Survey maps and plans will in varying ways be also of use :---

COUNTY INDEX MAPS TO THE 6-INCH SHEETS—showing Barony and Parish boundaries (scales from  $1\frac{1}{2}$  miles to 3 miles to 1 inch). Price 5s. od.

THE COUNTY "QUARTER-INCH" MAP. 1:253440-4 miles to 1 inch. (In sheets 18" x 12")-

- (a) In five colours—paper flat 2/6; folded and covered, 3/-; linen backed flat 3/-; folded and covered 3/6.
- (b) In two colours-paper flat 2/6; folded 3/6.

Sheets of the "HALF-INCH" MAP OF IRELAND;  $1:126720-\frac{1}{2}$  inch to 1 mile (in sheets  $27'' \times 18''$ )—Published in two forms—(a) Hillshaded, (b) layers. Prices (for both forms)—Paper flat 3/-; Paper folded and covered 3/6; Linen backed flat 3/6 Linen backed, folded and covered 4/6.

Sheets of the "ONE-INCH" MAP OF IRELAND. 1:63360—1-inch to I mile (in sheets  $18'' \ge 12''$ ): In five colours—Paper flat 1/6; Paper folded and covered 2/6; Linen backed flat 2/6; Linen backed folded and covered 3/-.

In outline (with contours)-Paper flat 3/-; Paper folded and covered 3/6.

Combined sheets of the coloured Edition in sheet sizes greater than  $18'' \times 12''$  are available at prices ranging from 2/- paper flat to 3/6 linen backed folded and covered.

TOWNLAND MAPS (Published by Counties):

I: 2500-25.344 inches to I mile (in sheets 36" x 24"-popularly known as 25inch plans.

These plans show all classes of detail and the area of each enclosure is given in statute acres; price 7/6.

I: 10560—6-inches to I mile (in sheets  $36'' \ge 24''$ ): These sheets show all detail including field boundaries as in the case of the I: 2500 (25.344 inch) plans, except that the area of townlands only are given in statute acres, roods and perches; price 7/6;

All Ordnance Survey Publications may be purchased from the Ordnance Survey Office, Phoenix Park, Dublin; or the principal Agent: The Government Publications Sale Office, G.P.O. Arcade, Henry Street, Dublin; and Agents in principal cities and towns.

# NOTE ON MAPS

The outline Map of Eliphone phowener standarment of merchants of merchants in a second proproduced to this volume, is intended to and the bisquerical studies in the dealers and estimate positions and extend of these initials threatenes. If the dealers phose-merces bases have added in service as adout and evidence points.

The Civil Statisty, A.D. 1042 the was followed by the Maps of the Doute Survey of A.D. 1653-58 made jumilet the direction of Dy. safet 5h William Patty, Servey of Council

As for other committee this ten large-scale Harney Maps of the Down correspond Kildare have been represived tall size trent the red now in the Hillinethoque Nationale Park. They will be found most assist in connection with the first muvey in the lists black and only only as in the lists black on the sector.

The following Octomics Servery maps and plane will in earlying wate he also of

Corserve Decret Mars to ture 6-train farrants showing harony and ration

The County "QUARTER-INCH! MAR. LISSING of miles in a linche (in

(a) In five colours -paper flat all : lolded and covered ap., have harbed for all a

the two relations - support that and a long and all and

Shoets al the "Hart-toon" Mar on Innearer 1 I require a men to 2 mine the shoets 27" x 18")-Published in two furne-(a) Hubbhaded (a) fayors frame (no both forme)-Paper Bat y. Paper tabled and covered 3.6; Lince tooked the 3th

Sheets of the "Out-mon Mate of Distance in Figure ideal and constant

the matter that some that all Paper and coverage to

Combined shreets of the coloured folition is shown incomenter than in a reare available at prices tanging from as paper that to 300 interior backed folded and

(Astrono ) of Indalidary) avail of a second

1 : 15000- 25-364 suches to 1 mile in sheets 10' s at - paparents states

These plans show all classed of detail and the size of such contessors to grant or

1: Logic - Sinder to 1 mile (in shrite 35° v 24°). There share in mine an international field boundaries as in the case of the v : 3500 (25.346 inch) plane, except that the area of townlands only are given in stands acres, needs and purches? *mine* 36 Miles (in the Ordnance Survey Publications may be purchased from the Ordnance Survey Publications may be purchased from the Ordnance Survey Sublications may be purchased from the Ordnance Survey Sublications may be purchased from the Ordnance Survey Sublications and the standard from the Ordnance Survey Sublications may be purchased from the Ordnance Survey Sublications and the principal Agent in the Ordnance Survey Sublications and the principal Agent in principal offer Sublice C.P.O. Areada, Henry Street, Dobha ; and Agents in principal offer all the standards offer and principal offer all the order of the standards of the standards offer of the top offer (1990).

# County of KILDARE Barronie of SALT<sup>1</sup> Parrishes in ye said Barrony

 $(Viz^t)$ 

							[PAGE]
LARAGHBRINE <sup>2</sup>	••		••		· · ·	••	03
TEIGHTOOE <sup>3</sup>	••	••				• •	11
LEIXLIP	••	•••	••	••		••	17
CONFY	••	••	· •	••	•••	•••	21
STRAFFAN	••	••	••	••	••	•••	25
DONOGHCOMPER 4	••	••	•;	••	••		29
KILDROUGHT 5	••	••	••	••	••	••	35
KILLADOWEN	••	••	••	••	••	•••	41
CASTLEDELAN	••	••					45
KILL <sup>6</sup>	••		••	••	••	••	47
KILHILE 7	·• •		••	••	•••	•••	53
OUGHTERARD 8	••	••	••	••	••	•••	55

<sup>1</sup>Now represented by the modern baronies of Salt North and Salt South.

<sup>2</sup> Cf., present parishes of Laraghbryan and Donaghmore.

<sup>3</sup> Cf., present parish of Taghadoe.

<sup>4</sup>Cf., present parishes of Donaghcumper, Stacumny and Kilmacredock.

<sup>6</sup> There is a denomination of Hainstown returned in this parish in the Book of S. & D. (p. 3); but see present parish of Haynestown which is partly included in the parish of "Fernaught" on the Down Survey barony map.

° Cf., present parishes of Kill, Haynestown and Forenaghts; remainder of Kill parish in Naas barony.

<sup>7</sup> Cf., present parish of Kilteel.

\* Cf., present parishes of Oughterard, Clonaghlis and Lyons.

A



THE SURVEY OR ESTIMATE OF THE BARRONY OF SALT taken by us whose names are hereafter subscribed by vertue of a Comission from ye Right Honble the Lord Depty & Councell beareing date the xxth of September 1654.

#### Meares of ye Barrony

The said Barrony of Salt meareth on ye West River called the Rye Water and the County partly wth the Barrony of Ikeathy & of Meath on the East w<sup>th</sup> ye Barrony of New Oughterrenny & partly wth. ye Barrony of Clane Castle in ye County of Dublin And in the South & ye Barrony of Naass On the North w<sup>th</sup> ye wth ye County of Wicklow,

#### Soyle

generally moist & especially the meadow grounds Salt is somewhat hilly & mountaineous but is held pastures and underwoods The arrable Land in to be good pasture for cattle and the most part ye sd. Barrony being well manured will yeild good thereof good for corne.

The soyle of the aforesaid Barrony of Salt is corne The South part of ye said Barrony of

### Rivers & Foards

and meeteth the River called ye Rye water at ye passable at every low banke soe that the passes Towne of Leixlip in ye sd. Barrony The sd. & ffoards are inumerable. River called ye Liffie is shallow runneth headlong

The River called the Liffy is the onely River from the mountaine is subject to a sudden fflood wch runneth through ye Barrony of Sallt aforesaid and in Summer season & time of noe flood is

#### Brookes

There are many small brookes & Rivoletts noe particular names & being of small Accompt running through the said Barrony but haveing are not menconed

(1)

THE PARRISH OF LARAGHBRINE meareth on the East wth. the parrishe of Confy and the parrish of Donoghcomper On the west the said Parrish meareth wth the parrish of Kilcock On the North wth the parrish of Donboyng and the parrish of Moyglare in the County of Meath And on the south the aforesaid parrish of Laraghbrine meareth wth the parrish of Teightooe

Name of the proprietour & his Quallificačon	Name of the Towne and Lands	Number of Acres by Estimate of the Country	Land profitable & the quantity of itt	Land unprofitable & wast	Vallue of the said lands as they were lett or worth to be let in the yeare 1640
George ffittzGerrald Earle of Kildare Protestant	Laraghbrine	A. R. P. 129.00.00	A. Arrable 89 Meadow 30	Shrubbywood 10	£ s. d. 30 , 00 , 00
George Earle of Kildare Protestant	Mayooth	A. R. P. 482:00:00	Arrable 400 Meadow 022	Shrubbywood 60	100 : 00 : 00
George Earle of Kildare	Walterstowne	064 00 00	Arable of o Meadow 004	Shrubbywood -	020 : 00 : 00
George Earle of Kildare	Blakestowne	084 : 00 : 00	Arable 080 Meadowe 004		026 : 06 : 08

# Parrish of Larabrine

### PARRISH OF LARAGHBRINE.

(4)

Name of the Proprietour and his qualificacon	Name of the towne & lands	Number of Acres by Estimate of the Country	Land profitable and the quantity of itt	Land unprofitable and wast	Vallue of the said lands as they weere lett worth to be let in the yeare 164
George ffitzGerald Earle of Kildare Protestant	Barrogstone	A. R. P. 126 : 00 : 00	A. Arable 120 Meadow 006		li s. c 40 : 0 : 0

<sup>1</sup> Page 2 is blank in text.

(3)1

# PARISH OF LARAGHBRINE

George Earle of Kildare	Revensdalle	049 : 00 : 00	Arable 046 Meadow 002	Shrubbywood or	II IO 00
George Earle of Kildare	Shyan	071 : 00 : 00	Arable ofo Meadow oog	Shrubbywood oż	20 : 00 : 00
George Earle of Kildare	Griffenrath	156 : 00 : 00	Arable 120 Meadow 006	Shrubbywood 30	24 : 00 : 00
George Earle of Kildare	Moonecooly Toolestowne Dowdstowne Rowinstowne & Donaghstowne	490 : 00 : 00	Arable 370 Meadow 060	Shrubbywood 60	68 : 00 : 00
George Earle of Kildare	Kealestowne	114 : 00 : 00	Arable 80 Meadow 30	Shrubbywood o4	26:6:8

## PARRISH OF LARAGHBRINE.

(5)

Name of the Proprietour & his quallificacon	Name of the Towne & lands	Number of Acres by estimate of the Country	Land profitable and the quantity of it	Land unprofitable and wast	Value of the said lands as they were lett or worth to be lett in the yeare 1640
George ffitz Gerald Earle of Kildare Protestant	Derinstowne	A. R. P. 46 00 00	Arrable 32 Meadow 12	Shrubbywood oz	<i>li s. d.</i> 10 : 13 : 04
George Earle of Kildare	Cormackstowne	96 : 00 : 00	Arable 58 Meadow 30	Shrubbywood - o8	19:06:04
George Earle of Kildare	Crinestowne & Sigginstowne	97 : 00 : 00	Arable 70 Meadow 20	Shrubbywood 07	23:03:4
George Earle of Kildare aforesaid Protestant	Trodstowne and Curraghans- towne	80 : 00 : 00	Arable 60 Meadow 08	Shrubbywood 12	15 : 00 : 00

5

## BARONY OF SALT

George Earle of Kildare	Greate Mawes & Little Mawes	190 : 00 : 00	Arable Meadow	100 050	Shrubbywood 040	33 : 13 : 04
George Earle of Kildare	Balliheig	65 : 00 : 00	Arable Meadow	040 050	Shrubbywood 20	13 - 06 - 8

#### PARRISH OF LARAGHBRINE.

(6)

Name of the Name of the Number of Land Land Value of Lands Proprietour & Towne profitable unprofitable as they weere Acres by estilett or worth his and mate of the and the quantity and Quallificacon Lands Country of itt wast to be lett in the yeare 1640 George ffitz A., R. P. Gerrald Earle Cartowne 300 : 00 : 00 Arable li đ. 240 S. of Kildare Meadowe 060 60 : 00 : 00 Protestant George Earle Crinestowne Arable R. P. 024 A. of Kildare Kellyestowne Meadow Shrubbywood 20 60 - 00 - 00 200 : 00 : 00 030 Protestant & Newtowne

Note that the Earle of Kildare receiveth only a rent out of the severall lands of Cartowne, Kellyestowne Crinestowne and Newtowne the said lands haveing beene formerly leased out unto Delinquents.

	Grosse number	Land profitable	Land unprofitable
Totall of the aforesaid 1	A. R. P.	A. R. P.	A. R. P.
Townes and lands is $\int$	2929 - 00 - 00	2653 - 00 - 00 and	276 - 00 - 00

There is on[e] Castle upon the aforesaid lands of Laraghbrine wch was valued to be worth Three hundred pounds in the yeare 1640 Butt being nowe Ruined is valued to be worth one hundred pounds

There is alloce one Stoone house upon the said Lands of Laraghbrine

There is one Mannour House upon the aforesaid Lands of Maynooth wch was valued to be worth Three Thousand pounds in the years 1640 Butt being Burnt since the Rebellion and onely the walls left standing is valued att flive hundred pounds.

There are two Corne Mills in Maynooth aforesaid one of wch is in repaire and the other outt of repaire wch said Millne now in repaire is valued to be worth thirty pounds per ann

6

\*

#### PARRISH OF LARAGHBRINE.

There are two small Malthouses in Maynooth aforesaid built since the Rebellion and are valued to be worth Twenty shillings per Ann

There is allsoe one Chappell of Ease in Maynooth aforesaid

There are allose two smalle Bridges over two little brookes running through and by the aforesaid Towne of Maynooth

There is Timber wood growing amongst the aforesaid sixty acres of Shrubbywood upon the lands of Maynoth aforesaid wch is valued to be worth fourty pounds

Barrogstowne aforesaid hath liberty of Common upon Sr John Dongan his lands and Wailsh of Mooretowne his lands

Ravensdale aforesaid hath liberty of Common in the County of Meath

Shian aforsaid hath liberty of Commons in the County of Meath allsoe

There is one house upon the lands of Griffinrath aforesaid weh was valued to be worth sixty pounds in the yeare 1640 butt being now ruined is valued to be worth Tenn poundes

There is timber wood amongst the thirty acres of shrubbywood upon the lands of Griffenrath aforesaid w<sup>ch</sup> is valued to be worth Tenn pounds

Griffenrath aforesaid hath liberty of Common upon Sr Walter Dongan his lands.

#### PARRISH OF LARAGHBRINE

There is one stone house upon the lands of Cartowne aforesaid wch was valued to be worth two hundred pounds in the yeare 1640 wch being nowe ruined and decayed is valued to be worth butt sixty pounds

There is allose upon the lands of Cartowne aforesaid one Chappell of Ease One Ruined Stoone house wth. a garden and orchard thereunto belongine one decayed water mill And one decayed Dovehouse

Note.—The aforesaid lands of Cartowne were held in ffee by Sr. William Talbott Irish papist in the year 1640 he paying the Lady Talbots Joynture thereoutt

There is amongst the sixty eight acres of Shrubbywood upon the lands of Moonecoly Toolestowne Dowdstowne Rowinstowne and Donaghstowne Timber wood wch is valued to be worth sixty pounds sterl.

There is among the foure acres of shrubbywood upon the lands of Kealestowne wood wch. is valued to be worth foure pounds.

Amongst the seaven Acres of Shrubbyewood upon the lands of Crynestowne and Sigginstowne there is timber wood wch. is valued to be worth Tenn pounds

Amongst the twelve acres of Shrubbyewood upon the lands of Trodstowne and Curraghanstowne there is timber wood wch is valued to be worth six pounds

Amongst the fourty Acres of Shrubbywood upon the lands of Greate Mawes and little Mawes aforesaid there is timber wood wch is valued to be w 5 th Twenty pounds

Note.--The towne and lands of Kellyestowne Crinestowne and Newtowne aforesaid weere helde in fiee by Henry Burnell Esquire Irish Papist in the yeare 1640 he paying thereoutt the summe of Twelve pounds per Ann.

There is one castle upon the lands of Kellyestowne aforesaid wch. was valued to be worth  $80^{\text{H}}$  in the yeare 1640 and being now in Repaire is valued to be worth ffifty pounds. Among the twenty Acres of Shrubbywood upon the aforesaid Lands of Kellyestowne there is timber wood which is valued to be worth ffive pounds.

7

(7)

(8)

## BARONY OF SALT

#### PARRISH OF LARABRINE.

Name of the Proprietour & Quallificacon	Name of the Towne and lands	Number of Acres by esti- mate of the Country	Land Profitable and the quantyty of itt	Land únprofitable and wast	Value of the the said lands as they weere lett or worth to be lett in the yeare 1640.
George ffitz Gerald Earle of Kildare protestant.	In Balligorne	A. R. P. 83 - 00 - 00	Arable o80 Pasture 003		£ s. d. 26 : 06 : 08
John Bee of Dublin Protestant	In Balligorne	22 - 00 - 00	Arable 020 Meadow 001	Shrubbywood or	02 - 00 - 00
Mr Delahoid of Drogheda protestant	In Balligorne	10 00 00	Arable oro		01 - 10 - 00
James Eustace of Confy Irish Papist	In Balligorne	21 - 00 - 00	Arable 20 Meadowe 01		05 - 00 - 00
Totall of the afo Lands of Balligo Totall of the afo Parrish of Larage	presaid }	rosse Number A. R. P. 36 : 00 : 00 A. R. P. 65 : 00 : 00	Land profit A. R. 135 : 00 A. R. 2788 : 00	P. A.	00 : 00 : 10

Balligorne aforesaid meareth on the East wth. the lands of Mooretowne On the west wth the lands of Moonecooly On the North wth. the lands of Ballybarrack and on the south wth. the lands of Griffenrath

#### PARRISH OF LARAGHBRINE.

(10)

The greate and smalle Tythes of Blakestowne aforesaid belong unto Phillip Sibthorpe and weere Sett in the yeare 1640 att the yearely rent of six pounds str

The greate Tythes of the whole partish of Laroghbrine aforesaid exceptin Blakestown weere possessed in the yeare 1640 by Doctor Price then Rector of the said Partish and to be sett in the yeare 1640 weere valued to be worth Seaventy & six pounds per Ann.

The smalle Tythes of the aforesaid parrish of Laraghbrine except wch is before excepted weere possessed in the yeare 1640 by one  $M^{r}$  Powells<sup>1</sup> then Vicar and to be sett in the said yeare 1640 weere valued to be worth thirty eight poundes per Ann

<sup>1</sup>The first letter of this name is written over an erasure and not decisively formed.

(9)

THE PARRISH OF TEIGHTOOE meareth on the East wth the Towne and lands of Mooretowne And Sr John Dongon his Lands: On the West wth the Barrony of Ikeathy and Oughterrenny: On the North wth the parrish of Laraghbrine; And on the South wth. the lands of Possockstowne the Lands of Barbistowne and the Lands of Newtowne Macabe

# Parish of Teightooe

Names of the Proprietour and his Quallificacon	Name of the Towne and Lands	Number of Acres by esti- mate of the Country	Lands profitable and the quantity of it.	Lands unprofitable and wast	Value of the said lands as they were lett or worth to be lett in the yeare 1640.
George ffitz Gerrald Earle of Kildare Protestant	Teightooe	A. R. P. 130 : 00 : 00	Arable 80 Meadow 00 Pasture 30	Shrubbywood 20	<i>li s. d.</i> 20 : 00 : 00
George Earle of Kildare	Tirnehary	A. R. P. 056 : 00 : 00	Arable 40 Pasture 16		13 - 00 - 00
George Earle of Kildare	Windegates	106 - 00 - 00	Arable 94 Pasture 08	Shrubbywood o4	31 : o6 : o8
George Earle of Kildare	Rowske	078 - 00 - 00	Arable 60 Meadow 6	Shrubbywood 12	20 - 00 - 00

#### PARRISH OF TEIGHTOOE

(12)

Name of the proprietor and his qualificacion	Name of the towne and Lands	Number of Acres by esti- mate of the Country	Land profita- ble and the quantity of itt	Land unprofitable and wast	Value of the said lands as they weere lett or worth to be lett in the yeare 1640.
George ffitz Gerrald Earle of Kildare	Brianstowne and Cornestowne <sup>1</sup>	A. R. P. 98 : 00 : 00	Arable 72 Meadow 16	A. Shrubbywood Io	li s. d. 24 : 00 : 00
George Earle of Kildare	Smithstowne & Jonynstowne	A. R. P. 146 : 00 : 00	Arable 100 Pasture 040	Shrubbywood of	40 : 00 : 00

<sup>1</sup> The letter \* written over another letter in text; indexed Coonestowne. On p. 13 of text it is rendered Conestowne.

(II)

## BARONY OF SALT

Totall of the afore		Gross Number A. R. P. 808 - 00 - 00	А.	ls Profit R. 3 - 00 -	P. A.	unprofitable R. P. 0 - 00 - 00
George Earle of Kildare	Graglyn	078 : 00 : 00	Arable Pasture	46 30	Shrubbywood o2	15 : 06 : 08
George Earle of Kildare	Gragsallagh	A. R. P. 116 : 00 : 00	Arable pasture	80 30	Shrubbywood of	26 : 13 : 4

There is one Castle upon the Lands of Teightone aforesaid wch. was valued to be worth sixty poundes In the yeare 1640 butt being nowe somewhat ruined is valued at flourty pounds

Amongst the flower Acres of Shrubbywood upon the lands of Windgates aforesaid there is timber wood wch is valued to be worth flourty shillings.

There is one acre of timber wood upon the lands of Tirnehary aforesaid wch is valued to be worth Tenn pounds sterl.

### PARRISH OF TEIGHTOOE

Among the twelve Acres of Shrubbye wood upon the Lands of Rowske aforesaid there is small Timberwood wch. is valued to be worth twenty foure shillings

Rowske aforesaid hath liberty of Common upon the rest of villages in the said parrish of Teightooe wch. are following itt

Among the Tenn Acres of Shrubbyewood upon the lands of Brianstowne and Conestowne aforesaid there is small saplins wch are valued to be worth Twenty shillings

Name of the Proprietour and Qualificacon	Name of the towne & lands	Number of Acres by esti- mate of the Country	Land profitable and the quantity of itt	Land unprofitable and wast	Value of the said lands as they lett or worth to be lett in the yeare 1640
Nycholas Wogan of Rathcoffie Irish Papist	Clonagh	A. R. P. 112 : 00 : 00	Arable 60 Pasture 40	Shrubbywood 12	<i>li s. d.</i> 20 : 00 : 00

Clonagh aforesaid meareth on the east with the lands of Teightone on the West with the lands of Rathcoffie On the North with the Lands of Teeightooe And on the south with the lands of Barbistowne

Nicholas Sutton of Barbistowne Irish Papist	Ovettstowne	A. R. P. 90 - 00 - 00	Arrable Pasture	80 10	-	4	-	26 - 1304
--	-------------	--------------------------	--------------------	----------	---	---	---	-----------

10

(13)

### PARISH OF TEIGHTOOE

#### PARRISH OF TEIGHTOO

Overtstowne aforesaid meareth on the east wth. the lands of Newtowne-Macabe On the West wth. the lands of Guidenstowne On the North wth, the lands of Jonynstowne And on the South wth, the lands of Berbistowne

Name of the Proprietour & Quallificacon	Name of the Towne and Lands	Number of Acres by Estimate of the Country	Land Profitable and the quantity of itt	Land unprofitable and wast	Value of the said Lands as they were lett or worth to be lett in the yeare 1640.
Sr. Walter Dongan of Castletowne Knt. Irish Papist	Bebush	A. R. P. 26 ; 00 : 00	Arrable 20 Pasture 06		<i>li s. d.</i> 03 : 10 : 00

Bebush meareth on the east wth. the lands of Overtstowne On the west wth. the lands of Irish Towne On the North wth the lands of Newtowne - Macabb and on the South wth. the lands of Barbistowne and the Lands of Straffan

There is one Acre of Ashwood upon the lands of Bebush wch is valued to be worth Tenn pounds sterl.

Lady Allen of St Wolstons Irish Papist	Corballis	136 - 00 - 00	Arable Pasture	120 010	Shrubbywood	06	16 - 00 - 00
---	-----------	---------------	-------------------	------------	-------------	----	--------------

Corballis aforesaid meareth on the east with the lands of Griffinrath on the west with the lands of Windgates On the North with the lands of Toolestowne And on the South with the lands of Possockstowne

#### PARRISH OF TEIGHTOOE

Name of the Proprietour and Quallificacon	Name of the Towne and Lands	Number of Acres by Estimate of the Country	Land profitable and the quantity of itt	Land unprofitable & wast	Value of the said Lands as they weere lett or worth to be lett in the yeare 1640.
Gerrard Sutton of Richardstowne Irish Papist	Newtowne Macabb	A. R. P. 122 - 00 - 00	Arable 80 Pasture 30	Shrubbywood 12	40 - 00 - 00

	Grosse	NU	mber	Land	pron	table		Land	unprof	itable	
Totall of the aforesaid parrish )	А.	R.	P.	А.	R.	P.		Λ.	R.	P.	
of Teightooe is	1294 :	00	: 00	1204	: 00	: 00	and	90	- 00	- 00	

Newtowne Macabe aforesaid meareth on the east with the Lands of Windgates on the west with the lands of Bebush On the North with the lands of Overtstowne And on the South with the lands of Barbistowne

The great Tythes of the parrish of Teightooe aforesaid belonged in the yeare 1640 unto the Sheriffe of Dublin And to be sett in the said yeare weere worth fifty pounds per Ann.

The smalle Tythes of the aforesaid Parrish of Teightoe were possessed in the years 1640 by Mr. Richard Pickering vicar: And to be Sett in the said years were valued to be worth twenty pounds per Ann

(14)

11

(15)

THE PARRISH OF LEIXLIP meareth South East wth the River Liffie On the west wth the lands of Castlestowne The Lands of Kilmacredock and the lands of Collinstowne On the North wth the Lands of Kelliestowne And the lands of Confy And on the east with the lands of St Kathereines and the County of Dublin.

# Parrish of Leixlipp

	1			1	
Name of the proprietour & Quallificacon	Name of the towne & lands	Number of Acres by esti- mate of the Cuntry	Land profitable and the quantity of itt	Land unprofitable and wast	Value of the said lands as they weere lett or worth to be lett in the yeare 1640
George fitz Gerrald Earle of Kildare Protestant	In Leixlipp	A. R. P. 040 ; 00 : 00	Arable 40		10 - 00 - 00
Lord Allen of St. Wollstons Irish Papist	In Leixlip	054 - 00 - 00	Arable 52 Meadow 02		10 - 00 - 00
Simon Luttrell of Luttrelstowne Irish Papist	In Leixlip	045 - 00 - 00	Arable 40 Meadow 03	A. Shrubbywood o2	06 - 00 - 00
Pattrick Long and Thomas Germaine both of Kilclone Irish Papist	In Leixlip	023 - 00 - 00	Arable 21 Meadow 02		05 - 00 - 00
		PARRISH	OF LEIXLIP		(18)
		L			

Name of the proprietour & Quallificacon	Name of the Towne & Land	Number of Acres by Estimate of the Country	Land profitable and the quantity of itt	Land unprofitable and wast	Value of the sd. Lands as they weere lett or worth to be lett in the yeare 1640.
S <sup>r</sup> Nycholas White of Leixlip Knight Irish Papist	In Leixlip	A. R. P. 360 - 00 - 00	Arable 310 Meadow 006 Pasture 032	A. Shrubbywood 12	<i>li</i> s d 115 - 00 - 00
John Clerke of Dublin Irish Papist	In Leixlip	004 - 00 - 00	Arable 004		00 - 00 - 10
Totall of the aforesai and parrish of Leix	d towne ]	Grosse Number A. R. P. 526 - 00 - 00	Land Profita A. R. 512 - 00 -	P	1 unprofitable 4 - 00 - 00

<sup>1</sup> Page 16 blank in text.

(17)1

## PARISH OF CONFY

There is one Castle called the Black Castle upon the Earle of Kildare his lands in Leixlip aforesaid

There is one Corne mill and one cloth mill upon the Lady Allen her lands in Leixlip aforesaid wch said Mills were worth to be lett in the yeare 1640 the summe of thirty pounds per Ann

There is one ruined Castle with other stone houses of Office with one garden and orchard upon St. Nycholas White his lands in Leixlip aforesaid.

There is one Dove house upon the said Sr. Nycholas White his lands in Leixlip allsoe

There is one Salmon Leape neare unto the Castle belonging unto Sr. Nicholas White aforesaid

There is in Leixlip belonging to Sr. Nycholas White aforesaid twenty acres of wood fitt for timber wch is valued to be worth

#### PARRISH OF LEIXLIP

There is one little Stone house in Leixlip aforesaid wch was built for the poore butt noe other maintenance allowed then the Charity of Neighbours

There is one small Bridge over the Rye water wch runneth through the aforesaid Towne of Leixlip and meteth the River Liffie

There is in Leixlip aforesaid one Parris[h] C[h]urch

There is allose one quarrie of Stone and one Slate Qurrie upon the said lands of Leixlip

Gerrald White of Dublin proprietour of the Greate Tythes of Leixlip aforesd. wch. said Tythes were sett in the yeare 1640 att the Rent of flourty pounds per Ann

The Castle Tythes of Leixlip being possessed in the yeare 1640 by the Lady White were then sett for five poundes per Ann

The small Tythes of the aforesaid Towne and Parrish of Leixlip belonged unto the Clerke in the yeare 1640 and weere, then sett for foure pounds per Ann

> THE PARRISH OF CONFY meareth on the East with the East with the County of Dublin on the West with the Lands of Skyan On the north with the lands of Gerrardstowne And on the South with the lands of Leixlip

# Parrish of Confy

Name of the Proprietour and Quallificacon	Name of the Towne and Lands	Number of Acres by esti- mate of the Country	Land profitable and quantity of itt	Land unprofitable and wast	Value of the said lands as they were lett or worth to be lett in the yeare 1640.		
James Eustace of Confy Irish Papist	Confy and Newtowne	A. R. P. 396 : 00 : 00	Arable 360 Pasture 036		<i>li s. d.</i> 150 : 00 : pp		

Confy and Newtowne aforesaid meare on the East with the lands of Leixlip On the West with the Lands of Kellyestowne And the lands of Shyan On the North with the Barrony of Donboyne in the County of Westmeath And on the South with the Rye water

There is one Castle upon the aforesaid Lands of Confy wch in the years 1640 was valued to be worth Two hundred pounds butt being now ruined is valued at one hundred pounds

There is one Mill upon the aforesaid Lands of Confy wch in the years 1640 was valued to be worth six pounds per Ann

There is allose one quarrie of stone upon upon the aforesaid Lands of Confy.

(19)

(21)1

## BARONY OF SALT

The aforesaid Towne of Confy hath liberty of Commons upon Dunboyne and some Townes in the County of Meath

There is upon the lands of Confy aforesaid twenty acres of Timber wood wch is valued to be worth.1

		PARRISH	OF CONFY		(22)
Name of the Propretour & Quallificacon	Name of the Towne and Lands	Number of Acres by estimate of the Country	Land profitable and the Quantity of itt	Land unprofitable and wast	Value of the said lands as they were lett or worth to be lett in the yeare 1640.
Simon Luttrell of Luttrellstowne Irish Papist	Walterstowne	A. R. P. 07 : 00 : 00	Arable 07		<i>li s. d.</i> 01. 15 00

The said seaven acres of Walterstowne meareth on the east wth the Lands of Confy on the west wth the lands of Kellyestowne On the North wth the wth the Lands of Shyane And on the south wth the Rwo Water

Dame Mary Dongan of		۸.	R.	Р.	Arable	A. 120	 li	\$.	đ.
Castletowne Irish Papist	Collinstowne	150	: 00	: 00	Pasture	030	40	00	00

Collinstowne aforesaid meareth on the East wth. the Lands of Leixlip on the west wth the lands of Blakestowne On the North wth the Rye Water And on the South wth the lands of Kilmacredock

The Impropriacon of Collinstowne aforesaid belonged in the years 1640 to one Bath of Acarne and was set in the said years for eleaven pounds per Ann.

		PARRISH	I OF CONFY		(23)
Name of the proprietour & Quallificacon	Name of the Towne & Lands	Number of Acres by Estimate of the Country	Land profitable and the quantity of itt	Land unprofitable and wast	Value of the Lands as they were lett or worth to be lett in the yeare 1640.
Thomas Tayler of Swords Irish Papist	Land concealed bein percell of Gerrerstowne in the County of Meath	A. R. P. 27 : 00 : 00	Arable 20 Pasture 04	Shrubbywood og	li s. d. 05 00 00

	Gross	e Nu	mber	Land	profita	able		Land u	Inprof	itable	
Totall of the aforesaid Parrish	Α.	R.	P,	Α.	R.	P.		۸.	R.	Р.	
of Confy is	580	00	00	577	00	00	and	03	00	00	

The said percell concealed land meareth on the East with the Lands of Westonstowne On the West with the Lands of Raleeke On the North with the lands of Gerrerstowne and on the south with the lands of Confy

The said percell of land Comons wth other townes in the County of Meath

The Impropriacon of the aforesaid parrish of Confy (excepting w<sup>t</sup> is before excepted belonged in the yeare 1640 unto one flagon of ffeltrim And was sett in the said yeare att the Rent of Tenn pounds per Ann.

The smale Tythes of the aforesaid parrish of Confy weere possessed in the years 1640 by one Mr. Hunggerford Clerke And then lett twenty shillings per ann

<sup>1</sup> Value not specified

14

THE PARRISH OF STRAFFAN meareth on the East with the Parrish of Killadowen On the West with the Barrony of Ikeathy and Oughterrenny On the North with the Parrish of Teightooe And on the South with. the River Liffie betweene Straffan and the Barrony of Naas

# Parrish of Straffan

Name of the Proprietour & Quallificacon	Name of the Towne and Lands	Number of Acres by estimate of the Country	Land profitable and the quantity of itt	Land unprofitable and wast	Value of the said lands as they weere lett or worth to be lett in the yeare 1640
John Gaydon of Irishtowne Irish Papist	Straffan	A. R. P. 120 : 00 : 00	Arable 120		<i>li s. d.</i> 30-00-00
Nicholas Sutton of Barbistowne Irish Papist	Straffan	A. R. P. 125 : 00 : 00	Arrable 125		31-05 - 00
Thomas Eustace Irish Papist	Straffan	24 - 00 - 00	Arable 24		06 - 00 - 00
John Pollickson of Dublin Irish Papist	Straffan	18 - 00 - 00	Arable 18		04 - 10 - 00

#### PARRISH OF STRAFFAN

(26)

Name of the Proprietour & Quallificacon	Name of the Towne & Lands	Number of Acres by Estimate of the Country	Land profitable and the quantity of itt	Land unprofitable and wast	Value of the said lands as they were lett or worth to be lett in the yeare 1640
Robert Allen Irish Papist	Straffan	A. R. P. 05 - 00 - 00	Arrable 05		01 - 05 - 00

Totall of the aforesaid Towne 292 and lands of Straffan

A. R. P. 292 - 00 - 00

Straffan aforesaid meareth on the East with the lands of Ardresse On the west with. with the Lands of Iristowne On the North with, the Lands of Barbistowne And on the South with the River Liffie

(25) 1

## BARONY OF SALT

There is one stumpe of a Castle one ruinated stone house one decayed Mill and one Church upon the aforesaid Lands of Straffan

There is one hundred acres of pasture and eight acres of Shrubby wood upon the aforesaid land of Straffan wch lyeth in common betweene several proprietours

Sr. Walter Dongan of Castle Towne Knight Irish Papist	Bebush	66 - 00 - 00	Arrable Pasture	60 06		12 - 00 - 00
---	--------	--------------	--------------------	----------	--	--------------

Beabush aforesaid meareth on the east wth. the lands of Overstowne; On the West wth the lands of Irishtowne On the North wth the lands of Newtowne Macabbe And on the south wth the lands of Barbistowne and the lands of Straffan

There is one acre of Ashewood upon the lands of Bebush aforesaid wch is valued to be worth tenn pounds.

#### PARRISH OF STRAFFAN.

Name of Value of the Name of the Number of Land Land proprietour & the towne profitable said lands as they acres by estimate. unprofitable and lands of the Quallificacon and the and were lett or worth Country quantity of wast to be lett in the itt veare 1640. John Gaydon R. P. li s. d. Α. Α. of Irishtowne Irishtowne Arrable Shrubbywood 370 - 00 - 00 200 20 100 - 00 - 00Irish Papist Pasture 150

Irishtowne aforesaid meareth on the East with the lands of Straffan and the Land of Barbistowne On the west the Barrony of Clane On the North with the lands of Bebush and the Lands of Barbistowne And on the south with the River Liffie

There is one Castle upon the lands of Irishtowne wch in the years 1640 was valued to be worth Three hundred pounds And being now ruined is valued to but att one hundred pounds

There is also one corne mill And one cloth Mill upon the aforesaid lands Irishtowne each of wch said Mills are valued to be worth Tenn pounds per ann.

There is alloce upon the lands of Irishtowne aforesaid one grove of Ashwood wch is valued to be worth eight pounds

Katherine Dillon of Barbistowne Irish Papist	Barbistowne	A. R. P. 332 - 00 - 00	Arable Pasture	216 080	Shrubbywood	36	<i>li s. d.</i> 100 - 00 - 00
Totall of the af Parrish of Straff		Grosse number A. R. P. 1060 : 00 : 00	Land A. 1004	profita R. 00	ble P. oo and	Α.	unprofitable R. P. - 00 - 00

Barbistowne aforesaid meareth on the East with the lands of Possockstowne and the lands of Adresse On the west upon the lands of Bebush upon the North with the lands of Wingates And on the South with the lands of Straffan

16

(27)

## PARISH OF DONOGHCOMPER

#### PARRISH OF STRAFFAN

There is one castle and one stone house with a garden and orchard thereunto belonging upon the aforesaid lands of Barbistowne wich said stone house was valued to be worth Two hundred pounds in the years 1640 And is nowe valued to be worth one hundred pounds

There is allose one quarrie of stone upon the aforesaid lands of Barbistowne.

There is two hundred acres of land Common wch the aforesaid towne of Barbistowne hath liberty to pasture upon

The great tythes of the aforesaid parrish of Straffan belonged in the yeare 1640 eyther to the Colledge of Dublin or to the Cathedrall of St Pattricks Dublin and to be sett in the said yeare was worth flourty pounds per Ann.

The smalle tythes of the said Parrish of Straffon were possessed in the years 1640 by Mr Peirce Viccar And to be sett in the said years were valued to be worth twenty pounds per ann.

> THE PARRISH OF DONOGHCOMPER meareth on the East wth. the Lands of Baxton On the West wth the lands of Balligorne And the lands of Ballybarrog On the North wth. the Rye Water And on the South wth. the lands of Lyons

# Parrish of Donoghcomper

Name of the Proprietrix and Quallificacon	Name of the Towne and Lands	Number of Acres by Estimate of the Cuntry	Land profitable and the quantity of itt	Land unprofitable and wast	Value of the sd. Lands as they were lett or worth to be lett in the yeare 1640.
The Lady Allen of St. Nelstans [? Wolstans] Irish Papist	Donoghcomper	A. R. P. 083 00 00	Arable 80 Pasture 03		£ s. d. 20 - 00 - 00
The said Lady Allen	St. Wolstans	170 - 00 - 00	Arable 160 Pasture 010		$ii  s.  d. \\ 40 - 00 - 00$
The said Lady Allen	Parsonstowne	50 - 00 - 00	Arable 40	Shrubbywood Io	08 - 00 - 00
The aforesaid Lady Allen	Ballimadeene	A. R. P. 33 - 00 - 00	Arable 30 ffirsie 3		07 - 10 - 00

(29)

(28)

в

# BARONY OF SALT

## PARRISH OF DONOGHCOMPER

Name of the Proprietrix & Quallificacon	ietrix the towne Acres by profitable		Land unprofitable and wast	Value of the said lands as they were lett or worth to be lett in the yeare 1640.	
Lady Allen of St. Wolstans Irish Papist	Laughlenstowne	A. R. P. 129 - 00 - 00	Arable 120 Pasture 007 ffirci 002		<i>li s, d.</i> 30 00 00
The sd. Lady Allen	Callfitch	037 - 00 - 00	Arable 30 Pasture 02	Shrubbywood 05	06 - 00 - 00
The said Lady Allen	Newtowne East	137 - 00 - 00	Arable 120 Pasture 007	Shrabbywood 10	30 - 00 - 00
The said Lady Allen	Simonstowne	133 - 00 - 00	Arable 120 Meadow 003	Shrubbywood 10	30 - 00 - 00
The said Lady Allen	Rewes	060 - 00 - 00	Arable 040 Pasture 020		20 - 00 - 00
The said Lady Allen	In Stacumny	48 - 00 - 00	Arable 040 Pasture 008		II - 09 - 00

# PARRISH OF DONOGHCOMPER

Name of the Proprietour & Quallificacon	Name of the Towne and Lands	Number of Acres by es- timate of the Country	Land profitable and the quantity of itt	Land unprofitable and wast	Value of the sd. lands as they were lett or worth to be lett in the yeare 1640
Sr Nycholas White of Leixlip Knight Irish Papist	In Stacumny	A. R. P. 100 - 09 - 00	Arable 100 Pasture 009		ki s. d. 26 - 02 - 00
George Aylmer of Hartwell Esqr Retorned a Pro- testant by ye Jury but knowne to have con- tinued wth ye Rebells in the first yeare of the Rebellion and to have gone to Mass wth them he dyed a Papist And bred his chil- dren all papist	In Stacumny	023 - 00 - 00	Arable 015 Pasture 008		05 - 09 - 00

18

(30)

#### PARISH OF DONOGHCOMPER

Totall of the aforesaid Lady	Grosse number	Land profitable	Land unrprofitable
Allen her lands in this parrish }	A. R. P. 880 - 00 - 00	A. R. P. $845 - 00 - 00$	and 35 - 00 - 00
15	000 - 00 - 00	045 - 00 - 00	and $35 - 00 - 00$

Donoghcomper aforesaid meareth on the East with the River Liffie on the west with sd. River Liffie runing towards Kildrought On the North with the lands of St Wolstans And on the South with the lands of Simonstowne

St. Wolstans aforesaid meareth on the East with the lands of Stacummy On the West with the Riffie [Liffie] from the Bridg of Kildrought to the Bridg called Newe Bridge. On the North with the lands of Backstowne And on the South with the lands of Donoghcomper

There is one stone house with a Garden and Orchard unto itt adioyning upon the aforesd. Lands of St. Wolstons with said stone house was valued to be worth two thousand pounds in the years 1640 Butt being since burned is now valued att three hundred pounds

There is allose upon the sd. lands of St Wolstans three come mills And one tuck mill nowe outt of repair wch said mills weere valued to be worth flourty pounds per ann in the yeare 1640.

There is six acres of Timber wood upon the aforesaid lands of St. Wolstans wch. sd. Timberwood is valued to be worth 1

PARRISH OF DONOGHCOMPER

Parsonstowne aforesaid meareth on the East with the river Liffie On the West with the Lands of Castletowne On the North with the lands of of Kilmacredock and the lands of Castletowne And on the South with the River Liffie

There is one oulde stumpe of a castle upon the lands of Castletowne aforesaid

The rest of the aforesaid townes formerly belonging to the Lady Allen (vizt) Ballimadeene Laughlenstowne Collfitch Newton East Simonstowne Rewes and Stacumny meare on the East with the Barrony of Newcastle on the west with, the River Liffie On the North with the lands of St. Wolstans And the lands of Backstowne North East And on the South with the lands of Lyons and the lands of Tipperstowne.

There is one stone house upon the lands of Newton East aforesaid wch in the yeare 1640 was valued to be worth twenty pounds Butt being ruined is now valued att Tenn pounds.

The said lands of Simonstowne have liberty of Common upon the Comons of Moncronoge

There is one little Castle upon the lands of Simonstowne aforesaid wch was valued to be worth twenty pounds in the yeare 1640 butt beeing since burned is now valued to be worth tenn pounds

There is one Castle upon the River of Rewes aforesaid wch is valued to be worth flourty pounds

		PARRISH OF	DONOGECOPER		(33)
Name of the Proprietour and Quallificačon	Name of the towne and Lands	Number of Acres by esti- mate of the Country	Land profitable and the Quantity of itt	Land unprofitable and wast	Value of the sd. lands as they were lett or worth to be lett in the yeare 164[0]
Dame Mary Dongan of Castletowne Trish Papist	Kilmacredock	A. R. P. 186 - 00 - 00	Arable 160 Pasture 020	A. Shrubbywood of	<i>li s. d.</i> 40 - 00 - 0

Killmacredock aforesaid meareth on the East with the Lands of Leixlip North East with the Lands of Blakestowne On the west with the Lands of Mooretowne On the North with the Lands of Barreckstowne And on the South with the Lands of Castletowne

t Value not specified.

i.

19

(32)

#### BARONY OF SALT

John Eustace of Confy	Balscott and Eyrsland	A. R. P. 51 - 00 - 00	Arable Pasture	A. 48 02	Shrubbywood	01	12 - 00 - 00
Irish Papist							

Balscott and Eyrsland aforesaid meare on the East with the lands of Lowtowne On the west with the lands of Lattinstowne On the North with the lands of Stacumay And on the South with the lands of Newcastle

	Gross number	Land Profitable	Land unprofitable
Totall of the aforesaid Parrish \	A. R. P.	A. R. P.	A. R. P.
of Donoghcomper is $\int$	1249 - 00 - 00	1207 - 00 - 00	and $42 - 00 - 00$

The impropriacon of the aforesaid parrish of Donoghcomper belonged in the years 1640 unto Mr Allen of St Wolstans And to be sett in the s<sup>d</sup> years was worth ffifty pounds per Ann

THE PARRIS[H] OF KILDROUGHT meareth on the East wth. the lands of Leixlip, And the lands of Collinstowne On the West wth the Lands of Griffinrath On the North wth the lands of Balligorne And on the South wth the River Liffie (35) 1

Parrish of Kildrought

Name of the Proprietour and Quallificacon	Name of the Towne and Lands	Number of Acres by Estimate of the Country	Land Land profitable and the quantity of itt wast		Value of the sd. lands as they were lett or worth to be lett in the yeare 1640.	
Christopher Walsh of Mooretowne Irish Papist	In Kildrought	A. R. P. $041\frac{1}{2} - 00 - 00$	Arable 040 Meadow 001½		<i>li s. d.</i> 10 - 00 - 00	
Dame Mary Dongan of Castletowne Irish Papist	In Kildrought	117 - 00 - 00	Arable 115 Meadow 002		23 - 00 - 00	
Christopher Weisly of Kildrought Irish Papist	In Kildrought	$010\frac{1}{2} - 00 - 00$	Arable og Meadow or <u>1</u>		02 - 05 - 00	
Lady Allen of St. Wolstans Irish Papist	In Kildrought	$16\frac{1}{2} - 00 - 00$	Arable 15 Meadow 01 1/2		03 - 15 - 00	

20

#### PARISH OF KILDROUGHT

PARRISH OF KILDROUGHT

Name of the Proprietour and Quallificacon	Name of the towne & lands	Number of Acres by estimate of the Country	Land profitable and the quantity of itt	Land unprofitable and wast	Value of the said lands as they were lett or worth to be lett in the yeare 1640.
Christopher Burnell of Kellyestowne Irish Papist	In Kildrought	A. R. P. 061 00 00	Arable 05 Meadow 01 <sup>1</sup> / <sub>2</sub>		01 - 05 - 00
The Maior of Dublin	In Kildrought	$13\frac{1}{2} - 00 - 00$	Arable 12 Meadow 01½		03 - 00 - 00
Limbrick Nottingham of Ballyowen Irish Papist	In Kildrought	$19\frac{1}{2} - 00 - 00$	Arable 18 Meadow 01½		04 - 10 - 00
Sr John Hoey Knight Protestant	In Kildrough	16 - 00 - 00	Arable 15 Meadow 01		03 - 15 - 00

Total of the aforesaid Towne and lands of Kildrought is

A. R. P. 241 - 00 - 00

Kildrough aforesaid meareth on the East with the river Liffy; On the west with the Lands of Bollimakely; On the North with the lands of Castletowne; And on the south with the Lands of Killadowen.

PARRISH OF KILDROUGHT

Nycholas Walsh Irish Papist hath one Stone House in Kildrought aforesaid intended for a Malt House wch is valued to be worth Twenty pounds

There is one Corne Mill and one Cloth Mill in Kildrought aforesaid belonging to the Lady Dongan wch weere valued to be worth Twenty pounds per Ann in the yeare 1640.

There is also eone other Corne Mill upon the aforesaid Lands of Kildrought butt it is outt of repaire

There belongeth unto the aforesaid Towne and Lands of Kildrought aboute one hundred Acres of Comons

There is in Kildrought one Bridge over the River Liffie wch runneth by the said lands

Clayme.—S<sup>T</sup> John Hoey Knight claimeth the aforesaid sixteene acres of land in Kildrought as his inheritance; By pattent from the late Kinge Charles; made unto the said S<sup>T</sup> John Hoey his Heires and Assignes for ever the tenth of Aprill in the fifteenth yeare of the said Kings Reigne; being as in the aforesd. S<sup>T</sup>. John Hoey his claime is sett forth eighteene Acres of land

21

(36)

(37)

#### BARONY OF SALT

#### PARRISH OF KILDROUGHT

Name of the Proprietour & his Quallificaçon	Name of the towne and Lands	Number of Acres by Esti- mate of the Country	Land Land Profitable and unprofitable the and quantity of itt wast		Value of the said lands as they weere lett or worth to be lett in the yeare 1640
Nycholas Walsh of Mooretowne Irish Papist	Mooretowne	A. R. P. 68 - 00 - 00	Arable 60 Pasture 06	Shrubbywood o2	<i>li s. d.</i> 20 : 00 : 00

Mooretowne aforesaid meareth on the East with the lands of Castletowne On the west with the lands of Balligorne On the North with the lands of Barreckstowne And on the South with the lands of Griffinrath

There is one Castle with an Orchard thereunto adjoyning upon the aforesaid Lands of Mooretowne wch said Castle was valued to be worth thirty pounds in the yeare 1640 butt beeing since Burnt is nowe valued att Twenty pounds

The impropriacon of Mooretowne aforesaid belongeth to one Mr Nayler And to be sett in ye yeare 1640 was valued to be worth three pounds per Ann

Dame Mary Dongan of Castletowne Irish Papist	A. R. P. 248 - 00 - 00	Arrable Pasture ffirsie	A. 160 006 020	Shrubbywood	A. 60	<i>li s. d.</i> 60 - 00 - 00
---	---------------------------	-------------------------------	-------------------------	-------------	----------	---------------------------------

There is two castles upon the aforesaid lands of Castletowne wch weere valued to be worth three hundred pounds in the yeare 1640: but being ruined are now valued att one hundred pounds.

#### PARRISH OF KILDROUGHT

Name of the Name of the Number of Land Value of the sd. Land Towne & profitable unprofitable lands as they Proprietour Acres by Estimate of & his Lands and the and weere lett or Qualificacon the Country quantity of itt wast worth to be lett in the yeare 1640 Lady A. R. P. Arable 50 li s. d. Corcranstowne Allen of 52 - 00 - 00 Meadow 02 05 - 00 - 00 St Westans Irish Papist

	Grosse Number	Land profitable	Land unprofitable
Totall of the aforesaid Parrish ]	A, R. P.	A, R, P,	A. R. P.
of Kildrought is	609 - 00 - 00	, 547 - 00 - 00	and $62 - 00 - 00$

Castletowne and Corcranstowne aforesaid meare on the East with the River Liffie On the West with the Bogg of Mooretowne on the North with the lands of Kilmacredock And on the South with the lands of Kildrought

Corcranstowne aforesaid hath libertye of Common upon the next adjacent Townes

The Impropriacon of Kildrought Castletown And Corcranstowne belonged in the yeare 1640 unto Sr. John Dongan of Castletowne Knight Irish Papist And was sett in the sd. yeare for Thirty pounds per Ann

The small tythes of the said townes and lands of Kildrought Castletowne and Cocranstowne belonged in the yeare 1640 unto one M<sup>2</sup> Nayler And weere sett in the said yeare for the yearely Rent of eight pounds.

(38)

(39)

#### PARISH OF KILLADOWEN

THE PARRISH OF KILLADOWEN meareth on the East wth. the lands of Kildrought On the West wth. the lands of Straffan and the Lands of Barbistowne On the North wth the Lands of Corballis and the Lands of Griffenrath And on the South wth. the River Liffie.

+

## Parrish of Killadowen

Name of the Proprietour & his Qullificacon	Name of the Towne & Lands	Number of Acres by esti- mate of the Country	Land profitable and the quantity of itt	Land unprofitable & wast	Value of the said Lands as they weere lett or worth to be lett in the yeare 1640.
Lady Louth Irish Papist	Killadowne	A. R. P. 169 - 00 - 00	Arable 120 Meadow 004 Pasture Com 040	A. Shrubbywood o5	<i>li s. d.</i> 50 - 00 - 00
Lady Allen of St Wolstans Irish Papist	In Killadowne	005 - 00 - 00	Arable 05		01 - 05 - 00

Killadowen aforesaid meareth On the East and on the South with the River Liffie On the West with the River Ardresse And the lands of Ballymakely And on the North with the lands of Kildrought

There is one castle upon the aforesaid Lady Allen her lands in Killadowen wch in the yeare 1640 was valued to be worth Two hundred pounds; butt being nowe ruined is valued att fourty pounds

There is one Mill upon the Lady Louth her lands in Killadowne aforesaid wch in the yeare 1640 was valued to be worth Tenn Pounds but is nowe ruined and wast

PARRISH OF KILLADOWEN

(42)

Name of the Proprietour & his Qualificacon	Name of the Towne and Lands	Number of Acres by Estimate of the Country	Land profitable and the quantity of itt.	Land unprofitable and wast.	Value of the sd. lands as they were lett or worth to be lett in the yeare 1640.
Gerrald Sutton of Richardstowne Irish Papist	In Ardresse	A. R. P. 142 - 00 - 00	Arable 120 Meadow 008 ffirsi 002	A. Shrubbywood 12	<i>li s. d.</i> 60 - 00 - 00
Lady Allen of St Wolstans Irish Papist	In Ardresse	050 - 00 - 00	Arable 45 Meadow 05		10 00 00

<sup>1</sup> Page 40 blank in text.

23

(4I) 1

#### BARONY OF SALT

John Gaydon of Irishtowne Irish Papist	In Ardresse	15 - 00 - 00	Arable Meadow	10 05	 06 - 00 - 00
Thomas ffitz Gerrald of Clane Irish Papist	In Ardresse	038 - 00 - 00	Arable Meadow	30 08	 10 - 00 - 00

	Grosse Number	Land Prontable	Land Unprontable
Totall of the aforesaid towne	A. R. P.	A. R. P.	A. R. P.
and lands of Ardresse is $\int$	245 - 00 - 00	233 - 00 - 00	And 12 - 00 - 00

Ardresse aforesaid meareth on the East wth. the lands of Killadowne on the West wth the lands of Barbistowne On the North wth, the lands of Ballimakely And on the South wth the River Liffie

There is one Castle upon the lands of Ardresse aforesaid wch in the years 1640 was valued to be worth sixty pounds and is nowe valued to be worth as much

PARRISH OF KILLADOWEN							
Name of the Proprietour & his Qualificacon	Name of the Towne & lands	Number of Acres by Estimate of the Country	Land profitable and the Quantity of itt	Land unprofitable and wast	Value of ye sd. lands as they were lett or worth to be lett in the yeare 1640.		
Lady Allen of St. Wolstans Irish Papist	Ballimakely Tirow & Sealestowne	A. R. P. 128 - 00 - 00	Arable 120 Meadow 003	A. Shrubbywood 05	$\begin{array}{cccc} li & s. & d. \\ 19 & -00 & -00 \end{array}$		

Ballimakely Tirow and Sealestowne aforesaid merare on the East with the Lands of Kildrought On the West with the Lands of Griffinrath on the North with the Lands of Castletowne and the lands of Mooretowne And on the South with the lands of Ardresse

The Value of the Tythes of ye aforesd. lands are included in the Nyneteene pounds Rent.

Dame Mary Dongan of Castletowne Irish Papist	Possockstowne	A. R. P. 136 - 00 - 00	Arrable 120 Meadow 008 Pasture 008		- $li s. d. 24 - 00 - 00$
The sd. Lady Dongan	Liberties of Kildrought	43 - 00 - 00	Arable 40 Pasture 03		- 08 - 00 - 00
Totall of the sd. ]		rosse Number A. R. P. 79 - 00 - 00	Land Profita A. R. 179 – 00 –	P.	Land unprofitable A. R. P. 00 - 00 - 00
Totall of the afores of Killadowne is		A. R. P. 126 00 00	A. R. 704 - 00 -		A. R. P. $22 - 00 - 00$

24

#### PARRISH OF KILLADOWEN

Possockstown aforesaid meareth on the east with the lands of Ballimakely On the West with the lands of Windgats On the North with the lands of Griffenrath And on the south with the lands of Ardresse and the lands of Barbistowne

There is one ould Castle wth a Hall wall; and an orchard thereunto Adjoyning wch sd. Castle and Hall weere valued to be worth Two hundred pounds in the yeare 1640 Butt weere since burned and are now valued to be worth eighty pounds.

There is eight acres of Ashwood upon the Lands of Possockstowne aforesd, wch sd. eight acres of Ashwood are valued to be worth one hundred pounds ster

The libertyes of Kildrought aforesaid being percell of Killdrought are meared wth, the lands of Kildrought

The Tythes of the aforesaid parrish of Killadowen belonged in the yeare 1640 unto S<sup>t</sup> Wolstans; And to be sett in the said yeare weere worth twenty pounds per Ann.

> THE PARRISH OF CASTLEDELAN meareth on the East with the lands of Oughterard On the West with the lands of Ladycastle On the North with the River Liffie And on the South with the lands of Turneings

## Parrish of Castledelan

Name of the Proprietour & his Qualificacon	Name of the Towne & Lands	Number of Acres by Estimate of the Country	Land profitable and the Quantity of itt	Land unprofitable and wast.	Value of the sd. lands as they were lett or worth to be lett in the yeare 164[0]
Robert Rochford of Kilbride Irish Papist	Castledelan	A. R. P. 240 - 00 - 00	Arable 180 Meadow 020 Pasture 030	A. Shrubbywood Io	<i>li s. d.</i> 80 - 00 - 00

Castledelan aforesaid meareth on the East with ye lands of Rewes and the Lands of Priorstowne On the west with the River Liffie On the North with the said River Liffie, and on the South with the Lands of Tipperstowne

There is one Castle upon the aforesaid lands of Castledelan wch in the years 1640 was valued to be worth sixty pounds. But being since repared by  $M^{rs}$  Bowells is now valued to be worth one hundred and flifty pounds.

Lady Allen of St. Wolstans Irish Papist	Priorstowne	A. R. P. 90 - 00 - 00	Arable Pasture	40 50		<i>li s. d.</i> 20 00 - 00
--	-------------	--------------------------	-------------------	----------	--	-------------------------------

There is one mill upon the lands of Priorstowne aforesaid wch. in the yeare 1640 was valued to be worth eight pounds per Ann but is now wast

(44)

(45)

#### BARONY OF SALT

#### PARRISH OF CASTLEDELAN.

Name of the Proprietour & his Quallificacon	Name of the Towne and Lands	Number of Acres by Estimate of the Country	Land profitable and the quantity of itt	Land unprofitable and wast	Value of the sd. lands as they were lett or worth to be lett in the yeare 1640.
William Tipper of Tipperstowne Irish Papist	Tipperstowne	A. R. P. $160 - 00 - 00$	Arable 120 Meadow 040		$\begin{array}{cccccccccccccccccccccccccccccccccccc$

Totall of the aforesaid Parrish )	A. R. P.	A. R. P.		A. R. P.
of Castledelan is $\int$	490 - 00 - 00	480 - 00 - 00	and	10 - 00 - 00

Tipperstowne aforesaid meareth on the East with the Lands of Lyons On the West with the lands of Clownenings On the North with the lands of Castledelan And on the South with the Commons of Moncroge'

There are two Castles upon the lands of Tipperstowne wch in the yeare 1640 were valued to be worth one hundred and twenty pounds butt being since burned are now valued att fourty pounds

The Tythes of the Parish of Castledelan belonged in the years 1640 unto the Cathedrall of S<sup>‡</sup> Patrick Dublin And to be sett in the said years weere valued to be worth twenty five pounds per ann The Viccarage was then valued to be worth tenn pounds per ann.

> THE PARRISH OF KILL meareth on the East wth the Lands of Oughterard On the West wth the Parrish of White Church On the North wth the lands of Castledelan and the lands of Tipperstowne And on ye South wth the Barrony of Naas

(47)

Name of the Proprietour and his Quallificacon	Name of the Towne & Lands	Number of Acres by Esti- mate of the Country	Land profitable and the quantity of itt	Land unprofitable & Wast	Value of the said lands as they were lett or worth to be lett in the yeare 1640.
George Aylmer of Hartwell Esquire Returned a Pro- testant by the Jury Butt knowne to have continued wth the Rebels in the first yeare of the Rebellion and to have gone to the Masse wth them he dyed a papist and bred his children all Papists	In Kill	A. R. P. 267 - 00 - 00	A. Arable 267		li s. d. 81 - 15 - 00

Sec. 1

## Parrish of Kill

(46)

#### PARISH OF KILL

Sr Pall Davis Knight Protestant	In Kill	268 - 00 - 00	Arable Meadow	260 008	 80 - 00 - 00
John Hollder Irish Papist	In Kill	045 - 00 - 00	Arable	45	 11 - 05 - 00

#### PARRISH OF KILL

Name of the Proprietour & his Quallificacon	Name of the Towne and Lands	Number of Acres by Estimate of the Country	Land profitable and the quantity of itt	Land unprofitable and wast	Value of the sd. lands as they were lett or worth to be lett in the yeare 1640.
Joseph Weisley Irish Papist	In Kill	40 - 00 - 00	Arable 40		<i>li s. d.</i> 10 00 00

Totall of the aforesaid Townes A. R. P. 615 - 00 - 00 and lands of Kill is

Kill aforesaid meareth on the East wth. the lands of Killwarneing On the West wth the lands of Rathmore On the North wth the lands of Painstowne And on the South wth the lands of Hartwell

Kill aforesaid hath liberty of Comon upon the Commons of Moncronoge

Joseph Weisly Irish Papist	Painstowne	A. R. P. 112 - 00 - 00	Arable 1	A. 00 12	$\begin{array}{cccccccccccccccccccccccccccccccccccc$
The said Joseph Weisly	Alasty	II2 - 00 - 00		00	50 - 00 - 00
Totall of the said Lands of Pains- towne and Alasty is	A. R. P. 224 : 00 00			-	

#### PARRISH OF KILL

The aforesaid Lands of Painstowne and Alasty meare on the east wth. the Lands of Bishops Court and the lands of Oughterard On the west wth the lands Moncronoge On the North wth the lands of Tipperstowne and the Lands of Turneings and on the South wth the Lands of Kill

There is one Castle upon the lands of Painstown aforesaid wch in the years 1640 was valued to be worth twenty pounds and is nowe valued to be worth as much

27

(48)

(49)

There is one Castle and one Mill-steade upon the lands of Alasty aforesaid wch. weere valued to be worth two hundred pounds in the yeare 1640 butt being ruined are valued att sixty pounds

Both the aforesaid Townes of Painstown and Alasty have liberty of Comon upon ye Mountaine of Moncronog

NOTE. — Georg Aylmer of Hart- well Esquir re- turned a Protest- ant by the Jury butt knowne to have continued with ye Rebels in the first yeare of the Rebellion and to have gone to Masse wth them he dyed a papist and bred his children all Papists	Arthurstowne	A. R. P. 280 - 00 - 00	Arable Pasture	A. 260 02	 li s. d. 60 – 00 – 00
The said George Aylmer	Hartwell	100 - 00 - 00.	Arable	100	 30 -

#### PARRISH OF KILL

Brogestowne Arthurstowne Nycholstowne Bathesland and Hartwell aforesaid meare on the East with the lands of Killwarneing and the lands of Kilhile On the west with the lands of Johnstowne On the North with the lands of Kill And on the South with the lands of Killhile

There is two castles upon the aforesaid lands of Brogestowne and Arthurestowne wch said Castles were valued to be worth flourty pounds in anno 1640 butt being since ruined are now valued att twenty pounds

There is one Castle upon the lands of Hartwell aforesaid wch in the yeare 1640 was valued to be worth one thousand pounds; butt being since ruined is now valued att floure hundred pounds.

There is allose one Mill upon the said Lands of Hartwell wch in the [? yeare] 1640 valued to be worth six pounds per ann.

All the aforesaid lands belonging to George Aylmer have liberty of grasing upon the Comons of Monseager

Name of ye Proprietour & his Qualificacon	Name of the Towne & Lands	Number of Acres by esti- mate of the Country of itt		Land unprofitable and wast	Value of the sd. lands as they were lett or worth to be lett in the years 1640.
Thomas Ash Irish Papist	Great ffornaughts	A. R. P. 94 - 00 - 00	Arable 80 Méadow 08 ffrsie 06		17 - 10 - 00

(50)

#### PARISH OF KILHILE

		PARRISI	H OF KILL			(51)
	of the sd. land of Gre ttle ffornaughts is	eat ffornaughts	} <sup>A.</sup> 166	R. - 00 - 1		
Thomas Ash	fornaughts	72 - 00 - 00	Arable Meadow	60 12	 12 -	00 - 00

Great flornaughts and Little flornaughts aforesaid meare On the East wth the lands of Kill hill and the lands of Rathmore On the West with the Lands of Tipper On the North wth the lands of Hartwell and the Lands of Kill And on the South wth the lands of Arthurstowne And the Lands of Brogestowne

There is upon the lands of Great ffornaughts one stump of a Castle And allose one other stumpe of a castle upon the lands of Little fornaughts wch said stumps have nott beene Repared these twenty yeares and are worth nothing

Both the aforesaid Townes of Great ffornaughts and Little fornaughts Comon upon Monseger

The Great Tythes of the parrish of Kill were possessed in the yeare 1640 by Stephen Duffe of Dublin and to be sett in the said yeare were valued to be worth flourty pounds per Ann.

The smalle Tythes of the parrish of Kill were possessed in the years 1640 by Nycholas Stafford then Viccar And to be sett in the said years were worth Twenty pounds per Ann.

THE PARRISH KILHILE meareth on the East wth. the Barrony of New Castle on the west wth the parrish of Kill on the North wthe parrish of Oughterard On the South wth the Mountaines

Name of the Name of the Number of Land Land Value of the sd. proprietour & towne & Acres by profitable unprofitable Lands as they lands and his Estimate of and the were lett or Qualificacon the Country quantity of itt wast worth to be lett in the yeare 1640. Robert Allen R. P. Arable 480 rli s. d.72 A. Irish Killhile 1540 - 00 - 00 Meadow 060 125 - 00 - 00 Pasture Mo 1000 Papist The sd. Robert Kilwarneing 0100 - 00 - 00 Arable 80 20 - 00 - 00 Allen Pasture 20 Α. R. P. Totall of the aforesaid parrish ] 1640 - 00 - 00 of Kilhile is

## Parrish of Kilhile

29

(53) 1

Kilhile aforesaid meareth on the East with the Mountaines Wicklow On the West with the lands of Rathmore On the North with the lands of Killwarneing And on the South with the lands of Rathmore

There is one Castle upon the lands of Kilhile aforesaid wch in the yeare 1640 was valued to be worth sixty pounds butt being since ruined is now valued att flourty pounds

There is also Two Mills upon the said lands of Kilhile wch in the years 1640 were valued to be worth Thirty pounds and tenn shillings

There is allose upon the lands of Killhile aforesaid one church ane one decayed Abby

#### PARRISH OF KILHILE

Kilwarneing aforesaid meareth on the East with the Commons of Monseagar On the West with the lands of Brogestowne and Arthurstowne On the North with, ye lands of Bishops Court And on the South with the lands of Killhile

There is one Stumpe of a Castle called Black Church upon the aforesaid Lands of Kilwarneing wch said Castle was valued to be worth thirty pounds in the yeare 1640.

There is allose one other ould Castle upon the lands of Kilwarneing wch in the years 1640 was valued to be worth fourty pounds and is now valued to be worth as much.

The Tythes of the aforesaid parrish of Kilhile belonged in the years 1640 unto St. Wolstans And to be sett in the said [year] were valued to be worth Thirty pounds per ann

THE PARRISH OF OUGHTERARD meareth on the east with the Barrony of New Castle On the West with the parrish of Kill on the North with the parrish of Castledelan And on the south with the lands of New Castle (55)

#### Name of the Name of Number of Land Land Value of ye sd. unprofitable Proprietour & the Towne & Acres by estiprofitable Lands as they mate of the and the and were lett or worth his Quallificacon Lands to be lett in the quantity of Country wast yeare 164[0]. itt Donogh O Nayle P. Ii. s. d. A. R. Irish Papist In Oughterard Arable 62 - 00 - 00 60 12 - 00 - 0 Pasture John Allen R. P. Α. Irish In Oughterard 88 - 00 - 00 Arable 80 15 - 12 - 00 08 Papist Pasture Richard Allen Irish In Oughterard 60 - 00 - 00 Arable 60 15 - 00 - 00 Papist Sr Phillip li d. S. Percvall In Oughterard 200 - 00 - 00 Arable 200 40 - 00 - 00 Knight Protestant

## Parrish of Oughterard

30

(54)

#### PARISH OF OUGHTERARD

#### PARRISH OF OUGHTERARD

	A.	R.	P.
Totall of the aforesaid Towne and Lands of Oughterard is	410 -	- 00 -	00

Oughterard aforesaid meareth on the East wth. the Lands of Castlewarneing On the west wth the lands of Monncronoge On the North wth the Lands of Lyons And on the South wth the Bishops Court.

There is one Castle upon the aforesaid Richard Allen his lands in Oughterard wch was valued to be worth Twenty pounds in the yeare 1640 butt being since burned is now valued att Tenn pounds.

Name of ye Proprietour and his Quallificacon	Name of the Towne and Lands	Number of Acres by Estimate of the Country	Land profitable and the quantity of itt.	Land unprofitable and wast	Value of the said lands as they weere left or worth to be lett in the yeare 1640.	
John Allen Irish Papist	Bishops Court	A. R. P. 180 - 00 - 00	Arable 140 Meadow & 040 Pasture		<i>li s. d.</i> 56 - 00 - 00	

Bishops Court aforesaid meareth on the east wth the lands of Castlewarneing On the west wth the lands of Painestowne and the lands of Alasty On the North wth, the lands of Oughterard And on the South wth the Lands of Killwarneing

There is one Castle and other buildings together wth one orchard unto the said castle adioying upon the aforesaid lands of Bishops Courte wch said Castle and buildings were valued to be worth one thousand pounds in the yeare 1640 and being repared by Captaine Allen are now valued to be worth eight hundred pounds.

	(57)				
Name of the Proprietour and his Quallificacon	Name of the towne and Lands	Number of Acres by estimate of the Country	Land profitable and the quantity of itt	Land unprofitable and wast	Value of the said lands as they weere lett or worth to be lett in the yeare 1640.
Sr Phillip Percivall Knight Protestant	Castle- warneing	A. R. P. 260 - 00 - 00	Arable 160 Meadow 040 Pasture 060		li s. d. 64 : 00 : 00
The said Sr Phillip Percivall Knight	Huttonread	136 : 00 : 00	Arable 100 Meadow 016 Pasture 020		40 - 00 - 00

Totall of the sd Lands of R. P. A. Castlewarneing and Huttonread is 396 00 00

Castlewarneing aforesaid meareth on the East wth the lands of Colmonstowne On the west wth the Lands of Bishops Court On the North wth the lands of Lyons; And on the South wth the lands of Black Church.

There is one house upon the lands of Castlewarneing wch in the yeare 1640 was valued to be worth two thousand pounds butt being decayed is now valued att one thousand pounds There is alloge one corne mill and one cloth mill upon the said lands of Castlewarneing butt are both outt of

repaire

Huttonreade aforesaid meareth on the east with the Hill Racoole On the West wth, the lands of Castlewarneing On the North wth the lands of Colmanstowne And on the South wth the Lands of Collioghstowne,

31

(56)

#### BARONY OF SALT

#### PARRISH OF OUGTERARD

Name of the Proprietour and his Qualificacon	Name of the Towne & lands	& Acres by profitable and		Land unprofitable and wast	Value of the sd. lands as they were lett or worth to be lett in the yeare 1640
Mr. Talbott of Dardinsowne Irish Papist	Collinhill Clonaghins & Ballicoman	A. R. P. 163 : 00 : 00	Arable 160 Meadow 003		li s. d. 40 - 00 - 00

Collinhill Clonaghins and Ballicoman aforesaid meare on the east with the Comons of Lyons on the west with the lands of Tipperstowne on the North with the lands of Lyons And on the south with the lands of Oughterard

Mr. Mabelly Aylmer Irish Papist	Terrills Mill wth two Acres of Land	Á. R. P. 02 - 00 - 00	Arable	A. 02		<i>li s. d.</i> 16 - 00 - 00
--	--	--------------------------	--------	----------	--	---------------------------------

The said two acres of land meareth on the east with the lands of Simonstowne on the west with the Lands of Killadowne On the North with the lands of Killadowne And on the South with the lands of Newtowne East

There is one castle upon the aforesaid two acres of land wch in the yeare 1640 was valued to be worth one hundred pounds butt being since ruined is nowe valued att sixty pounds

There is one corne mill and one cloth mill upon the premisses butt ar both ruined and wast

		PARRISH OF	OUGHTERARD		(59)
Name of the proprietour & and his Qualificacon	Name of the Towne and Lands	Number of Acres by estimate of the Country	Land profitable and the quantity of itt	Land mprofitable and wast	Value of the sd. lands as they were lett or worth to be lett in the yeare 1640.
George Aylmer of Hartwell Esquir returned a protestant by the Jury butt knowne to have continued wth the Rebels in the first yeare of the Rebellion and to have gone to Masse wth them he dyed a papist and bred his childred all papists	Lyons	380 - 00 - 00	Arable 340 Meadow 020 Pasture 020		li s. d. 100 - 00 - 00

Totall of the aforesaid Parrish A. R. P. of Oughterard is J 1531 00 00 (58)

Lyons aforesaid meareth on the east wth. the Barrony of New Castle on the West wth the Lady Allen her lands of Rewes On the North wth the lands of Collfitch And on the South wth the lands of Oughterard

There is one house with a garden and orchard thereunto adjoyning upon the aforesaid Lands of Lyons with said house was valued to be worth one thousand pounds in the years 1640 Butt being nowe decayed is vaued att five hundred pounds

The Tythes of ye aforesaid Parrish of Oughterard belonged in the years 1640 either to ye Colledge of Dublin or to the Cathedrall of St. Patricks Dublin And to be sett in ye said years were valued to be worth fourty pounds per ann The Viccaradge of the sd. Parish was then valued to be worth twelve pounds per ann.

#### SA. NICHOLS

#### JA: PEISLEY

#### MEN: MAKESPEARE

1 Quaere Makepeace; see Hardinge's list of Commissioners. Trans. R.I.A. vol. xxiv, p. 48 and other baronies of the present text.

#### INDEX OF IRISH PAPIST PROPRIET'S

		I E.			0.		
А.					[Donogh O Nayle]		55
Lady Allen	14	James Eustace James Eustace		09 21			
Lady Allen	17	Thomas Eustace		25	P.		
Robert Allen	26	James Eustace		23			
Lady Allen	29	J		-3	John Pollickson		25
George Aylmer	31						
Lady Allen	·· 35	ff			0		
Lady Allen	39	Thomas ffitz Gerrald		42	Q.		
Lady Allen	·· 41	Inomas hitz Gonaid		4*	R.		
Lady Allen	42				A.		
T - J- Allow	43	G.			Robert Rochfort		
George Aylmer	·· 45 ·· 47				Robert Rochiort		45
George Aylmer	49	Thomas Jerman [Germai	-	17			
Thomas Ash	50	John Gaydon		25	S.		
Robert Allen	53	John Gaydon		27			
John Allen	55	John Gaydon	•• •	42	Nycholas Sutton		13
Richard Allen	55				Gerrald Sutton		15
John Allen	56	H.			Thomas Tayler		23
Mabelly Aylmer	58	and the strength of the streng			Nycholas Sutton		25
George Aylmer	59	John Holder		47	Gerrard Sutton		42
		L					
D		1.			10		
В.					Τ.		
Christopher Burnell		J.			William Tinner		16
Christopher Durnen	36	Jerman : see GGerma	ine		William Tipper Mr Talbott	•••	46
				1	MI LAIDOLL		58
		K.		1			
				1	U.		
John Clerke	18	L.					
					W.		
		Simond Lutterell		17			
D.		Patrick Long		17	Nycholas Woogan		13
0: W 1: D		Simond Luttrell Lady Louth		22	Sr. Nycholas White		18
Sir Walter Dongan	14	Lady Louth		41	Sr, Nycholas White		32
Sir Walter Dongan	26				Christopher Walsh	• •	35
Dame Mary Dongan Katherin Dillon	22	M.			Christopher Weisley	• •	35
Dame Mary Dongan	27				Nycholas Walsh Joseph Weisley		38
Dame Mary Dongan	23	N.			Joseph Weisley	• •	48
Dame Mary Dongan	·· 35 ·· 38	Limbrick Nottingham		36			
Dame Mary Dongan	43	Donogh O Naile		55	X. Y. Z.		
,	45	, souch o runo		55 1			
	INDEX	OF ENGLISH PROTES	TANT	PRO	PRIETOrs		
А.		ff.		1	I. K. L.		
B.		George ffitzGerrald			М.		
D,		Earle of Kildare		03	1		
John Bee	09	the said Earle the said Earle		04	Mayor of Dublin		36
Jour 200	09	the said Earle		05			
		the said Earle		09	N. O.		
С.		the said Earle		II			
		the said Earle		12	D		
		the said Earle		17	Р.		
D.				1	Sr. Phillip Percivall		
					Sr. Phillip Percivall		5
Mrs. Delahoid	09	G.			and a many torortail	••	57
Sr Paule Davis	47						
		H.			Q. R. S. T. U. W		
E.		Sr John Hoey	:	36	X. Y. Z.		

34

#### INDEX OF TOWNES NAMES

А.				[ G.				0.			
Ardresse				Griffinrath			~ ·	Ovedstowne			
Alasty			42 48	Graysallagh		•••	04 12	Oughterard		••	13 55
Arthurstowne				Graiglyn		••	12	Oughteratu			55
AILIUISLOWIC			49	Glaigiyu		•••	12				
								P.			
B.				H.				F.			
								Parsonstowne			29
Blakestowne		• •	03	Hartwell			49	Possextowne			43
Barrogstowne	• •	• •	04	Huttonread			57	Priorstowne			
Balliheig			05					Painstowne			45 48
Balligorne Brianstowne			09								
Bebush			12	J.							
Bebush	••	••	14 26	3.				Q.			
Barbistowne	••	••		Ioninstowne			12				
Ballimadeene	•••	••	27 29	Irishtowne			2/				
Balscott			33				-/	-			
Ballimackely								R.			
Brogestowne			43 49					Description			
Bathesland			49	K.				Ravensdale	••	••	04
Bishops Court	•••		49 56	1 .				Rowinstowne		••	04
Ballicoman			58	Kealestowne			04	Rowske Rewes	••	••	11
LOUALIOULIALA			20	Kelliestowne			об	Rewes	••		30
				Kilmacredock			33				
С.				Kildrought			35				
				Kildrought			36	S.			
Cormackstowne			05	Killadowne			41				
Crinestowne			05	Libertyes of Ki	ldrought		43	Shyan		· · ·	04
Curraghanstown	e		05	Kill		••	47	Sigginstowne			05
Cartowne			06	Kill			48	Smithstowne			12
Crinestowne			06	Kilhile			53	Straffan			25
Coonestowne			12	Killwarneing			53	Straffan			26
Clonagh			13					St. Wolstans			29
Corballis			14	1				Simonstowne			30
Confy			21	L.				Stacumny			30
Collinstowne			22					Stacumny			31
Colfitch			30	Laraghes			03	Sealestowne		· · ·	43
Castletowne			38	Leixlip			17				
Corcranstowne			39	Leixlip			18				
Castledelan			45	Land consealed			23	T			
Castlewarneing			57	Laughlenstowne			30	T.			
Clonaghins			58	Lyons			59	Taslastowna			~
Collinhill			58					Toolestowne Trodstowne		••	04
[Concealed land]		••	23					Teightooe	••		05 11
D								Tirnehary			II
D.				M.				Tirow			43
Domdata				10			-	Tipperstowne			45
Dowdstowne Donaghstowne	••		04	Manooth			03	Terrillis Mill			58
Derinstowne	••		04	Moonecooly		••	04	I CITIMO MIL			50
	••	• •	05	Great Mawes		••	05				
Donaghcomper	••		29	Little Mawes Moretowne			05	U.			
				MOLECOMILE	••	•••	38	1			
E.								1			
								W.			
Eyrsland	• •		33	N.				Walloratowna			02
				Newton			06	Wallerstowne Windgates			03 11
C.				Newtownemacal				Wallerstowne			22
ff.				.Newtowne		••	15 21	Wanciscowild			
Granta Harmana	hte		-	Newtowne East	••	••	30				
Greate ffornaugh		••	50	Nycholstowne			30 49	X. Y.	Z.		
tuccio normangh	40		50	i rayononano wuo	••		49	*** **			

## INDEX OF TIMBER WOOD & OF COMONS

Comons	A			Timber	G			Timber	P	
Alarty Arthurstowne		::	49 50	Griffinrath	••	••	07	Possockstowne	••	
Timber	в				H			Comon	s P	
								Painstowne		 0.1
Brianstowne Bebush	•••	••	13 14	Timber	T					
Bebush			26	TIMOO	3				0	
Debusa		2.0		Irishtowne		• •	27		Q	
Comons	в							Timber	R	
_				Timber	ĸ			1 million	**	
Barrogstowne			07	1 moor	**			Rowinstowne		 08
Barbistowne			28	Kealestowne			08	Rowske		
Brogestowne	••	2.4.4	50	Kelliestowne			08			 -5
Bathsland	••		50							
								Comons	R	
Timber	С			Comons	K					
								Revensdall	14.40	 
Crinestowne			08	Kildrought			37	Rowske	••	 13
Carraghanstown			08				48			
Conestowne		3.8	13	1824				Timber	C	
Confy		••	21					Timber	5	
				Timber	L	16.		Sigginstowne		08
Comons	C			100				St Wolstans		
	1.052.00			Leixlip	24		18			 3*
Confy			21							
Corironstowne			39					Commo	ns S	
				Commons	L					
	-							Shian		 07
Timber	D			Land concealed		2.2	23			 26
D 1.			~					Simonstowne	• •	 32
Dowdstowne		· · · ·								
Donaghstowne	• •	••	00	Timber	M			Timber	Τ.	
				Manooth						
I	£			Monecooly	••	••	07	Tolestowne		 08
				Great Mawes	•••	••	08 08	Trodstowne		 08
	-			Little Mawes			08	Tirnehary		 12
Comons	F			Dittio manos			00	U.		
Great ffornaugh	nts		51							
Little ffornaugh	nts		51	Comons	N			Timber	w	
			-							
Comons	G			Nycholstowne	•••	••	50	Windgates	•••	 12
Griffinrath			07		0			Х. У.	Z.	

36


10

## INDEX OF OBSERVACONS

In Ardresse one Castle In Alasty One Castle &	42	In Irishtowne				
One Castle &				27	In Newtowne East one house	32
	49	one Castle & two mills				
Millsteede		two mins			0	
		K			In Oughterard	56
В					On Castle	50
In Barbistowne	28	In Kellyestowne		08		
One Castle		one Castle & one house			P	
One house &		In Kildrought		37		
one quarry In Brogestowne		One house		51	In Parsonstowne	32
two Castles	50	three Mills &			One Castle	
In Bishopscourt	56	One Bridg			In Parseckstowne One Castle	44
two houses		In Killadowne one Castle and		41	In Priorstowne	45
One Chappell of Ease		One Mill			One Mill	15
One Dovehouse & One Mill		In Killhile		53	In Painstowne	49
		one Castle one Church			One Castle	
С		two mills &				
In Confy	21	One Abbey			Q	
One Castle		In Killwarneing		54		
One Mill & One Quarrie		two Castles			R	
In Contlatoruma	38				K	
two Castles		L			In Rewes	32
In Castledelan	45	1			One Castle	
One Castle In Castlewarneing		In Laraghbrine		06		
one house &	57	One Castle and			S	
two Mills		One house In Leixlipp		18		
		One Castle		10	In Straffon One Castle	26
D		two Mills			One Church	
-		One Dovehouse & One Salmon Leape			one house &	
E		In Leixlip		19	one mill	
F		One Stone house		~	In St Wolstans one house &	31
		one Church			foure Mills	
In great ffornaughts one Castle	51	one Bridge & two Quarries			In Simonstowne	32
In little ffornaughts	51	In Lyons		59	One castle	
one Castle		one house		55		
					' T	
G		м			Teightooe	
In Griffenrath	07	AVA .			One Castle	12
one house		In Manooth		06	In Tipperstowne	46
		one house and			two Castles	-
н		two Mills In Manooth		07	In Terrillsmill one Castle &	58
		One Chapell of ease		51	two mills	
In Hartwell	50	two bridges & two				
one Castle & One Mill		Malthouses In Mooretowne one Cast	le	28	V. W. X. Y. Z.	
Ono min		i in Moorecowne one Cast	10	38	I V. W. A. I. Z.	

A true copy JAMES MILLS D.K.R. 19,12.01

37



# County of KILDARE NAAS BAR<sup>y<sup>1</sup></sup> Barrony of N[AAS] Parrishes in the said Barrony

## (Vizt.)


RATHMORE	[PAGE]	03
TIPPER		11
KILL <sup>2</sup>		15
KILLISHAE		17
CARNALLWAY		23
YEOGOGSTOWNE 3	27	
BRENOCKSTOWNE		31
COTLANDSTOWNE	4	33
GILTOWNE		35
WHITE CHURCH		39
BOWDINGSTOWNE		45
SKERLOCKSTOWN	E	51
CARDIFSTOWNE		53
JOHNSTOWNE &		55
NAASS		57.

<sup>1</sup> Represented by the modern baronies of Naas North and Naas South. Under the Act 6 & 7 Wm. IV. c. 84, s. 51. the parishes of Ballybought, Ballymore Eustace and Tipperkevin were transferred from the barony of Upper cross, county Dublin, to the barony of Naas South; see *Report* Census of Ireland 1841.

\* Remainder of parish in barony of Salt.

<sup>8</sup> Cf., present parishes of Ballymore Eustace and Gilltown.

4 Ct., present parish of Ballymore Eustace.



THE SURVEY OR ESTIMATE of ye Barrony of Naas taken by us whose names are hereafter subscribed by vert[ue] of a Comission from ye Right Hono<sup>ble</sup> the Lord Deputy and Councel beareing date ye 20<sup>th</sup>. of Septemb<sup>\*</sup> 1654.

#### Meares.

The said Barrony of Naas meareth on ye East wth. ye lands of Monifine from thence to the lands of three Castles from thence to ye lands of Tubber Cavaine from thence to ye lands of Doddingstowne from thence to ye lands of Ballymore Eustace from thence to ye lands of Ardenwood & from thence to the lands of Tubber in the County of Dublin. On the West ye said Barrony meareth with ye parish of Ladytowne in ye Barrony of Connell and ye lands of Halverstowne in ye Barrony of Clane unto ye River Liffie untill you come to ye lands of Castle Dillon. On the North ye said Barrony of Naas meareth wth. ye said lands of Castle Dillon the lands of Typperstowne the lands of Oughterard, the lands of Bishopps Court, the lands of Alastine the lands of Great ffornaght, the lands of Brogustowne and ye lands of Kilhile all in ye Barrony of Salt. And on the South the aforesaid Barrony of Naas meareth with ye lands of Dunlavaine unto the lands of Miltowne Dunlavaine and from thence wth. pt. of ye Parish of Uske in ye Barrony of Narragh and Reban unto ye Lands of Kilrienny & from thence with ye lands of Kilcullen to ye lands of Harberttstowne.

#### Soyle.

The Soyle of the aforesaid Barrony of Naas is generally good for all sorts of Corne & Cattle.

#### Rivers.

The River called the Liffy is the onely River

wch. runneth through or by the Barrony of Naass aforesaid.

THE PARISH OF RATHMORE meareth on ye East with ye la[nds] of Kilhile, on the South and South East the said Parish meareth with ye lands of three Castles, southweast with the lands of ye Parish of Typper. And on ye North wth. ye lands of Brogustowne and Arthurstowne.

Name of the Proprietor & his Qualificacon	Name of the towne & lands.	Number of Acres by estimate of ye country.	Land profitable & ye quantitye of it.	Land unprofitable & wast.	Vallue of ye sd. lands as they were let or worth to be let in ye yeare 1640.
John Cheevers of Mayston Esq Irish Papist	In Rathmore	A. R. P. 402.00.00	Arrable 400 Meadow 002		£. s. d. 60 . 00 . 00
Nicholas Sutton of Typper Irish Papist	In Rathmore	024 . 00 . 00	Arrable 24		03 . 12 . 00.
Edward Allen of Bishopscourt Irish Papist	In Rathmore	072 . 00 . 00	Arrable 70 Meadow 02		II . 00 . 00
Andrew Dunne of Rathmore Irish Papist	In Rathmore	002 . 00 . 00	Arrable 02		00.06.00.

## Parrish of Rathmore.

#### PARRISH OF RATHMORE.

[4]

Name of the Proprietor & his Qualificacon.	Name of the towne & lands.	Number of Acres by estimate of ye country.	Land profitable & ye quantity of it.	Land unprofitable and wast.	Vallue of ye sd. lands as they were let or worth to be let in ye yeare 1640.
John Dunne of Rathmore Irish Papist	In Rathmore	A. R. P. 02.00.00	Arable 02		£. s. d. 00 . 06 . 00
—Sagry <sup>2</sup> of ye Cabraugh Irish Papist.	In Rathmore	140 . 00 . 00	Arrable 140		22 . 00 . 00

<sup>1</sup> Preceding page (2) blank in text <sup>2</sup> Quaere Segrave

(3) 1

#### PARISH OF RATHMORE

- Hancock. of Dublin	In Rathmore	140 . 00 . 00	Arrable	140	-	 22 . 00 . 00
- Long of Rathmore Irish Papist.	In Rathmore	060 00 . 00	Arrable	60	-	 10 . 00 . 00
William Eustace of Cradockstowne Irish Papist,	In Rathmore		Arrable Meadow	12, 02,	÷	 02.16.00
Totall of the afe lands of Rath		Grossie Numb. A. R. P. 856 . 00 . 00	A	and profita 	P.	

PARRISH OF RATHMORE.

(5)

[6]

The aforesaid towne & lands of Rathmore extendeth unto ye mountaines to ye high way leading to Dublin called Slycoulagh from thence to ye high way of Crosbride from thence to ye great slade of Kilhile called Slade, Clonduffe, betwixt Kilhile and Rathmore from thence wth. ye Comon upon Mon Sagry as farr as ye High way to Dublin, from thence to ye lands of Edstowne to ye Vallie called Backsolis from thence to a place called ye Cross.

There is upon John Cheever aforesaid his lands in Rathmore one Manno<sup>†</sup>. House or Castle and one Mill both the which are now wast.

Upon Sagry of ye Cabraugh his lands in Rathmore aforesaid there is one Castle wast.

Upon Hancock of Dublin his lands in Rathmore aforesaid there is one Castle wast.

Upon ye aforesaid Long his lands in Rathmore there is one Castle wast.

There belongeth to ye aforesaid towne & lands of Rathmore one thousand acres of Pasture which lieth in Comon betweene the sevall Proprietors.

William Dixon Esq sonne & heire of Sr. Robert Dixon Knight deceased produced before us one deed of Mortgage bearinng date ye 6<sup>th</sup>, of Decemb<sup>r</sup>. 1636 made by the aforesaid William Eustace of Cradockstowne, unto S<sup>\*</sup>. Robert Dixon Knt. upon ye said Eustace his lands in Rathmore aforesaid in consideračon of the sume of sixty pounds paid unto the said Eustace by the said Sr. Robert Dixon with condition of Redemption upon repayment of the said sume of sixty pounds unto the said Sr. Robert his heirs & in manner as in ye said deed is declared.

PARRISH OF RAT	HMORE.	
----------------	--------	--

Name of the Proprietor & his qualificačon.	Name of the towne & lands	Numbr. of Acres by estimate of ye country.	Land profitable & ye quantitie of it.	Land unprofitable & wast.	Vallue of the said lands as they were let or worth to be let in ye yeare 1640.
William Eustace of Cradockstowne Irish Papist	Pheelipstowne	A. R. P. 160 . 00 , 00	Arrable 160		£. s. d. 24 . 00 . 00

#### BARONY OF NAAS

The said Wm. Eustace	Edstowne	120 . 00 . 00	Arrable	120	-	 £ 40 . 00 . 00
		Grossie Numb.	1	Land profital	ole	
Totall of ye said lands of Pheelipstowne & Edstowne is {		ACR. R. P. 280.00.00		A. R. 280.00.0	P.	

Pheelipstowne aforesaid meareth on ye East wth. ye mountaines of three Castles, on ye West wth. the lands of Newtowne & More, on ye North wth. ye lands of Rathmore, and on ye South wth. ye lands of Monfine & Agarard.

Pheelipstowne aforesaid is mountaine land and hath a large Comon upon ye Red Mountaine extending to Clandinkin towards Monfine in ye County of Wicklow and consistenth of one hundred acres of Country measure or thereabouts.

Edstowne aforesaid meareth on ye East with ye lands of Blackhall, on the West wth. ye lands of Cradockstowne on ye North with ye lands of Newtowne õ More, and on the South with ye lands of Swordvalstowne.

There is one Castle upon ye aforesaid lands of Edstowne.

Edstowne aforesaid hath a large Comon upon ye Mountaine.

-		PARRISH O	F RATHMORE.		(7)
Name of the Proprietor & his qualificačon	Name of the towne & lands	Numbr. of Acres by estimate of ye Country.	Land profitable & ye quantitie of it.	Land unprofitable & wast.	Vallue of ye said lands as they were let or we[re] worth to be let in ye year[e] 1640.
Rowland Eustace of Blackhall Irish Papist.	Blackhall	A. R. P. 200 . 00 . 00	Arable 200		£. 30 . 00 . 00
The said Rowland Eustace	Litle Newtowne	060 . 00 . 00	Arrable 60		09.00.00
Totall of ye sd. lan Blackhall & litle l	nds of Newtowne is }	Grossie Numbr A. R. P. 260.00.00	A. 1	rofitable R. P. 00.00	

Blackhall and Little Newtowne aforesaid meare on the East with ye lands of Helshestowne on the West wth. ye lands of Punchestowne on the North wth. ye lands of Edstowne, and on the South wth. ye lands of Tubber Cavan

There is one Castle and one wast Mill upon ye aforesaid lands of Blackhall

There belongeth unto ye aforesaid lands of Little Newtowne about one hunded. acres of Comons.

44

#### PARISH OF RATHMORE

#### PARRISH OF RATHMORE

Name of the Proprietor & his Qualificacon.	Name of the towne and lands	Numbr. of Acres by estimate of ye country.	Land profitable & the quantitie of it.	Land unprofitable and wast.	Vallue of ye said lands as they were let or were worth to be let in ye yeare 1640.
John Cheevers of Mayston Irish Papist.	Agarard	A. R. P. 140 . 00 . 00	Arrable 140		£ s. d. 40.00.00

Agarard aforesaid meareth on ye East wth. the Mountaines of Monfine on the West with ye lands of Edstowne, on ye North wth. ye lands of Pheelipstowne, and on ye South wth. ye lands of Tubber Cavan.

The said lands of Agarard have a large Comon upon ye Mountaines consisting of about three hundred & fifty acres.

Michaell Delahoid Irish Papist.	Punchestown and Nunstowne	A. R. P. 300 . 00 . 00	Arrable	A. 300		£. 55 . 00 . 00
---------------------------------------	---------------------------------	---------------------------	---------	-----------	--	--------------------

The said lands of Punchestowne and Nunstowne meare on ye East wth. ye lands of Blackhall, on ye West wth. ye lands of Cradockstowne, on ye North wtih ye lands of Edstowne and on ye South with ye lands of Swordvalstowne.

There is one Castle upon ye aforesaid lands of Punchestowne now wast.

The said lands have a Comon of fourty acros or thereabouts belonging to them.

#### PARRISH OF RATHMORE.

Name of the Proprietor & his Qualificacon	Name of the towne & lands.	Numb: of Acres by estimate of ye Country.	Land profitable & ye quantitie of it.	Land unprofitable and wast.	Vallue of ye said lands as they were let or worth to be let in ye yeare 1640
John Allen of Sr. Wolstans Irish Papist.	The one moyetie of Welshetowne	A. R. P. 40.00.00	Arrable A. 40		£. s. đ. 06 . 00 . 00
Alexand <sup>7</sup> . Eustace of Duddingstowne Irish Papist.	The other moietie of Welshestowne	40 . 00 . 00	Arrable 40		06.00.00

	Grossie Numbr.	
Totall of ye afores <sup>d</sup> . } Parrish of Rathmore is }	A. R. P.	
Parrish of Rathmore is $\int$	1916 . 00 00.	

The said lands of Welshestowne meare on ye East and South with ye lands of Tubber Cavan, and on ye West and North-West with ye lands of Blackhall and Little Newtowne.

There are two stumps of Castles upon ye aforesaid lands of Welshestowne

Welshestowne aforesaid hath liberty of Comon upon ye Mountaine of Tubber Cavan

The tithes of the aforesaid Parish of Rathmore were possessed in ye years 1640 by Robert Weldon Papist and were worth to be let in ye said years one hundred pounds per annum.

[8]

(9)

THE PARRISH OR TIPPER meareth on ye East with ye Parish of Rathmore, on ye West wth ye lands of Naas, on ye North wth. ye lands of Westowne & ye lands of Great Fornaughts, and on ye South wth. pt. of ye lands of Swordvalstowne & part of ye lands of Naas.

## Parrish of Tipper.

Name of the Proprietor and his Qualificacon.	Name of the towne & lands	Number of Acres by estimate of ye Country.	Land profitable & ye quantitie of it.	Land unprofitable and wast.	Vallue of the said lands as they were let or worth to be let in ye yeare 1640.
Nicholas Sutton of Tipper Irish Papist.	Tipper	A. R. P. 600 . 00 . 00	Arrable 400 Meadow 080 Past & 120. Comon		£ 100 . 00 . 00

Tipper aforesaid meareth on the East with ye lands of Newtowne õ More, on the West with ye lands of Naas on ye North with the lands of Little Farnaughts, and on the South with ye lands of Cradockstowne.

The aforesaid lands of Tipper are well inclosed.

There are three mills upon ye lands of Tipper.

Sr. John Hoey claimeth one yearly rent charge of six pounds issueing and groweing due out of the above lands of Tipper, granted by John Sutton of Tipper unto Sr. John Hibbott his heires and assignes in consideracon of ye sume of sixtie pounds with condicon of Redempcon upon payment of the said sume as by deed produced before us beareing date the 26 of October 1633 may more fully appeare.

	PARRISH OF TIPPER.					
Name of the Proprietor & his Qualificacon	Name of the towne & lands	Numb: of Acres by estimate of ye Country	Land profitable & ye quantitie of it	Land unprofitable & wast.	Vallue of the said lands as they were let or worth to be let in ye yeare 1640.	
William Eustace of Cradockstowne Irish Papist.	Baltarsney	A. R. P. 40 . 00 . 00	Arrable 40		£	
The said William Eustace	Cradockstowne	620 . 00 . 00	Arrable 600 Meadow 020		90 % 00 % 00	
John Lattin of Morristowne Irish Papist.	In Cradockstowne	100 . 00 . 00	Arrable 100	,	010 , 00 , 00	

Baltarsney & Cradockstowne is

<sup>1</sup> Page to blank in text

160 . 00 . 00

(11) 1

Baltursney aforesaid meareth on ye East wth. ye lands of Edstowne & Blackhall, on ye West wth. ye lands of Tipper, on ye North wth. ye lands of Newtowne õ more, And on ye South wth. ye lands of Punchestowne and Cradockstowne.

Cradockstowne aforesaid meareth on ye East wth. ye lands of Punchestowne, on ye West wth. ye lands of Naas, on ye North wth. ye lands of Tipper And on ye South with ye lands of Nurny.

There are two Castles inhabited, upon ye aforesaid lands of Cradockstowne.

There is also one Wast Mill upon ye lands of Cradockstowne.

	(13)				
Name of the Proprietor and his Qualificacon	Name of the towne & lands.	Numbr. of Acres by estimate of ye Country.	Land profitable & ye quantitie of it.	Land unprofitable and wast.	Vallue of ye said lands as they were let or worth to be let in ye yeare 1640.
Sagry <sup>1</sup> of Cabraugh Irish Papist.	In Newtowne õ more	A. R. P. 240 . 00 . 00	Arrable 240		$ \begin{array}{c} \pounds & s. & d. \\ 34 & 00 & 00 \end{array} $
William Earle of Stafford Protestant	In Newtowne ð more	040 . 00 . 00	Arrable 40		060 . 00 . 00

Newtowne õ more aforesaid meareth on ye East with ye Parish of Rathmore on ye west wth. ye lands of Tipper on ye North with Balshesland, and on ye South with ye lands of Baltrasny.

There are foure Castles upon ye aforesaid lands of Newtowne ö more.

#### CLAIME.

George Carr for and on ye behalfe of ye Earle of Strafford claimeth the above lands in Newtowne 8 more as the said Earle his inheritance wth. Comon of Pasture thereunto belonging.

	[14]				
Name of the Proprietor & his Qualificacon	Name of ye towne & lands.	Numbr. of Acres by estimate of ye country.	Land profitable and ye quantiti of it	Land unprofitable and waste	Vallue of the said lands as they were let or worth to be let in ye yeare 1640
Nicholas Sutton of Tipper Irish Papist.	Bathesland	A. R. P. 80 . 00 . 00	Arrable 80		£. s. d. 06.00.00

Bathesland aforesaid meareth on ye East with ye lands of the Parish of Rathmore, on ye west wth. ye lands of Great Fornaughts, on the North with ye lands of Brogustowne, And on the South with ye lands of Newtowne õ More.

#### BARONY OF NAAS

Phillip ffitz Gerrald of Allen, Esquire Irish Papist.	Little Fornaughts	A. R. P. 72 . 00 . 00	Arrable Meadow	A. 60. 12.	 £. s. d. 09.00.00
Totall of ye afo Parish of Tip	presaid }	Grosse Numb, A. 1792 . 00 . 00			 41

Little Fornaughts aforesaid meareth on ye East with Bathesland, on ye South and West with ye lands of Tipper, and on the North with ye lands of Great flornaughts.

Little ffornaught aforesd. hath liberty of graiseing twelve cows & one Bull upon the Comõns betweene ffornaught and Tipper.

Two parts of the Tithes of ye aforesaid Parish of Tipper belong to ye Colledge of Dublin, and ye third part to ye Earle of Strafford all which said tithes were worth in ye yeare 1640 sixty pounds p anñ.

#### CLAIME.

George Carre for and on ye behalfe of ye aforesaid Earle of Strafford claimeth ye aforesaid of ye tithes of the parrish of Tipper as ye said Earle his inheritance.

> THAT PART OF THE PARISH OF KILL which is in ye Barony of Naas meareth on the East with ye lands of Duddingstowne, on ye West wth ye lands of Killishae, on the North with ye lands of Punchardstowne and Tubber Cavan, and on the South wth. ye lands of Phlemingstowne and Donande.

## Parrish of Kill

Name of ye Proprietor & his qualificacon.	Name of ye towne & lands	Numb. of Acres by Estimate of ye Country.	Land profitable and ye quantiti of it.	Lands unprofitable & wast.	Vallue of ye said lands as they were let or worth to be let in ye yeare 1640.
Richard Bealing Irish Papist.	Shurdvalstowne	A. 250 . 00 . 00	Arr : 180 Mead : 010.	Turfe Bog. 60	£. s. d. 30 . 00 . 00

Sharvalstowne aforesaid meareth on ye East with ye lands of Great Morganstowne, on ye West with ye lands of Killishae, on ye North with ye lands of Punchestowne, and on ye No [sic] South with ye lands of Phlemingstowne There is one Castle upon ye aforesaid lands of Shurdvalstowne.

(15)

#### PARISH OF KILLISHAE

	(16)				
Name of the Proprietor & his Qualifican.	Name of the towne & lands	Number of Acres by estimate of ye Country.	Land profitable & ye quantity of it.	Land unprofitable and wast.	Vallue of ye said lands as they were let or worth to be let in ye yeare 1640.
Sr. John Hoey knight. Protes <sup>‡</sup> .	Silliagh	A. R. F. 100.00.00	Arrable 100		£. s. d. 20 . 00 . 00
Totall of ye afores in the Parish of		Grosse Number A. R. P. 350 . 00 . 00	Land Prof A. R. 290 . 00	P. A	d Unprofitable R. P. 0.00.00

Silliagh aforesaid meareth on ye East with ye lands of Little Morganstowne, on the West wth ye lands of Phlemingstowne, on the North with the lands of Swordvallstowne and on the South on the lands of Donaud.

The tithes of the aforesaid lands in the Parish of Kill were possessed in the years 1640 by William Archbold of Timolin and were worth in the said years three pounds p Anñ.

THE PARRISH OF KILLISHAE meareth on ye East with ye lands of Shurdvallstowne and Donaude, on the West with ye lands of Ladytowne and Newhall, on the North with ye lands of Naas, and on the South with ye lands of Cotlandstowne, the lands of Harristowne and the lands of Herberstowne.

## Parrish of Killishae

Name of the Proprietor and his Qualificacon.	Name of the towne & lands	Number of Acres by estimate of the Country.	Land profitable & the quantitie of it.	Land unprofitable and wast.	Vallue of the said lands as they were let or worth to be let in ye yeare 1640.
Richard Bealing Irish Papist.	Killishae	A. R. P. 140.00.00	A. Arrable 120. Meadow 020.		£. s. d. 21.00.00

Killishae aforesaid meareth on ye East with the lands of Phlemingstowne, on the South wth. the lands of Ouldtowne on the North and West with the lands of Newland.

There is one Castle and one Mill upon the aforesaid lands of Killishae.

p

49

(17)

#### BARONY OF NAAS

#### PARRISH OF KILLISHAE.

(18)

(19)

Name of the Proprietor & his Qualificacon	Name of the towne & lands.	Number of Acres by Estimate of the Country	Land profitable & the quantitie of it.	Land unprofitable & wast.	Vallue of the said lands as they were let or worth to be let in ye yeare 1640.
Christopher Eustace of Newland Irish Papist.	Phlemingstowne	A. R. P. 284 . 00 . 00	Arrable 284		£ s. d. 20.00.00
The said Christopher Eustace	Steeventowne wth. Balligurtan pcll thereof.	206 . 00 . 00	Arrable 206 Meadow 006		40 . 00 . 00
The said Christoph <sup>r</sup> . Eustace	Newland	320. 00 , 00	Arrable 200 Meadow 020 Pasture 100.		55 . 00. 00

810 . 00 . 00

Phlemingstowne aforesaid meareth on the East with the lands of Donaud on the West with the lands of Killishae on the North with the lands of Shurdvalstowne, and on the South with ye lands of Mullagh Cash.

There is one Castle upon ye aforesaid lands of Phleminghstowne.

ſ

The said lands of Phlemingstowne have a Comon of Pasture and Bogg consisting of one hundred acres belonging to them.

#### PARRISH OF KILLSHAE.

The aforesaid lands of Steephenstowne and Ballygurtan meare on the East with ye lands of Milestowne, on the West with the lands of Dowdingstowne, on the North with ye lands of Newland, and on the South with ye lands of Walterstowne.

There is one Castle upon ye aforesaid lands of Steephenstowne.

Newland aforesaid meareth on the East with ye lands of Killishae, on the West wth. ye Comons of Ladytowns and Newhall, on the North with ye lands of Naas and on the South with ye lands of Steephenstowne.

Newlands aforesaid is a Mannor, towne and hath priviledge of Court Leet.

There is one Castle and one Mill upon ye aforesaid lands of Newland.

Name of the Proprietor & his Qualificacon.	Name of the towne and lands.	Number of Acres by estimate of ye Country.	Land profitable & the quantitie of it.	Land unprofitable and wast.	Vallue of the said lands as they were let in ye yeare 1640.
George ffitz Gerrald Earle of Kildare Protestant.	In Milettstowne	A. R. P. 60.00.00	Arrable 60		£ s. d. 15 . 00 . 00
Christopher Eustace of Newland Irish Papist.	In Milettstowne	34 . 00 . 00	Arrable 30 Meadow 04		10 . 00 . 00

50

lands is

#### PARISH OF KILLISHAE

PARRISH OF KILLISHAE.

Name of the Proprieto <sup>r</sup> . & his qualificaĉon.	Name of the towne and lands.	Number of Acrs. by estimate of the Country.	Land profitable & ye quantitie of it.	Land unprofitable and wast.	Vallue of the said lands as they were let or worth to be let in ye yeare 1640.
John Lattin of Morristowne Irish Papist.	In Milettstowne	A. R. P. 30,00,00	Arrable 30		10 . 00 . 00

Totall of the aforesaid A. R. P. lands of Mylettstowne is 124.00.00

Milettstowne aforesaid meareth on the East with ye lands of Mullagh Cash on the West with the lands of Steephenstowne on the North with the lands of Ouldtowne and on the South with ye lands of Walterstowne.

There is one Castle upon ye aforesaid lands of Milettstowne.

Rowland Eustance of Mulla Cash Irish Papist.	Mulla Cash	A. R. P. 180.00.00	Arrable	а. 140	A. Shrubbywood 40	£ s. d. 30.00,00
The said Rowland Eustace	Ouldtowne	060 . 00 . 00	Arrable	60.		06 . 12 . 00.

#### PARRISH OF KILLISHAE.

Name of the Proprietor and his qualificacon.	Name of the towne & lands	Numbr of acres by estimate of the country.	Land profitable & the quantitie of it	Land unprofitable and wast.	Vallue of the said lands as they were let or worth to be let in the yeare 1640.
Rowland Eustace of Mulla Cash. Irish Papist.	Newtowne	A. R. P. 80.00.00	Arrable 80		£ s. d. 12.00.00
Totall of ye afores of Mullagh Cash N and Ouldtowne is		Grosse number A, R, P. 320 . 00 . 00	Land profi A. R. 280 . 00	P. /	d unprofitable A. R. P. O. OO. OO
Totall of the afores Psh of Killishae is	said }	A. R. P. 1394 . 00 . 00	A. R. 1354 , 00		A. R. P. 10,00.00

Mulla Cash aforesaid meareth on the East wth. ye lands of Donaud on the West with ye lands of Harristowne on the North with ye lands of Ouldtowne and on the South with the lands of Phlemingstowne.

There is one Castle and one Wast Mill upon the aforesaid lands of Mulla Cash.

There belongeth to the lands of Mullagh Cash about one hundred acres of Comon and turffe bogg.

Ouldtowne aforesaid meareth on the East with the lands of Mullagh Cash, on the West with ye lands of Newland on the North with ye lands of Killishae and on the South with ye lands of Milettstowne.

Newtowne aforesaid meareth on the East with ye lands of Naas, on the West with ye lands of Ladytowne, on the North with ye lands of Sigginstowne, and on the South with ye lands of Newland.

51

(20)

(21)

#### BARONY OF NAAS

#### PARRISH OF KILLISHAE.

The impropriation of ye aforesaid Parrish of Killishae belonged in the yeare 1640 unto Symon Luttrell of Luttrelstowne, the thirds were possessed in the said yeare 1640 by Nicholas Stafford then Viccar. The whole tithes were worth to be let in the said yeare one hundred and twenty pounds per ann.

#### THE PARRISH OF CARNALLWAY meareth on the East wth. ye lands of Cotlandstowne, on the West with we lands of Costle Martin and

the West wth. ye lands of Castle Martin and Greenhill, on the North with ye lands of Stephenstowne and Miletstowne, and on the South with ye River Liffie.

## Parrish of Carnallway.

Name of the Proprietor and his qualificačon	Name of the towne & lands	Number of acres by estimate of the Country.	Land profitable & ye quantitie of it.	Land unprofitable and wast.	Vallue of the said lands as they were let or worth to ba let in ye yeare 1640.
Sr. Morrice Eustace knt. Protestant	Cornallway	A. R. P. 166 . 00 . 00	Arrable 160 Meadow 006		£. s. d. 24 . 00 . 00
The said Sr. Morrice Eustace	Harristowne	130 , 00 , 00	Arrable 120 Meadow 010		£ s. d. 40 . 00 . 00
The aforesaid Sr. Morrice Eustace	Walterstowne	050 . 00 . 00	Arrable 50		07 . 00 . 00

Totall of ye aforesaid lands	)	Α.	R.	Р.	
of Cornallway, Harristowne,	>	346 .	00	. 00	
and Walterstowne.	1				

#### PARRISH OF CORNALLWAY.

Carnalway aforesaid meareth on the East with ye lands of Harristowne, on the West with ye lands of Brownstowne on the North with ye lands of Walterstowne, and on the South with ye River Liffie.

There is two small demolished Castles upon the aforesaid lands of Carnallway.

There belongeth to the aforesaid lands of Carnallway a large Comon of Pasture.

Harristowne aforesaid meareth on the East wth. ye lands of Cotlandstowne on ye West with ye lands of Carnallway, on the North with ye lands of Malla Cash, and on the South with ye River Liffie.

There are two Castles and one Mill, and some stone howses upon ye aforesaid lands of Harristowne, which caused the rent to be soe great.

The[re] belongeth a large Comon to ye aforesaid lands of Harristowne.

Walterstowne aforesaid meareth on the East with ye lands of Cornaliway, on the West with ye lands of Herbertstowne, on the North with ye lands of Steephenstowne and on the South with ye lands of Siledhill.

There belongeth a Comon to ye aforesaid lands of Walterstowne.

52

(22)

(23)

(24)

#### PARISH OF CARNALLWAY

PARRISH OF	KARNALLWAY.	
------------	-------------	--

Name of the Proprietor & his qualifica <b>čon</b>	Name of the towne & lands.	Number of acres by estimate of ye country.	Land profitable & the quantitie of it.	Land unprofitable & wast.	Vallue of the said lands.
Morrice Eustace of Castle Martin Irish Papist.	Logstowne.	A. R. P. 60 . 00 . 00	Arrable 56 Pasture Com. 03.	A. Bogg oi	£. s. d. 09 . 00 . 00
The said Morrice Eustace	Brownestowne	160 . 00 . 00	Arrable 160		15 . 00 . 00
The abovesaid Morrice Eustace	The one moyety of Siledhill	030 . 00 . 00	Pasture 30 heath		04 . IO . OO
Jeoffry ffay of Herberstowne Irish Papist.	The other moyety of Siledhill	030 . 00 . 00	Pasture 30		04 . 10 . 00
Totall of the above lands is	esd. }	Grosse number A. R. P. 280.00.00	Land prof 279 . 00		unprofitable
Totall of ye afores Parrish of Cornallw	aid }	A. R. P. 626 . 00 . 00	A. R. 625 . 00		R. P. . 00 . 00

#### PARRISH OF CORNALLWAY.

Logstowne aforesaid meareth on the East and South with ye River Liffie, on the West with ye lands of Castlemartin and on the North with ye lands of Brownestowne.

Brownestowne aforesaid meareth on ye East with ye lands of Cornallway, on ye West with ye lands of Greenehill, on ye North with ye lands of Siledhill, and on the South with ye lands of Logstowne.

#### CLAIME.

Sr. John Hoey knt. claymeth ye aforesaid lands of Brownestowne & the one moyetie of ye lands of Bollybegs in Yeogogstowne Parish as his inheritance by deed bearing date ye 14<sup>th</sup> of Septembr. 1632 made by Wm. Eustace of Castlemartin & his aforesd. sonne Morrice and their fleoffees unto Sr. James Hibbott knt. William Plunkett and Roger Gadyon theire heirs and assignes for ever in consideracion of the sume of two hundred & fifty pounds paid by the aforesaid Thomas Hibbotts wth. condicon of Redempcon at a day long since past which aforesaid premises were purchased from Sr. Thomas Hibbotts by Sr. Robert Meredith and others, And from them purchased by Sr. John Hoey aforesaid knt. as by sevall deeds produced before us may appear.

Siledhill aforesaid meareth on ye East with ye Comons of Mullagh Cash and ye lands of Harristowne, on ye West wth. ye lands of Walterstowne, on the North with ye lands of Milettstowne, and on the South with ye lands of Brownestowne.

Two thirds of the tithes of the aforesaid Parrish of Cornallway belonged in the yeare 1640 unto Sr. Morrice Eustace knt. and ye other third to ye Incumbant. And to be let in ye said yeare were worth thirty pounds p annum.

(25)

(26)

THE PARRISH OF YEOGOGSTOWNE meareth on ye East with ye lands of Ardenwood, on the West wth. ye lands of Giltowne, on the North with the River Liffie and on the South with ye lands of Croehelpe.

## Parrish of Yeogagstowne

Name of the Proprietor and his qualificacon.	Name of the towne & lands.	Number of Acres by estimate of ye country.	Land profitable & ye quantitie of it.	Land unprofitable and wast.	Vallue of the said lands as they were let or worth to be lett in the yeare 1640.
Sr. Morrice Eustace knt. Protestant	Yeogogstowne	A. R. P. 126 . 00 . 00	Arrable 120 Pasture 006.		£. s. d. 18.00.00
The said Sr. Morrice Eustace	Rochestowne	38 . 00 . 00	Arrable 30 Meadow 06 Pasture Com. 02.		06 . 00 . no.
The said Sr. Morrice Eustace	Ballybegg	106 . 00 . 00	Arrable 60. Meadow 06. Pasture 40		16.00.00

nd Ballybegg.

#### PARRISH OF YEOGOGSTOWNE.

(28)

Yeogogstowne aforesaid meareth on the East with ye lands of Colewells, on ye West wth. ye lands of Westerstowne on the North with the River Liffie, and on the South with ye lands of Ballybegg.

There is one Castle upon ye aforesaid lands of Yeogogstowne.

#### CLAIME.

George Carr for & on the behalf of ye Earle of Strafford claimeth all ye lands of Yeogogstowne aforesaid situate and lycing between ye towne of Naas and the towne of Clintonscort, late in ye occupacon of William Archbold consisting by estimacon of six acres<sup>1</sup> of arrable land as ye said Earle his inheritance.

Rochestowne aforesaid meareth on ye East with ye lands of Yeagogstowne, on ye West wth. the lands of Brenockstowne on ye North with ye River Liffie and on the South with ye lands of Ballibeggs

Ballibeggs aforesaid meareth on ye East with ye lands of Ballimore Eustace on ye West with the lands of Rockettstowne<sup>2</sup>, on the North with ye lands of Yeogogstowne, and on the South with ye lands of Crohelpe.

There is one Castle upon the aforesaid lands of Ballybeggs.

#### CLAIME.

Sr. John Hoey knt. claimeth ye one moyetye of ye towne and lands of Ballybeggs and the towne & lands of Brownestowne afore menconed aforesaid, by vertue of a deed bearing date ye 14<sup>th</sup>. of September 1632 made by W<sup>m</sup> Eustace and Morrice Eustace his sonne and their fleoffees, unto Sr. Thomas Hibbotts W<sup>m</sup>. Plunkett and Roger Gaydon and their heires and assignes for ever, in consideracon of ye sume of two hundred & fifty pounds paid by the said Sr. Thomas Hibbotts knt. with condicon of Redempcon at a day longe since past, which afor said premises were purchased from the heire of S<sup>r</sup>. Thomas Hibbotts by Sr. Robert Meredith knt. and others for whome ye claymant purchased the same, as in ye sevall deeds produced before us is more fully declared.

<sup>1</sup>Quaere, one hundred and twenty six acres as above <sup>2</sup>Quaere, Rochestown

(27)

## PARISH OF BRENOCKSTOWNE

## PARRISH OF YEOGOGSTOWNE.

Name of the Proprietor & his qualificacon.	Name of the towne and lands	Number of acres by estimate of the country.	Land profitable & ye quantitie of it.	Land unprofitable and wast.	Vallue of ye said lands as they were let or worth to be let in ye yeare 1640.
Morrice Eustace of Castlemartin Irish Papist	Colewells & Loghbratock.	A. R. P. 80.00.00	Arrable 60 Pasture Com : 20.		£ s. d. 12 . 00 . 00

The aforesaid lands of Colewells and Loghbratock meare on the East with ye lands of Ardenswood, on the West with the lands of Yeogogstowne, on the North with the River Liffie, And on the South with ye lands of Ballybeggs

CLAIME.

Loghbratock aforesaid returned by the Jury as the inheritance of Morrice Eustace of Castle Martin aforesaid, but is claymed by Henry Burrowes Protestant as his inheritance being forty acres of land.

The tithes of the aforesaid Parrish of Yeogogstowne, belong to ye Colledge of Dublin and to be let in ye yeare 640 were worth tenn pounds p annum.

> THE PARRISH OF BRENOCKSTOWNE meareth on the East wth. ye lands of Rochestowne, on the West wth. ye lands of Westerstowne, on the North with ye River Liffie, and on the South wth. ye lands of Giltowne.

# Parrish of Brenockstowne.

Name of the Proprietor and his qualifica <b>con</b> .	Name of the towne and lands.	Number of acres by estimate of the country.	Land profitable and ye quantitie of it. Land unprofitable and wast.		Vallue of the said lands as they were let or worth to be let in ye yeare 1640.
Morrice Eustace of Castlemartin Irish Papist.	Brenockstowne	A. R. P. 200.00.00	A. Arrable , 200		£. s. d. 40.00,00

Brenockstowne aforesaid meareth on ye East with ye lands of Rochestowne, on the West with ye lands of Westerstowne, on the North with ye River Liffie and on the South with ye lands of Grange More.

There is one Castle with an orchard thereunto adjoining upon the aforesd, lands of Brenockstowne.

<sup>1</sup> Page 30 blank in Text

55

(20)

(31)1

## BARONY OF NAAS

PARRISH OF BRENOCKSTOWNE.

Name of the Proprietor & his qualificacon	Name of the towne and lands	Number of Acres by estimate of ye country.	Land profitable and ye quantitie of it Land unprofitable and wast. lands as the let or we be let in y		Vallue of the said lands as they were let or worth to be let in ye yeare 1640.
Sr. Morrice Eustace Knt. Protestant.	Grangmore	A. R. P. 270 , 00 , 00	Arrable 200 Pasture 060	A. Bogg Io	£. s. d. 35 . 00 . 00
Totall of the aforesa of Brenockstowne is		Grosse numbr. A. R. P. 470.00.00	Lands pro. A. R. 460.00	P. A.	nds unprofit R. P. o. oo. oo

Gangemore aforesaid meareth on the East with the lands of Rochestowne, on the West with the lands of Westerstowne, on the North with the lands of Brenockstowne, and on the South with ye lands of Giltowne.

There is one ruined stone house upon ye aforesaid lands of Grangmore.

The tithes of the aforesaid Parrish of Brenockstowne belong to the Colledge of Dublin and to be set in the yeare 1640 were worth three pounds p anñ.

> THE PARRISH OF COTLANDS TOWNE MEARETH on ye East with the lands of Dowdingstowne in the County of Dublin, on the North-west with ye lands of Harristowne and ye Comon lyeing between ye said lands of Harristowne Mulla Cash filemingstowne and Cotlands towne, on the North with ye lands of Little Morganstowne in ye County of Dublin and the lands of Silliagh and Flemingstowne in the County of Kildare and on the South the aforesaid Parrish of Cotlandstowne meareth with the River Liffie and the lands of Ballymore Eustace.

# Parrish of Cotlandstowne

Name of the Proprietor & his qualificacon	Name of the towne & lands	Numbr. of Acres by estimate of ye country.	Land profitable and ye quantitie of it.	Land unprofitable and wast.	Vallue of the said lands as they were let or worth to be let in ye year 1640.
Sr. John Hoey knt. Protestant.	Cotlandstowne	A. R. P. I30 . 00 . 00	Arrable 130		£ s. d. 19 . 10 . 00
The said Sr. John Hoey Knight.	Fiantstowne	A. R. P. 90.00.00	Arrable 90		£. s. d. 13 . 10 . 00

56

(33)

(32)

## PARISH OF GILTOWNE

#### PARRISH OF COTLANDSTOWNE.

Name of ye Proprietor. & his qualificacon.	Name of the towne and lands.	Number of Acres by estimate ye Country.	Land profitable & ye quantitie of it.	& ye quantitie   Lands unprofitable  le	
. John Hoey knt. Protestant.	Damaud	A. R. P. 80 , 00 , 00	Arrable 80		£. s. d. 12 . 00 . 00
ne said Sir John Hoey knt.	Great Morganstowne	150 . 00 . 00	Arable 150		22 . 10 . 00
		A. R. P. 450,00,00			

## CLAIME.

Sr. John Hoey knt. claimeth the aforesaid Parrish of Cotlandstowne as his inheritance.

The tithes of the aforesaid Parrish of Cotlandstowne, belonged in ye yeare 1640 unto the Bishopp of Kildare and to be let in the said yeare were worth five pounds p añn.

> THE PARRISH OF GILTOWNE meareth on the East with the Hills of Ballybeggs, on the West with ye lands of Killcullen, on the North with ye lands of Brenockstowne, and on the South with ye lands of Grange.

# Parrish of Giltowne.

Name of the Proprietor & his qualificacon	Name of ye towne & lands.	Numbr. of Acres by estimate of the Country.	Land profitable and ye quantitie of it.	Lands unprofitable & wast.	Vallue of the said lands as they were let or worth to be let in ye yeare 1640.
Henry Warren Esqr. Protes <sup>‡</sup> .	Grange begg & Rathargitt	A. R. P. 200 . 00 . 00	Arrable 200		£. s. d. 40 . 00 . 00

The said lands of Grange begg and Rathargitt meare on the West with the lord of Ely his lands of Killineene & Galmanstowne to the lands of Giltowne North west to the lands of Canni Court North East to Mr. Rober Boyle his lands of Tubber East to ye lands of Miltowne And on the South to ye lands of Killineene aforesaid.

There is one faire stone house surrounded about with quicksitts upon the aforesaid lands of Grangebegg.

There is also eupon the said lands one Mill wch. is vallued to be worth five pounds p ann.

There belongeth about two hundred acres of Comon lycing upon the Red Mountaine unto ye aforesaid lands of Grange begg & Rathargitt.

57

(34)

(35)

## BARONY OF NAAS

## PARRISH OF GILTOWNE.

Name of the Proprietor, and his qualificacon	Name of the towne & lands	Numbr. of Acres by estimate of the Country.	Lands profitable & ye quantitie of it.	Land unprofitable and wast.	Vallue of the said lands as they were let or worth to be let in the yeare 1640.
Henry Burrowes Protestant.	Canni Court and Dromkit.	A. R. P. 500 . 00 . 00	Arrable 200 Pasture Com : 300		£. s. d. 40 . 00 . 00

The said lands of Canni Court and Drumkitt meare on ye East with the Red Mountaine, on the West with ye lands of Giltowne, on the North with ye lands of Grangmore and on the South with ye lands of Grangebegg.

The aforesaid lands have liberty of Comon upon the Redmountaine.

CLAIME

The aforesaid lands of Canny Court & Drumkitt are claimed by the above said Henry Borrowes as his inheritance

Walter Borrowes Protes <sup>‡</sup> .	Giltowne	A. 300 , 00 , 00	Arrable 300		£ s. d. 60 . 00 . 00
---	----------	---------------------	-------------	--	-------------------------

Giltowne aforesaid meareth on the East with ye lands of Canny Court on ye West with ye more of Killcullen on the North with ye lands of Westerstowne and on the South with ye lands of Galmorstowne.

There is one Castle and one Mill upon the aforesaid lands of Giltowne.

There belongeth a large Comon unto the aforesaid lands of Giltowne.

CLAIME.

The aforesaid lands of Giltowne are claimed by the above written Walter Borlowes as his inheritance.

		PARRISH O	OF GILTOWNE.		(37)
Name of the Proprietor & his qualificacon	Name of the towne & lands.	Number of acres by estimate of the Country.	Lands profitable and the quantitie of it.	Lands unprofitable and wast.	Vallue of the said lands as they were let or worth to be let in ye yeare 1640.
Lt. Coll Fernesly. Protestant.	Westerstowne	A. R. P. 060 . 00 . 00	Arrable 60		£ s. d. 20 . 00 . 00
Totall of ye aforess Parrish of Giltowne		R. P.			1

Westerstowne aforesaid meareth on the East with ye lands of Brenockstowne on the West with the lands of Nue Abby, on the North with ye River Liffle and on the South with ye lands of Giltowne.

There is one Mill upon the said lands of Westerstowne.

The Impropriacon of the aforesaid Parrish of Giltowne belongeth to the said Lord of Ely Protestant, and to be set in the years 1640 were worth forth[y] pounds per annum.

(36)

THE PARRISH OF WHITE CHURCH meareth on the East with the lands of Massy, on the West with the River Liffie, on the North with ye lands of Castle Dillon Tipperstowne and ye comons of Outghterrard, and on the South with the Parish of Bowdinstowne.

Name of the Proprietor & his qualificacon	Name of the towne and lands.	Numbr. of Acres by estimate of the Country.	Land profitable & the quantitie of it. Land unprofitable and wast.		Vallue lands a let or v let in	s the worth	y were to be yeare		
Valerian Weisley of ye Deingan Irish Papist.	In Lady Castle	A. 120 . 00 . 00	Arrable	A. 120	-		£. 18.	s. 00 .	đ. . 00
John Bath of Culpe Irish Papist.	In Lady Castle	125 . 00 . 00	Arrable Meadow Pasture	100 005. 020.	-		18.	00 .	. 00
William Sarsfield of Lukan Irish Papist.	In Lady Castle	064 . 00 . 00	Arrable Meadow	60 04	-		09.	00 .	. 00

# Parrish of Whitechurch.

Totall of ye aforesd, towne 309.00.00 & lands of Lady Castle is

## PARRISH OF WHITECHURCH

(40)

The aforesaid towne and lands of Lady Castle meare on the East with the lands of Clownenge on the West with the River Liffie, on the North with the lands of Malaheise, and on the South with the lands of Turneinge.

There is one Mill in Lady Castle aforesaid belonging unto William Sarsfield which is now in repaire and was let in the years 1640 for three score barrells of all sorts of Corne.

There belongeth sixty acres of Comons unto the aforesaid towne and lands of Lady Castle.

Name of the Proprieto <sup>r</sup> and his qualificacon	Name of ye towne and lands.	Number of Acres by estimate of the Country.	Land profitable & ye quantitie of it.	Land unprofitable and wast.	Vallue of ye said lands as they were let or worth to be let in the yeare 1640.
William Sarsfeild of Lucan Esqr. Irish Papist.	Turneings	A. R. P. 250 . 00 . 00	Arrable 230 Meadow 020,		£ s. d. 37 . 10 . 00

(39) 1

## BARONY OF NAAS

The said William Sarsfeild	Killen More	86 . 00 . 00	Arable	80	Shrubbywood o6	18 . 00 . 00
The said William Sarsfeild	Clowneings	92 . 00 . 00	Arable Meadow	80 12		13 . 16 . 00

#### PARRISH OF WHITE CHURCH.

(4I)

Totall of the aforesaid lands	Grosse number	Land profitable	Land unprofitable
of Turneings, Killenmore, & Clowneings is	A. R. P.	A. R. P.	A. R. P.
	428 . 00 . 00	422 . 00 . 00	and 06.00.00

Turneing aforesaid meareth on ye East wth. ye lands of Killen Moore, on the West with the lands of Lady Castle on the North with the lands of Barrenrath and on the South with the lands of Dirre.

There is one stone house with an orchard thereunto adjoyneing upon the aforesaid lands of Turneings.

The water Called the Morrell water runneth through ye lands of Turneings.

There is one Ash Parke upon the aforesaid lands of Turneings which is vallued to be worth forty pounds ster

Killenmore aforesaid meareth on the East with the lands of Massy, on the West with the lands of Dirre on the North with the lands of Barronrath and on the South with ye lands of Shurlockstowne.

There belongeth to the aforesaid lands of Killenmore a Comon of Pasture consisting of one hundred and fifty acres or thereabouts.

Clowneings aforesaid meareth on the East with ye lands of Barrenrath, on the West with ye lands of Lady Castle on the North with ye Comons of Tipperstowne And on the South with the lands of Turneings.

There is a large Comon of Pasture belonging to the aforesaid lands of Clowneings.

PARRISH OF WHITE CHURCH.					(42)	
Name of the Proprietor & his qualificacon	Name of the towne & lands	Number of Acres by estimate of the country.	Land profitable & the quantitie of it.	Land unprofitable and wast.	Vallue of the said lands as they were let or worth to be let in the yeare 1640.	
John Bath of Calpe Irish Papist.	Barrenrath	A. R. P. 109.00.00	Arrable 100 Meadow 009		£. 5. đ. 15 . 00 . 00	

Barrenrath aforesaid meareth on the East with the lands of Killoggs, on the West with ye lands of Clowneings and Turneings, on ye North with ye lands of Tipperstowne and ye Comons of Oughterard, and on the South with the lands of Killenmore.

The said lands of Barren Rath have a large Comon belonging to them.

Edward Allen of Bishops Cor <sup>4</sup> . Irish Papist.	Killoggs	A. R. P. 40 , 00 , 00	Arrable	A. 40		06.00.00
---	----------	--------------------------	---------	----------	--	----------

Killoge aforesaid, meareth on ye East with ye lands of Bishopscort, on the West with ye lands of Clowneings, on the North with the Comons of Oughterard and on the South with ye lands of Barrenrath.

## PARISH OF BOWDINGSTOWNE

PARRISH OF WHITE CHURCH.

Name of the Proprie <b>t</b> o <sup>r</sup> . & his qualificacon.	Name of the towne & lands.	Number of Acres by estimate of ye country.	Land profitable & the quantitie of it.	Land unprofitable and wast.	Vallue of the said lands as they were let or worth to be let in the yeare 1640.
Robert Rochford of Kildare Irish Papist.	Molleheise	A. R. P. 49 . 00 . 00	Arrable 49	'	£. s. d. 08.07.00
Totall of ye aforesai of White Church is	d Parrish }	Grosse number A. R. P. 935 . 00 . 00	. A. I	R. P.	ls unprofitable A. R. P. 06.00.00

Molleheise aforesaid meareth on the East with ye lands of Clowneings & the lands of Turneings, on the West with the River Liffie, on the North with the lands of Castle Delan, on the South with the lands of Lady Castle.

The Impropriation of ye aforesaid Parrish of White Church belongeth to the Earle of Strafford and was let in ye years 1640 at ye yearly rent of twenty pounds sterling.

CLAIME.

George Carr for and on the behalfe of the said Earle of Strafford claimeth the aforesaid Impropriacon as the said Earle his inheritance.

THE PARRISH OF BOWDINGSTOWNE meareth on ye East with ye Parrish of Cardiffstowne, on ye West with ye River Liffie, on the North with ye Parrish of White Church, and on the South wth. ye Parrish of Naas. (45) 1

# Parrish of Bowdingstowne

Name of the Proprietor and his qualificacon.	Name of the towne & lands.	Numb <sup>r</sup> . of Acres by estimate of the country,	Land profitable & the quantitie of it.	Land unprofitable and wast.	Vallue of the said lands as they were let or worth to be let in the yeare 1640.
Christopher Shurlocke Irish Papist.	Bowdingstowne	A. R. P. 144 . 00 . 00	Arrable 140. Meadow 004		£ s. d. 36 . 04 . 00
The said Christopher Shurlock.	Derre	188 . 00 . 00	Arrable 164 Meadow 012.	A. Shrubbywood 12	42. 00 . 00
Totall of ye afores of Bowdingstowne		Grosse number A. R. P 332 . 00 . 00	. A. I	R. P.	ls [un]profitable A. R. P. 12 . 00 . 00

Bowdingstowne aforesaid meareth on ye East with the lands of Shurlockstowne & Solance; on ye west with ye lands of Casum Cease on the North with the lands of Little Rath and on the South with the Comon of Naas. There is one Castle with an orchard there unto adjoyneing upon the aforesaid lands of Bowdingstowne. There belongeth a small Comon unto the aforesd, lands of Bowdingstowne.

<sup>1</sup> Page 44 blank in Text

61

(43)

## BARONY OF NAAS

## PARRISH OF BOWDINGSTOWNE

Derre aforesaid meareth on ye East with ye lands of Killenmore, on the West with the lands of Little Rath, on the North with the lands of Turneings, and on the South with the lands of Shurlockstowne

There is one ruined stone house wth, an orchard thereunto adjoyneing upon the afores<sup>4</sup>. lands of Derre

There is also one mill upon the aforesaid lands of Derry.

#### CLAIME

The aforesaid lands of Bowdingstowne & Derre are claimed by the Lady Sherlock in right of her husband Sr. John Sherlock.

Name of the Proprietor and his qualificacon	Name of the towne and lands.	Numbr. of Acres by estimate of the Country.	Land profitable & the quantitie of it.	Land unprofitable & wast.	Vallue of ye said lands as they were let or worth to be let in ye yeare 1640.
Sr. John Sherlocke Knt. Protestant	Little Rath	A. R. P. 170 . 00 . 00	Arrable 140	A. Bogg 30	£ 35 . 00 . 00

Little Rath aforesaid meareth on the East with ye lands of Shurlockstowne, on the West with ye lands of Blackrath on the North with the lands of Derre, and on the South with ye lands of Bowdingstowne.

There is one stone howse with an orchard thereunto adjoineing upon the aforesaid lands of Little Rath.

There is one Ash Parke upon the aforesaid lands of Little Rath which is valued to be worth thirty pounds sterl.

f Land profitable and ye quantiti of it.		
		let in ye yeare 1640.
Arrable 20	00	50 . 00 . 00
	Arrable a Arrab	Arrable     80     Bogg     20       D     Arrable     200        Deer     Lands profitable     Lar

Little Rathmore aforesaid meareth on the East with ye lands of Derre; on the West and North with the River Liffie; and on the South with the lands of Blackhall.

Blackhall aforesaid meareth on the East with the lands of Little Rath, on the West with the lands of Bowdingstowne on the North with ye lands of Rathmore and the River Liffie and on the South with ye lands of Casum Cease and Bowdingstown.

There is one Castle and one Mill now in repaire upon the aforesaid lands of Blackhall.

There is one Bridge over the River Liffie and comonly called the Bridge of Clane.

There belongeth a large comon unto the aforesaid lands of Blackhall.

62

(46)

## PARISH OF SHERLOCKSTOWNE

#### PARRISH OF BOWDINGSTOWNE.

Name of the Proprietor and his qualificacon	Name of the towne and lands.	Numb <sup>r</sup> . of Acres b <b>y</b> estimate of ye country.	Land profitable and the quantitie of it.	Land unprofitable and wast.	Vallue of the said lands as they were let or worth to be let in ye yeare 1640.
James Cardiffe of Cardiffstowne Irish Papist.	Casum Cease	A. R. P. 50 . 00 . 00	Arrable 40		£ s. d. 10 . 00 . 00

Casum Cease aforesaid meareth on the East with ye lands of Bowdingstowne ; on ye West with ye River Liffie ; on the North with the lands of Blackhall, and on the South wth. the Comons of Naas.

Nore .- There is one stone house and one Mill upon the said lands of Casum Cease.

The Jury retourne yt. the above lands of Casum Cease is mortgaged unto Sr. Robert Dixon Knt.

Totall of the afores of Bowdingstowne		Grosse numbe A. R. 1 922.00.0	2.	Land profi A. R. 860.00	Ρ.	and	62 . 00 . 00
James Flatsberry of Drinanstowne Irish Papist.	Solance	A. R. P. 70 . 00 . 00	Arrable Pasture	A. 60 10	-		£ s. d. 15 . 00 . 00

## PARRISH OF BOWDINGSTOWNE.

Solance atoresaid meareth on the East with ye lands of Cardiffstowne, on the West wth. ye lands of Bowdingstowne, on the North with ye lands of Sherlockstowne and on the South with ye Comons of Naas called Moneread.

There is one small Castle & one stone house upon the aforesaid lands of Solance.

The tithes of the aforesaid parish of Bowdingstowne were possessed in ye yeare 1640 by one Cusack of Ragare and to be set in the said yeare were worth fifty pounds per ann.

## THE TOWNE AND PARRISH OF SHER-LOCKSTOWNE meareth on ye East wth. ye lands of Kill and Palmerstowne, on ye West with

ye lands of Bowdingstowne, on the North with ye lands of Derre and on the South with ye lands of Solance.

#### (51) 1

(49)

# Parrish of Shurlockstowne

Name of the Proprieto <sup>*</sup> , and his qualificacon	Name of the towne & lands	Numb <sup>*</sup> , of Acres by estimate of the Country.	Land profitable & ye quantitie of it.	Land unprofitable & wast.	Vallue of the said lands as they were let or worth to be let in ye year 1640.
Sr. Walter Dongan knt. Irish Papist.	Sherlockstowne	A. R. P. 300 . 00 . 00	Arrable 140 Meadow 020 Pasture Com 140		£ s. d. 75 . 00 . 00

There is one Castle with an orchard thereunto belonging upon the afores<sup>d</sup> lands of Sherlockstowne.

The tithes of Shurlockstowne aforesaid were possessed in ye said yeare 1640 by Garrett Plunkett; and to be set in ye said yeare were worth five pounds per annum.

63

(48)

THE PARRISH OF CARDIFFSTOWNE meareth on the East with ye lands of Johnstowne, on ye West with ye lands of Solance on ye North with ye lands Palmerstowne and on the South with the Comons of Naas called Moneread.

# Parrish of Cardiffstowne.

Name of the Proprietor & his qualificacon	Name of ye towne & lands	Number of Acres by estimate of ye Country.	Land profitable & ye quantitie of it.	Land unprofitable and wast.	Vallue of ye said land as they were let or worth to be let in ye yeare 1640.
James Cordiffe of Cordiffstowne Irish Papist.	Cardiffstowne	A. R. P. 312 . 00 . 00	Arrable 192 Meadow 020	A. Bogg 100	[£] 48 . 00 . 00

There are two Castles one stone house & one Mill upon ye aforesaid lands of Cardiffstowne.

The tithes of ye aforesd, towne belonged unto the above James Cardiffe in ye yeare 1640 & to be let in ye said yeare were worth tenn pounds per annum.

> THE PARRISH OF JOHNSTOWNE meareth on ye East with the lands of Hartwell and great ffarnaughts, on the West with ye lands of Cardiffstowne and the lands of Kill, on ye North with ye lands of Kill and on the South with ye lands of Naas.

## (55) 1

# Parrish of Johnstowne.

Name of the towne & lands.	Number of Acres by estimate of ye Country.	Land profitable & ye quantitie of it.	Lands unprofitable and wast.	Vallue of ye said lands as they were let or worth to be let in ye yeare 1640.
Johnstowne	A. R. P. 106 . 00 . 00	Arrable 100 Meadow 006		£. s. d. 25.00.00
Palmerstowne	67 . 00 . 00	Arrable 47 Meadow 20		£ s. d. 11 . 15 . 00
	towne & lands.	Name of the towne & lands.     by estimate of ye Country.       Johnstowne     A. R. P. 106 . 00 . 00	Name of the towne & lands.       by estimate of ye Country.       & ye quantitie of it.         Johnstowne       A. R. P. 106 . 00 . 00       Arrable 100 Meadow 006         Palmerstowne       67 . 00 . 00       Arrable 47	Name of the towne & lands.       by estimate of ye Country.       & ye quantitie of it.       Lands unprofitable and wast.         Johnstowne       A. R. P. 106 . 00 . 00       Arrable 100 Meadow 006          Palmerstowne       67 . 00 . 00       Arrable 47

Johnstowne aforesaid meareth on the East with ye lands of Great ffarnaughts, on ye West with ye lands of Palmerstowne on ye North with ye lands of Kill, and on ye South with ye lands of Westowne.

There are upon ye aforesaid lands of Johnstowne leading ye direct rode from ye Naas to Dublin two wast Mills which in ye yeare 1640 were worth twenty pounds per ann

There is also one Castle gate in ye said rode and upon ye said lands.

<sup>1</sup> Pages 52 and 54 blank in text

(53)

## PARISH OF NAAS

#### PARRISH OF JOHNSTOWNE.

Palmerstowne aforesaid meareth on the East with the lands of Johnstowne, on ye West with ye lands of Sherlockstowne & ye lands of Kill, on ye North and on the South with the lands of Cardiffstowne. There is a small parcell of Comon belonging to ye aforesaid lands of Palmerstowne.

Name of the Proprietor and his qualificacon	Name of ye towne & lands.	Number of Acres by estimate of ye country.	Land profitable & ye quantitie of it.	Land unprofitable and wast.	Vallue of the said lands as the[y] were let or worth to be let in ye yeare 1640.
ohn Lattin of Morristowne Irish Papist.	Westowne	A. R. P. 60 . 00 . 00	A. Arrable 60		£ s. d. 08 . 00 . 00

Westowne aforesaid meareth on ye East with the lands of great ffarmaughts, on ye West with ye lands of Naas on ye North with ye lands of Johnstowne, and on the South with the lands of Tipper.

There is one ruined Castle upon ye aforesaid lands of Westowne.

The Impropriacon of ye aforesaid parrish of Johnstowne belongeth to ye Earle of Strafford and to be set in the yeare 1640 was worth three pounds p ann.

CLAIME.

George Carr for and on ye behalfe of the Earle of Strafford claimeth ye aforesaid Rectory of Johnstowne as ye said Earle his inheritance.

THE PARRISH OF NAAS meareth on the East with the Parrish of Tipper, on the West with the lands of Newhall in the Barrony of Connell and with ye parrish of Carough in the Barrony of Clane, on the North with the Parrish of Bowdingstowne and Cardiffstowne, and on the South with ye parrish of Killishae

# Parrish of Naas.

Name of the Proprietor and his qualificacon	Name of the towne & lands.	Number of Acres by estimate of ye country.	Land profitable & the quantitie of it.	Land unprofitable and wast.	Vallue of the said lands as they were let or worth to be let in ye yeare 1640.
Morrice ffitzGerrald of Osburnetowne Irish Papist.	Osbernetowne	A. R. P. 500 . 00 . 00	Arrable 300 Meadow 40 Pasture 160		£. s. d. 100 . 00 . 00

Osburnestowne aforesd. meareth on the East with the lands of Naas, on ye West with the River Liffy, on the North with the lands of Naas, and on the South with ye lands of Sigginstowne.

There is upon the said lands of Osbernestowne one Castle one Mill now in repaire & one other Mill out of Repaire.

#### MORTGAGE.

George Carre for & on ye behalfe of the Earle of Strafford claimeth one mortgage of foure hundred pounds upon ye aforesd. lands of Osbernestowne made by the abovesaid Morrice fitzGerald before the breaking out of the Rebellion as he the said Carre alleadgeth but none produced,

F.

## BARONY OF NAAS

## PARRISH OF NAAS.

Name of the Proprieto <sup>r</sup> and his qualificacon	Name of the towne & lands.	Number of Acres by estimate of the Country.	Lands profitable & ye quantitie of it.	Lands unprofitable & wast.	Vallue of the said lands as they were let or worth to be let in ye yeare 1640.
W <sup>m</sup> , Earle of Strafford Protestant	Siginstowne	A. R. P. 180 . 00 . 00	Arrable 160 Meadow 20		£ s. d. 40 . 00 . 00

Sigginstowne aforesaid meareth on the East with the lands of Naas; on the West with pt. of the lands of Newhall and Harvestowne; on ye North with the lands of Osbernestowne and the lands of Naas; and on ye South with the lands of Newtowne & Newland.

There are two Castles; one spacious decayed brick howse and one Mill upon ye aforesaid lands of Sigginstowne. The aforesaid towne and lands of Sigginstowne are claimed by George Carr for and on the behalfe of ye Earle of Strafford as his inheritance

Symon Luttrell of Luttrelstowne Irish Papist.	In Naas.	A. R. P. I4I.00.00	Arrable Meadow	140 001		£ s. d. 50 . 00 . 00
---	-------------	-----------------------	-------------------	------------	--	-------------------------

Symon Luttrell aforesaid hath in the towne of Naas two castles one Mill one Abby called St. Dominicks Abby foure howses with garden plotts thereunto belonging the value whereof is included in ye above fifty pounds.

	PARISH OF NAAS.						
Name of the Proprietor and his qualificacon	Name of the towne and lands.	by estimate of	Land profitable & ye quantitie of it.	Land unprofitable & wast.	Vallue of ye said lands as they were let or worth to be let in ye yeare 1640.		
William Ash of Naas Irish Papist.	In Naas.	A. R. P. 120 . 00 . 00	Arrable 120		£ s. ď. 40 . 00 . 00		

The said William Ash had also in the towne of Naas two Castles & eight tenements the yearly Vallues whereof are included in ye above fourty pounds per annum.

#### LEASE.

The said William Ash had also in Naas one howse which said howse and backside the said William Ash passed over unto Edward Turner of Naas Protestant for the terme of two and thirty yeares by Deed dated ye 9<sup>th</sup>. of Aprill 1628 he the said Turner paying yearely during the said tearme the sume of fourty shillings sterl. in manner as in the said Deed is declared.

Robert Sherlocke of Naas. Irish Papist.	In Naas.	A. R. P. 95.00,00	Arrable Meadow	A. 90 5		40 . 00 . 00
---	-------------	----------------------	-------------------	---------------	--	--------------

#### LEASE.

The said Robert Sherlocke had also in Naas two stone houses & thirty tenements now wast, ye vallue whereof is included in ye aforesd. fourty pounds rent one of which aloresaid stone houses comonly knownen by ye Name of Sherlock's Court he the aforesaid Sherlock sett unto Richard Strickland of Naas Protestant for ye terme of one & forty yeares ye sd. Strickland paying yearely for the same ye sume of  $\frac{1}{26}$  & 5s sterl two & twenty yeares of which said terme is yet unexpired at May next 1658 as by ye Depositions of ye above Robt. Sherlock taken ye 17<sup>th</sup> of ffebruary 1654 appeareth.

(58)

## PARISH OF NAAS

PARRISH OF NAAS.

Name of the Proprietor & his Qualificacon	Name of the towne and lands	Number of Acres by estimate of the Country.	Land profitable & ye quantitie of it	Land unprofitable & wast.	Vallue of the said lands as they were let or worth to be let in ye yeare 1640.
Thomas Ash fitz Robert of Naas Irish Papist.	In Naas	A. R. P. 19.00.00	Arrable 19		£ s. d. 02 . 7 . 6

The said Thomas Ash had in Naas one Castle one stone house called the Rose & Crowne & foure tenement now wast which said premises were let in ye years 1640 at the yearely rent of tenn pounds ster<sup>1</sup>.

John Allen Ir of St. Wolstans Irish Papist	n Naas	A. II .		P.	Arrable	A. II	-	-	-	£. 03	s. 00		d. 00
--	-----------	------------	--	----	---------	----------	---	---	---	----------	----------	--	----------

The said John Allen had also in Naas foure tenements which are now waste the value whereof is included in the aforesaid three pounds which said tenements with ye above eleaven acres were tithe free.

#### PARRISH [OF NAAS.

Vallue of the said Name of the Number of Acres Land profitable Land unprofitable lands as they were & ye quantitie of it. Proprietor & Name of ve by estimate of & wast. let or worth to be towne & lands let in the yeare his qualificacon the country 1640. Thomas A pcell of Α. R. P. Α. £. s. d. 10.00.00 d. land in Naas Sherlock Arrable 07 . 00 . 00 02 Irish Papist. called Meadow 02 Pasture Blackhard 03.

The said Thomas Shurlock had in Naas one stone house one Pigeon house & one tenem<sup>t</sup> called Broghis Halls the yearly value of which said premises is included in ye aforesd. ten pounds.

#### MORTGAGE.

John Short of Naas Protestant claimeth a mortgage upon ye aforesd. seaven acres of land the pigeon house & tenem<sup>t</sup> made by the above Thomas Sherlock in ye yeare 1640 as he alleadgeth.

Wm. Earle of Strafford Protestant	Naas together with Ouldtowne being intermixt with ye said lands.	A, R. P. 512.00.00	Arrable Meadow	A. 500 012.		£. s. d. 100 . 00 . 00
---	---	-----------------------	-------------------	-------------------	--	---------------------------

The said Earle hath also in Naas two castles, one Abby, or Monastry called St. Johns Abbey, three Mills, & two & fifty tenements with their gardens.

#### CLAIME.

George Carre for & on the behalfe of the Earle of Strafford claime th all and singular the aforesaid lands tenements and hereditaments as the said Earle his inheritance.

(60)

67

(61)

## BARONY OF NAAS

## PARRISH OF NAASS.

Name of the Proprieto <sup>*</sup> & his qualificacon	Name of the towne & lands	Number of Acres by estimate of the Country	Land profitable & the quantitie of it.	Land unprofitable & wast.	Vallue of the said lands as they were let or worth to be let in ye yeare 1640.
John Latten of Morristowne Irish Papist.	In Naas	A. R. P. 50 . 00 . 00	Arrable 50		£. s. d. 06 . 05 . 00

The said John Latten had in Naass one Castle, foure wast tenements & one thact house together with one Castle neare the floard of Johnstowne in ye feilds of Naas, which said premises were worth in ye yeare 1640 fourteene pounds p ann.

Sr. John Sherlock knt. Protestant	In Naas.	or . oo . oo	Meadow	A. OI	 £ s. d. 00 . 03 . 00
Sr. James Ware knt. and Wm. Plunket Protestants.	In ye feilds of Rahasker being pcell of Naas.	A. R. P. I2.00.00	Arrable	A. 12	 01 . 10 . 00
Totall of ye afores towne of Naas is Totall of ye afores ps <sup>h</sup> . of Naas is	aid } 968	R. P. 00 . 00 R. P. 00 . 00			-

## PARRISH OF NAAS.

The moyetye of one stone house over against the Crosse in Naas now in the possession of Robert Moore and the inheritance of James fitz Gerrald of Osbernestowne Papist and by him mortgaged unto Henry Powell of Dublin gentl as appeareth by Deed produced before us signed sealed and witnessed bearing date the eighteenth day of June 1640

Gerrald Sutton of Richardstowne Irish Papist proprietor of two houses in Naas which in the yeare 1640 were set at ye yearly rent of tenn shillings sterl.

There is a Comon belonging to the towne of Naas called Moneread consisting of one hundred acres or thereabouts for which Comon the inhabitants of the aforesaid towne of Naas pd. yearly unto Morrice fitz Gerrald of Osburnestowne one penny for the graseing of each cow beside which the said Morrice enjoyed the benefitt of all the firrs which did grow upon the sd. Lands comon.

The tithes of the aforesaid Parrish of Naas belongeth to Charles Ryves of Dublin Esqr. and to be set in the yeare 1640 were worth sixty pounds p annum.

JA. PEISLY

SAL. NICHOLS

HEN: MAKEPEACE,

68

(62)

(63)

## INDEX OF IRISH PAPIST PROPRIETORS

	Deer		D		Demo
А.	Page	E.	Page	L.	Page
а.		E.,		L.	
Edward Allen	03	William Eustace	04	- Long	04
John Allen	09	William Eustace	06	John Luttin	12
Edward Allen	42	Rowland Eustace	07	John Luttin	20
William Ash	59	Alexander Eustace	09	John Luttin	26
Thomas Ash	60	William Eustace	12	Simond Luttrell	58
John Allen	60	Christopher Eustace	., 18	John Lattin	62
		Christopher Eustace	19		
		Christopher Eustace	20	N N O D O	
		Rowland Eustace Morrice Eustace	21	M. N. O. P. Q.	
P		Morrice Eustace	25		
B.		Morrice Eustace	29 31	R.	
Richard Bealing	15				
Richard Bealing	15			Robert Rochforth	43
John Bath	39				
John Bath	42	F.			
				S.	
		Phillip ffitz Gerrald	14		
		Jeoffry Fay	25	Nycholas Sutton	03
		William ffitzGerrald	47	- Sagry [? Seagrave]	04
C.		James fflatsberry James fflatsberry	48	Nycholas Sutton	12
		Morrice fitz Gerrald	55	Sagry Nycholas Sutton	13
John Cheevers	03	Monnee mite Gentaid	57	William Sarsfeild	·· 14 ·· 39
John Cheevers	08			William Sarsfeild	40
James Cardiff	48			Christopher Sherlock	59
James Cardiffe	53	1		Thomas Sherlock	61
		G.			
		-		T. U.	
D.		H.		W.	
D.		п.		· · · ·	
Andrew Dunne	03	- Hancock	04	Valerian Weisley	39
John Dunne	04	1			35
Mychaell Delahoard	08				
Sr. Walter Dongan	·· 51	I. K.		X. Y. Z.	
	INDEX (	F ENGLISH PROTE	STANT DOG	PRIFTORS	
	THIN THE C	JE LINGLAUSSE A LUGIL	ADALLAL A LOO	A REALLY A CAUG	
	Page	1	Page	1	Page
А.		G.		S.	
-					
B.				Earle of Strafford	13
Honor Damonia	-6	H.		Sr. John Sherlock	46
Henry Barrowse Walter Barrowes	··· 36 ·· 36		1.3	Earle of Strafford Earle of Strafford	·· 58
Walter Darlowes	30	Sr. John Hoey	16	Sr. John Sherlock	62
C. D.		Sr. John Hoey	33	or. Jone choriota	02
		Sr. John Hoey	34		
E.				T. U.	
Sr. Morrice Eustace	23	I. K. L. M. N.	0.		
Sr. Morrice Eustace	27				
Sr. Morrice Eustace	32			W.	
		P.			
ff.				Henry Warren	35
п.		William Plunkett	62	Sr. James Ware	62
George ffitz Gerrald	Earle 19				
of Kildare					
		1			
Lt. Coll. ffernesley	37	Q. R.		X. Y. Z.	

## INDEX OF TOWNES NAMES.

А			Page	H.			Page	Р.			Page	
Agarard			08	Harristowne	••		23	the second se	••	 54 [?	06 08 18 55]	
в			Ì	I.								
Blackhall Baltursney Bathesland Balligurtin Brownstowne Bollibeg Brenockstowne Barrenrath Bowdingstowne Blackhall [Blackhard]	•••••••••••••••••••••••••••••••••••••••	· · · · · · · · ·	07 12 14 25 27 31 42 45 45 47 61	Johnstowne K. Killishae Killenmore Killogs			55 17 40 42	Rathmoore Rochestowne	•		03 04 27 35	
с.				-				S.				
Cradockstowne Carnalway Colewells Cotlandstowne Canny Court Clowneings Cassumcease Cardiffstowne	•••	· · · · · · · · · · · · · · · · · · ·	12 23 29 33 36 40 48 53	L. Logstowne Loghbrattoge Lady Castle Littlerath Littlerathmoore	  		25 29 39 46 47	Steevenstowne Silledhill Solance Sherlockstowne		··· ·· ·· ··	15 16 18 25 48 51 58	
				М.				т.				
D. Donaud Drumkitt Derre			34 36 <b>43</b>	Myletstowne Myletstowne Mullacash Great Morganst Molleheir	 towne	• • • •	19 20 20 34 <b>43</b>	Tipper Tucerneings [Turn U.	neings]		<b>II</b> 40	
E,				N.				w.				
Edstowne			06	Newtowne O M Newland Newtowne			07 08 13 18 21	Watterstowne		•••	08 23 37 56	
ff. Little ffornaugh ffyanstowne	ts		14 33	Naass Naass Naass Naass Naass	•••		58 59 60 61 62	x.				
								Y				
G. Grangemore			20	0.				Yeogogstowne	**	••	27	
Grangebeg Gilltowne	•		32 35 36	Oldtowne Osberstowne [O	sbernet	owne]	20 57	Z.				

## INDEX OF TIMBER WOOD & OF COMON

Comons	s. A.		Page	Comons	H.	Page	0.			Page
Agarard			08	Harristowne		 24	Comons.	Р.		
Comon Barrenrath Blackhall	s. <b>B.</b>		42 47	Comons	I. K		Pheelipstowne Punchestowne Phlemingstowne Palme[r]stowne		56 [?	06 08 18 55]
Comon	s.C.			Killenmoore		 41	Q.			
Carnallway Conncourt Clowneings D.		••• ••	24 36 41	Timber Littlerath	L.	 46	Comons Rathmore S.	R.		05
Comon	s. E.		06	Comons. Ladycastle	L.	 40	Timber T. Turneings			41
Comon Little ffornaug	s. ff.		35	Comons.			U.			4*
Comon	s G.			Mullacash Comons	 N.	 22	Comons V Walshestowne Walshestowne	N.	• •	09 24
Grangebeg Gilltowne	•••	::	35 36	Little Newtown	e	 07	X. Y 2	2.		

# INDEX OF OBSERVACONS

А.	Page	D.	I	Page	J.		Page
В.		In Derre one house & one Mill		46	In Johnstowne one castle one castlega	te	
In Blackhall					A dama milla		55
one Castle & one Mill In Bollybegs	07	E.					
one Castle	28				K		
In Brenockstowne		In Edstowne					
one Castle In Bowdingstowne	31	one Castle	•••	06	In Killishae one Castle & one Mill		17
one Castle	45	~					
In Blackhall one Castle, one Mill & one		fi.			L.		
Bridg	47						
6		G.			In Ladycastle		
C.		In Grangemore			one Mill In Littlerath	•••	40
Cradockstowne		one house & one Mill		32	one house		46
two Castles & one Mille	12	In Gilltowne					
In Carnallway		one castle & one Mill	••	36			
two Castles	24				M.		
In Cassumcease		77			To Manhanta		
one house and one Mill In Cardiffstowne	48 .	H.			In Moylerstowne	•••	20
two castles one house		In Harristowne				••	
& one Mille	=	two castles & one m			In Mullacash one castle & one Mill		
a one mille	53	two castles & one in	u au	24	one cashe & one with	•••	21

# INDEX OF OBSERVACONS

Page		Page			Page
N.	R.				rage
				U.	
In Newtowne & More-	In Rathmoore				
ffour Castles 13 In Newland	three castles one house & one Mill				
one Castle & one Mill 19	& one Mill	05		W.	
			In Walshestowne		
	S.		two Castles		09
0.	In Shurdvallstowne	100	In Westerdstowne		
0.	one Castle	15	on Mill In Westowne	•• ••	37
In Osberstowne [Osberne-	In Stephenstowne		0 11	37	[? 56]
towne]	one Castle In Sherlockstowne	19			
one castle & two mills 57	one Castle	5I			
	In Solance			X.	
	one Castle & one house	49			
Р.	In Sigginstowne one spacious house			Y.	
In Puncherstowne	two castles & one Mill	58			
one Castle 08			In Yeogogstowne		-0
In Phlemingstowne	т.		one Castle	•• ••	28
one Castle 18					
	In Tipper			Z.	
	three Mills In Turneings	11 .			
Q.	one house	41			

A true copy,

JAMES MILLS, D.K.R. 16 - 12 - 01.

# COUNTY OF KILDARE Halfe barrony of KILLCULLEN<sup>1</sup>

Parrishes in the said halfe Barrony

(vizt.)

KILCULLEN &

KILDARE COUNTY

TULLY [part]<sup>2</sup>

<sup>1</sup>Cf., modern barony of Kilcullen.

 ${}^{2}Cf.$ , Kildare Book of Survey and Distribution, barony of Ophaly (p. 53) for the remainder of this parish; modern barony of Offaly East.



THE SURVEY OR ESTIMATE OF THE HALFE BARRONY OF KILCULLEN taken by us whose names are hereafter subscribed by vertue of a Comission from ye Right Honoble the Lord Deputy and Councel beareing date the xxth. of Septembr. 1654

## Meares

full west at the lands of Thomastowne upon ye lands of Martinstowne, and the lands of Ballysonnan in ye barrony of Offaly from thence the said halfe Barrony meareth with ye lands of Ballisax in the said Barrony by the Lands of Mooretowne, at a place called Rathwelkin, from thence with ye lands of Ballisax to ye Lands of Kineagh at a place called Loregeday which runneth along betweene the halfe Barrony of Kilcullen aforesaid and the Barrony of Offaly, to the River Liffie from thence crossing the said River Liffie to a place called the Insie or Hannoo, from thence to Bodinlea, the meare betweene ye Lands of Greenehill in the Barrony of Connell, the lands of Naas and ve Lands of Castlemartin, from thence through ye Bridge of Kilcullen to Clamcood from thence to ye Mill streame of Nue Abby meareing upon the Barrony of Naas which said Streame cometh from the great Foard of Nichols-

The said halfe Barrony of Kilcullen meareth towne, from thence by a streame to Mullapadin upon ye Barrony of Naas from thence to Askingillin, to Bardons Mill which meareth upon ye Barrony of Naas from thence by Nue Ditch to Boreniearlininn from thence to Tobberkigh, from thence along to Monelogitrim from thence to Knockandirth meareing upon ye Barrony of Upper Crosse in ye County of Dublin from thence to Loghlie meareing with ye Barrony of Narragh and Reban, from thence to Barnagahie meareing with ve said Barrony of Narragh & Reban, from thence in the rode, to a place called the red lion, from thence to Boredemuerae, by Askunycockansill to Glassinilane from thence to Corranamuttie and from thence to Borenahury: from thence to Farrannacompasse, along by the Barrony of Narragh and Reban and from thence to Frompsland upon ye lands of Mooretowne unto Thomastowne first above menconed.

## Soyle

The soyle, and nature of the Soyle in ye aforesd.

halfe Barrony of Killcullen is generally good for all sorts of Corne & cattle.

#### Rivers

The River called the Liffie is ye only River which

runneth through or by the aforesaid halfe Barrony of Kilcullen.

# Parrish of Kilcullen

Name of the Proprietor & his Qualificacon	Name of the Towne & Lands	Number of Acres by Estimate of the Country	Land profitable and the quantitie of it	Land unprofitable & wast	Vallue of the said lands as they were let or worth to be let in ye yeare 1640
Morrice Eustace of Castlemartin Irish papist	Castlemartin 4 of a plowland	A, R, P. 1000 - 00 - 00	Arrable . 886 Meadow . 008 Pasture . 200 Pasture Moorish 006		£ s. d. 140, 00, 00
The said Morrice Eustace	Kinneagh ½ of a plowland	0200. 00. 00	Arable – 200		050. 00. 00

Castlemartin, aforesaid meareth upon ye Barrony of Offaly, upon an ancient meare called Loregeday It meareth also upon the lands of Killcullen upon a meare called Bunsing Hill Lane And it meareth upon the lands of New Abby, at a place called Camclude leading to Bounsing Hill The River Liffie meareth betweene ye Lands of Castlemartin the Barrony of Connell and the Barrony of Naas

The aforesaid towne and lands of Castlemartin is pleasantly situated upon ye River Liffie There is one Spatious decayed manour howse with other Stone Ediffices out of Repaire and one good mill now in repaire upon the said lands Kinneagh aforesaid meareth northward upon the lands of Rathduffe by the Lane of Loregedy. The said Lane comeing round about the towne, to koinritegard which Lyeth Southwards, betweene Ballisax and Kilcullen the said Lands meare with ye Lands of Castlemartin at Anabrokeny the River Liffie & ye Towne of Rathduffe meareing betweene Kinneagh and the Barrony of Connell

Kinneagh aforesaid, hath a large Comon, upon ye Curragh of Kildare

		PARRISH O	F KILCULLEN		[4]
Name of the Proprietor & his Qualificacon	Name of the towne & lands	Number of Acres by Estimate of the Country	Land profitable & the quantitie of it	Land unprofitable & wast	Vallue of the said lands as they were let or worth to be let in ye yeare 1640
The Lord Viscount of Ely Protestant	Nicholstowne	200 - 00 - 00	Arable – 200		£ s. d. 50 - 00 - 00
The said Lord Viscount of Ely	Killinean and Johnstowne pignct	A. 120. 00. 00	Arrable – 120	2	30, 00, 00
The sd. Lord Viscount of Ely	Galmorstowne	200. 00. 00	Arrable 160 Meadow 020 Pasture. 010	Bogg – Io	50. 00. 00
The said Lord Viscount of Ely	Kilgone	380. 00. 00	Arrable – 330 Meadow – 010 Pasture he: 020 Pasture Moor 020		95. 00. 00

76

[3]

## PARISH OF KILCULLEN

The Lord Curtese Protestant	In Kilgone	020, 00,	00	Arrable	-	20	-			05.	00.	00
Totall of the aforesa: Lands is	id Townes and {	A. 910.	R, 00		A. 900;	R. 00.	P. 00	and	A. 10.	R. 00.	P. 00	

## PARRISH OF KILCULLEN

The Meare between Nicholstowne aforesaid and the Barrony of Naas is the Turk<sup>1</sup> Mill bordering upon the River Liffie, The Meare betweene Nicholstowne & Giltowne is a little streame running of the Liffie to Mollanpadan and the Meare betweene Nicholstowne & Kilcullen is from the Logh of Bounsing Hill, as the Streame runneth to Branford.

There is one Abby and one Tuck Mill upon ye aforesaid Lands of Nicholstowne, Killinean & Johnstowne pignet aforesaid meare with the Lands of Kilgone by Borecalran, wth. ye lands of Galmorstowne by a meare called Johnstowne meare. The meare betweene the aforesaid Lands & Rathargit in the Barrony of Naas is Larmanagh.

Galmorstowne aforesaid meareth upon the lands of Giltowne by a Meare called Askingillin The said Lands meare upon the Barrony of Naas from thence by a Streame called Crattinihatin The sd. Lands meare upon Rathargit by a Meare called Tomkillin and ye meare betweene the aforesaid Lands of Galmorstowne and Toberrogan, is called Clockbeake.

There is one Castle upon the aforesaid Lands of Galmorstowne.

Kilgone aforesaid meareth from Trompsland well, to ye Bogg of Kilcullen It meareth upon Calverstowne in the Barrony of Narrage & Reban, by a Lane called Borc Inchey On ye East side the aforesaid Lands of Kilgone meareth upon Ballimontin by a Lane called Borelin The meare betweene it & Uske is called Knoransmarch from thence to Loghlin, on ye West side The aforesaid Lands of Kilgone meare upon ye Lands of Killinean by a Lane called Borescabranne wth. a Castle & Brooke runing through the same.

		P	ARRI	ISE C	F KILCUL	LEN	-				[	6]	
Name of the Proprietor & his Qualificacon	Name of the towne & lands	Numb by 1 of the	Estim	ate	e & the quantitie & wast						Vallue of the sd. lands as they were let or worth to be let in ye yeare r640.		
Morrice Eustace of Castlemartin Irish papist	in Kilcullen	A. 385.	R. 00.	P. 00	Arrable	A. 325	Red E	Bogg	60	£ 81	s. 05	d. 00	
Sr. William Parsons Knt. protestant	In Kilcullen	060.	00.	00	Arrable	60	-	-	-	15.	00.	00	
The Lord Viscount of Ely Protestant	In Kilcullen	35.	00.	00	Arrable	35	-	-	-	08.	15.	00	

Totall of the aforesaid Towne	Gross	e nu	mbr.	Land	profit	table		Lands	unpre	ofitable
5	Α.	R.	P.	Α.	R.	P.		A.	R.	P.
and lands of Kilcullen is	480	00	00	420.	00.	00	and	60	00	00

Kilcullen aforesaid meareth upon ye Barrony of Offaly by a Meare called Loregaday wch. said Meare runneth betweene the lands of Kilcullen, the Lands of Mooretowne, the Lands of Halverstowne The Lands of Toberrogah

There is severall ruined Castles & Stone howses upon the aforesaid Lands of Kilcullen.

There is one Parrish Church in Kilcullen aforesaid which is the only Church in ye aforesaid halfe Barrony.

1 Quaere, Tuck

77

[5]

## HALF BARONY OF KILLCULLEN

Name of the Proprietor & his Qualificacion	or & his towne & lands		Number of Acres by Estimate of the Country		itable antitie	Land un and	Vallue of the said Lands as they were Let or worth to be Let in the yeare 1640			
Sr. William Parsons Knt. Protestant	Halverstowne	A. R. 200. 00,	P, 00	Arable Pasture heath }	A. 295 005	-		£ 50	s. 00.	<i>d.</i> 00

PARRISH OF KILCULLEN

Halverstowne aforesaid meareth upon a Well called Frompsland which is the right meare betweene it and The Barrony of Narragh & Reban, The Meare betweene Halverstowne aforesaid and The Lands of Kilgone to ye Turbary of Kilcullen from Frompsland to the distinct meare East West North and South.

There is one destroyed Stone house upon ye aforesaid Lands of Halverstowne.

Edwd. Dongan of Blackwood Irish papist	Toberogan	A. 200.	R. 00.	P.	Arrable Meadow Pasture		-			-		£. 50.	s. 00,	<i>d</i> .
The said Edwd. Dongan	Gibbinstowne	100.	00.	00	Arrable.		100					25.	00.	00
Totall of the afore Parish of Kilkuller	4	Grosse A. 3100.	num R. 00.	ber P. 00	3	A. 030	R. 00	Р. 00	a	nd	л. 70	R. : 00	P. : 00	

The Meare betweene Toberrogan Rogan aforesaid & Galmorstowne is from Boreloghlea to Crottipattrick and from thence to ye Feadan upon the Lands of Killinean.

#### PARRISH OF KILCULLEN

Gibbinstowne aforesaid meareth upon Loghlish, upon the Barrony of Narragh & Reban from thence to Askenegon, It meareth to ye outside of Killinean, and from thence to ye Carrig of Kilgone. Strict enquiry hath beene made, to whome the Tythes of ye aforesaid Parrish of Killcullen belonged in the yeare 1640 but it cannot be certaindly found out, by reason that most of the ancient inhabitants of the said halfe Barrony are either dead or Transplanted into Connought, But ye sd. Tythes were valued to be worth one hundred Twenty Seaven pounds per Ann : in ye sd. yeare 1640.

# Parrish of Tully

Name of the Number of Acres Name of the Land profitable Land unprofitable Vallue of the said Proprietor & his towne and by Estimate of and the quantitie and wast Lands as they were Qualificacon Lands ye Country of it let or worth to be Let in ye yeare 1640 Willm Sarsfeild of Δ. Mooretowne Mooretowne 1 Α. R. P. Arrable - 357 5. d. £ Irish papist plowland 400. 00. 00 Meadow 013 100. 00 00 Pasture heath ozo Firsle - 010

[7]

[8]

[9]

## PARISH OF TULLY

Mooretowne aforesaid meareth Eastward upon the Lands of Castlemartin at Comterdegard Westward upon the Lands of Martinstowne & the Lands of Thomastowne at the Ditch of Knockanroe Southward upon the Lands of Halverstowne in the Barrony of Narragh & Reban, at a place called Fromplin and Northward upon the Lands of Ballisax at a place called Rathwelkin.

Peirce fitzGerrald of Ballisonnon Irish Papist	Thomastowne	A. 160	R. 00	P. 00	Arrable 126 Pasture hea: 010 Fursie 020	1	А. 04	لم 40.	s. 00.	d. 00
--	-------------	-----------	----------	----------	---	---	----------	-----------	-----------	----------

Thomastowne aforesaid meareth Eastward upon the Lands of Mooretowne Westward upon ye lands of Ballysonnan Northward upon the Lands of Martinstowne and Southward upon the Lands of Carrigill.

The Impropriacon of the aforesaid Lands of Mooretowne & Thomastowne belonged in the yeare 1640 unto Peter Sarsfeild of Tully Irish Papist as did the Impropriacon of all ye rest of ye aforesaid Parrish wch. Lyenth in the afores<sup>d</sup> Barrony of Offaly.

JA: PEISLEY

SA: NICHOLS

## HEN : MAKEPEACE

INDEX OF IRISH PAPIST PROPRIETORS

	IND	DEX OF IRISH PAPIS	T PROPRIE	rors
	[Page]	E.	Page	[Page] M. N. O. P. Q. R.
A. B. C.		Morrice Eustace Morrice Eustace	03 06	s.
D.		F.		
Edward Dongan	07	Peirce Fitz Gerrald	09	William Sarsfeild 09
		G. H. I. K. L.		T. U. W. X. Y. Z.
	INDEX (	OF ENGLISH PROTES	TANT PROP	RIETORS
	[Page]		Page	[Page]
A. B.	f= -0-1	E.		P
[C]		The Lord of Ely The Lord of Ely	·· 04 ·· 06	Sr. William Parson 06 Sr. William Parsons 07
[Curtese, The Lord]	[04]			
D.		F. G. H. I. K. L. M. N. O.		Q. R. S. T. U. W. X. Y. Z.
		INDEX OF TOWN	ES NAMES	
	[Page]	H.	Page	[Page] M.
A. B.		Halverstowne	07	Mooretowne 09
с.		I.		N.
Castlemartin	03	Johnstownepignet	04	Nicholstowne 04
D. E. F.		К.		O. P. Q. R. S.
7		Kinneagh	03	T.
G.		Killinean	04	
Galmorstowne		Kilgone Kilcullen	·· 04 ·· 06	Toberogan 07 Thomastowne 09
Gibbinstowne	04	Kilculien	00	Inomastowne 09
		L.		U. W. X. Y. Z.
		INDEX OF OBSE	RVACONS	
	[Page]	1	Page	[Page]
A. B.		H.		L.M.
C.		In Halverstowne	07	
In Castlemartin one house &	03	one house		N.
one Mill		I. K.		in Nicholstowne 05 one Abby & one Mill
D. E. F.				
G.		In Kilcullen Castles	06	0. P. Q. R. S. T.
In Galmorstowne one Castle	05	houses & one Church		U. W. X. Y. Z.
				A true Copy James Mills D.K.R.
				17 - 12 - '91

# KILDARE COUNTY Barronie of NARRAGH and REBAN<sup>1</sup>

Parrishes in the said Barrony

(vizt.)

	CHURCHTOWN	Έ	••	···.	••	03
	ST. JOHN'S HO	SPITAL	L <sup>2</sup>			05
	ST. MICHAELS	3				07
E	KILBERRY			••		09
	FONTSTOWNE	4	••	••	•••	15
	NARRAGHMOR	E 5		3	••	17
	TIMOLIN	••				25
	USKE				• •	27
	DAVIDSTOWN	Ξ				29

<sup>1</sup> Now represented by the modern baronies of Narragh and Reban East and Narragh and Reban West. The modern barony of Narragh and Reban East includes part of the parish of Moone—remainder in baronies of Kilkea and Moone and of Offaly East—and part of the parish of Tankardstown, the remainder being in the barony of Kilkea and Moone and in the barony of Ballyadams, Leix (Queen's County).

\*Remainder in barony of Ballyadams, Leix.

COUNTY KILDAF

\*Remainder in barony of Kilkea and Moone, co. Kildare.

"According to the text the northern boundary of this parish was the parish of "Harristowne." In the King's Co. Book of Survey and Distribution the parish of "Harristowne and Belaghbreckan" (Ballybrackan) is returned within the barony of Philipstown (p. 18). Under the Act 6 and 7 Wm. IV c. 84, s. 51, the parish of Harristown, part of the parish of Ballybracken, and certain lands including Ardellis Upper and Lower" in the parish of Fontstown" were transferred from the barony of Philipstown Upper, King's county, to the barony of Offaly west co. Kildare. The King's co. Book of Survey and Distribution does not return a parish of "Fontstowne" in the barony stated, the lands of Ardellis being there included in the parish of "Harristowne and Belaghbreckan," cf., Census Report of 1841, p. 69. The modern parish of Fontstown resides, as indicated, within the modern baronies of Natragh and Reban East and Offaly West. A parish of "Fontstown," now called Ballyadams, will be found returned (p. 108) in the Queen's co. Book of Survey and Distribution.

<sup>5</sup> Remainder in barony of Kilkea and Moon.

F



THE SURVEY OR ESTIMATE OF THE BARRONY OF NARRAGH & REBAN TAKEN by us whose names are hereafter subscribed by vertue of a Commission from the Rt Honoble ve Lord Deputy & Councell beareing date ye xx12 of Septemb: 1654.

## Meares of the Barony

REBAN meareth with a little Brooke called Nicholstowne from thence to the said lands of Ryebegg wch runneth into the River Barrow and Birton to a hill called Mullaghmast South East divideth ye Barrony of Narragh & Reban from from thence by the lands of Moone from thence to ye Barrony of Stradbally on ye North from thence ye said Brooke runneth to a floard called Black- Barrony of Talbotstowne in the County of Wicklow foard wch. seperateth ye Barronyes aforesd. North from thence up ye River Greece into Cobbinstowne west from thence to a litle Brooke called Glashe- on the East & from thence to ye Mill of Donlonan hart wch divideth ye Barronyes aforesaid due west due east from thence to ye lands of Kilgone from from thence all alonge ye said Brooke untill you come out of the Castle of Rosbram bordering upon ve Barrony of Ballyadams west and by south from thence ye sd. Brooke runneth along comprehending Bridge in ye Barrony of Phillipstowne from thence a Shrubby wood called ye Garronagh to ye River Barrons to ye ould Chappell of Ardree meareing Feneure wch leadeth due North into the River on ye Barrony of Kilkae & Moone from thence ye said River runneth to a place called ould

THE SAID BARRONY OF NARRAGH & Rath and soe meareth on ye lands of Brea & Timolin from thence to ye lands of Ratoole in ye thence to ye lands of Ballysonnan and from thence to ye lands of Kilrush in ye Barrony of Offaly east and by North, from thence to a Bridge called Bogan to Mundallagh & from thence to a river called Barrow

## Soyla

The Soyle of ye aforesaid Barrony of Narragh and Reban is generally good for all sorts of Corne & Cattle.

## Rivers

The River called the Barrow and River Greece through the Barrony of Narragh and Reban are the only rivers ariseing out of or running aforesaid.

1.30

(1)

(2)

THE PARRISH OF CHURCHTOWNE meareth on the East with the River Barrow On ye west the said Parish meareth with ye Baarrony of Ballyadams On ye North the aforesaid Parrish meareth wth the river called Ryebegg North west wth the Barrony of Stradbally And on ye South ye said Parish of Churchtowne meareth wth ye lands of St Johns Hospitall.

# Parrish of Churchtowne

Name of the Proprietor & his Qualificacon	Denominačon of land	Numbr. of Acres by Estimate of the Country	Land profitable and ye quantitie of it	Land unprofitable and wast	Vallue of the said lands as they were let or worth to be let in the yeare 1640.
Francis Savage Esq. Protestant	The Lordship of Castlereban consisting of ye severall Townes & Hamlets of Castlereban Miltowne Garry hamlett Shean Cardenstowne Churchtowne Motestowne Brancanogh & Balliviroan being 3 plough- lands and one halfe	A. R. P. 1988 : 00 : 00	A. Arable 1000 Meadow 0040 Pasture 0918	A. Shrubbywood 30	£ s. d. 300 00 00
Sir Arthur Savage Knt Protestant	In Castlereban	0020 00 00	Arrable 20		Vallew included in ye same above <i>li</i> 300

The aforesaid Lordshp of Castlereban meareth on ye east wth ye River Barrow on ye west wth ye Barronies of Stradbally & Ballyadams on ye North wth ye Brooke called Ryebegg And on the South with ye Lordshipp of Woodstock.

There is upon ye aforesaid Lands of Castlereban one Castle with one Watermill & one Tuck Mill upon ye lands of Miltowne in ye aforesaid Lordshipp

Upon ye lands of Castlereban one quarry of Stone

There is also in ye River Barrow running by the said lands two weares.

(3)

## PARISH OF ST. JOHN'S HOSPITALL

PARRISH OF CHURCHTOWN.

Name of the Pro- prietor & his Qualifica- čon.	Denominačon of Land	Numbr of Acres by Estimate of ye Country	Land Land profitable and unprofitable of ye quantitie and of it. wast		Vallew of the said lands as they were let or worth to be let in the yeare 1640		
George fitz Gerrald Earle of Kildare Protestant	The Lordshipp of Woodstock consisting of ye sevall townes lands of Woodstock Castle Michaell Kilcroe Kilcore & ye one moyety of Rosbrann being Two plough- lands	A. R. P. 1000 : 00 : 00	Arrable 600 Meadow 020 Pasture 280	A. Shrubbywood roo	<i>li s. d.</i> 160 : 00 : 00		

of Churchtowne is 3008 : 00 : 00

The aforesaid Lordship of Woodstock meareth on the east with ye River Barrow on ye west with ye Barrony of Ballyadams On ye North with ye Lordship of Castle Reban And on the South with St Johns Hospitall

and

A.

R.

2878 : 00 : 00

P.

A.

R.

P

There is upon ye aforesaid Lands of Woodstock two Castles one Maulthouse and one quarry of stone

The Tithes of the aforesaid Lordshipp of Castle Reban and Woodstock were possessed in ye yeare 1640 by ffrancis Savage Esqr and were then set at ye yearly rent of flifty pounds sterl.

## THE PARISH OF SAINT JOHNS HOSPI-

TALL meareth on ye east with ye River Barrow On the west of the said Parish of St Johns Hos-pitall meareth with ye Barony of Ballyadam On ye North ye said Parish meareth with ye Parish of Churchtowne And on ye South the aforesaid Parish of St John Hospitall meareth win ye Barrony of Ballyadams aforesaid.

# Saint Johns Hospitall

Name of the Proprietor & his Qualificačon	Denominaðon of Land	Numbr. of Acres by Estimate of ye Country	Land profitable & ye quantitie of it	Land unprofitable & wast	Vallew of ye said Lands as they were let or worth to be let in ye yeare 1640
S <sup>r</sup> Robert King Knt. Protestant	St Johns Hospitall by estimacon 1 a plowland	A. R. P. 200 00 00	Arrable = 178 Meadow = 010	Shrubbywood 12	<i>li s. d.</i> 66 : 13 : 04

(4)

R.

130 : 00 : 00

P.

(5)

Λ.

and

## BARONY OF NARRAGH AND REBAN

the said Sr. Robt. King Kt.	Rathstuart	28	00	00	Arrable Meadow		24 04	-	4		-	07	00	00
Totall of ye aforesaid of St Johns Hospital		Gross A. 228	R. : 00 :	Р.	and	Land A. 216	profit R.	Ρ.	an	d	Land A. 12	R.	ofitab P. : 00	

Saint Johns Hospitall aforesaid meareth on ye East with ye River Barrow on ye West with the Barrony of Ballyadams on ye North with ye Lordshipp of Woodstock and on the South with ye Chambr. land of St Johns Hospitall aforesaid.

## SAINT JOHNS HOSPITALL

There is upon ye aforesaid lands of St Johns Hospitall one stone house and two Mills

There is alsoe in ye River Barrow meareing upon ye lands of St Johns Hospitall aforesaid two weares

Rathstuart aforesaid being a Hamlett of St Johns Hospitall meareth on ye Eastside of ye River Barrow & is intermixt with the lands of Athy St Dominicks Abby & Kilcoman

The Tithes of the aforesaid Parrish of St. Johns Hospitall belonged in the yeare 1640 unto S<sup>x</sup> Robert King Knt. the yearely vallue being included in ye sixty six pounds thirteen shillings & foure pence Rent of ye said Johns Hospitall.

> THE PARISH OF ST MICHAELLS meareth on the South with ye Parish of Tankardstown South East w<sup>th</sup> ye Parish of Moone Due East wth ye Parrish of Narraghmore East and by North with ye Parish of ffontstowne And full North with ye parrish of Kilberry

Name of the Proprietor and his Qualificacon	Denominacon of Land	Number of Acres by Estimate of ye Country	Land profitable & ye quantity of it	Land unprofitable & wast	Vallue of the said lands as they were let or worth to be let in ye yeare 1640
George ffitz Gerrald Earle of Kildare Protestant	The Lordshpp of Athy consisting of ye sevall Townes & lands of Athy St Dominicks Tulloghgorry ould Rahen Russellstowne Inchouentry and Preswelstowne by estimacon 3 plowlands & one qr.	A. R. P. 2497 : 00 : 00	Arable = 1450 Meadow = 0040 Pasture = 0687	A. Shrubbywood 150 Red Bogg 170	li s. d. 200 : 00 : 00

# Parrish of St. Michaells

86

(7)

(6)

## PARISH OF KILBERRY

Thomas Weldon Protestant	In ye <sup>*</sup> said Lordshp of Athy & called Gleabland	0032 : 00 ; 00	Arrable	0032	1	1		-	<i>li s. d.</i> 020 : 00 : 00
Francis Savage Esqr. Protestant	A parcell of land lyeing in ye Lord- shp of Athy & is of ye Lordshp of Castle Reban	35 : 00 : 00	Arrable	35	1	1	-	1	Vallew included in ye rent <i>li</i> 300 of ye whole Lordshp of Castle Reban
Totall of the afor of St Michaells	esaid Parrish }	Grosse Numbr. 2564 : 00 : 00		and prof			æ		nd unprofitable 320 : 00 : 00

## PARRISH OF MICHAELLS

The aforesaid Lordship of Athy meareth on ye east wth ye Parrish of Narraghmore on the west wth the River Barrow on ye North wth ye lands of Kilcolman And on the South wth the Parrish of Tandardstowne There is in the Towne of Athy two Castles & Three Mills

There is also in ye towne of Athy one bridge over the River Barrow which runneth through the said Towne in which river meareing upon the lands of Athy there is one Weare. The Tithes of the aforesaid townes and lands of Athy and St Dominicks the one moyetye of the Tithes of

Preswellstowne & ye one moyety of the Tithe of five Acres of the lands of Tulloghgory lycing on ye Westside of Glasbreake were possessed in the yeare 1640 by Thomas Weldon deceased But how the same were then Set cannot be found out.

The Tithe of the lands of Tulloghgory except before expressed were possessed in ye yea(re) 1640 by Sr Robert Meredith Knt.

The Tithe of the towne and lands of Russellstowne aforesaid were possessed in the yeare 1640 by Sr Robert Meredith knt. and was then set at ye yearly Rent of eleaven pounds sterling.

The Tithe of Inchoventry aforesaid was possessed in ye yeare 1640 by Mr. William Buckley but how the same were then set cannot be found out

> THE PARRISH OF KILBERRY meareth on the East with ye Parrish of Fontstowne North East wth ye Barrony of Offally on the West with ye River Barrow On the North wth. ye Barrony of Phillipstowne And on the South with ye Parish of St Michaells

# Parrish of Kilberry

Name of the Proprietor & his Qualificacon	Denominacon of Land	1 0	er. of Estim of the ountr	ate	Land pro & ye qua of it	intitie	Land unprofit and wast		said they wort	h to b	s as let or
Sr Robert Meredeth Knt Protest	Cloune	A. 500	R. 00	P. 00	Arrable Meadow Pasture	A. 080 020 100	Shrubbywood Red bogg	A. 100 200	<i>li</i> 100	s. 00	d. 00

Cloune aforesaid meareth on ye east wth ye Bogg of Monevallagh on ye west wth ye River Barrow On the North wth a Brooke called Finouse in the Barrony of Phillipstowne and on the south wth ye Lands of Kilberry

(0)

(8)

## BARONY OF NARRAGH AND REBAN

There is upon the said lands of Cloane one Castle

There is five weares in the River Barrow meareing upon the lands of Cloune

	PARRISH OF KILBERRY											
Name of the Proprietor and his qualificacon	Denominačon of Land	Numbr. of Acres by Estimate of the Country	Land profitable & ye quantitie of it	Land unprofitable and wast	Vallue of the said Lands as they were let or worth to be let in the yeare 1640							
John Pilsworth Protestant	Beart and Newtowne & of a plowland	A. R. P. 290 ; 00 ; 00	Arrable 240 Meadow 10 Pasture 020	A. Bogg 20	<i>li s. d.</i> 50 : 00 : 00							

The aforesaid lands of Beart and Newtowne meare on the East with the Bogg of Monevallagh on ye west with. ye River Barrow on the North with ye lands of Kilberry And on the South with ye lands of Tirrellstowne

There is upon ye aforesaid lands of Beart one Castle

There is alsoe in ye River Barrow meareing upon the said lands of Beart one weare

#### CLAIME

Mrs. Mary Pilsworth for and on ye behalfe of William Pilsworth orphant claimeth the above recited premises as his inheritance

#### RENT CHARGE

Sr George Blundell Knight Protestant claymeth one Rent charge of Tenn pounds p annum out of ye aforesaid Lands of Beart & Newtowne by deed dated the 16<sup>th</sup> of January 1638 unto S<sup>r</sup> W<sup>m</sup>. Colley Knt. his heires and assigns for ever in consideration of the sume of li100 pd unto Thomas Pilsworth by the aforesaid Sr. William Colley wth condition of Redemption as in ye said deed is expressed

#### RENT CHARGE

The sgid Sr. George Blundell alsoe claymeth one yearely Rent Charge of five pounds per ann issueing and groweing due out of ye Premises aforesaid by vertue of a deed made by the aforesd. Thomas Pilsworth unto ye said William Colley aforesaid Knt. dated ye. 25<sup>th</sup> of October 1639 made in consideration of the same of fifty pounds sterl paid unto ye said Thomas Pilsworth by the said Sr William Colley wth condicon of Redempton upon paymt. of ye sd. sume of *li*50.

#### CHEIF RENT

There is a Cheif Rent of 13s. 4d. per Annm payable unto the Crowne out of the aforesaid lands of Beart & Newtowne.

		PARRISH O	F KILBERRY		(11)
Name of the Proprietor & his Qualificacon	Denominačon of Lands	Numbr. of Acres by Estimate of the Country	Land profitable & ye quantitie of it.	Land unprofitable & wast	Vallue of the said lands as they were let or worth to be let in ye yeare 1640
ffrancis Savage Esqr. Protestant	Tirrellstowne part of ye Lordship of Castle Reban t of a plow- land	A. R. P. 94:00:00	Arrable 080 Meadow 004 Pasture 010		Vallue included in ye li300 Rent for ye whole Lordshp.

## PARISH OF KILBERRY

Tirrellstowne aforesaid meareth on the East with ye lands of Old Rahin on the west with ye River Barrow on ye North with ye lands of Beart And on the South with ye Lands of Srowland

The Tithes of the aforesaid Towne & Lands of Tirrellstowne were possessed in the years 1640 by Sr. Robert Meredith Knt. & then set for forty shill<sup>9</sup> p. ann

Nicholas Wolfe of Shrowland Irish Papist	Srowland 1 plowland	A. R. P. 380 : 00 : 00	Arrable Meadow Pasture	A. 160 020 100	Shrubbywood	A. 100	<i>li</i> 40	s. 00	<i>d</i> . 00
The said Nicholas Wolfe Irish Papist	Kilcoman 🛔 plowland	480 : 00 : 00	Arrable Meadow Pasture	160 020 200	Shrubbywood	A. 100	40	: 00	: 00

#### PARRISH OF KILBERRY

Land profitable Name of Denominacon Number of Land unprofitable Vallue of yo Acres by Proprietor of & ye quantitie and said lands as and Land Estimate of of it wast they were let or ye Country worth to be let in his [Oualificacon] ve veare 1640. The aforesaid A. Α. Nicholas Old Court 1 080 Shrubbywood 100 R. P Arrable li S. d. A. Wolfe of a plowland 420 : 00 : 00 Meadow 040 Red Bogg 100 20 : 00 : 00 Pasture TOO

Totall of the aforesaid Townes )	Grosse	Numbr.	Land	Profi	table		Land unprofitable
& lands of Srowland Kil-		R. P.		R.	₽.		A.
colman & Old C <sup>rt</sup> . is	1280 :	00 : 00	880	00	00	and	400 : 00 : 00

Srowland aforesaid meareth on the East wth ye lands of Old Rahin On the West wth ye River Barrow On the North wth ye lands of Tirrelstowne And on the South with ye lands of Kilcolman

There is one Castle upon the aforesaid lands of Srowland.

Kilcolman aforesaid meareth on the East with ye lands of Preswellstowne on the West with ye River Barrow on, ye North with the lands of Srowland And on the South with ye lands of Rathstuart

There is upon the Lands of Kilcolman one Mill.

There is one weare in the River Barrow meareing upon the lands of Kilcolman.

Old Court aforesaid meareth on the East with ye Mote of Ardscoll on the west wth ye lands of Tirrellstowne On ye North wth ye lands of Newtowne And on the South with ye lands of Tulloghgory

## CLAIME

S<sup>7</sup>. Robert Meridith Knight claimeth an Interest in ye lands of Srowland & Kilcolman by vertue of two several leases made unto him by the aforesd. Nicholas Wolfe for many yeares yet unexpired hee paying yearely thereout the sume of sixty pounds sterg And after the expiration of the said leases the sd. Sr. Robert claimeth one Mortgage of two hundred pounds upon the premises for the tearme of ninety & nine yeares wth condition that until the sd. *lizoo* should bee repaid the sd. Sr. Robert should retaine in his hands the sume of Twenty pounds per And out of the aforesd sixty pounds Rent.

(12)

		PARRISH (	OF KILBERRY		(13)		
Name of the Proprietor & his Qualificacon	Denominacon of Lands	Numbr. of Acres by Estimate of ye Country	Land profitable & ye quantitie of it		Vallew of the said lands as they were let or worth to be let ye yeare 1640.		
Nicholas Wolfe of Srowland Irish Papist	The third pt. of Ardscoll 1 plowland	A. R. P. 520 : 00 : 00	Arrable 20 Meadow 02 Pasture 20	Shrubbywood 100	<i>li s. d.</i> 40 : 00 : 00		
George Fitz Gerrald Earle of Kildare Protestant	Two pts of Ardscoll I plowland	1040 : 00 : 00	Arrable 40 Meadow 04 Pasture 40	o Shrubbywood 200	80 : 00 : 00		

The Tithes of Ardscoll aforesaid belonged unto William Archbold of Timolin Papist in the years 1640 and were then set for lizo per ann

1260 : 00 : 00

and

1560 : 00 : 00

1

PARRISH OF KILBERRY

Name of the Proprietor & his Qualificacon	Denominacon of land	Numbr. of Acres by Estimate of the Country Duble & the quantity of it		Land unprofitable & wast	Vallue of the said lands as they were let or worth to be let in ye yeare 1640.
George ffitzGerald Earle of Kildare Protestant	Old Rahin	A. R. P. 40 00 00	Arrable 40		<i>li</i> 09 : 00 : 00
Totall of ye afores Parrish of Kilbe		Grosse Numbr. A. R. P. 3764 : 00 : 00	Land profi A. R. 2744 : 00	P	nd unprofitable A. R. P. 020 : 00 : 00

Old Rahin aforesaid meareth on ye East with ye Bogg of Monevallagh on the West on wth ye Lands of Tirrellstowne on the North wth the lands of Newtowne And on the South with ye lands of Kilcolman

Note.—Old Rahin aforesaid is pt of the Lordshpp of Athy & ye numbr of acres there of being 40 is included in ye number of Acres of the said Lordshpp

The Tithe of Old Rahin was possessed in ye years 1640 by Sr Robert Meredith knt. and then set for forty shillings **p** annum

The Tithes of the aforesaid Parish of Kilberry excepting the Tithes of Ardscoll were possessed in ye yeare 1640. by Sr Robert Meredith

(14)

300 : 00 : 00

THE PARRISH OF FONTSTOWNE meareth on the East wth ye Parish of Kilrush On the West with the Parish of Kilberry on the North with the Parish of Harristowne And on the South wth ye Parish of Narraghmore.

Name of the Proprietor and his Qualificacon	Denominacon of Lands	Numbr of Acres by Estimate of ye Country	Land Profitable & the quantity of it	Land unprofitable and Wast	Vallue of the said lands as they were let or worth to be let in the yeare 1640
Lord Viscount of Ely Protes <sup>‡</sup> .	Fonstowne ‡ plowland	A. R. P. 160 : 00 : 00	Arrable A.		<i>li s. d.</i> 20 : 00 : 00
The said Lord of Ely	Boulebegg 1 of a plowland	104 : 00 : 00	Arrable – 80 Meadow – 10 Pasture – 10	A. Bogg 04	36 : 00 : 00
The said Lord of Ely	Ballynetree- cossan 1 of a plowland	080 : 00 : 00	Arrable 80		30 - 00 - 00
Totall of ye afores Land is	aid }	Grosse Numbr. A. R. P. 344 : 00 : 00	Land Prot A. R. 340 : 00	P. /	d unprofitable A. R. P. 4 : 00 : 00

	PARRISH	OF	FONTSTOWNE
--	---------	----	------------

(16)

Name of the Proprietor & his qualificacon	Denominacon of Land	Number of Acres by Estimate of the Country	Land Profitable & the Quantitie of it	Land unprofitable & wast	Vallue of the said lands as they were let or worth to be let in ye yeare 1640
Lord Viscount of Ely Protes <sup>t</sup> .	Rasillagh ‡ of a plowland	A. R. P. 80:00:00	A. Arrable 80		<i>li s. d.</i> 20 : 00 : 00
The Totall of the a Parish of Fonstor		Grosse Numbr. A. R. P. 424 : 00 : 00	Land Profi	P.	A. R. P.

The aforesaid parrish and Lordshipp of Fontstowne meareth on the East with ye lands of Kilrush on the West with the lands of Glashely & Narraghmore On the North with ye Lands of Ballymogleere in the Barrony of Phillipstowne And on the South with ye lands of Listowne and Greenegarden

There is upon the lands of Boulebegg aforesaid one ruinous Castle

There runneth through ye sd. Lands of Boulebegg one small River or Brooke

There is upon the aforesaid lands of Ballynetreecossan one ruinous Castle

91

(15)

## BARONY OF NARRAGH AND REBAN

There is also upon ye lands of Rasillagh one Ruinous Castle

The Tithes of the aforesaid Parish of Fontstowne were possessed in the years 1640 by Edward Dongan Irish Papist & were let in the said yeare at the yearly rent of forty pounds sterl.

> THE PARRISH OF NARRAGHMORE meareth on the East wth ye Parrish of Davidstowne On the West w<sup>th</sup> ye Parrish of S<sup>t</sup> Michaells On the North w<sup>th</sup> ye Parrish of Fontstowne And on the South wth the Parrish of Moone

	25							
Parrish of Narraghmore								
me of the prietor and his alificacon	Name of the towne & lands	Numbr of Acres by Estimate of the Country	Land profitable & ye quantitie of it	Land unprofitable and wast	Vallue of the said lands as they were let or worth to be let in the yeare 1640			

Arrable

Meadow

Arrable

R. P.

86 : 00 : 00

72 : 00 : 00

Totall of the aforesaid	)	Grosse number
land is	ţ	A. R. P.

Old Grange

Lynanesgarden

Land pfitable. A. R. P.

A.

80

06

72

o: oo and 158: oo: oo

Old Grange aforesaid meareth on the East wth lands of Old Castle on the West wth the lands of Rasillagh on ye north with ye lands of Kilrush And on the South wth ye lands of Narraghmore

#### PARRISH OF NARRAGHMORE

(18)

d.

00

li

li

TO

2

20 : 00 : 00

00

(17)

Lynanesgarden aforesaid meareth on ye East wth. ye Lands of Fontstowne on the West wth the lands of Glassely on the North with ye lands of Killmeede And on the South wth the lands of Narraghmore

Name of the Proprietor & his Qualificacon	Name of the towne & lands	Numbr of Acres by Estimate of ye Country	Land Profitable & the quantitie of it	Land unprofitable and wast	Vallue of ye sd. lands as they were let or worth to be let in the yeare 1640
Edmond Keating Protestant	Narraghmore	A. R. P. 1236 : 00 : 00	Arrable 1200	A. Bogg 36	<i>li</i> 100 00 00

Narraghmore aforesaid meareth on the East wth. the lands of Lisstowne on the West wth the lands of Mullaghmast On the North with the lands of Glashely And on the South wth the lands of Inchiquire

There is upon the aforesaid lands of Narraghmore one Ruinous Castle.

92

Nam Propi

Viscount of

Protestant

Lord Viscount

Lord

Elv

The sd

of Ely

Name of the Proprietor & his Qualificacon	Name of the Towne & Lands	Numbr of Acres by Estimate of ye Country	Land profitable & ye quantitie of it	Land unpro- fitable and wast	Vallue of the said lands as they were let or worth to be let in the yeare 1640
George ffitz- Gerrald Earle of Kildare Protestant	Greenegarden	<b>A. R. P.</b> 80 00 00	Arrable 80		<i>li s. d.</i> 20 : 00 : 00
The said Earle of Kildare	Glashely	142 : 00 : 00	Arrable 80 Meadow r2 Pasture 20	Bogg 30	20 00 00
Fotall of ye aforesd Lande is	• }	Grosse number A. R. P. 222 : 00 : 00	Land prof A. R. 102 : 00	P. 4	d unprofitable A. R. P. o : oo : o

The lands of Greenegarden aforesaid are divided into severall pcells & intermixt wth the lands of Narraghmore soe yt distinct meare cannot be retorned

There is upon the lands of Grenegarden one Ruionous Castle

Glashely aforesaid meareth on the East with the Lands of Lynanesgarden on the west wth ye Lands of Birton on the north with ye lands of Kilmeade And on the South with ye lands of Mullaghmast.

There is upon the lands of Glashely one Castle

PARRISH OF NARRAGHMORE					(20)
Name of the Proprietor and his qualificacon	Name of the towne and lands	Number of Acres by estimate of the Country	Land Profitable and ye quantitie of it	Land unprofitable and wast	Vallue of the said lands as they were let or worth to be let in ye yeare 1640.
Richard Eustace Irish Papist	Blackrath	A. R. P. 380 : 00 : 00	Arrable 240 Meadow 020	A. Bogg 120	<i>li s. d.</i> 20 : 00 : 00

Blackrath aforesaid meareth on ye east with ye lands of Colbinstowne On the west wth ye lands of Crookestowne On the North with ye lands of Ballymount And on the South with ye Lands of Inchiquine

There is upon the lands of Blackrath one Castle

There is also eupon the aforesaid lands of Blackrath one quarry of stone

	1				1			
James Wesly Irish Papist	Skerris	A. R. P. 92 : 00 : 00	Arrable 9	Shrubbywood Bogg	A. 06 06	<i>li</i> 20	s. 00	<i>d.</i> : 00

93

## BARONY OF NARRAGH AND REBAN

The said James Wesly	Inchiquine	80 00 00	Arrable 80		09 : 00 : 00
Totall of the afore	sd. )	Gross Numbr.	Land Profitab	le	Land unprofitable
Lands is	}	A. R. P. 172 : 00 : 00	A. R. P 160 : 00 : 00		A. R. P. 12 : 00 : 00

## PARRISH OF NARRAGHMORE

(21)

Skerris aforesaid meareth on the East with ye lands of Ballibarne on the West with ye lands of Tulloghgory on the north with ye great Bogg of Monevallagh And on the South with ye Lands of Ardnecrosse

There is upon the aforesaid Lands of Skerris one Ruinous Castle.

Inchiquire aforesaid meareth on ye east with ye lands of Colbinstowne on the West with ye lands of Narraghmore On the North with ye lands of Blackrath And on the South with ye Lands of Crookstowne

There is upon the aforesaid Lands of Inchiquire one Castle

There is also upon the said lands of Inchiquire one Mill

Name of ye Proprietor & his qualificacon	Name of the towne & lands	Number of Acres by estimate of the Country	Land profitable & the quantitie of it	Land unprofitable and wast	Vallue of the said lands as they were let or worth to be let in ye yeare 1640
William fitz Gerrald of Castlerow Irish Papist	Ardnecrosse & Youngstowne	A. R. P. 380 : 00 : 00	Arrable – 160 Meadow – 010 Pasture – 120	Shrubbywood 50 Bogg 40	<i>li s. d.</i> 40 : 00 : 00

The aforesaid lands of Ardnecrosse and Youngstowne meare on the East w<sup>th</sup> ye lands ffontstowne of On the West wth ye lands of Arenellis on the North wth ye lands of Ballybarny and on the South wth ye lands of Ardscoll and Kilmeede

		PARRISH OF	NARRAGHMORE		(22)
Name of the Proprietor and his Qualificacon.	Name of the towne & lands	Number of Acres by Estimate of the Country	Land profitable & ye quantitie of it	Land unprofitable and wast.	Value of ye said lands as they were let or worth to be let in the yeare 1640.
James fitz- Gerald of Osbertowne Irish Papist	Kilmeede	A. R. P. 190 : 00 : 00	Arrable 160 Pasture 020	A. Shrubbywood 10	li s. d. 40 00 00
The sd James fitz Gerrald	The one moyety of Ballynebarny	115 : 00 : 00	Arrable 080 Pasture 010	Shrubbywood 15 Bogg 10	20 : 00 : 00

## PARISH OF NARRAGHMORE

Nicholas Wolfe of Srowland Irish Papist	The othe[r] moyetye of Ballynebarny	115 : 00 : 00	Arrable Pasture	80 10	Shrubbywood Bogg	15 10	20 : 00 : 00
Totall of ye afores Lands is	aid }	Grosse Numbr. A. R. P. 420 : 00 : 00	Α.	Prof R. : 00	itable P. : oo and	А.	unprofitable R. P. : oo : oo

Kilmead aforesaid meareth on the East wth ye lands of ffontstowne on the west with ye lands of Ardscoll on the North with ye lands of Youngstowne And on the south wth. ye Lands of Glashely

Ballynebarny aforesaid meareth on the East with ye lands of Kilmeede & Youngstowne on the west with the lands of Skerris on the North with ye great bogg of Monevallagh And on the South wth ye lands of Ardnecrosse And the lands Tullaghgorry

	1				
Name of the Proprietor and his Qualificacon	Name of the Towne & lands	Number of Acres by Estimate of the Country	Land Profitable and the quantity of it	Land unprofitable & wast	Vallue of the said lands as they were let or worth to be le in ye yeare 1640
Christopher Archbold of Timolin Irish Papist	Moyle Abby & Sprostowne	A. R. P. 336 : 00 : 00	Arrable III Meadow 020 Pasture 205		<i>li s. d.</i> 37. 00 00
The said Christopher Archbold	The Moyety of Crookestowne	140 ; 00 : 00	Arrable 110 Meadow 010 Pasture 015	Bogg 05	20 : 00 : 00
Thomas Eustace	The other Moyety of Crookestowne	140 : 00 : 00	Arrable 110 Meadow 010 Pasture 015	Bogg 05	20 : 00 : 00

The aforesaid Lands of Moyle Abby and Sprotstowne aforesaid meare on the East w<sup>th</sup> ye lands of Ballanure On the west wth ye River Greece on ye North wth ye lands of Inchiquire And on the South with ye lands of Crookestowne

Crookestowne aforesaid meareth on ye east with ye Lands of Moyle Abby On the West with ye lands of Shortsland On the North wth ye lands of Narraghmore And on the South wth ye lands of Bellanure

To whome the Tythes of ye aforesaid Parrish of Narraghmore belonged in the years 1640 wth the yearly value of the same as they were then let or worth to be let cannot be found out by reason that most of the Inhabitants of the afores<sup>4</sup> Barrony of Narragh & Reban wch did know the same are either dead or transplanted into Connaught

95

THE PARRISH OF TIMOLIN meareth on ye East with the Parrish of Talboltstowne On the west wth ye parrish of Moone On the North wth ye Parish of Uske and on the south wth ye parrish of Castle Dermott

# Parrish of Timolin

Name of the Proprietor & his qualificacon	Name of the towne and lands	Number of Acres by Estimate of the Country	Land Profita & ye quan of it	ble ntitie	Lan unprofi and was	table 1	Vallue of the said lands as they were let or worth to be let in the yeare 1640.
Christopher Archbould of Timolin Irish Papist	Timolin	A. R. P. 519 : 00 : 00	Arrable Meadow Pasture	A. 400 031 080	Bogg	A. 08	<i>li s. d.</i> 120 : 00 : 00
The said Christoph <sup>‡</sup> Archbould	Porterseize	178 : 00 : 00	Arrable Meadow Pasture	130 008 030	Bogg	10	10 : 00 : 00
Totall of the aforesaid Land is	}	Grosse number A. R. P. 697 : 00 : 00		And prof A. R. 579 : oc	P.	А	d unprofitable R. P. 8 : 00 : 00

Timolin aforesaid meareth on the East with the lands of Rathtowle in the Barrony of Talbotstowne on ye West wth ye lands of Ballicomon On the North with ye lands of Ballytowre And on the South wth ye lands of Moone. There is upon the aforesaid lands of Timolin one castle two Mills

There is also upon ye said Lands one Quarry of Stone.

#### PARISH OF TIMOLIN

Porterseize aforesaid meareth on the east with the lands of Bellanure in the County of Wicklow On the West with the lands of Ballitowre On the North with ye Lands<sup>2</sup> And on the South with the lands of Timolin

Name of the Proprietor and his Qualificacon	Name of the towne and lands	Numbr of Acres by Estimate of ye Country	Land profitable & ye quantitie of it	re quantitie unprofitable and	
Phillip ffitz Gerrald of Allon Esqr. Irish Papist	Ballytowre	A. R. P. 380 : 00 : 00	Arrable 300 Meadow 020 Pasture 040	Bogg	A. <i>li s. d.</i> 20 120 : 00 : 00
Totall of the afore of Timolin is	esaid Parish }	Gross Number A. R. P. 1077 : 00 : 00	Lands Pro A. R. 1039 : oc	. P.	Land unprofitable A. R. P. 38 : 00 : 00

Ballitowre aforesaid Meareth on the east wth ye lands of Porterseize on the west with ye lands of Narraghmore On the North with ye lands of Crookestowne And on the South wth ye lands of Timolin

There is one ruinous Castle upon ye aforesaid lands of Ballytowre

To whom the Tythes of the aforesaid Parrish of Timolin belonged in the yeare 1640 with the yearly value of the same as they were then let or worth to be let cannot be found out by reason that most of the inhabitants of the aforesd. Barrony of Narragh & Reban web have knowen the same are either dead or transplanted into Connought

1 Page 24 blank in text

<sup>2</sup> Quaere, Crookestowne

96

(25)1

(26)

THE PARRISH OF USKE meareth on the East with ye Parrish of Dunlavan on the west with the Parrish of Davidstowne On the North wth ye Parrish of Killcullen And on the South with ye Parrish of Timolin

# Parrish of Uske

Name of the Proprietor and his qualificacon	Name of the Towne and Iands	Number of acres by estimate of ye Country	Land profitable and the quantitie of it	Land unprofitable and wast	Vallue of ye said lands as they were let or worth to be let in ye yeare 1640.
Sr James Carroll Knt. Protestant	Uske	A. R. P. 310 : 00 : 00	Arrable 260 Meadow 010	A. Bogg 40	<i>li s. d.</i> 40 : 00 ; 00
The said Sr. James Carroll	Brewall	062 00 00	Arrable – 60 Meadow – 02		15 00 00
Totall of the a Lands is	foresaid	Grosse Numbr. A. R. P. 372 00 00	Land profi A. R. 332 00		d unprofitable R.P. o oo oo

Uske aforesaid meareth on the East with ye lands of Kilgonne on the West with ye. lands of Blackrath On the north with ye lands of Ballymount And on the South with ye lands of Killenan

#### PARRISH OF USKE

Brewall aforesaid meareth on ye East with the Lands of Dunlonan on the West with ye lands of Blackrath on the North with ye lands of Uske and on the South with ye lands of Cobbinstowne

Name of the Proprietor & Name of towne ar his qualificacon lands		Number of Acres by Estimate of the Country .		Land profitable and the quantiti of it		Land unprofitable and wast		ble	Vallue of the said lands as they were let or worth to be let in ye yeare 1640			
James Weisly Irish Papist	Ballimount	A. 100	R. 00	P. 00	Arrable	А. 80			20	<i>li</i> 10	<i>s</i> . 00	<i>d</i> . 00
Totall of ye afore	esaid ]	Grosse	num	ber	La	nd pro			Land	l unpro	ofitabl	e
Parrish of Usk is	3	A. 472 :	R. 00 :		A 41	. R. 2 00		and	A. 60		P. 00	

Ballymount aforesaid meareth on the East with the lands of Uske on the west with ye lands of Blackrath on the North with the lands of Kilgonne And on the South with the lands of Brewall

To whom the Tythes of the aforesaid Parrish of Uske belonged in the years 1640 wth ye yearely value of the same as they were then let or worth to be let cannot be found out by reason that most of the Inhabitants of the aforesd. Barrony of Narragh & Reban wch have knowen the same are either dead or transplanted into Connought.

(28)

97

(27)

----

G

THE PARRISH OF DAVIDSTOWNE meareth on the East with the Parrish of Killcullen on the west w<sup>th</sup> the Parrish of Narraghmore on the North wth ye Parish of Ballysonnon And on the South with the Parrish of Timolin

# Parrish of Davidstowne

Name of the Proprietor & his qualificacon	Name of the Towne & lands		er of estimation of ye ountry	ite	& the qua	Land Land profitable the quantitie of it wast		Vallue of the said lands as they were let or worth to bo let in ye yeare 1640
Morice Eustace of Castle martin Irish Papist	Listowne	A. 200	R. 00	P. 00	Arable Meadow Pasture	A. 80 40 40	Bogg 40	<i>li s. d.</i> 20 : 00 :-00

Listowne aforesaid meareth on the east with the lands of Ballymount on the West with the Lands of Rasillagh On ye North wth ye lands of Blackhall And on the South with the lands of Narraghmore

Sr Robert Dixon Knt. Protestant	Calverstowne	760 : 00 : 00	Arable Meadow Pasture	300 060 200	Bogg	200	100 : 00 : 00
		1					

#### PARRISH OF DAVIDSTOWNE

(30)

Calverstowne aforesaid meareth on the East with ye lands of Kilgoone On the West with the Lands of Blackhall on the North with ye lands of Mooretowne And on the South with ye lands of Ballymount

There is one Castle and two mills upon the aforesaid lands of Calverstowne

There is also upon the sail lands of Culverstowne one Quarry of Stone.

Name of the Proprietor & his qualificacon	Name of the towne & lands	Number of Acres by estimate of ye country	Land Lands profitable unprofitable & the quantitie and of it wast		Vallue of the said lands as they were let or worth to be let in ye yeare 1640
Thomas Eustace Protestant	Colbinstowne	A. R. P. 72 : 00 : 00	Arrable 60 Meadow 12		<i>li s. d.</i> 28 : 00 : 00

Colbinstowne aforesaid meareth on the east with the lands of Uske on the West with ye Lands of Inchiquire On the North with the lands of Blackrath And on the South with the River Greece

There is one Castle upon the aforesaid lands of Colbinstowne

There is also upon the said lands one Quarry of Stone

(29)

## PARISH OF DAVIDSTOWNE

	*	PARRISH OF	DAVIDSTO	WNE			-		(31)
Name of the Proprietor & his qualificacon	Name of the Towne and lands	Number of Acres by Estimate of the Country	Land profitable the quar of it	e and ntitie	La unproi & w	fitable	sa as th or wo	rth to	
Garrett Wesley Irish Papist	Blackhall	A. R. P. 500 : 00 : 00	Arrable Meadow Pasture	A. 320 040 100	Bogg	л. 40	<i>li</i> 80	s. 00	<i>d.</i> 00
Totall of the afor Patrish of Davidst is		Grosse Number A. R. P. 1535 : 00 : 00	1	and profi A. R. 252 : 00	P.		d unpro		le

Blackhall aforesaid meareth on the East with the lands of Calverstowne, on the West with ye lands of Killrush On the North with ye lands of Ballysonnan And on the South with ye Great Bogg of Lilstowne

There is upon the lands of Blackhall aforesaid one Castle and one Mill

To whome the Tythes of the aforesaid Parrish of Davidstowne belonged in the yeare 1640 with the yearely value of the same as they were then let or worth to be let cannot be found out by reason that most of the Inhabitants of the aforesaid Barrony of Narragh and Reban with have knowen the same are either dead or transplanted into Connought.

## JA PEISLEY

## SA: NICHOLS

## HEN MAKEPEACE

		1	(32)
TIMBERWOOD in the aforesaid Barrony of Narragh and Reban viz <sup>t</sup> Upon the lands of Castle Reban there is twelve acres with timber vallued to be worth twelve	li	5.	d
pounds Upon the lands of Clowne there is two hundred Acres with timb <sup>†</sup> wch is vallued to be worth	12	00	o d
one hunded pounds	100	00	0

99

## INDEX

## INDEX OF IRISH PAPIST PROPRIETORS

А.	Page	ff.	Page	w.	Page
Christopher Ars-bould Christopher Ars-bould [Archbold] B. C. D.	23 25	William ffitzGerrald James ffitzGerrald Phillip ffitzGerrald		Nycholas Wolie Nycholas Wolie Nycholas Wolfe James Weisley Nycholas Wolfe	II I2 I3 20 22
E. Richard Eustace Morrice Eustace	20 29	G. H. I. K. I., M. N. O. P. Q, R. S. T. U.		James Weisley Gerrald Weisley X. Y. Z.	28 31

## INDEX OF ENGLISH PROTESTANT PROPRIETORS

A. B.	Page	ff. Page	N. 0.	Page
C. Sr. James Carroll	29	George ffitzGerrald Earle of Kildare 04 the sd Earle of Kildare 07 the sd. Earle of Kildare 13 the said Earle of Kildare 14 the said Earle of Kildare 19	P. John Pilsworth Q. R.	. 10
		. G. H. I.	S.	
D.		К.		. 03
Sr Robert Dixon	. 29	[Kildare, earl of ; see Fitzgerald]	Sr Arthur Savage ffrancis Savage ffrancis Savage	
Е.		Sr Robert King 05 Edmond Keating 18	T. U.	
Lord of Ely	·· 15 ·· 16	L.	W.	
Lord of Ely Lord of Ely Thomas Eustace	··· 17 ·· 23	M.	Thomas Weldon .	. 07
Thomas Eustace	** 30	Sr Robert Merredith [9]	X. Y. Z.	

100

## INDEX

## INDEX OF TOWNES NAMES.

			Page	G.		Page	g.	Page
А.				G.			8.	
1111			07	Garryhamlett		03	1	
Athy	••		13	Old Grange		17	R.	
Ardscoll	• •	**	21	Greenegarden		19		
Ardnecrosse		••	A1	Glashely		19	Rosbrann	04
				Gradiery	••	19	Rathstuart	05
							Old Rahin	07
B.				H.			Russelstowne	07
							Old Rahin	14
Bracanogh			03				Rasillagh	16
Balliroan			03	I.				
Beart			10					
Boulebeg			15	Inchouentry	2.2	07		
Blackrath			20	Inchiquire		20	S.	
Ballnebarny			22	- include in the second s				
Ballitoury			26				Shean	03
Brewall			27	N,			St. John Hospitall	05
Ballimount			28				[St. Dominicks]	[07]
Blackhall	3. A. A.		31	Kilcroe		04	Srowland .	II
Diackinan			3*	Kilcroe [? Kilcore]		04	Skerris .	20
				Kilcolman		11	Sprotstowne	23
				Kilmede		22		
×								
	c.			L.			Τ.	
Castlereban	• •		03	Lynanesgarden		17	Tulloghory	07
Cardenstowne			03	Lilstowne [? Listowne]		29	Terrillstowne	11
Churchstowne		+ +	03			6	Timolin	. 25
Courtstowne			03	1				
Castlemichaell	••		04	М.				
Crookestowne			23				U.	
Calverstowne	• •	• •	29	Miltowne		03	U.	
Colbinstowne			30	Motestowne		03	Uske	
			nr.	Moyle Abby		23	Uske	27
D				N.			W.	
D.	80. I							
St. Dominicks			07	Newtowne		10	Woodstock	04
St. Dominicks			07	Narraghmore		r8		#
							x.	
				0.			A.	
E								
	· •			Ould Court		12		
				[Old Rahin	7	, 14]	¥.	
							37	
				P.			Youngstowne	22 1
ff								
				Preswellstowne		07		
fontstowne		140	03	Porterseize		25	Z.	
	1952	100	5	· · · · · · · · · · · · · · · · · · ·		-	2	

<sup>1</sup> Quaere, p. 21.

## INDEX

# INDEX OF OBSERVACONS.

А.	Page	D. E. ff.	Page	0 P. Q	Page
In Athy two Castles three Mills	08	G.		R.	
one Bridg & one Weare		In Greenegarden one Castle In Glashely	19 19	In Rasillagh one castle	16
	100	one Castle			
B. In Beart	10			S.	
One castle & one weare		H.		In St Johns Hospitall one stone house two	06
In Boulebeg	16			& two weares	unis
one Castle In Ballinetreecossan	16	I.		In Srowland one castle	12
one Castle In Blackrath	-	In Inchiquire	21	In Skerris one castle	21
One castle & one quarry of stone	20	one Castle & one Mill			
In Ballytoure One Castle	26	К.	]	т.	
In Blackhall one Castle & One mill	31	In Kilcolman one mill & one weare	12	In Timolin one castle two mills one quarry	å. 25 å
		L.			
С.				U.	
In Castlereban One Castle one quarry &	оз	М.			
two weares		In Milltowne	03	W.	
In Cloune One Castle & five weares	f 03	two Mills		In Woodstock two Castles	04
In Calverstowne One Castle two Mills & one Quarry	30	N.	-	one mault house & on	e quarry
In Colbingstowne One Castle & one Quarry	30	In Narraghmore one Castle	18	X. Y. Z.	

A true copy, JAMES MILLS D.K.R.

17 - 12 - '01

# COUNTY OF KILDARE Barrony of KILKAE and MOONE

Parrishes in the said barrony'

CASTLEDERMOTT	03
DONMONACKE 2	09
TANKARDSTOWNE 3	13
St MICHAELS 4	15
NICHOLSTOWNE 5	17
GRANY	19
KILLELAN	.21
MOONE 6	25
KILKEA	29
NARRAGHMORE 7	31
BELAN	33
KINNEAGH 8	35
GRANGROSNELUAN 9	37
DOLARDSTOWNE 10	39

<sup>1</sup>The Topographical Index (Census of Ireland, 1901) returns within this barony the parishes of (1) Ardree (2) Ballaghmoon and (3) Painestown (part). With regard to (1) the denomination of "Ardry" is included, by the present text, in the parish of "Tankardstowne" and similarly as to (2) the denomination of "Bellaghmoone" is returned within the parish of "Donmonacke" (Dunmanoge). As regards (3) the part parish of Painestown (remainder in the barony of Carlow, co. Carlow) consists of the townland of "Jerusalem" which is bounded on the N. and E. by townlands in the parish of Dunmanoge and on the S. and W. by the counties of Carlow and Leix respectively.

\* Present Dunmanoge.

<sup>3</sup> Cf., Book of Survey and Distribution for Queen's co. (p 109)—barony of Ballyadams—for another section of this parish; the *Top. Index*, cited, returns within the barony of Narragh and Reban East, parish of Tankardstown, the townland of Ballycullane.

<sup>4</sup> Remainder in barony of Narragh and Reban.

<sup>5</sup> Cf., modern parish of Tankardstown.


<sup>6</sup> Remainder in modern barony of Narragh and Reban E; see Civil Survey text, Narragh and Reban, parish of Kilberry, lands of "Ardscoll"; see, also, Book of Survey and Distribution, barony of Ophaly, (p. 54) for another section of Moone parish.

<sup>7</sup> Remainder in barony of Narragh and Reban.

<sup>8</sup> Remainder in barony of Rathvilly, co. Carlow.

<sup>9</sup> Present Grangerosnolvan.

1º Cf., present parish of Tankardstown.



THE SURVEY OR ESTIMATE of the Barrony of Kilk[a]e and Moone taken by us whose names are heareafter subscribed by vertue of a Comission from the Right Honoble the Lord Deputy and Councell bearing date the xxth of September 1654.

#### Meares of the Barrony

The said Barrony of Kilkae and Moone meareth on the East with the County of Wiaklow, on the West with the Queenes Countye, the River called the Barrow, seperating, On the North with the Barrony Narra and Reban; And on the South win the Countie of Catterlagh (vizt.) Ardry meareth win the River Barrow on the West, mearing on the East win the Lands of Brea and the Lands Birton : mearing on the North with the Parrish of St. Michaells in the Barrony of Narra and Reban ; and on the South wth the Lands Grangemillon : The aforesaid Barrony meareth Eastward from the Lands of Ardry to the Lands of Brea from thence to the Lands of Birton ; from thence North East to the Lands of Mallaghmast ; from thence South East to the Lands of Moone and the Lands of Timolin from thence Easterly wth. the Countye of Wicklow; from thence South East to the lands of Collins from thence East to the Lands of Cargin ; from thence South East wth. the County of Catterlagh; and from thence to the lands of Grany; on the South the aforesaid Barrony of Kilkae and Moone meareth from the Lands of Grany; to the Lands of Ballecollan; from thence to the Lands of Ballinebarny South East, from thence to the Lands of Gurtin Vacan Northwest ; from thence West to the Lands of Belaghmoon ; from thence West to the Lands of Crookett from thence West to the River Barrow from thence West wth. the Queenes County ; from thence North to the Lands of a Maygany; from thence North to the Lands of Leuedstowne, from thence North to the Lands of Grangemillon ; from thence North to the Lands of Ardry aforesaid; and from thence South to the River Barrow.

#### Soyle

The Soyle of the aforesaid Barrony of Kilkae

and Moone is generally good for all manner of Corne and Cattle.

#### Rivers

he other River Lirre : The River Greece ariseing meteth the River Barrow on the West side. in the North East side of the Barrony runneth

There are two Smalle Rivers pointing or run-ning through the aforesaid Barrony of Kilkae and West; The River Lirre ariseth in the East side of Moone; The one is called the River Greece; and the Barrony; and runneth allsoe through; and

#### Foards

There are allsoe in the aforesaid Barrony of Barrony into the Queenes County the names of Kilkae and Moone Fower Foards or passes of con- wch. said Foards are as followe (vizt) the Foard sequence being in the River Barrow; on the west of Ardry: the Foard of Moygany The Foard of side of the said Barrony and leading from the said Tankerstowne, and the Foard of Shrewell

(2)

(I)

THE PARRISH OF CASTLEDERMOTT meareth on the East wth. the Parrish of Grany on the West on the wth. ye Parrish of Denmonack On the North wth. the Parrish of Kilkae; and on the South wth. the County of Catterlagh

# Parrish of Castlede[r]mott

Names of the Proprietour and his Quallificacon	Name of the Townes and Lands	Number of Acres by Estimate of the Country	Land profitable and the quantity of itt	Land unprofitable and waste	Value of the Lands as they weere lett or worth to be lett in the Yeare 164[0]
George FitzGerald Earle of Kildare Protestant	Castledermott together with Ballidavid Finoge and Knockneiry parcells of Castledermott in Extent or Country meysure 160 Acres	A. R. P. 1000 - 00 - 00	Arable 725 Meadow 005 Pasture A. Comon 140	A. Shrubbywood oбo	£ s. d. 120 - 00 - 00
John Wailish Protestant	The Moore of Castledermott in Extent tenn Acres	A. R. P. 0056 00 00	Arable 50 Meadow 02 Pasture Com : 04		£ s. d. 010 - 00 - 00
The abovesaid Earle of Kildare Protestant	Hallaheise wth. wth. Dunfinne a Hamlett thereof in Extent 30 Ac[r]es	A. R. P. 0200 - 00 - 00	Arable 150 Pasture – 040	Ac[r]es Shrubbywood oro	030 - 00 - 00
The sd. Earle of Kildare	Balleburne in Extent 20 Acres	0120 - 00 - 00	Areable – 100 Pasture – 020		020 - 00 - 00

PARRISH OF CASTLEDERMOTT

(4)

Castledermott aforesaid wth. Hamletts Meare on the East wth. the Mannour of Grany On the West wth. the lands of Castlerow; On the North wth. the Lands of Kilkea. And on the South wth, the Lands of Ballecollan and Promplestowne

There is one Stone House upon the aforesaid Lands of Castledermott belonging to Christopher Arsbould of Timolin Irish Papist

There is upon the Moore of Castledermott one Castle wch. is valued to be worth Five pounds

There Runneth one River through the aforesaid Lands of Castledermott

(3)

The Tythe of the aforesaid Hamletts of Ballidavid and Finoge belonged in the yeare 1640 unto Sr. Andrew Aylmer of Donodae Knight Irish Papist and to be Sett in the said yeare was worth Fourty shillings per Añn

Hallaheise with the Hamlett called Dunnfine aforesaid Meareth on the East with the Lands of Castledermott; on the West with the Lands of Castlerow; on the North with the Lands of Kilkea; And on the South with the Lands of Promplestowne

Balleberne aforesaid meareth on the East wth, the Lands of Balliheade; On the West wth, the Lands of Gustin Vacan; on the north wth, the Lands of Promplestowne; and on the South wth, the Lands of Ballineborny

There is one Castle upon the said Lands of Ballineborng wch. is valued to be worth six poundes sterling

	1	PARRISH OF	(5)		
Name of ye Proprietor <sup>®</sup> & his Qallificacon	Name of the Towne and Lands	Number of Acres by Estimate of the Country	Land profitable and the Quantity of itt	Lands unprofitable and Waste	Value of the said as they weere lett or worth to be lett in the yeare 1640
Christopher Arsboulde of Timolin Irish Papist	S <sup>e</sup> Johns wth. Skeyghnegona Hamlett thereof in Extent 35 Acres	A. R. P. 282 - 00 - 00	Arable 200 Meadowe 012 Pasture Com 070		£ s. d. 40 - 00 - 00
The said Christopher Arsboulde.	Gurtin Vacon in Extent 5 Ac <sup>es</sup>	A. R. P. 073 - 00 - 00	Arable – 60 Meadow – 03 Pasture – 10		f: s. d. 15 - 00 - 00.

Totall of the aforesaid Lands A. R. P. 355 - 00 - 00

St. Johns and Skeyghnegon aforesaid meare on the East wth. the Lands of Bellevase on the West wth. the Lands of Kilkea ; on the North wth. the Lands of Kilkea allsoe And on the South wth. the Lands of Castledermott

There is one Castle upon the aforesaid Lands of St. Johns which is valued to be worth Five pounds Sterl.

Gurtin Vacan aforesaid Meareth on the East and South wth. the Lands of Bellaghmoone On the North wth. the Lands of Promplestowne, and on the West wth. the Lands Belaghmoone aforesaid

There is one broken Castle upon the aforesaid Lands of Gurtin Vacan

PARRISH OF CASTLEDERMOTT.						
Name of the Proprietour and his Qallificacon	Name of the Towne and Lands	Number of Acres by Estimate of the Country	Land profitable and the quantity of itt	Land unprofitable and waste	Value of the said Lands as they weere lett or worth to be lett in the yeare 1640	
James Fits- Gerard of Lockagh Irish Papist	Hoberstowne In Extent 35 Acres	A. R. P. 222 - 00 - 00	Arable – 160 Meadow – 002 Pasture Co– 040	A. Red Bogg – 20	£. s. d. 40 - 00 - 00	
The same Fitz Gerald	Ballevas in Extent 30 Acres	A. R. P. 246 - 00 - 00	Arable – 150 Meadow 006 Pasture 060	A. Red Bogg 30	30 - 00 - 00	

## BARONY OF KILKAE AND MOONE

The said James Fitz Gerrald	Rathsquilbin in Extent 7 Acres	035 - 00 - 00		015 020	 10 - 00 - 00
Totall of the afor of Hoberstowne Ba Rathsquilbin is		Grose number A. R. P. 503 - 00 - 00	Δ.	l profitabl R. P. - 00 - 00	Land unprofitable A. R. P. 50 - 00 - 00

Hobberstowne, Ballevase and Rathsquilbin aforesaid meare on the East wth. the Lands of Corballis ; on the West wth. the Lands of Kilkea and the Lands of Castledermott On the North wth. the Lands of Belon ; and the Lands of Boulton; And on the South wth. the Lands of Castledermott

There is one unrooufed Castle upon the aforesaid Lands of Hobberstowne wch. is valued to be worth eight poundes sterl.

	. (7)				
Name of the Proprietour and his Qallifi cacon	Name of the Towne and Lands	Number of acres by Estimate of the Country	Land profitable and quantity of itt	Land unprofitable and waiste	Value of the said Lands as they weere lett or worth to be lett in the yeare 1640
Nicholas Wale Protestant	Promplestowne wth. Johnstowne an Hamlett thereof in Extent 40 Acres	A. R. P. 376 - 00 - 00	Arable 300 Pasture – 060 Meadow – 012	A. Shrubbywood oo4	<b>f.</b> s. d. <b>1</b> 00 - 00 - 00

Promplestowne and Johnstowne aforesaid meare on the East wth. the Lands of Castledermott on the West wth. the Lands of Crockett On the North wth. the Lands of Kilkea And on the South wth. the Lands of Belleborne and the Lands of Gurtin vacan There hath beene Tow Millnes upon the aforesaid Lands of Promplestowne butt they are nowe ruined and noething left of them.

There runneth one River through the aforesaid Lands wherein there is one Weare.

		PARRISH OF	CASTLEDERMOTT		(8)
Totall of the afor parrish of Castled		2587 - 00 - 00	2455 - 00		132 - 00 - 00
Totall of the af of Balleheade and I		Grosse number A. R. P. 153 - 00 - 00	Land pr A. R. 151 - 00	Р.	Land unprofitable A. R. P. 02 - 00 - 00
The said Luke Wale	Ballenebarny in Extent 5 Acres	028 - 00 - 00	Arable – 25 Pasture – 03		10 - 00 - 00
Luke Walle of Bellenekill Irish Papist	Balleheade in Extent 15 Acres	A, R. P. 125 - 00 - 00	Arable – 100 Meadowe – 003 Pasture – 020	Red Bogg -	$\begin{array}{c ccccccccccccccccccccccccccccccccccc$

#### PARRISH OF CASTLEDERMOTT.

Balliheade and Ballenebarny aforesaid Meare on the East wth. the Lands of Belleconon and the County of Catterlagh on the West wth. the Lands of Bellamony On the North wth. the Lands of Belleberne and on the South wth. the lands of Bellaghmony.

The Tythes of the aforesaid Parrishe Castledermott belonged in the years 1640 unto the Bishop of Kildare : And to be lett in the said yeare weere worth one hundred poundes per ann.

THE PARRISHE OF DUNMANACK meareth on the East wth. the Parrish of Castledermott On the West wth. the Queenes County : on the North wth. the parrish of Dolardstowne and the lands of Kilkea, and on the South wth. the County of Catterlagh.

Name of the Proprietour and his Qallificacon	Name of the Towne and Lands	Number of acres by Estimate of the Country	Land profitable and the quantity of itt	Land unprofitable and Waste	Value of the said Lands as they weere lett or worth to be lett 1640
George Fitz Georald Earle of Kildare Protestant	Castlerow wth. Herbedas and the one moyety of Maygany in Extent 50 Acres	A. R. P. 743 - 00 - 00	Arable – 600 Meadow – 020 Pasture – 100	A. Shrubbywood 15 Red Bogg of	<b>£</b> . s. d. 40 - 00 - 00
The said Earle of Kildare	Crookett wth. Gurtin par ell thereof in Extent 35 Acres	185 - 0 00 0 -	Arable – 120 Meadow – 010 Pasture – 040	Shrubby } - oro wood } Red Bogg 005	35 - 0 - 00
The aforesaid George Fitz Gerrald Earle of Kildare	Bellaghmoone in Extent 60 Acres	1030 - 00 - 00	Arrabl: - 700 Meadow - 015 Pasture - 280	Shrubbywood 30 Red Bogg 05	160 - 00 - 00
The aforesaid Earle of Kildare	The one Moyety of Leudestown in extent 15 Acres	200 - 00 - 00	Arable – 185 Meadow – 005 Pasture – 010		030 - 00 - 00
Totall of the afore: Land is	}	Grosse Number A. R. P. 2158 - 00 - 00	Land profi A. R. 2087 – 00	P. A.	ofitable Land R. P. - 00 - 00

# Parrish of Denmonack

PARRISHE OF DONMACK

(10)

Castlerow: Hebedas, and the Moyetye of Moygany aforesaid meare on the East wth. the Lands of Promplestowne; on the West wth. the other Moyetie of the Lands of Moygany; The Lands of Becanstowne. And the Lands of Leuedstowne; on the North wth. the Lands of Kilkea; and on the South wth. the Lands of Crookett.

There is one Castle and one Stoone Howse upon the aforesaid Lands of Castlerow wch. are valued to be worth One Hundred pounds Sterl.

There is allose one Tucke Mylne upon the Lands of Castlerowe wch. is valued to be worth Twenty shillings per Ann.

There runneth one River through the aforesaid Lands of Castlerowe wherein there is one Weare

109

(9)

Crookitt and Guirtin aforesaid Meare on the East wth. the Lands of Johnstowne On the West wth. the Lands of Castlerowe, on the north wth. the Lands of Castlerowe allsoe And on the South wth. the Lands of Bellamoone.

There runneth one River through the aforesaid Lands of Crookett wherein there is one Weare

Bellaghmoone aforesaid meareth on the East with the Lands of Promplestowne And the Lands of Gurtin vacan, On the West with the Lands of Doganstowne and Painstowne in the of Catterlagh; on the North with the Lands of Crookett and on the South with the Lands of Painstowne.

There is one Castle upon the aforesaid Lands of Belaghmoone wch. is valued to be worth Fifteene pounds

There is allose one Mill upon the said Lands of Belaghmoone wch. is nowe Sett att the yearely Rent of Tenn pounds.

There runneth one River through the said Lands of Belaghmoone.

Levedstowne aforesaid meareth on the East with the Lands of Becanstowne and the Lands of Moygany. On the West with the River Barrow, on the North with the Lands of Delasdstowne; and on the South with the Lands of Castlerow.

There is one ruined Castle upon the Lands of Levedstowne wch. is valued to be worth fourty shillings Sterg

#### PARRISH OF DONMONACK

(II)

Name of the Proprietour & his Qallificacon	Name of the Towne and Lands	Number of Acres by Estimate of the Country	Land profitable and the quantity of itt	Land unprofitable and Waste	Value of said Lands as they were lett or worth to be lett in the yeare 1640
Sr. Morice Eustace Knight Protestant	Donmonack in Extent 4 Acress	A. R. P. 019 - 00 - 00	Arable – 16 Meadowe – 01	A. Red Bogg - oz	£. s. d. 03 - 00 - 00

Donmonack aforesaid meareth East West North and South wth. the Lands of Crookett

Sr. Andrew Aylmer of Donedae Knight Irish papist	The one Moyetie of Moygany in Extent 7 Acres	A. R. P. • 55 - 00 - 00	Arable Meadow Pasture	111	A. 43 05 05	Red Bogg	-	A. 02	£. 12 -	s. 00	d - 0
---	--	----------------------------	-----------------------------	-----	----------------------	----------	---	----------	------------	----------	----------

	Grosse number	Land profitable	Land unprofitable
Totall the aforesaid 1	A. R. P.	A. R. P.	A. R. P.
Parrish of Donmonack is f	2232 - 00 - 00	2157 - 00 - 00	and $75 - 00 - 00$

The aforesaid Lands of Moygany Meare East North and South with the Lands of Castlerowe, And on the West wth. the River Liffie

The one Moyety of the Tythes of the aforesaid Parrish of Denmonack belonged in the yeare 1640 unto Sr. Morice Eustace Knight Protestant And the other Moyetie unto the Deane and Chapter of Christ Church Dublin; The whole to be Sett in the yeare 1640 weere worth one Hundred pounds per Ann.

#### PARISH OF TANKARDSTOWNE

THAT PART OF THE PARRISH OF TANK-ARDSTOWNE wch. is in the Barony of Kilkae and Moone Meareth on the East wth. the Parrish of Dollardstowne; On the West wth. the Queenes County; On the North wth. the Parrish of St. Mychaells in the Barrony of Narragh and Reban; And on the South wth. the Parrish of Donmonack.

# Parrish of Tankardstowne

Name of the proprietour & his Qualificacon			owne & Lands Acres by and the quantity and Waster Estimate of the of itt		Value of the said Lands as they weere lett or worth to be lett in the yeare 1640
Walter Barrowes Protestant	Grangemillon in Extent 80 Acres	A. R. P. 400 - 00 - 00	Arable – 370 Meadowe – 010 Pasture – 020		<b>£</b> . s. <b>d</b> . 100 - 00 - 00

Grangemillon aforesaid meareth on the Easte wth. the Lands of Dardstowne; on the West wth. the River Barrowe; On the North wth. the Lands of Ardry; and on the South wth. the Lands of Levedstowne.

There is one Castle upon the aforesaid Lands of Grangemillon wch. is valued to be worth Two Hundred pounds.

There is allose one Mill upon the said Lands wch. is valued to be worth nyne pounds per Ann

There is one Weare in the River Barrowe mearing upon the aforesaid Lands of Grangemillon.

CLAIME

The above named Walter Barrowes claymeth the aforesaid Lands of Grangemillon as his Inheritance.

#### CHEIFE RENT

The Jury returne that there is a Ch efe Rent of Two shillings six pence p Ann payable unto Peirce Fitz Gerrald of Ballysonnan Irish Papist outt of the above Lands of Grangemillon.

PARRISH OF TANKARDSTOWNE

Number of Acres Lands unprofitable Value of the Name of the Name of the Lands profitable and the quantity of itt Proprietour & Towne & Lands by Estimate and wast said Lands as his Quallificacon of the Country they weere lett or worth to be lett in the yeare 1640

A Company and a second		1			and the second sec	
Peirce Fitz Gerrald of Ballysonnan Irish Papist	The one Moyetye of Ardry in Extent 20 Acres	125 - 00 - 00	Arable Meadow Pasture	- 115 - 0031 - 0061		<b>f</b> . s. d. 20 - 00 - 00

Ardry meareth on the East wth. the Lands of Brea, on the West wth. the River Barrow On the North wth. the Lands of St. Dominick in the Barrony of Narragh and Reban And on the South wth. the Lands Grangemillon.

(13) 1

(14)

### BARONY OF KILKAE AND MOONE

George Fitz Gerrald Earle of Kildare Protestant	The one Moyetie of Leuedstowne in Extent 15 Acres	A. R. P. 200 - 00 - 00	Arable Meadow Pasture	1.1.1	185 005 010	-		<b>\$.</b> s. d. 30 - 00 - 00
--	--	---------------------------	-----------------------------	-------	-------------------	---	--	----------------------------------

Totall of the aforesaid Lands in the Parrish of Tankardstowne is A.
725

Levedstowne meareth on the East wth. the Lands of Becanstowne and the Lands of Moygany On the West wth. the River Barrow; on the North wth. the Lands of Dolardstowne; and on the South wth. the Lands of Castlerow.

The Impropriacon of the Parrish Tankardstowne belonged in the years 1640 unto Thomas Hovenden of Balletehane in the Queenes County Irish Papist and to be Sett in the said years 1640 was worth Fourty pounds per Ann.

THAT PART OF THE PARRISH OF ST. MYCHAELLS wch. lyeth in the Barony of Kilkae and Moone meareth on the East wth, the Parrish of Dolardstowne; on the West wth, the Queenes County On the North wth, the other part of the said Parrish of St. Mychels And on the South wth, the Lands of Grangemillon (15)

# Parrish of St. Mychaels

Name of the Proprietour & his Quallificacon	Name of the Towne and Lands	Number of Acres by Estimate of the Country	Land profitable and the quantity of itt	Land unprofitable and wast.	Value of the said Lands as they weere Lett or worth to be lett in the yeare 1640
Peirce, Fitz Gerrald of Ballisonnan Irish Papist	Brea in Extent 30 Acres	A. R. P. 200 - 00 - 00	Arable – oбo Pasture – 140		The value of the Lands of Brea aforesd. is included in the value of Nycholstowne Land
The said Peirce Fittz Gerrald of Ballisonnan	The Moyetie of Ardry in Extent 20 Acres	A. R. P. 125 - 00 - 00	$\begin{array}{rrrr} Arable & - & 115\\ Meadow & - & 003\frac{1}{2}\\ Pasture & - & 006\frac{1}{2} \end{array}$		f. s. d. 20 - 00 - 00

Totall of the aforesaid Land A. R. P. in the Parrish of St. Mychaels is 325 - 00 00

There is one Brick house upon the aforesaid Lands of Brea wch. is valued to be worth three pounds p. Ann.

There is allose one Barne upon the sd. Lands of Brea wch. is valued to be worth Thirty pounds sterg.

The Tythes of the aforesaid Lands in the Parrish of St. Mychaells weere worth to be Lett in the yeare 1640 yearely Rent of <sup>3</sup>

NOTE-That Brea is Leased out unto Thomas Weldon Prestant, as appeareth in the next fol.

<sup>2</sup> Particulars of rent not given

112

## PARISH OF GRANY

NICHOLSTOWNE BEING A PARRISH of itt selfe meareth on the East wth. the Parrish of Grangrosnelvan; on the West wth. the Lands of Brea in the Parrish of St. Mychaels; and on the South wth, the Parrish of Dolardstowne.

# Parrish of Nicholstowne

Name of the proprietrs & his Qallificacon	Name of the Towne and Land	Number of Acres by Estimate of the Country	Lands profitable and the quantity of itt		Value of the said Lands as they weele lett or worth to be lett in the yeare 1640
Peirce Fitz- Gerrlad of Ballisonnin Irish Papist	Nicholstowne wth. Rathdrue percell thereof in Extent 45 Aores	A. R. P. 300 - 00 - 00	Arable – 280 Meadow – 020		£. s. d. 50 - 00 - 00 Included Brea

There are three Howses upon the aforesaid Lands of Nicholstowne wch. are valued to be worth fifteene pounds per Ann.

The Tythes of the aforesaid Lands of Nycholstowne weere valued to be worth Sixteene pounds per Ann, in the yeare 1640 butt to whome they belonged in the said yeare cannot be made knowne.

#### CLAIME.

Thomas Weldon Protestant Claimeth one Lease made by the aforesd. Peirce Fitz Gerrald of the Mannour of Nicholstowne and Breagh before menconed for many yeares yet unexpired, at the yearely Rent of fifty pounds.

THE PARRISH AND MANNO<sup>r</sup> OF GRANY meareth on the East with the County of Wicklow On the West with the Parrish of Castledermot On the North with. the Parrish of Killelan; And on the South with. the County of Catterlagh

# Parrish of Grany

Name of the Proprietour & his Quallificacon	:Name of the Towne and Lands	Number of Acres by Estimate of the Country	and the quantity and Wast t		Value of the said Lands as they weere lett or worth to be lett in the yeare 1640
George Fitz Gerrald Earle of Kildare Protestant	Grany wth. Coultowne Balle- broode Balleregan Black Foard Rathscech Knocksanath Knockrow Sraduffe Plunostowne Davidstowne & Ballygirtaly Hamletts of Grany in Extent 120 Acres	1864 00 00	Arable – 1500 Meadow – 0030 Pasture – 0300	Shrubbywood 30 Red Bogg 04	[£ s, d.] A. R. P. 200 - 00 - 00

<sup>1</sup> Page 16 blank in text

<sup>2</sup> Page 18 blank in text

113

(17) 1

(19) 2

There is Tow unroufed Castles upon the aforesaid Manno<sup>r</sup> of Grany wch. are valued to be worth fourty pounds sterg.

There is allose one Mill upon the aforesaid Lands of Grany wch. is now Sett at the yearely Rent of Twelve pounds sterg.

There Runneth one River through the aforesaid Mannour of Grany.

The Impropriacon of the aforesaid Mannour of Grany belonged in the yeare 1640 unto Sr. Andrew Aylmer of Donedae Knight Irish Papist and wast Lett in the said yeare for the yearely Rent of Fifty pounds

> THE PARRISH OF KILLELAN meareth on the East wth. the County of Wicklow; on the West wth. the Parrish of Moone And the Lands of Belan; On the North wth. the Parrish of Timolin, in the Barrony of Narragh and Reban; and on the South wth. the Parrish of Castledermott.

(21)1

# Parrish of Timolin [So. ? Killelan]

Name of the Proprietour & his Qallificacon	Name of the Towne and Lands	Number of acres by Estimate of the Country	Land profitable and the quantity of itt	Land unprofitable and wast	Value of the said Lands as they weere lett or worth to be lett in the yeare 1640
George Fitz Gerrold Earle of Kildare Protestant	Boulton Newton a Hamlett thereof in Extent 40 Acres	<b>A.</b> R. P. 390 - 00 - 00	Arrable – 300 Meadow – 010 Pasture – 080		£. s. d. 30 - 00 - 00
The said Earle of Kildare.	Marcelstowne wth. Aylemers- towne a hamlett thereof in Extent 20 Acres		Arable – 100 Meadow – 007 Pasture – 030		30 - 00 - 00

Totall of the aforesaid Lands is  $\begin{array}{c} A. & R. & P. \\ 527 - 00 - 00 \end{array}$ 

Boulton and Newton aforesaid meare on the East wth. the Lands of —— on the West wth. the Lands of Little Bealon; on the North wth. the Lands of Simonstowne And on the South wth. the Lands of Hoberstowne

There is two Castles upon the Lands of Boulton are valued to bee worth Fourty pounds Sterg.

Marcellstowne and Aylmerstowne aforesaid meare on the East wth. the Lands of Davidstowne on the Weswth. the Lands of Graingefore on the North wth. the Lands of Newtowne And on the South wth. the Lands o Narroghbegg

114

## PARISH OF KILLELAN

# Parrish of Killelan

Name of the Proprietour & his Quallificacon	Name of the Towne & Land	Number of Acrs by Estimate of the Country	Land profitable and the quantity of itt	Land unprofitable & Wast	Value of the said Lands as they were lett or worth to be lett in the 1640
Gerrad of Lackagh Irish papist	Narraghbegg wth. Ballinecargy & Tollonstowne Hamletts thereof in Extent 40 Acres	A. R. P. 322 - 00 - 00	Arable – 200 Meadow – 020 Pasture Comon – 080 Pasture Ro 012	A. Shrobbywood Io	£ s. d. 50 - 00 - 00

Narraghbegg and Tallonstowne aforesaid meare on the East with the Lnads of Corballis On the West on the Lands of Heberstowne On the North with the Lands of Marcelstowne And the Lands of Graingefore And on the South with the Lands of Grany And the Lands of Castledermott

There is one unroufed Castle upon the aforesaid Lands of Narraghbeg wch. is valued to be worth Twelve pounds sterling:

#### CHEIF RENT

The Jury Retourne that there is a Cheif Rent of Twenty nine shillings & six pence p An payable unto ye Earl of Kildare out of the aforesd. Lands of Narraghbegg, Ballinecargy and Tallonstowne

Thomas Ustace Morrice Ustace both of Moone Irish Papists and Joynt proprietours of	Simonstowne in Extent 15 Acres	A. R, P. 75 - 00 - 00	Arable Pasture	-	A. 60 15	-	-	-	<b>£</b> . s. d. 18 - 15 - 00
proprietours or									

Simonstowne aforesaid meareth on the East wth. the Lands of Killelon; on the West wth. the Lands of Moone and the Lands of Little Belan, on the North wth. the Lands of Moone, and on the South wth. the Lands of Boulton There is one Ruined Castle upon the said Lands of Simonstowne wch. is valued to be worth Twenty Shillings.

	PARRISH OF KILLELAN							
Name of the Proprieto <sup>‡</sup> & his Quallyficacon	Name of the Towne & Lands	Number of Acres by Estimat of the Country	Land profitable and the quantity of itt	Land unprofitable and wast	Value of the sd. Lands as they weere lett or worth to be lett in the yeare 1640			
Christopher Arsbould of Timolin Irish Papist	Collins together w <sup>tb</sup> Davidstowne Hughstowne Colrack Killelan Comminstowne Knockbrath and Bonack Berenemuahar Hamlett thereof in Extent 15 Acres	A. R. P. 925 - 00 - 00	Arable – 445 Meadow – 020 Pasture – 460		£ s. d. 120 - 00 - 00			

115

(22)

The said Christo Arsbould	Graingefore in Extent 5 Acres	<b>A</b> . <b>R</b> . <b>P</b> . 072 - 00 - 00	Arable – ofo meodowe – o12		<b>£</b> . s. d. 015 - 00 - 00
Total of the afore of Killelan is	said Parrish	Grosse Number A. R. P. 1921 - 00 - 00	Land profit A. R. 1911 - 00 -	P.	A. R. P. IO - OO - OO

Collins with the severall Hamletts thereunto belonging aforesaid meare, on the East with the Lands of Timorah in the County of Wicklow; On the West with the Lands of Bellenase; On the North with the Lands of Coolrack; and on the South with the Lands of Davidstowne.

Graingefore aforesaid meareth on the East wth, the Lands of Mercelstowne on the West wth, the Lands of Heberstowne, on the North wth, the Lands of Boulton and on the South wth, the Lands of Rathsquilbin

The Impropriacon of the aforesaid Parrish of Killelan belonged in the years 1640 unto Sr Andrew Aylmer of Donedae Knight Irish Papist and to be Sett in the said years was valued to be worth Eighty pounds p Ann.

(25)1

THE PARRISH OF MOONE meareth on the East whe. Parrish of Killelan On the West wth. the Barony of Narrah and Reban; And on the North wth. the Lands of Malloghmast; And the Barrony of Narragh and Reban; And on the South wth. the Parrish of Grangrosneluan.

# Parrish of Moone

Name of the Froprietour and his Quallificacon	Name of the Towne & Lands	Number of Acres by Estimate of the Country	Land profitable and the quantity of itt	Land unprofitable and Wast	Value of the said Lands as they weere Lett or to be lett in the yeare 1640
Thomas Eustace & Morris Eustacie both of Moone Irish Papists jointly Proplitors of	The Manno <sup>T</sup> of Moone in Extent 120 Acres	A. R. P. 1000 - 00 - 00	Arable – 700 Meadowe – 030 Pasture – 260	Red Boog – 10	£. s. d. 200 - 00 - 00

The aforesaid Mannou<sup>r</sup> of Moone meareth on the East wth. the Lands of Timolin in the Barrony of Narragh and Reban; On the West wth. the Lands of Little Birton On the North wth. the Lands of Mallaghmast; And on the South with the Lands of Greate Bealan and the Lands of Simonstowne.

There is two Castles upon the aforesaid Lands of Moone, the one of wch. is valued to be worth Fifteene pounds; And the other fourty pounds.

There is allose one Mill upon the said Lands of Moone; wch. is valued to be worth seaven pounds per Ann

There runneth one River through the aforesaid Land of Moone.

William Dixon Esquire Protestant; Claimeth a Lease of Ninetye and nyne yeares upon the one Moyetie of the aforesaid Mannour of Moone wch. belonged to Morrice Eustace aforesaid Graunted by Fine and divers Deedes produced before us bearing date in the yeares 1640 and 1641 made by James Eustace unto s<sup>d</sup> Robert Dixon Knight Father unto the aforesaid William.

#### PARISH OF MOONE

PARRISH OF MOONE

Name of the Proprietor & his Qallificacon	Name of the Towne & Lands	Number of Acres by Estimate of the Country	Land profitable and the quantity of itt		Value of the sd. Lands as they weer Lett or worth to be lett in the yeare 1640
George Fitz Gerrald Earle of Kildare Protestant	Greate Birton in Extent 60 Acres	A. R. P. 466 - 00 - 00	Arable – 400 Meadow – 020 Pasture – 040	A. Shrubbywood of	<b>£</b> . s. d. 60 − 00 − 00

Greate Birton aforesaid meareth on the East wth. the Lands of Little Birton on the West wth. the Lands of Inchouentry in the Barrony of Narragh and Reban On the North wth. the Lands of Ballemedrumny; And on the South wth. the Lands of Grangresneluan.

	Extent 20   126 - 00 - 0	2. Arrable – 200 Meadow – 006 Pasture – 020		<b>£</b> . s. d. 30 - 00 - 00
--	--------------------------	---	--	----------------------------------

Little Birton aforesaid meareth on the East wth. the Lands of Mallaghmast and the Lands of Moone; on the West wth. the Lands of Great Birton, on the North wth. the Lands of Molaghmast; and on the South wth. the Lands Grangrosneluan and on the Lands of Bealan

There is two Castles upon the aforesaid Lands of Little Birton the one of wch. is valued to be worth Eight pounds and the other fourteene pounds

#### PARRISH OF MOONE.

(27)

Name of the Proprietour & his Quallificacon	Name of the Towne & Lands	Number of Acres by Estimate of the Country	Land profitable and the quantity of itt	Land unprofitable and wast	Value of the said Lands as they weere Lett or worth to be lett in the yeare 1640
Christopher Arseboulde of Timolin Irish papist	Kilbecan in Extent 2 Acres and 1 Acre	A. R. P. 25 - 00 - 00	Arable – 25		£ . s. d. 06 - 05 - 00

	Grosse number	Land profitable	Land unprofitable
Totall of the aforesaid 1	A. R. P.	A. R. P.	A. R. P.
Parrish of Moone is f	1617 - 00 - 00	1601 - 00 - 00 And	1 16 - 00 - 00

Kilbecan aforesaid meareth on the East wth. the Lands of Cominstowne; and on the West wth. the Lands of Moone On the North wth. the Land of Timolin; and on the Sourh wth. the Lands of Simonstowne.

The Tythes of the aforesaid Parrish of Moone belonged in the years 1640 unto the Deane and Chapter of Kildare and to be lett in the said years weere worth one Hundred pounds per Ann.

(26)

THE PARRISH OF KILKEA meareth on the East with the Parrish of Bealan; on the West wth. the Parrish of Delardstowne; on the North wth. the the Parrish Grangrosneluan. And on the South with the Parrish of Castledermott.

# Parrish of Kilkea

Totall of the afores Parrish of Kilkea is	aid l	Grosse number A. R. P. 949 - 00 - 00	Land profi	P. A.	unprofitable R. P. - 00 - 00
Walter Pepperd of Kilkea Irish Papist	In Kilkea	007 - 00 - 00	Arable - 7		07 - 00 - 00
The said Earle of Kildare	Beaconstowne in Extent 20 Acres	Å. R. P. 202 – 00 – 00	Arable – 180 Meadow – 002 Pasture – 020		£. s. d. 060 - 00 - 00
George Fitz Gerrald Earle of Kildare Protestant	Kilkea together wth. Callon Ballelme Ballinemony and Kilcroe parcells thereof in Extent 120 Acres		Arable – 600 Meadow – 030 Pasture – 090	A. Shrubbywood 20	f. s. d. 150 - 00 - 00
Name of the proprietour & his Quallificacon	Name of the Towne & Lands	Number of Acres by Estimate of the Country	Land profitable and the quantity of itt	Land unprofitable and wast	Value of the said Lands as they weere Lett or worth to be lett in the yeare 1640

#### PARRISH OF KILKEA

(30)

Kilkea aforesaid together wth. the Hamletts thereunto belonging; Meare on the East wth. the Lands of Greate Bealan, And the Lands of Balleuase; on the West wth. the Lands of Delardstowne; And the Lands of Becanstowne; on the North wth. the Lands of Grangrosneluan; And on the South wth. the Lands of Castlerow; and the lands of Becanstowne.

There is one Castle upon the aforesaid Lands of Kilke wch. is valued to be worth one Hundred pounds sterl. There is allose one Corne Mill upon the aforesaid Lands of Kilkea wch. is now Sett att the yearely Rent of Eight pounds sterl.

There runneth one River through the aforesaid Lands of Kilkea

Beacanstowne aforesaid meareth on the East wth. the Lands of Catslerow and the Lands of Kilkea; On the West wth. the Lands of Leuerdstowne; on the North wth. the Lands of Kilkea; And on the South wth. the Lands of Levedstowne.

There is one Castle upon the aforesaid Lands of Beacanstowne wch. is valued to be worth fourty shillings.

There runneth one River through the aforesaid Lands of Becanstowne wherein is one Meare

The Tythes of Kilcroe aforesaid belonged in the years 1640 unto Christopher Arsboulde of Timolin Irish Papist and to be lett in the said years were worth Five pounds per Ann.

The Impropriacon of all the rest of the said Parrish of Kilkae belonged in the yeare 1640 unto Walter Peppard of Kilkae Irish Papist and weere Mortgaged before the Rebellion unto Sr. Robert Dixon Knight by Informacon of the Jury; And to be lett in the said yeare weere worth Thirty pounds per Ann.

(29) 1

THAT PART OF THE PARRISH OF NAR-RAGHMORE wch. lyeth in the Barrony of Kilkea and Moone meareth on the East wth. the Lands of Moone, on the West and North wth. the Barrony Narragh and Reban And on the South wth. the Parrish of Moone

# Parrish of Narrahmore

Name of the Proprietour and his Quallificacon	Name of the Towne and Lands	Number of Acres by Estimate of the Country	Land profitable and the quantity of itt	Land unprofitable and wast	Value of the said Lands as they were Lett or worth to be lett in the yeare 1640
George Fitz Gerrald Earle of Kildare Protestant	Bellendromny In Extent 15 Acres	A. R. P. 75 - 00 - 00	Arable – 60 Meadow – 03 Pasture – 12		$f_{.}$ s. d. 40 - 00 - 00

Bellendromny aforesaid meareth on the East wth. the Lands of Molaghmast; on the West wth. the Land of Ardscoll in the Barrony of Narragh and Reban: On the North wth. the Lands of Glashely in the said Barrony And on the South wth. the Lands of Greate Birton

William Fitz Gerrald of Little Birton Irish Papist	Molaghmast in Extent 50 Acres	A. R. P. 423 - 00 - 00	Arable Meadow Pasture	111	400 003 020	-		£. 60 -	s. d. 00 - 00
Nicholas Fitz Gerrald of Molaghmast Irish Papist	Molaghmast in Extent 10 Acres	086 - 00 - 00	Arable Meadow Pasture	1 1 1	80 01 05	-		20 -	00 - 00

#### PARRISH OF NARRAGHMORE

(32)

Totall of the aforesaid Land A. R. P.in the Parrish of Narraghmore is 584 - 00 - 00

Molughmost aforesaid meareth on the East with the Lands of Belaghtore in the Barrony of Narragh and Reban; on the West with the Lands of Little Birton And the Lands of Ballinedromny; On the North with the Lands of Narraghmore in the Barrony of Narragh and Reban; And on the South with the Lands of Moone.

There is one Castle upon the aforesaid Lands of Molaghmast wch. belonged unto the aforesaid William Fitz Gerrald and if valued to be worth three pounds.

119

(31)

THE PARRISH OF BELAN meareth on the East wth. the Parrish of Killelan; on the West wth. the Parrish of Grangrosneluan; On the North wth. the Parrish of Moone; And on the South wth. the Parrish of Kilkea.

# Parrishe of Belan

Name of the Proprietour and his Qualificacon	Name of the Towne and Lands	Number of Acres by Estimate of the Country	Land profitable and the quantity of itt		Value of the said Lands as they weere lett or worth to be lett in the yeare 1640
Thomas Fitz: Gerrald of Greate Belan Irish Papist	Greate Belan wth. the Pill A Hamlett thereof in Extent 40 Acres	A. R. P. 414 - 00 - 00	Arable – 300 Meadow – 040 Pasture – 074		£ s. d. 80 - 00 - 00
The said Tho: Fitz Gerrald	Little Belan in Extent 20 Acres	250 - 00 - 00	Arable – 200 Meadow – 020 Pasture – 030		20 - 00 - 00

Totall of the aforesaid Parrish A. R. P. of Belan is - - - 664 : 00 : 00

There is one Castle upon the aforesaid Lands of Great Belan wch. is valued to be worth Thirty pounds sterl.

There runneth one River through the said Lands wherein there is one Weare.

There is one unroufed Castle upon the aforesaid Lands of Little Belan wch. is valued to bee worth Five pounds.

There runneth one River through the said Lands allsoe.

#### PARRISH OF BELAN

(34)

The Impropriacon of the Parrish of Belan belongeth unto Sr. William Parsons Knight; and to be lett in the yeare 1640 was worth Twenty pounds per Ann: The Third part of the sd Impropriacon: was allwayes to serve the Cure.

(33)

## PARISH OF KINNEAGH

#### THAT PART OF THE PARRISH KINNEAGH

wch. lyeth in the Barrony of Kilkae and Moone; meareth on the North and East wth. the County of Wicklow; on the West wth. the Parrish Killelan; and the Parrish of Grany; And on the South wth. the County of Catterlagh

# Parrish of Kinneagh

Name of the Proprietour & his Quallificacon	Name of the Towne and Lands	Number of Acres by Estimate of the Country	Land profitable and the quantity of itt	Land unprofitable and wast	Value of the said Lands as they were lett or worth to be let in the yeare 1640	
Walter Eustace of Ballecollan Irish Papist	Ballecollan in Extent 30 Acres	A. R. P. 192 - 00 - 00	Arable – A. Meadow – 002 Pasture – 040		$\begin{array}{cccccccccccccccccccccccccccccccccccc$	

Ballecollan aforesaid meareth on the East with the County of Catterlagh on the West with the Lands of Castledermott And on the North with the Lands of Castledermott; And on the South with the Lands of Sroughboe in the County of Catterlagh.

There is one Castle upon the Lands of Ballecollan wch. is valued to be worth Five pounds.

George Fitz Gerrald Earle of Kildare Protestant	Corballis w <sup>th</sup> Tankerstowne A Hamlett thereof in Extent 28 Acres	A. R. P. 248 - 00 - 00	Arable Meadow Pasture	111	150 012 080	A. Red Bogg – 006	£. s. p. 80 - 00 - 00
The said Earle of Kildare	Cargen in Extent 20 Acres	210 - 00 - 00	Arable Meadow Pasture		100 016 080	Shrobbywood- 10 Red Bogg - 04	80 - 00 - 00

#### PARRISH OF KINNEGH

(36)

There is one Castle upon the aforesaid Lands of Corballis wch. is valued to be worth Five pounds Sterl

Corgan aforesaid meareth on the East wth. the Lands of Mallabane in the County of Wicklow on the West wth. the Lands of Corballis on the North wth. the Lands of Hughstowne, And on the South wth. the Lands Malbestowne in the aforesaid County of Catterlagh.

The Tythes of the Parrish of Kinneagh to be lett in the yeare 1640 weere worth fourty five pounds per Ann but to whome they belonged in the s<sup>d</sup> yeare wee cannot finde out, But are informed that two parts thereof belonged unto ye Bishop of Kildare, and the third part unto ye minister of the Parrish excepting the third part of the Tythe, of Cargen wch. belongs unto the Earle of Kildare, as wee are likewise informed.

121

(35)

THE TOWNE AND PARRISHE OF GRANG-ROSNELUAN; meareth; on the East wth' the Parrish of Belan; On the West. wth. the Parrish of Nycholstowne and the Lands of Dolardstowne. On the North wth. the parrish of Moone; And on the South wth. the parrish of Kilkea

# Parrish of Grangrosneluan

Name of the Proprietours & his Qallificacon	Name of the Towne & Lands	Number of Acres by Estimate of the Country	Land profitable and the quantity of itt	Land unprofitable and wast	Value of the sd. Lands as they were Lett or worth to be lett in the yeare 1640
George Fitz Gerald Earle of Kildare Protestant	Grangroslenuan in Extent 50 Acres	A. R. P. 454 - 00 - 00	Arable – 400 Meadow – 010 Pasture – 044		£. s. đ. 110 - 00 - 00
Nycholas White Irish Papist	In Grangros- nelluon	006 - 00 - 00	Arable – 006		003 - 00 - 00

The Impropriacon of the aforesaid Towne and parrish of Grangrosneluan belonged in the yeare 1640 unto S<sup>r</sup>. Nycholas White of Leixly Knight Irish Papist And to be lett in the said yeare was worth Twenty pounds per Ann.

> THE PARRISH OF DOLARDSTOWNE meareth on the East wth. the Parrish of Kilkea; On the West wth. the Parrish of Tankardstowne On the North wth. the Parrish of Nycholstowne And on the South wth. the Parrish of Donmonack

# Parrish of Dolardstowne

Name of the Proprietour & his Quallificacon	Name of the Towne and Lands	Number of Acres by Estimate of the Country	Land profitable and the quantity of itt	Land unprofitable and wast	Value of the said Lands as they were Lett or worth to be lett in the yeare 1640
George Fitz Gerrald Earle of Kildare Protestant	Dolardstowne in Extent 80 Acres	A. R. P. 540 - 00 - 00	A. Arable – 400 Meadow – 010 Pasture – 090	Red Bogg - 40	$ \begin{array}{c}  f \\  40 \\  40 \\  -00 \\  -00 \\  -00 \\  \end{array} $

There is one Mault house upon the aforesaid Lands of Dolardstowne wch. is valued to be worth Thirty pounds sterl.

The Tythes of the whole Parrish Dolardstowne weere worth to be lett in the yeare 1640 Thirty pounds per ann But to whome they belong wee cannot learne.

Dollardstowne aforesaid meareth on the East with the Lands of Kilkea; and the Lands of Grangrosneluan'; on the West with the Lands of Grangemallon; on the North with the Lands of Brea and the Lands of Nicholstowne; And on the South with the Lands of Leuedstowne.

<sup>1</sup> Page 38 blank in text.

JA: PEISLEY HEN: MAKEPEACE SA: NICHOLS

(39) 1

## INDEX OF IRISH PAPIST PROPRIETORS

A.	Walter Eustace	Page 35	N. O.	Page
Christopher Arsbould 05 Sr. Andrew Aylmer 11 Christopher Arsbould 23	F. James Fitz Gerrald	06	Р	
Christopher Arsbould 27	Peirce Fitz Gerrald Peirce Fitz Gerrald Peirce Fitz Gerrald	·· 14 ·· 15 ·· 17	Walter Peppard	. 29
B. C. D.	James Fitz Gerrald William Fitz Gerrald Bryan Fitz Gerrald	··· 22 ··· 26 ··· 26	Q. R. S. T. U.	
E.	William Fitz Gerrald Nicholas Fitz Gerrald	·· 31 ·· 31	w.	
Thomas Eustace22Morrice Eustace22Thomas Eustace25	Thomas Fitz Gerrald	33	Luke Wall Nicholas White	· 07 · 37
Morrice Eustace 25	G. H. I. K. L.	M.	X. Y. Z.	
INDEX	OF ENGLISH PROTES	STANT PRO	PRIETORS	
Page		Page		Page
А. В.	F. George Fitz Gerrald Earle of Kildare	03	G. H. I. K. L. M. N. O. P. Q. R. S. T. U.	
Walter Borrowes 13	The said Earle The said Earle The said Earle	·· 03 ·· 09 ·· 14 ·· 19	W.	
C. D.	The said Earle The said Earle The said Earle The said Earle	21 26 29 31	John Walsh Nicholas Wale	. 03 . 07
E. Sr. Morrice Eustace 11	The s <sup>d</sup> Earle The said Earle The said Earle	·· 35 ·· 37 ·· 39	X. Y. Z.	
	INDEX OF TOWN	ES NAMES		
Page	1	Page		Page
A. Ardry 14	Little Bealan Ballycollan	·· 33 ·· 35	E. F.	
Ardry 15	С.		[Finoge]	. [3]
B.1	Castledermott	03	G.	
Balliberne 03	Castledermott Moore Castlerow	03	Gurttin Vacan	. 05
[Ballidavid] [3]	Crooket	09	0	. 13
Balliuase 06 Ballihead 07	Collins Corballis	23	Grangefore	· 19 · 23
Ballinebarny 07 Belaghmoone 09	Cargen	35		. 37
Brea 15 Boulton				
Boulton 21 Great Birton 26	D.		H.	
Little Birton 26		1.		
Becanstowne 29	Donmonack	II	TY II .	. 03
Ballinedromny 31 Great Bealan 33	Dolardstowne [Dunfinne]	·· 39 ·· [3]	FTT 1 3 3	. 06 . [9]

<sup>1</sup>In text the entries under "B" are partly out of alphabetical arrangement—those from "Becanstowne" coming after "H"; they have all been brought together here.

## INDEX OF TOWNES NAMES

Dana

1

			Page	
J.				
[lohnstowne]			[7]	
St. Johns		• •	05	
K.				
[Knockheiry]			[3]	
Kilbecan			27	
Kilkea	••		29	
L.				
Leuedstowne			09	
Levedstowne	••		14	

Α.

Page

л.			
В.			
In Ballibernie one Castle	••	••	04
In Brea one house &	••	•••	15
one Barne In Belaghmoone one Castle & one Mill			10
In Boulton Two Castles	• •	•••	21
In Little Birton two Castles		••	26
In Great Bealan One Castle & One Weare		••	33
In Little Bealan one Castle		••	33
In Becanstowne one Castle & one Weare			30
In Ballicollan one Castle		••	35
С.			
In Castledermott one Castle & one house		••	04
In Castlerow			10
one Castle one house one Mill & one Weare	••		
In Crooket one Weare		••	10
In Corballis		••	36

-

one Castle

			Page
М.			
Moygany			II
Marcelstowne			21
Moone			25
Molaghmast	•••	•••	31
N.			
Nicholstowne			17
Narraghbeg			22
(	<b>D</b> .		
INDEX OF	OBSI	ERVAC	ONS
	D.		Page
T. T. I. I. J.			
In Dolardstown one Mault ho			39
E.F.			
G.			
In Gurtinvacan			05
one Castle In Grangemillo	n		13
one Castle one Mill & one Weare			
In Grany two Castles	æ		19
one Mill			
H.			
In Hobberstow	ne		069
one Castle			
J.			
			05
In St. Johns one Castle			03
77			
K.			
In Kilkea one Castle & one Mill			30
L.			
In Leuedstown	e		10

		Page
P. Peomplestowne		07
Q		
R.		
Rathsquilbin		06
S.		
Skeyghnegona] Simonstowne		[5] 22
T. U. W. X,	Y.	Z.
one Castle		Page
М.		
n Moone Two Castles & one Mill	•••	25
in Mollaghmast one Castle	•	32

N. In Nicholstowne 17 . . three houses In Narraghbeg ... one Castle 22

0.

P. In Promplestowne one Mill & one Weare 07

Q. R.

S. In Simonstowne 22 . . one Castle

T. U. W. X.

Y. Z.

A true copy. JAMES MILLS, D.K.R.18-12-01.

# COUNTY OF KILDARE Barrony of CONNELL

Parrishes in the said Barrony


(vizt.)

GREAT CONNELL 1		03.
LADYTOWNE		07.
OULD CONNELL		11.
KILMAOGE <sup>a</sup>		15.
RATHERNINE		15.
FECULLEN <sup>3</sup> &		19.
MORRISTOWNE-BILLER		23.

<sup>1</sup>Cf., present parishes of Great Connell and Kildare.

<sup>2</sup> Part of the modern parish of Kilmaoge (Kilmeage) consisting of the townland of Pluckerstown is located in the barony of Offaly East; cf., "Pluckristowne," present text, p. 15, par. of Kilmaoge.

 $^{\circ}$  Cf., Book of Survey and Distribution (p. 45) for lands of "frecullen being part of Rathangon" returned there within the parish of "Feaculten"; the modern parish of Feighcullen is located partly in Connell barony and partly in that of Offaly East.



THE SURVEY OR ESTIMATE OF THE BARRONY OF CONNELL taken by us whose names are hereafter subscribed by vertue of a Commission from the Right Honob1e the Lord Deputy and Councell beareing date ye 20th of September 1654.

ward upon the Barrony of Offaly and meareth wth. the lands of Pollierstowne and Loghbrowne southward wth. the lands of Ballymany, and from thence by the Curragh of Kildare to the lands of the Barrony of Claine as Yeomanstowne and Castlemartin and Kineagh to the River Liffie southward : Greenehill mearing wth. the lands of Castlemartin from the Liffie to Brownestowne in the Upper Barrony of Naass. And from thence extending directly to the lands of Herbertstowne And southward upon the Barrony of Naass including Corballis and Beestowne as percells of Greenehill aforesd. and wth. in the said meares from the floard of Herbertstowne to the floard of Steephenstowne from thence mearing betweene the lands of Dudingstowne, Herbertstowne, Lowstowne, Ladytowne and Newhall to the River wth. Rathbride, and from thence through the Bogg Liffie in the Barrony of Connell on the one side of Polliardstone to the trenche that runneth from from thence mearing eastward upon the lands of the ffoard of Bollablough.

The said Barrony of Connell extendeth west- Stephenstowne Newland Newton Grigginstowne<sup>1</sup> and Halverstowne to the River Liffie in the Barrony of Naass. And from the said River Liffie the Barrony of Connell meareth North East wth. Carough, ffrom thence the aforesaid Barrony of Connell meareth wth. the lands of Ouldtowne of Donore Newtowne Downeings Moodes Graige Blackwood and Corduffe eastward all in the Barrony of Claine from thence the aforesaid Barrony meareth Northward on the Bogg and woods of Allen wth. the Barrony of Carbrie. On the West ye said Barrony of Connell meareth wth, the lands of Lullymore Cappinargett, ffecullen Cotlandstowne and Carrigin Earle all in ye Barrony of Offaly, and southward the said Barrony meareth

The River called the Liffie, and the River Boine

are the only rivers running by or through the aforesaid Barrony of Connell.

#### ffoards.

Rivers

Foards in the sd. Rivers (vizt) the Thorowne

ffoard, Belaghblought ffoard, the foard of Drumsrith & the foard of Miltowne.

1 Quaere Jigginstown, O.S. 19 (6") Co. Kildare

(2)

THE PARRISH OF GREAT CONNELL mearth on the East wth. a long line from a place called Little Connell on the lands of Ould Connell up along the Bogg between the Parrish of Ladytowne and Greate Connell untill you come to the lands of Corballis in the land of Greenehill And soe including all the lands and villages of Greenehill, Corballis and Beestone all in the sd. Parrish. On the South the said Parrish of Great Connell meareth all along the High way from the floard of Stephenstowne to Kilcullin Bridge On the west the said Parrish meareth wth. the lands of Castle Martin from thence all along a line that leadeth on the outside of the lands of Blackrath by the Curragh commonly called the Curragh of Kildare untill you come to the lands end, that devides betweene Crontonstowne and Curragh Gigginstowne And northward the aforesaid Parrish of Great Connell meareth wth. the lands of Gigginstowne untill you come to the Liffie on the east side thereof And from thence all along a line that divides betweene the lands of Ould Connell and the parrish of Great Connell untill you come to the lands of Little Connell first above mentioned.

Name of the Proprietour and Quallificacon	Name of the towne & lands	Number of Acres by estimate of the Country.	Land profitable and the quantity of itt	Land unprofitable and wast.	Value of the said lands as they were lett or worth to be lett in the yeare 1640.
Sr. Nycholas White of Leixlip Knight Irish Papist.	Great Connell Ouldtowne Corbelly Ronstowne Black Rath Ath Garnan Brooley Kill Croy Cilbollam The one Moyetie of ould Connell and Clonnings being being all of the Lordship of Great Connell.	A. R. P. 4540 . O . O	Arable 3000 Meadow 0300 Pasture 1200	A. Turfe Bogg 40	£ s. d. 1000 . 0 . 0

Parrish of Great Connell

PARRISH OF GREAT CONNELL.

(4)

The aforesaid Lordship of Great Connell meareth on the East wth. the lands of Herbertstowne the lands of Lowstowne and the lands of Morristowne-menagh to the River Liffie And on the North sid of the said River of Liffie the said Lordship meareth Eastward wth. the lands of Barnistowne to the Bogg of Allen the sid Lordship of Great Connell meareth Northward wth. the lands and bogg of Rosberry, the said Lordship meareth westward wth. part of the lands of Rosberry the lands of Rosberry the lands of Kıldare

(3)

#### PARISH OF GREAT CONNELL

Southward the said Lorship meareth wth. the lands of Kinneagh to the River Liffie The said Lordship meareth Southward wth. the lands of Greenehill on the East side of the River Liffie and South East wth. the lands of Walterstowne in the Barrony of Naass. And from thence to the Lands of Herbertstowne first menčoned.

There is three castles wch. are valued to be worth one hundred pounds and two mills wch. are valued to be worth twelve pounds per ann. upon the lands of the Great Connell aforesaid.

There is allose one Church and one Abby upon the said lands of Great Connell.

There is allsoe upon the sd. lands of Greate Connell one Hall & one Cunnyburrow

There is one Castle upon the lands of Blackrath aforesaid wch. is valued to bee worth twenty pounds.

There is allsoe one Castle upon the lands of Clowneings aforesaid.

The impropriacon of the aforesaid Lordship of Great Connell (excepting the moyety of Ould Connell and the lands of Kilballane) belonged in the years 1640 unto the aforesaid Sr. Nycholas White, the value whereof is included in the one thousand pounds rent.

The tythes of the moyety of ould Connell are returned with the rest of the partish being psssessed in the yeare 1640 by Sr. William Colley Knight.

The tythes of Kilballaine aforesaid belonged in the years 1640 unto Peeter Sarsfield of Tully and to be sett in the said years weere worth foure pounds per ann.

PARRISH OF GREAT CONNELL.

.... Value of the Land unprofitable Name of the Name of the Number of Acres said lands as they Land profitable Propritour and towne & lands. by estimate of and ye quantity and wast. were lett or worth the Country. Quallificacon. of itt to be lett in the yeare 1640. Sir Robert Greenehill Al R. P. £ s. d. Α. Α. Meredth Bishops Court 560 . 0 . 0 Arable 500. 100 . 0 . 0 Knight and Beestowne Pasture 060. Protestant

	Grosse number	Land Profitable	Land unprofitable
Totall of the aforesaid Parrish }	A. R. P.	A. R. P.	A. R P.
Total of the aloresald rathsh	5100 . 00 . 00	5060.0.0 a	nd 40.00 0

The aforesaid Lands of Greenehill and Beestowne meare westward wth. the River Liffie Southward wth. the lands of Castlemartin as appeareth by a ditch runing betweene both lands from the River Liffie to the lands of Brownestowne in the Barrony of Naass and leading straigh southward to the floard of Herbertstowne And from thence to the Black Bogg belonging to Greenehill Northward wth. the Lands of Herbertstowne and the Bogg of Ouldtowne from thence to the lands of Ronnstowne, and from thence by the distinct meare wch. devides betweene Ronstowne and Greenehill aforesaid.

There is one spacious stone house upon ye aforesaid lands of Greenehill.

The Tythes of Greenehill aforesaid were possessed in the yeare 1640 by Sr. Robert Meredith Knight.

(5)

#### BARONY OF CONNELL

THE PARRISH OF LADYTOWNE meareth on the East from a ffoard in the River Liffie commonly called ye Thorowne ffoard att the Earle of Straffords Brickes all along the meare dividing betweene the Barrony of Naass and the Barrony of Connell untill you come to a place on the Roade goeing from Kilcullin Bridge comonly called Steepehnstowne floard the said Parrish of Ladytowne meareth Southward wth. the lands of Greenehill and the lands of Watterstowne betweene them and the lands of Duddingstowne and Herbertstowne. The aforesaid Parrish meareth westward wth. a line leading in the bogg betweene Herberstowne and Ouldetowne in the Parrish of Great Connell from thence along a line untill you come to a ffoard wch, divides betweene the lands of Clowneings and the lands of Lowstowne from thence along a streame or line that divideth betweene the lands of Oulde Connell Lowstowne Ladytowne and Morristowne-meanagh to the River Liffie: And on the North ye aforesaid Parrish of Ladytowne meareth all along the River Liffie untill you come to the Thorowne floard ffirst above mencoñed.

### Parrish of Ladytowne

Name of the Proprietour and Quallificacon.	Name of the towne and lands	Number of Acres by estimate of the Country	Land profitable and the quantity of itt	Land unprofitable and wast.	Value of the sai lands as they weer lett or worth to b lett in the year 1640.		
Sr. Nycholas White of Leixlip Knight Irish Papist.	Newhall Ladytowne and Lowstowne.	A. ' R. P. 1230 . O. O	Arable 700 Meadow 100 Pasture 400	A. Black bogg 30	[£ s. d.] 350 . 0 . 0		

#### PARRISH OF LADYTOWNE

(8)

Name of the Proprietour and Quallificacon	Name of the towne and lands	Number of acres by estimate of the country.	Land profitable and quantity of itt	Land unprofitable and wast.	Value of the sd lands as they were lett or worth to be lett in the yeare 1640.
The aforesaid Sr. Nycholas White.	Duddinstowne	120 . 0 . 0	Arable 60. Meadow 20. Pasture 40.		20.0.0

'Page 6 blank in text.

(7) 1

#### PARISH OF LADYTOWNE

	Grosse number	Land profitable	Land unprofitable
Totall of the aforesaid townes and lands of Newhall, Ladytowne, Lowstowne & Dudding- ton is	A. R. P. 1350 . 00 . 0	A. R. P. 1320 . O . O	A. R. P. and 30.0.0

The aforesaid lands of Newhall, Ladytowne, and Lowstowne meare Northward wth. the River Liffie, Westward wth. the lands of Ould Connell, the lands of Morristowne and the lands of Clowneings Southwards wth. the lands of Herbertstowne and the lands of Duddingstowne And Eastward wth. the lands of Stephenstowne the lands of Newland the lands of Newtowne the lands of Gigginstowne And the lands of Halverstowne all along to the River Liffie.

There is upon the lands of Newhall aforesaid one Castle wch. is valued to be worth tenn pounds And allsoe one Mille outt of Repaire.

Duddingstowne aforesaid meareth Southward wth. the lands of Watterstowne, Eastward wth. the lands of Stephenstowne and the lands of Newland, Northward wth. the Lands of Lowestowne And Westward wth. the lands of Herbertstowne.

There is one ould Castle upon the aforesaid lands of Duddingstowne.

PARRISH OF LADYTOWNE.

Value of the sd. Name of the Name of the Number of acres Land profitable Land unprofitable Lands as they were Proprietour and towne and lands by estimate of and the quantity and wast. let or worth to his Quallificacon the Country. of it be lett in the yeare 1640. A. Teofry A. R. P. Arable 120 A. Meadow Herbertstowne 190.0.0 Black Bogg ffax 060 TO 40 . 0 . 0 of Herbertstowne Irish Papist.

]	Grosse number	Land Profitable	Land unprofitable
Totall of the aforesaid Parrish >	A. R. P.	A. R. P.	A. R. P.
of Ladytowne is	1540.00.00	1500.0.0 ar	ad 40.0.0

Herbertstowne aforesaid meareth Southward wth. the lands of Watterstowne, Eastward wth. the lands of Duddingstowne and the Common of Newland in the Barrony of Naass Northward wth. the lands of Lowstowne and the lands of Clounings And westward wth. the lands of Ouldetowne in the Lordshipp of Connell.

There is upon the lands of Herbertstowne one Castle wch. is valued to be worth thirty pounds sterl.

The tythes of the aforesaid parrish of Ladytowne to be sett in the yeare 1640 weere worth flourty pounds per ann being then in the possession of Sr. Nicholas White.

(9)

THE PARRISH OULD CONNELL meareth Northward from the lands of Clongaunagh by the bogg of Allen untill you come to a brooke of Water that runneth betweene the lands of Clungory and the lands of Barrettstowne from thence along the bogg of Allen untill you come to a ditch or line drawne by the Earle of Strafford lands that divides betweene Carough and Thomastowne The said Parrish of ould Connell meareth Eastward by the River Liffie untill you come to the Brookes end that falleth into the said River and divideth betweene the lands of Old Connell and the lands of Morristowne and from thence up along that line untill yo<sup>u</sup> come to Little Connell. On the South the aforesaid Parrish meareth from the lands of Little Connell to the River Liffie from thence all along on the Mast betweene the lands of Rosberry and Peirstowne untill you come to the lands of Morristowne from thence betweene the lands of Rosberry and the lands of Morristowne Biller untill you come to the Bogg of Pollierstowne to the floard of Beloghblought att Clongannagh first above mencoñed

### Parrish of Ould Connell

Name of the proprietour and his quallificacon	Name of the towne and lands	Number of Acres by estimate of the Country.	Land profitable and the quantity of itt.		Value of the sd. lands as they were lett or worth to be lett in the yeare 1640.
Pattrick Sarsfeild of Tully Irish Papist	The Moyetye of Ould Connell Rosberry, Mooretowne Scarledstowne and Cornells- Court.	A. R. P. 1140 . O . O	Arable 650 Meadow 250 ffirsie 020		
Valerian Weisley of the Demgan Irish Papist.	In Scarledstowne	22 . 0 . 0	Arable 22		06.0.0

#### PARRISH OF OULD CONNELL.

The aforesaid lands meare westward wth. the Barrony of Offaly Northward wth. the lands of Millowne and the Bogg of Allon, Southward wth. the Lordshipp of Greate Connell and Eastward wth. the River Liffie.

There is upon the lands of Ould Connell aforesaid one Castle wch. is valued to be worth three pounds.

There is one Castle upon the lands of Roseberrie aforesaid wch. is valued to be worth five pounds.

<sup>1</sup> Page 10 blank in text.

(11) 1

(12)

The impropriacon of the aforesaid lands togeyther wth. Clungaunagh and Recardstowne belonged in the yeare 1640 unto Pattrick Sarsfeild aforesaid.

The tythes of the other moyetye of Ould Connell weere possessed in the yeare 1640 by Sr. William Colley Knight.

The aforesaid twenty two acres in Scarledstowne belonging unto Valerian Weisley have liberty of Comon in Scarledstowne.

Name of the Proprietour & his Quallificacon	Name of the towne and lands	Number of Acres by estimate of the Country.	Land profitable and the quantity of itt.		Value of the sd. lands as they were lett or worth to be lett in the year 1640.	
Valerian Weisley of ye Demgan Irish Papist	Barristowne	A. R. P. 450 . 0 . 0	Arable 200 Meadow 050 Pasture 100.	Red Bogg 100	£ 50,00.	

Barristowne aforesaid meareth southward wth. the River Liffy, Westward wth. the lands of Ould Connell Northwards wth. the lands of Clangory and the lands of Carough, and Eastward wth. the lands Thomastowne and the River Liffie.

The tythes of Barristowne aforesaid together wth. the Tythes of Thomastowne were possessed in the yeare 1640 by Sr. William Parsons Knight And to be sett in the sd. yeare weere worth twenty pounds per ann.

PARRISH OF OULD CONNELL.

(13)

Name of the Proprietour and his quallificacon.	Name of the towne and lands	Number of Acres by estimate of the Country.	Land profitable and the quantity of itt.	Land unprofitable and wast.	Value of the said lands as they were lett or worth to be lett in the yeare 1640.
Morrice ffitz Gerrald of Osburnestowne.	Thomastowne	A. R. P. 20.0.0	Arable 20		£ s. d. 05 . 00 . 00

. Thomastowne aforesaid meareth Eastward wth. the lands Birchwell and the lands of Yeomanstowne in the Barrony of Clane Northward wth. the Bogg of Corough and the lands of Baristowne. Westward wth. the said lands to the towne of Baristowne, and Southward wth. the River Liffie.

The Tythes of Thomastowne and Baristowne aforesaid were possessed in the yeare 1640 by Sr. William Parsons Knight and were then worth twenty pounds per ann.

John Lattin of Morristowne Irish Papist.	Morristowne menagh.	A. R. P. 350 . 0 . 0	Arable Meadow Pasture	200 050. 100.	£ s. d. 100 . 0 . 0
--	------------------------	-------------------------	-----------------------------	---------------------	------------------------

Morristowne Meanagh aforesd. meareth Northward wth. the River Liffie, Eastward wth. the lands of Newhall, southward wth. the lands of Ladytowne, and Westward wth. the lands of ould Connell.

The tythes of ye said lands of Morristowne Meanagh were possessed in the yeare 1640 by Sr. William Colley Knight. And to be sett in the said yeare were valued to be worth tenn pounds per ann.

. ]	Gross	e nun	iber	Land	Profi	table		Land	inpro	fitable
Totall of ye aforesaid Parrish }	А.	R.	Р.	А.	R.	P.		Α.	R.	P.
of Ould Connell is.	1982	. 0 .	0	1662	. 0	. 0	and	320	. 0	. 0

#### BARONY OF CONNELL

THE ISLAND OF ALLEN consisting of the Parrishes of Kilmaoge and Rathernine, is incompassed rounde about wth. a greate Bogg commonly called the Bogg of Allon, except onely a line leading from a place commonly called Bellaine floarde to the passe of Black Ditch.

Name of the Proprietour & his quallificacon.	Name of the Towne and lands	Number of Acres by estimate of the Country.	by estimate of and the quantity and w		Value of the sd. lands as they were lett or worth to be lett in the yeare 1640.
Morrice ffitz Gerrald of Allon Esqr. Irish Papist.	Kilmaoge Rathernine Rogerstowne Grangehiggin Donberne the one moyety of Barrenstowne Barrimoree Carigbig Carigmore Pluckristowne Killeagh Ballintegon Balliteig Little towne Lowtowne Killineogoallage Reberstowne Moyleystowne and the wood of Allon	A. R. P. 5000 . O . O	Arable 1500 Meadow 0200. Pasture 0800.	A. Shrubbywood 500 Red Bogg 2000	£ s. d. 400 , 0 , 0
George ffitz Gerald Earle of Kildare Protestant	The other Moyetye of Barenstowne.	50.0.0	Arable 50.		12 . 10 . 0

### Parrish of Kilmaogue and Rathernine

PARRISH OF KILMAOG AND RATHERNINE

(16)

The Island of Allon is incompassed wth. the greate Bog of Allon aforesaid (vizt.) the said Island meareth Northward in the wood and Bogg of Allon upon the Barrony of Corberry. Eastward upon the Barrony of Clane, westward upon the barrony of Offaly, and South wth. this Barrony of Connell (vizt.) the lands of Milltowne; the lands of Roseberrie, and the lands of Clongory.

There is one Castle upon the lands of Killmaoge aforesaid wch. is valued to be worth one hundred poundes sterl.

There is one Castle upon the lands of Ballyteige aforesaid wch. is valued to be worth sixteene pounds.

There is one Castle upon the lands of Carriogmore aforesaid wch. is valued to be worth five pounds.

There is one Mill upon the lands of Pluckristowne aforesaid wch. in the years 1640 was valued to be worth tenn pounds per ann.

The parsonage of Kilmaoge and Kathernine[so] was possessed in the yeare 1640 by Sr. William Parsons Knight and his tennants and to be sett in the said year was worth thirty pounds per ann.

<sup>1</sup> Page 14 blank in text.

(15) +

Name of the Proprietour & his Quallificacon.	Name of the towne and lands.	Number of acres by estimate of the country.	Land profitable & the quantity of itt.	Land unprofitable and wast.	Value of the sd. lands as they were lett or worth to be lett in the yeare 1640.
Sr. John Dongan knight Irish Papist	Grangeclare	A. R. P. 317 . O . O	Arable 300 Meadow 003 Pasture 007	A. Bogg 07	£ s. d. 70 . 0 . 0
Totall of the afores Island of Allon is	aid }	Grosse number A. R. P. 5367 . 0 . 0	Land Prof A. R. 2860.0	Р.	l Unprofitable A. R. P. 507 . O . O

GRANGECLARE aforesaid meareth Northward upon the River called Blackwater. Westward upon the lands of Balliteig and Killeagh, Southward wth. the lands of Killmaoge Ratherine and Eastward upon the lands of Moylerstowne the lands of Robertstowne and the lands of Lowtowne.

There is one stumpe of a Castle upon the aforesaid land of Grangeclare.

The Tythes of the said lands of Grangeclare belonged in the yeare 1640 unto the Proprietour the value whereof is included in the above seaventy pounds rent.

> THE PARRISH OF FFECULLEN meareth on the East with the Bogg of Allon, on the North the said Parrish meareth wth. the Barrony of Carbrie in a bogg dividing betweene the said barrony and the barrony of Offaly, On the West the said Parrish of ffecullen meareth wth. the Parrish of Cappernargett wth. a line leading from a place called the ffoard of Drunsrith to a laine wch. leadeth to the lands of Puncerge Grainge by Castlandstowne to Rahangan from thence by a line leading betweene the lands of Cotlandstowne and part of the lands of Puncer Grainge untill you come to the lands of Comonstowne ffrom thence along a line leading betweene the lands of Connonstowne and the lands of Catlandstowne in the Parrish of Rahangan Southward the aforesaid parrish ffecullen meareth wth. a trench leading betweene Commostowne and Rathbride untill you come to the floard of Miltowne from thence along the bogg comonly called ye bogg of Pollierstowne and the lands of Miltowne untill you come to the ffoard of Belaghblought, and from thence eastward of the lands of Clungaunagh unto the Bogg of Allon first above menconed.

		1 4111311 (	n necunei	1		
Name of the Proprietour and his quallificacon lands.		Number of acres by estimate of the Country.	Land Profitable and the quantity of itt.		Value of the said lands as they were lett or worth to be lett in the yeare 1640.	
Gerald fitz Gerrald of Puncerge Grainge Irish Papist.	Puncerge Grainge	250 , 0 . 0	Arable 200 Meadowe 010 Pasture 030.	Turfe Bogg 10	[£ s. d.] 60 , 0 , 0	

## Darrich of focullon

<sup>1</sup> Page 18 blank in text.

135

(19) 1

#### BARONY OF CONNELL

Puncerge Grainge aforesaid mearch Westward wth. the Barrony of Offalv, Southward wth. the lands of Bellykennan eastward wth. the lands of Cristonstowne And Northward wth. the Bogg of Allon.

There is one ould castle upon the said lands of Puncerg Grainge.

The tythes of the said lands weere possessed in the yeare 1640 by Richard Cragg Clerke and then sett at the yearly rent of eight pounds.

(20)

Name of the Proprietour & his quallificacon	Name of the towne & lands	Number of acres by estimate of the country.	Land Profitable and the quantity of itt.	Land unprofitable and wast.	Value of the sd. lands as they were lett or worth to be lett in the yeare 1640.
George ffitz Gerrald Earle of Kildare Protestant	Ballycannon	A. R. P. 60 . 00 . 00	Arable 30 Meadow 10 Pasture 20.		£ s. d. 10.0.0
The said Earle of Kildare	Milltowne	140 , 0 , 0	Arable 100 Meadow 010 Pasture 020.	A. Bogg IO	50.0.0

PARRISH OF FFECULLEN.

Ballicannon and Newton is

Ballicannon aforesaid meareth southward wth. the lands of Rathbride in ye Barrony of Offaly, Westward wth. the lands of of Carrigin Earle in the said Barrony, Northward wth. the lands of Puncerge Grange, and Eastward wth. the lands of Cristonstowne and the lands of Witlane in the Barrony of Connell.

The tythes of the said lands of Ballicannon were possessed in the yeare 1640 by Richard Cragg Clerke and to be sett in the said yeare weare valued to be worth three poundes per ann.

Miltowne aforesaid meareth Northward wth. the Bogg of Allon Westward wth. the River of Boine, Eastward wth. the lands of Clungannath, and Southward wth, the Bogg of Pollierstowne, Scarledstowne.

There is one Mill upon the said lands of Mill[t]owne wch. in the years 1640 was worth six pounds per ann.

The tythes of the said lands of Miltowne weere possessed in the yeare 1640 by Richard Cragg Clerke wch. to be sett in the sd. yeare weere worth six pounds per ann.

#### PARRISH OF FFECULLEN. (21) Value of the said Land profitable Land unprofitable lands as they weere Name of the Name of the Number of acres lett or worth to be lett in the and the and wast Proprietour and Towne and by estimate of lands. quantity of itt. his quallificacon the Country. yeare 1640. Morrice [£ 5. d.] ffitz Gerrald Arable Α. A. R. P. 200 of Allen Cristonstowne 370 . 0 . 0 Meadow 030. Bogg 20 50.0.0 Irish Papist Pasture 120.

#### PARISH OF FFECULLEN

	<u> </u>	Grosse number		nd Profita	bla	Lon	d unprofitable
The said Morrice ffitz Gerrald of Allon.	Whillane	130 . 0 . 0	Arable Meadow Pasture	100 010. 020.		-	25 . 0 . 0

Cristonstowne & Whillane  $\int 500.0.0$  480.0.0 and 20.0.0 Cristonstowne aforesaid meareth on the East and on the North wth. the Bogg of Allon, on the West

wth. the lands of Puncerge Grange the lands of Bellicannon the land of Carrigin Earle, and the lands of Cotlandstowne, and on the South wth. the lands of Ballicannon.

The tythes of the said lands of Cristonstowne was possessed in the yeare 1640 by Sr. William Collye Knight, and to be sett in the said yeare was worth tenn pounds per ann.

Whillane aforesaid meareth Southward wth the lands of Rathbride, Westward wth the lands of Cristonstowne and Ballicannon, eastward wth the River Boine and Northward wth the Bogg of Allon.

The tythes of said lands of Whillane was sett in the yeare 1640 att the rent of foure pounds per ann.

PARRISH OF FFECULLEN.

Value of the sd. Name of the Land profitable Land unprofitable Name of the Number of acres lands as they were Proprietour and towne and by estimate of and the quantity and wast. lett or to be lett Quallificacon lands. the Country. of ift. in the yeare of the Lord 1640. Gerrald Α. Weisly R. P. Arable 18 £ s. d. A. of the Dongan Clungaunagh. 34 . 0 . 0 Pasture 16 03.0.0 Irish Papist.

Clungannagh aforesaid meareth on the East and South wth. the lands of Rosberty, and extendeth from the said lands to the lands of Miltowne on the West.

The tythes of the said lands of Clunghannagh are returned wth. the tythes of Roseberry, Moretowne, Sanledstowne, and Cornells Court.

Peter Sarsfeild of Tully Esqr. Irish Papist.	Clungory.	220 , 0 . 0	Arable Meadow Pasture	40. 20. 60.	Red Bogg a Turbary	nd A. 100	12 . 10 . 0
Totall of the afore	said Parrish	Grosse number A. R. P.	Lan A.	d Pro	pfitable P.	Land	unprofitable R. P.

Clungory meareth Northward wth. the Bogg of Allon and the lands of Carough, Eastward wth. the lands of Thomastowne and Yeomanstowne, westward wth. the Bogg of Old Connell, And Southward wth. the lands of Baristowne.

1204 . 0 . 0

1064 . 0 . 0

and

140.0.0

of ffecullen is.

The tythes of the said lands of Clungory was possessed in the years 1640 by Christopher Sherlock then tennant to the aforesaid lands.

(22)

THE PARRISH OF MORRISTOWNE BILLER meareth on the North from the lands of Cornells Court att the Bogg of Pollierstowne alonge a line leading betweene the lands of Morristowne and the lands of Rosberry from thence betweene the lands of Pierstowne and Rosberry untill you come to the River Liffie opposite to the lands of Old Connell. The said parrish of Morristowne Biller meareth on the East wth. the River Liffy untill you come to a foard commonly called the Mount foard, from thence by the lands of Kilbollaine untill you come to the said River of Liffy that divides betweene the lands of Kilcroe and the lands of Gigginstowne. On the South the sd. Parrish meareth wth. a laine betweene the lands of Crontonstowne and the lands of Gigginstowne along to the Curragh. The said Parrish meareth southwest by the Curragh until you come to a laine that divides betweene the lands of Ballymonie and the lands of Gigginstowne. On the West the foresaid parrish Morristowne Biller meareth wth. the lands of Ballymony from thence along a laine that divides betweene the lands of Ballymony and the lands of Morristowne, from thence to a place called the Ashallagh, and on the West by the Bogg of Pollierstowne untill you come to the lands of Cornells Court first above menconed.

Parrish of Morristowne Biller							
of the our and			Lands profitable and the quantity	Lands unprofitable and wast.	V we		

# \*\* ....

Name of the Proprietour and his Quallificacon	Name of the towne and lands	Number of Acres by estimate of the Country.	Lands profitable and the quantity of itt.	Lands unprointable and wast.	were lett or worth to be lett in the yeare 1640		
Valerian Weisley of the Demgan Irish Papist.	Peircetowne and Recardstowne.	A. R. P. 110 . 0 . 0	Arable 0801 Pasture 020. Meadow 010.		£ s. d. 16.10.00		

The said lands of Peirstowne and Recardstowne meare on the North with the lands of Resberry, on the East wth, the lands of Old Connell and the River Liffie, on the South wth, the lands of Great Connell and the lands of Gigginstowne, and on the West wth, the lands of Morristowne Biller.

There is one Castle upon the aforesaid lands of Peirctowne wch. is valued to be worth five pounds sterl.

	(24)				
Name of the Proprietour and his quallificacon	Name of the towne and lands.	Number of acres by estimate of the Country.	Land profitable and the quantity of itt.	Land unprofitable and wast.	Value of the sd. lands as they were lett or worth to be lett in the yeare 1640.
Christopher Eustace of Newland Irish Papist.	Gigginstowne	A. R. P. 209 . O . O	Arable 200 Meadow 003 Pasture 006		£ s. d. 50 . 0 . 0

Value of the said

Gigginstowne aforesaid meareth on the East wth. the lands of Great Connell, on the South wth. the lands of Cronstonstowne, on the West wth. the lands of Ballimane and the Curragh of Kildare, and on the South wth. the lands of Piercetowne and the lands of Morristowne.

There is one Castle upon the sd. lands of Gigginstowne wch. is valued to be worth three pounds sterl.

The tythes of the aforesaid lands of Gigginstowne were possessed in the years 1640 by Sr. William Colley Knight And to be sett in the said years were valued to worth tenn pounds per ann.

John Lye of Rathbride Irish Papist.	Morristowne Biller.	200 . 0 . 0	Arable	200.	$\begin{bmatrix} \pounds & s, & d \end{bmatrix}$ 50 , 0 , 0
The sd. John Lye of Rathbride Irish Papist.	Crontonstowne	058.0.0	Arable Meadow Pasture	50 02 06	 05 . 0 . 0
	esaid Parrish}	A. R. P. 577 . O . O			

Morristowne Biller aforesaid meareth on the North wth. the lands of Roseberry, on the East wth. the lands of Gigginstowne and the lands of Peirstowne, on the South wth. the Barrony of Offaly att a line dividing betweene the lands of Morristowne Biller aforesaid and the lands of Ballimonee and on the West wth. the Barrony of Offaly in the Bogg wch. divideth betweene the aforesaid lands of Morristowne Biller the lands of Leighbrowne and the lands of Pallierstowne.

PARRISH OF MORRISTOWNE BILLER.

Crontonstowne aforesaid meareth on the East wth. the Lands of Sillery and the lands of Great Connell on the South wth. the lands of Belehey, on the west wth. the Curragh of Kildare and on the North wth. the Curragh of Gigginstowne.

The tythes of the aforesaid Parrish of Morristowne Biller (excepting what is before excepted) were possessed in the years 1640 by William East Clerke and then valued to be worth twenty five pounds per ann.

SAL. NICHOLS

JA: PEISLEY HEN: MAKEPEACE

(25)

### INDEX .

### INDEX OF IRISH PAPIST PROPRIETORS

	Page	Page	Page
А В. С.		G. H. I. K.	T. U.
D.			
Sr. John Dongan	17	L. John Latting 13 John Lie 24	W. Sr. Nich : White 03
E.		John Lie 24	Sr. Nicholas White 07
Christoph <sup>r</sup> Eustace	24	M. N. O. P, Q. R.	Sr. Nich : White      08       Valerian Weisley      11       Valerian Weisley      12       Gerald Weisley      22
F. Joseph Foy	09	S.	Valerian Weisley 23
Morrice Fitz Gerrald Gerrald Fitz Gerrald Morrice Ftz Gerrald	09 13 15 19 21	Peter Sarsfield 22	X. Y. Z.

### INDEX OF ENGLISH PROTESTANT PROPRIETORS

Page	Page	Page
A. B. C. D. E.	G. H. I. K. L.	N. O. P. Q. R.
F.	M.	, S. T. U. W.
George ffitzGerrald Earle of Kildare 15 The sd. Earle of Kildare 20	Sr. Robert Meredith 05	Х. Ү. Ζ.

### INDEX OF TOWNES NAMES


			Page	Į.			Page			Page
A. Athgarnan	• • •		03	C. Great Connell Corbally Clouneings Carnellscourt Carrickbegg	  		03 03 11 15	G. Greenehill Grangehiggin Grangeclare Gigginstowne H.	•• •• ••	   05 15 17 24
B.				Carrigmore Cristonstowne Clungaunagh			15 21 22	Habertstowne	••	 09
Blackrath Boolehey Beestowne Barristowne	· · · · ·	•••	03 03 05 12	Clungory Crontonstowne		•••	22 24	I.		
Barronstowne Barincroe		::	15 15	D,				К,		
Ballintegan Ballyteig Ballycannon	•••	· · · · ·	15 15 20	Duddingstowne Donbirne	••	 	08 15	Kilcroy Kilbollane Kilmaoge Killeagh	•••	   03 15 15
				E. F.				Killineagoalloge		 15

### INDEX

### INDEX OF TOWNES NAMES

		0.			
L					
Laditowne	07	Ouldtowne Ould Connell	03	S.	
Lowstowne	07	Ould Connell	·· 03 ·· 10	Scarletstowne	
Littlenewtowne	15	ourd connen	10	Scarletstowne	
Lowtowne	15				
		P.			
				Т.	
М.		Pluckinstowne	·· 15		
. IVI .		Puncerg Grange Peirsetowne	19	Thomastowne	13
Mooretowne		Peirsetowne	23		
Morristowne	13				
Moylerstowne	15	Q.		U.	
Miltowne	20	In the second second			
Morristowne Biller	24	R.			
		Depadament		337	
Ν.		Ronstowne Rosberry	·· 03	W. Whillane	
		Rathernine	·· 11	Whillane	21
New Hall	07	Rogerstowne	15		
		Roberstowne	15		
		Readstowne	23	X. Y. Z.	
		INDEX OF ORE	DICODAUC		
	e.	INDEX OF OBSE	RVACONS		
	Page		Page		Page
А.		G.		N.	
		In Greenehill	05	In Newhall	08
В.		one house	05	one Castle &	00
		In Grangeclare	17	one Mill	
In Blackrath	04	one stump of a cast			
one Castle		In Gigginstowne	24		
In Balliteige	16	one Castle		О.	
one Castle				In Ould Connell	
		Н.		one Castle	12
С.		11.		one cashe	
		In Harbertstowne	., 09		
In Great Connell		one [So]		Р.	
three Castles	04				
one Church		I.		In Pluckristowne	16
one Abbey two Mills				one Mill	
one hall and				In Puncerge Grange one Castle	19
one Cunny Borrow		К.		In Peircetowne	23
In Clowneings	04			one Castle.	
one Castle		In Kilmage	· · ·		
In Carrigmore	16	one Castle	16		
one Castle				Q.	
		L.		R.	
D.	2	4.04			
				In Rosberry	12
In Duddingstowne	08			one Castle	
One Castle		M.			
		In Miltowne	20	S. T. U. W. X.	
E. F.		In Miltowne one Mill	., 20	S. 1. U. W. A. Y. Z.	
. r.	1	one min			
		A	true Copy		
			James M	fills	
			Jannoo II.		

James Mills D.K.R. 17-12-01



# COUNTY OF KILDARE

# Barrony of CLANE

Parrishes in the said Barrony

CLANE	03
BRIDES CHURCH	11
KILBEGGE	15
CAROUGH	19
DOWNEINGS	23
TYMOCHOE	29
BALLYNEFAE	33



THE SURVEY OR ESTIMATE of the Barrony of Clane taken by us whose names are hereafter subscribed by vertue of a Commission from the Right honoble the Lord Deputy and Councel beareing date the xx<sup>th</sup> of September 1654.

#### East

to ve Ford of Castlekeely in ye aforesaid River of Barrony of Naas on ye East as aforesaid Liffie from thence to ye Bridge of Carough over

The said Barrony of Clane meareth on ye East the said River from thence to a Bush called from a place called Capduffe to the Bridge of Clane Skanesleboy on the Lands of Halverstowne, over ye River of Liffie from thence to the Ford beyond the aforesaid River of Liffie all which said of Newtowne in ye said River of Liffie from thence meares devides ye Barony of Clane from ye

#### West

meareth from the River of Casheneskealy to a Lake called Blackwater from thence to a Lake comonly comonly called Cantwells Lake, from thence to a called Loughneterrinney, from thence to a Brooke Lake comonly called Gallyglasse Lake through ye comonly called Glashenvechen which said Meares Redde Bogg which said Meares devides ye Barrony devides the Barrony of Clane aforesaid from the of Clane from the Barrony of Connell, on the West Barrony of Carberry on the west side. aforesaid the aforesaid Barrony meareth from ye

On the West the aforesaid Barrony of Clane said Lake called Gallyglasse Lake, to ye River

#### North

to Land called Borenepoutteragh from thence to terrenny on ye Northside. a Streame called Shrohane Clounagh, from thence

On ye North ye aforesaid Barrony of Clane to a Mount called Mottenegonagh from thence to meareth from ye aforesaid place called Glashen- a Ford called Blackfoard neere Maynham from vechen to a place called Glashengollane, from thence to a Foard called Aghevoddyvonine, and thence to a place called Agheenegeeragh, from from thence by a Streame yt leades to the River thence to a River called Oweene Coshy, from thence of Liffie all which said Meares devides the Barrony to a Ford comonly called Aghglashefae from thence of Clane from ye Barrony of Ikeaty and Ough-

#### South

from ye aforesaid Bush called Skanesleboy on ye Meares devides the aforesaid Barrony of Clane lands of Halverstowne to a place called the Black from ye Barronyes of Naas & Connell on the Bogg neere ye Lands of Sigginstowne in ye Barrony South side. of Naas and from thence to ye Foard of Cashen-

On ye South ye said Barrony of Clane meareth skealy in ye aforesaid River of Liffie, all which said

#### BARONY OF CLANE

The land of the aforesaid Barrony of Clane is and ye Bogg in some pts of ye Barrony is fit for good dry and fertile fitt for corne of all sorts. The fireing. pastureable ground is good for Cattle of all sorts

Soyle

#### Rivers

The River of Liffie is ye only River riseing out of or running through ye aforesaid Barrony of Clane.

### Fords

There is in ye aforesaid Barronv of Clane, six of Cashenskealy, The Foard of Aghglashhefae, Foards in ye River of Liffie Vizt The Foards of Blackfoard, and a Ford called Aghvoddyvonyne, Newtowne, The Foard of Castlekeely, The Foard

There is in the said Barrony of Clane two Mannors Vizt the Mannor of Clane and the Mannor of Timochoe.

#### PARISH OF CLANE

## Meares of the Parish of Clane

### vizt.

THE SAID PARISH OF CLANE Meareth on ye East from ye Lands of Capduffe to ye Bridge of Clane from thence to ye Lands of Barrettstowne, from thence to ye Lands of Hoarestowne, On ye West from ye lands of Currihills to the lands of Stablerstowne, from thence to Borenepoutteragh from thence to Shrohane Clounagh On ye North from ye Lands of Shrohane Clounagh to a Mount called Mottenecona from thence to Blackford neere Maynham from thence to Aghvoddevonin from thence to the Lands of Capduffe. And on ye South the said Parish of Clane meareth from the lands of Hoarstowne to ye lands of Fleshtowne from thence to ye Lands of Carrihills aforesaid.

Name of the Proprietor and his Qualificacon	Name of the Towne & Lands	by Est			Land profi ye quant it		Land unprofit- able and wast.	lands let or	as the	
George Fitz Gerrald Earle of Kildare Protestant	In Clane	а. 048	R. 00	P. 00	Arrable	а. 48		li 05	s. 12	<i>d.</i> 00
Sr John Dungan of Castletowne knt. Irish Papist	in Clane	142	00	00	Arrable Meadow	140 002		35	00	00
William Sarsfeild of Lucan Esqr Irish papist	In Clane together wth. a parcell of land in Maudlins	091	00	00	Arrable Meadow	87 04		21	13	00
Nicholas Wogan of Rathcoffie Esqr Irish Papist	In Clane	128	00	00	Arrable Meadow	72 08	Shrubbywood 48	30	00	00

Parrish of Clane

(3)

### BARONY OF CLANE

		PARRIS	H OF CLANE		(4)
Name of the Proprietor & his Qualificacon	Name of the Towne and lands	Number of Acres by Estimate of ye Country	Lands profitable & ye quantitie of it.	Land unprofit- able & wast	Vallue of ye said lands as they were let or worth to be let in ye yeare 1640.
James Eustace of Clongowswood Esqr Irish papist	In Clane	A. R. P. 24 00 00	Arrable 24		£ s. d. 09 00 00
Garrett Sutton of Richardstowne Irish Papist	In Clane	09 00 00	Arrable 09		01 .07 00
Robert Rochford of Kilbride Esqr. Irish papist	In Clane	013 00 00	Arrable ot‡ [So]		00 15 00
Morice fitz Gerrald of Osterstowne Esqr. Irish Papist	in Clane	05 00 00	Arrable 05		01 05 00
Edward Peirce of Keapock Protestant	in Clane	07 00 00	Arrable of Meadow oi		01 10 00
Symon Luttrell of Luttrelstowne Esqr. Irish papist	in Clane	55 00 00	Arrable 55		13 15 00
Thomas Fitz Gerrald of Clane Irish Papist	in Clane	22 00 00	Arrable 20 Meadow 02		03 06 00
		PARRISH	OF CLANE		(5)
Name of the Proprietor & his Qualificon	Name of ye Towne & lands	Number of Acres by Estimate of ye country	Land profitable & the quantiti of it.	Land unprofitable and Wast.	Vallue of ye said lands as they were let or worth to be let in ye yeare 1640.
James Rochfort of Clane Irish Papist	In Clane	A. R. P. $02\frac{1}{2}$ 00 00	Arrable 02 Meadow 0 <sup>1</sup> / <sub>2</sub>		00 10 00

#### PARISH OF CLANE

The lands of Clane aforesaid Meare on ye East from ye lands of Richardstowne and Irishtowne unto ye River of Liffie from thence to ye Bridge of Clane over the said River of Liffie from thence to ye lands of Newtowne neare Clane from thence to ye Lands neere Keapock on ye West the said lands, meare from a Lane called Borrebridy, to ye lands of Balline Coppagh from thence to ye lands of Clongowswood On the North from the lands of Clongowswood, to ye Lands of Richardstowne And on ye South ye said lands Meare from ye Lands of Keapock to a Streame called Shrohanenynny, and from thence to a Lane called Borrebridy.

There are upon ye lands of Clane aforesd foure Castles, whereof one belongeth to ye Earle of Kildare. Two of them with two Halls adjoyneing to them, belonged unto Thomas fitzGerrald of Clane aforesaid, and the fourth belonged unto Sr. John Dungan of Castletowne Papist.

Upon ye aforesaid lands of Clane there are to Mills, one of which belonged unto William Sarsfeild of Lucan & ye other belonged unto Nicholas Wogan of Rathcoffie Esqr. both of which Mills are now wast.

There is belonging unto ye towne of Clane one hundred Acres of Pasture which Lyeth in Comon betweene ye sevall Inhabitants of ye said Towne, the Vallue of which Comons is included in ye Vallue of ye severall proprieties.

#### Lease

a 14

William Dixon Esqr. Protestant Claimeth ye 24 Acres in Clane aforesaid belonging unto James Eustace of Clongowswood Esqr as parcell of ye Mannour of Waynham By vertue of a fine & divers deeds made by the said James Eustace in ye 1640 and 1641 unto Sr. Robert Dixon knt. his heires & assignes, for ye terme of ninety & nine yeares As by the said Fine, & Deeds produced before us more fully appeareth-

#### PARRISH OF CLANE

Name of the Proprietor & his Qualificacon	Name of the Towne & lands	Number of Acres by Estimate of ye Country	Land profitable & ye quantitie of it	Land un- profitable and wast.	Vallue of ye said lands as they were let or worth to be let in ye yeare 1640
William Sarsfeild of Lucan Esq <sup>re</sup> Irfsh papist	Ballinecappagh	214 00 00	Arrable 160 Meadow 014 Pasture } 030 heathe }	A. Bogg 10	<i>li s. d.</i> 024 00 00
Symon Luttrell of Luttrellstowne Esq <sup>re</sup> Irish papist	In Ballinecappagh	003 00 00	Arrable 03		00 15 00

Ballinecappagh aforesaid meareth on ye East from ye Lands of Ballinebooly to ye lands of Clane from thence to ye Lands of Keapock, on ye West it meareth from ye lands of Beataghstowne, to a lane called Borevicteery, On ye North from ye said land of Borevicteery to ye lands of Ballynebooly. And on the South the said lands of Ballynecappagh meare from ye lands of Keapock to ye lands of Curribills and from thence to ye lands of Beataghstowne aforesaid.

There is upon ye Lands of Ballynecappagh one Castle which is very much decayed.

(6)

#### BARONY OF CLANE

		PARRISH	OF CLANE		(7)
Name of ye Proprietor & his Qualificacon.	Name of ye towne & lands	Numbr of Acres by Estimate of ye Country.	Land profitable & ye quantity of it.	Land un- profitable and wast.	Vallue of ye said Lands as they were let or worth to be let in ye yeare 1640.
NOTE.—George Aylmer of Hartwell Esq <sup>re</sup> Retourned a Protestant by ye Jury, But knowne to have Continued with ye Rebells in ye First year of ye Rebellion & to have gone to Mass wth. y <sup>m</sup> died a papist & bred up all his Children papist.	The one Moyety of Kilmurry	169 00 00	Arrable ofo Meadow oo4 Pasture heath o40	A. Shrubbywood o5 Red Bogg 60	li s. d. 10 00 00

The said Moyetie of Kilmurry meareth on ye East from a Mount called Motteneconne to ye Lands of Betaghstowne. On ye West from ye lands of Stablerstowne, to ye Lands of Downmurchill from thence to ye Northside of ye Lane called Borenepoutleraght & from thence to a Streame called Shrohaneclounagh, On ye North ye said Moyetye of Kilmurry meareth from ye said Streame called Shrohaneclounagh to a parcell of Shrubbywood called Curraghbreane, from thence to ye aforesaid Mount called Mottenecoma And on the South it meareth from ye Lands of Beataghstowne, to ye Middle of the Red Bogg, and from thence to ye Lands of Stablerstowne.

#### PARRISH OF CLANE (8) Numbr of Acres Name of the Name of Land profitable Land un-Vallue of the said Proprietor & the towne by Estimate of & ye quantitie profitable and Lands as they were & lands of it let or worth to be his Qualificacon ye Country wast let in ye yeare 1640. William Sarsfeild Arrable 160 li A. R. P. A . S. d. of Lucan Esqre Keapock 236 Meadow 006 Shrubbywood o6o 00 00 30 00 00 Irish papist Pasture OIO George Fitz Gerrald Earle Α. R. P. of Kildare Keapock Arrable 01 - 08 - 00 OI2 00 00 12 Protestant

Keapock meareth on ye East from ye Lands of Clane to ye Lands of Newtowne from thence to ye Lands of Fleshtowne. On ye from West ye Lands of Currihills to ye Lands of Ballynecappagh On the North from ye lands of lands of Ballynacappagh to ye Lands of Clane and on the South from ye Lands of Fleshtowne, to ye Lands of Long-towne, and from thence to ye Lands of Currihills.

The aforesaid land of Keapock have a Comon of Turbary upon the Red Bogg of Ballinecappagh.

### PARISH OF CLANE

#### PARRISH OF CLANE

Name of the Proprietor & his Qualificacon.	Name of the Towne & lands.	Numbr of Acres by Estimate of ye Country	Land profitable & ye Quantity of it.	Land un- profitable and wast.	Vallue of ye sd. Lands as they were let or worth to be let in ye yeare 1640.		
Christopher Eustace of Newland Esqre Irish papist	Newtowne	A. R. P. 163 00 00	Arrable 150 Meadow 103 Pasture heath 010		li s. d. 36 04 00		

Newtowne aforesaid meareth on the East from a parcell of Land in Clane neere the River of Liffie called Clonychane to ye Lands of Barrettstowne, On ye West from ye Lands of Keapock to ye Highway called Crostany On ye North from ye said Highway of Crostany to ye said Parcell of Land called Clonychane, And on the South it meareth from ye Lands of Barrettstowne to ye Lands of Hoarstowne, from thence to ye Lands of Fleshtowne & from thence to the Lands of Keapock aforesaid.

There is upon ye lands of Newtowne one Castle with an Hall thereunto Adjoyning.

There is also upon ye said Lands one Corne Mill which in ye yeare 1640 was worth five pounds p Añn.

James Eustace of Clongowswood Esqre Irish papist	Ballinebooly	A. 40	R. 00	P. 00	Arrable Meadow Pasture	A. 30 02 03	1		<i>li s. d.</i> 04 - 10 - 00
---	--------------	----------	----------	----------	------------------------------	----------------------	---	--	---------------------------------

Ballinebooly meareth on ye East from a Streame called the Blackfoard to ye Lands of Ballinecappagh; On ye South from ye said Lands of Ballinecappagh to ye Lands of Beataghstowne. On the West from ye Lands of Beataghstowne to ye Lands of Birtchballagh And on ye North from ye lands of Birtchballagh to ye Streame called Blackford first menconed.

#### PARRISH OF CLANE

(10)

Name of the Proprietor & his Qualificačon	Name of the Towne & lands	by Estimate of & ye quantitie prof		by Estimate of & ye quantitie		Land un- profitable and wast.			Vallue of the said Lands as they were let or worth to be let in ye yeare 1640.			
W <sup>m</sup> Sarsfeild of Lucan Esqre. Irish papist	Beaghtaghstowne	А. 166	R. 00	P. 00	Arrable Meadow Pasture Cõm	A. 80 06 60	Bogg		20	<i>li</i> 12	s. 00	<i>d.</i> 00

Total number of	Acres of	ye afo	presd. ]	Lan	d pro	fitable		Land	l unp	rofitable
	А.	R.	P. }.	А.	R.	Ρ.		А.	R.	Ρ.
Parrish of Clane	is 15384	. 00 .	00 ]	13354	00	00	and	203	00	00

Beataghtowne aforesaid meareth on the East, from ye lands of Ballinebooly to ye lands of Ballinecappagh On the West from ye Middle of ye Red Bogg to ye lands of Killmurry, On the North from the Lands of Kilmurry, to ye Lands of Ballinebooly, And on the South from the Lands of Ballinecappagh to ye middle of the Reg Bog aforesaid

(9)

THE PARRISH OF BRIDES CHURCH meareth on ye East from ye Lands of Newtowne in this Barrony of Clane neare ye River Liffie to Brides Church neare ve said River from thence to ye Foard of Castlekeely in ye said River of Liffie, from thence to a Weare called Wogans Weare in ye said River of Liffie and from thence to the lands of Carough, On the West ye said Parish of Brides Church, meareth from ye Lands of Kilbegg to ye Lands of Longtowne and from thence to a Foard commonly Achepaddin On ye North ye said Parrish meareth from ye said Foard of Achepaddin to ye lands of Hoarestowne, from thence to ye lands of Newtowne aforesaid And on ye South ye aforesaid Parrish of Brides Church, meareth from the lands of Carough, to ye lands of Downeower from thence to ye Lands, to ye lands of Whitestowne & from thence to ye Lands of Kilbeggs aforesd.

Name of the Proprietor & his Qualificacon	Name of towne & lands.	Number of Acres by Estimate of ye Country.	Land profitable & ye quantiti of it.	Land un- profitable and wast.	Vallue of the said lands as they were let or worth to be let in ye yeare 1640.
Christopher Eustace of Newland Esqr. Irish papist		A. R. P. 232 00 00	Arrable 180 Meadow 012 Pasture heath 040		<i>li s. d.</i> 40 00 00
William Golborne Esqr late Arch- deacon of Kil- dare Irish papist <sup>1</sup>	Name of the towne & lands	Numbr of Acres by Estimate of ye Country	Land profitable & ye quantitie of it	Land unprofitable and Wast	Value of the sd. Lands as theywere Let or worth to be Let in the year
	In Barretstowne	13 - 00 - 00	Arrable 13		1640. 03 - 05 - 00
Christopher Eustace of Newland Esqr Irish Papist		66 - 00 - 00	Arrable 60 Pasture he[ath] 06		05 - 00 - 00

Parish of Brides Church

Ballardseix

(12)

(11)

Barrettstowne aforesaid meareth on the East from the Lands of Newtowne neere Clane to ye Lands of Castlekeely, On the West from ye Lands of Ballardseix to ye lands of Fleshtowne, & from thence to the Lands of Hoars towne, On the North from the Lands of Hoarestowne to the lands of Newtowne aforesaid, And on the South from the Lands of Castlekeely to ye Lands of Corkins parcell of Landanstowne And from thence to the Lands of Ballardseix aforesaid.

<sup>1</sup>Quaere, Irish Papist; William Golbourn, Archdeacon of Kildare was consecrated bishop of the diocese in 1644; ob. 1650. Cotton's Fasti Eccl. Hib. vol II, p. 232.

#### PARISH OF BRIDESCHURCH

There is upon the aforesaid lands of Barrettstowne one Castle.

Note.-There is in the Bogg of Carough one Turffe banke belonging to ye. aforesaid lands of Barrettstowne.

Nore.—Christopher Golborne of Kildare Protestant, Claimeth, the aforesaid thirteene Acres of Arable land in ye feilds of Barrettstowne, as his inhritance together with the Tithes thereof By vertue of a Deed, made by Thomas Potts of New Abbey in the yeare, 1626, unto Wm Golborne deceased Father unto the said Christopher as by the said Deed produced before us more att Large appeareth.

Ballardseix aforesaid meareth on ye East from the Lands of ffleshtowne to the lands of Barrettstowne & from thence to ye Lands of Corkins, On ye West from the lands of Laundanstowne to a ffoard called Aghepaddin, On the North from the said ffoard of Aghepaddin, to the Lands of ffleshtowne aforesaid And on the South from ye lands of Corkins to ye lands of Laundanstowne aforesaid.

Name of the Proprietor & his Qualificacon	Name of the towne & lands	Number of Acres by Estimate of ye Country	Land profitable & ye quantitie of it.	Land un- profitable and wast.	Vallue of the said lands as they wer lett or worth to be let in ye yeare 1640.
Nicholas Wogan of Rathcoffie Esqr Irish Papist	Castlekeely	A. R. P. 203 00 00	Arrable 160 Meadow 003 Pasture heath 040		<i>li s, d.</i> 40 00 00

Castlekeely aforesaid meareth on ye East from the lands of Barrettstowne to the River of Liffie from thence to ye Lands of Gingestowne. On the West from ye Lands of Downeower to the lands of Corkins, On the North from the lands of Corkins to the Lands of Barrettstowne, And on ye South from ye Lands of Gingestowne, to ye Lands of Carough And from thence to the Lands of Downeower.

There is upon the Lands of Castlekeely one Mill which is now ruined.

W <sup>m</sup> fitz Gerrald of Blackhall Esqr Irish papist	Laundanstowne & Corkins pcell thereof	А. 209	R. 00	P. 00	Arrable Meadow Pasture heath	A. 157 012 040			li 39		s. 05	<i>d</i> .
--	---	-----------	----------	----------	------------------------------------	-------------------------	--	--	----------	--	----------	------------

Totall Numbr. of Acres of	Land profitable	Land unprofitable	
the aforesaid Parish of	A. R. P.	A. R. P.	
Brides Church is	723 : 00 : 00	00 : 00 : 00	

NOTE.—George Carre for and on the behalfe of  $W^m$  Earle of Strafford claimeth six Acres of Land in ye feilds of Laundanstowne, as the Inheritance of the said Earle, it Lyeing next to the Lands of Downcower and late in the possession of  $W^m$  fitz Gerrald.

The aforesaid lands of Laundanstowne, and Corkins meare, on ye East from the Lands of ffleshtowne, to ye lands of Ballardseix, & from thence to the Lands of Castlekeely. On the West from the Lands of Whitestowne to the lands of Kilbeggs, And from thence to the Lands of Longtowne On the North from the Lands of Longtowne, to the Lands of Fleshtowne And on the South from the Lands of Castlekeely, to ye Lands of Carough from thence to the Lands of Whitestowne aforesaid.

#### PARRISH OF BRIDES CHURCH

(14)

There is upon the aforesaid lands of Laundanstowne one Demolished Castle,

THE PARRISH OF KILBEGGS meareth on the East from a Streame, comonly called the floard of ffleshtowne to the lands of Newtowne neare Clane from thence to ye Lands of Barrettstowne, and from thence to Laundanstowne On the West the said Parrish of Kilbeggs meareth from a meare within the Red Bogg, called Glangowle to a Meare in the said Redd Bogg called Loughgurry, and from thence to the Lands of Ballynecappagh On the North the said Parrish, meareth from the Lands of Ballynecappagh to ye Lands of Keapock, and from thence to ye aforesaid floard of Fleshtowne, And on the South the said parish of Kilbegs meareth from the Lands of Laundanstowne, to the Lands of Downeour from thence to the gutt or firench called the Munny, from thence to ye Lands of Downeings, and from thence to ye aforesaid meare in the Redd bog called Glangowle.

### Parrish of Kilbeggs

Name of the Proprietor & his Qualificacion	Name of the towne & lands	Numbr of Acres by Estimate of ye Country	Land profitable & the quantitie of it.	Land un- profitable & wast.	Vallue of the said lands as they were let or worth to be let in ye yeare 1640.
Sr. John Dungan of Castletowne Knight Irish papist	Kilbeggs	A. R. P. 236 00 00	Arrable 180 Meadow 006 Pasture Comon 030	A. Red Bogg 20	li s. d. 30 00 00
The sd. Sr. John Dungan knt.	Currihills	A. R. P. 135 00 00	Arrable 85 Meadow 02 Pastr heath 20	Shrubbywood o8 Red Bogg 20	27 18 00
The said Sr. John Dongan knt.	Longtowne	A. R. P. 174 <sup>1</sup> / <sub>2</sub> 00 00	Arrable 120 Pastr. heath 040 Meadow 0021	Red Bogg 12	20 00 00

(15)

#### PARISH OF KILBEGGS

#### PARRISH OF KILBEGGS

Name of the Proprietor & his Qualificačon	Name of the towne & lands	Number of Acres by Estimate of ye Country			Land profitable & ye quantitie of it.		Land un- profitable and wast.			Vallue of the said lands as they were let or worth to be let in ye yeare 1640.		
Symon Luttrell of Luttrellstowne Esqr Irish papist	In Longtowne aforesaid	A. 07	R. 00	P. 00	Arrable	а. 07	-		. 1	li or	s. 15	<i>d</i> . 00

The aforesaid Townes & lands of Kilbeggs, Currihills, and Longtowne meare on the East from ye Lands of Keapock to ye lands of ffleshtowne, and from thence to the Lands of Laundanstowne On the West from the Red Bogg, betweene Currihills and Ballynefae to ye Lands of Ballynecappagh. On the North from the Lands of Ballynecappagh to the Lands of Keappock aforesaid. And on the South from the Lands of Laundanstowne to the Lands of Whitestowne from thence to ye Lands of Downeings and from thence to the Middle of the Red Bogg betweene Currihills and Ballinefae.

There is upon the Lands of Kilbeggs one Castle.

There is also eupon the Lands of Currihills, aforesaid one broken Castle.

There is one Ash Parke upon ye Lands of Currihills aforesaid wch. is valued to be worth Tenne pounds.

W <sup>m</sup> ffitz Gerrald of Blackhall Esq. Irish papist	Whitestowne	A. 23	R. 00	P. 00	Arrable		А. 23			h 05	s. 15	<i>d</i> . 00
The said W <sup>m</sup> ffitz Gerrald	ffleshtowne	122	00	00	Arrable Meadow Pasture heath	}	100 010 008	Shrubbywood	04	15	00	00

W<sup>m</sup> fitz Gerrald Esqr consist of 145  $\}$  141 00 00 and 04 00 00

[acres]

#### PARISH OF KILBEGGS

Name of the Proprietor & his Qualificacon	Name of the towne & lands.	Number of Acres by Estimate of ye Country.			Land un- profitable and wast <sup>2</sup> [So] <sup>1</sup>		Land un- profitable and wast,		Vallue of the said lands as they were let or worth to be let in ye yeare 1640.		
Symon Luttrell of Luttrellstowne Esqr Irish papist	In ffleshtowne aforesaid	А. 03	R. 00	р. 00	Arrable	А. 03		-	<i>li</i> 00	s. 15	<i>d</i> . 00

Whitestowne aforesaid meareth on ye East from the Lands of Laundanstowne to ye Lands of Downeower, On the West from the Lands of Downeings to ye Lands of Kilbeggs, On the North from the Lands of Kilbeggs, to ye Lands of Laundanstowne, And on the South from the Lands of Downeower to the Lands of Downeings aforesaid.

Fleshtowne aforesaid meareth on the East from the Lands of Newtowne to the Lands of Hoarestowne, and from thence to the Lands of Barrettstowne on the West from the Lands of Laundanstowne, to ye Lands of Longtowne, and from the Lands of Keapock. On the North from the Lands of Keapock, to the Lands of Newtowne afore<sup>sd</sup>. And on the South from the Lands of Barrettstowne, to ye Lands of Laundanstowne aforesaid.

<sup>1</sup> In error for "Land profitable & ye quantity of it"

(16)

(17)

#### BARONY OF CLANE

The aforesaid Parrish of Kilbeggs consist of		A. 666	R. 00	P. 00		and	A. 64	R. 00	P. 00						
Morrice fitz- Gerrald of Osbers- towne Esquire Irish papist	Hoarest		30 d prof	00	00	Arra	ble Land 1		itable	-	-	0	7	10	00

Hoarestowne aforesaid meareth on the East; from the Lands of Newtowne to ye Lands of Barrettstowne; On the West from the Lands of fflestowne, to ye Blackford, betwixt Hoarestowne, & Newtowne. On the North from the said Blackford, to ye Lands of Newtowne And on the South from the Lands of Barrettstowne to the lands of Fleshtowne aforesaid.

(19)

THE PARRISH OF CAROUGH meareth on ye East from ye Lands of Castlekeely to ye Bridge of Carrough over ve River of Liffie, from thence to a Bush called Skeaghnesleboy upon the lands of Halverstowne, beyond ye aforesd. River of Liffie On the West the said Parrish of Carough meareth from the Lands of Ballivarry, to ye Lands of Ouldtowne from thence to the Lands of Newtowne, neere Downeower, and from thence to ye Lands of Downeings, On the North ye said Parrish of Carough meareth from the Lands of Downeings, to the Lands of Kilbeggs, from thence, from thence to ye Lands of Whitestowne from thence to ve lands of Laundanstowne & Corkins, and from thence to ye lands of Castlekeely And on the South the aforesaid Parish of Carough meareth from the aforesaid Bush called Skeaghesleboy on the Lands of Halverstowne to a place comonly called the Blackbogg neare Siginstowne in the Barrony of Nass from thence to a floard called Casheneskehy in ye aforesd. River of Liffie. and from thence to the Lands of Ballivarry aforesaid.

Name of the Proprietor and his Qualificacon	Name of the towne & lands		er of stima Count	te of	Land profit & the quan of it.		pro	nd un- ofitable wast.	lands let or	as the worth	ne said by were n to be yeare
W <sup>m</sup> Earle of Strafford protest.	Carough & Yeomanstowne pcell thereof	A. 450	R. 00	P. 00	Arrable Meadow Past heath	240 010 200	-		<i>li</i> 76	s. 10	d. 00
The said Earle of Strafford	Gingerstowne	A. 234	R. 00	Р. 00	Arrable Past heath	100 134	-		36	II	00

### Parrish of Carough

#### PARISH OF CAROUGH

Name of the Proprietor and his Qualificacon	Name of the towne & lands	Number by Est ye Co	timat	te of	Land profitable & the quantitie of it.	Land un- profitable and wast.	Lands let or	as the worth	he said by were to be yeare
W <sup>m</sup> Earle of Strafford Protestant	Downewer	A. 400	R. 00	P. 00	Arrable 160 Pastureheath 240		£8.58.	s. 00	<i>d.</i> 00
The said Earle of Stafford	Halverstowne	, 86	00	00	Arrable 80 Meadow 01 Pasture he[ath] 05		20	10	06

PARRISH OF CAROUGH

Totall of the aforesaid Lands belonging to ye A. R. P. Earle of Strafford is AIT70 00 00

The aforesaid Townes and Lands of Carough Gingerstowne, Downeower and Halverstowne together with Newtowne & Ouldtowne, in ye Parish of Downeings, all adjoyneing together and of the Earle of Straffords Estate, Meare on the East, from the Lands of Castlekcely to ye Bridge of Carough over the River of Liffe, from thence to ye Lands of Osberstowne from thence to the Lands of Sigginstowne in the Barrony of Naas, from thence to the Lands of Newhall, from thence to ye ffoard called Casheneshehy, and from thence to the Lands of Ballivarry, On the West from the Lands of Downeings to the lands of Whitestowne, and from thence to the Lands of Cartila Castlekcely, and from thence to the Lands of Cartila, and from thence to ye I cands of Castlekcely, aforesaid And on the South, the aforesaid lands meere, from the Lands of Ballivarry, to a lake comonly called Cantwells lake, from thence to a place in the Redd Bogg called Dowgerry, and from thence to ye Lands of Downeings aforesaid.

Note.—There belongeth to the aforesaid Townes of Carough, Gingerstowne, Downeower and Halverstowne, Six Hundred Acres of Red Bogg which is vallued to be worth fifteene pounds per Annum.

#### PARRISH OF CAROUGH

There is upon the aforesaid lands of Carough, one Mill, which is now ruinated, and wast

There is upon the Lands of Downeower, aforesaid, one Castle with a Demolished Hall thereunto adjoyneing.

George Carre for and on the behalfe of the aforesaid W<sup>m</sup> Earle of Strafford claimeth the aforesaid townes and Lands of Carough, Gingerstowne, Downeower and Halverstowne, as the sd. Earle his inheritance/

Name of the Proprietor & his Qualificacon	Name of the towne & lands.	Number of Acres by Estimate of ye Country.	Land profitable & the quantitie of it.	Land un- profitable and wast.	Vallue of the sai townes and Lan as they Let o worth to be Le in ye yeare 1640
Adam Missett of Stuckens Irish papist	Stuckins	A. R. P. 74 00 00	Arrable 60 Meadow 04 Pasture heath 06	A. Shrubbywood 4	£ s. d. 16 07 00
Totall number of A Parish of Carough i	A. R. P.	} A.	profitable R. P. 00 00 and	Land unprofitable A. R. P. 04 00 00	

Stuckens aforesaid meareth on the East; from a high Tree or Bush on the Lands of Downewer, to ye Lands of

Carough, and from thence to ye Redd Bogg On the West from the Lands of Ouldtowne, to the Lands neare the Towne of Downeower, to the aforesaid High Tree on ye lands of Downeower, And on the South from the Red Bogg to the lands of Ouldtowne afosesaid.

157

(20)

(21)

THE PARRISH OF DOWNEINGS meareth on the East, from a place called Glangowle, to the lands of Kilbeggs, from thence to the Lands of Whitestowne, from thence to the Lands of Downeower from thence to the lands of Stuckens, from thence to the Lands of Carough, and from thence to a Lake comonly called Cantwells Lake in the Red Bogg, on the West with the Parish of Downeings. meareth from the Lands of Blackwood, to a Streame called, Aghcollemgenchane, On the North the said Parish of Downeings, meareth from the said Streame, called Aghcollengomgenchane, to Glangowle aforesaid, And on the South the aforesaid Parrish of Downeings, meareth from the aforesaid Lake called Cantwells Lake in the Red Bogg to a Lake called Galliglasse Lake in the said Bogg, from thence to a Streame called Blackwater and from thence to the lands of Blackwood aforesaid.

Name of the towne & lands.	by E	stima	te of		Land un- profitable & wast.	sa they wo	were th to	ds as let or be let
Downeings	а. 364	R. 00	P. 100	Meadow 004	Shrubbywood 20	6		<i>d.</i> 00
A parcell of Land in Downeings called Wises- lands.	010	00	00	Arrable 10		03	10	00
	the towne & lands. Downeings A parcell of Land in Downeings called Wises-	the towne & lands.by E theDowneingsA. 364A parcell of Land in Downeings called Wises-oro	the towne & lands.by Estima the CountDowneingsA. R. 364 00A parcell of Land in Downeings called Wises-010 00	the towne & lands.by Estimate of the Country.DowneingsA. R. P. 364 00 '00A parcell of Land in Downeings called Wises-010 00 00	the towne & lands.by Estimate of the Country.and ye quantitie of it.DowneingsA. R. P. 364 00 000Arrable 240 Meadow 004 Pasture heath 060A parcell of Land in Downeings called Wises-010 00 00Arrable 10	the towne & lands.     by Estimate of the Country.     and ye quantitie of it.     profitable & wast.       Downeings     A. R. P. 364 00 '00     Arrable 240 Meadow 004 Pasture heath 060     A. Red Bogg 40       A parcell of Land in Downeings called Wises-     010 00 00     Arrable 10	the towne & lands.by Estimate of the Country.and ye quantitie of it.profitable & wast.sa they won in yeDowneingsA. R. P. 364 00 00Arrable 240 Meadow 004 Pasture heath 060A. Shrubbywood 20 Red Bogg 40A. 67A parcell of Land in Downeings called Wises-010 00 00Arrable 10 O 02	the towne & lands.by Estimate of the Country.and ye quantitie of it.profitable & wast.said land they were worth to in ye yeardDowneingsA.R.P.3640000A parcell of Land in Downeings01000A parcell of Land in Downeings01000A rrable Land in Lowneings01000Arrable Land Wises-01000Arrable Land100210

### Parrish of Downeings

#### PARRISH OF DOWNEINGS

(24)

Downeing aforesaid meareth on the East, from the Lands of Kilbeggs to the Lands of Whitestowne, from thence to the Lands of Downeower, and from thence to the lands of Newtowne neare Downeower. On the West from the Lands of Blackwood to the middle of the said Bogg meareing betwixt the said lands of Downeings and the Lands of Ballinefae. On the North from the said Red Bogg, to the Lands of Kilbeggs aforesaid. And on the South from the Lands of Newtowne to the Lands of Moode, from thence to ye Lands of Graiges And from thence to ye Lands of Blackwoods aforesaid.

There is upon the lands of Downeings formerly belonging to the aforesaid William Wogan one Hall of Lime and Stone wth. two Orchards thereunto belonging.

(23) 1

### PARISH OF DOWNEINGS

Name of the Proprietor & his Qualificačon	Name of the towne & lands.	Number of Acres by Estimate of the Country.	Land profitable & ye quantitie of it.	Land un- profitable & wast.	Vallue of the said lands as they were let or worth to be let in ye yeare 1640.
Morrice fitz Gerrald of Graiges Irish' Papist.	In Graiges	A. R. P. 122 00 00	Arrable 60 Meadow 02 Pasture heath 20	A. Red Bogg 40	£ s. d. 17 16 00
Morrice ffitz Gerrald of Kilmoage Esqr Irish papist	In Graiges	61 00 00	Arrable 30 Meadow 01 Pasture 10	Red Bogg 20	08 - 18 - 00
The said lands of G consists of 123	raiges 1	and profitable A. R. P. 23 00 00 a		ble <sup>2,</sup> o	
		PARRISH O	F DOWNEINGS		(25)
Name of the Proprietor & his Qualificacon	Name of the towne & lands.	Number of Acres by Estimate of the Country	Land profitable & ye quantitie of it.	Land un- profitable & wast.	Vallue of the sd lands as they were let or worth to be let in ye yeare 1640.
Morrice fitz Gerrald of Kilmoage Esqr Irish Papist	Moode	A. R. P. 40 00 00	Arrable 30 Meadow 01 Pasture heath 04	A. Red Bogg 05	£ s. d. 08 01 06
	ds of Newtowne	to the Redd Bogg a ands of Downeings	and from thence to y aforesaid.	Lands of Newtowne re Lands of Graiges	And on the North
	1	PARRISH	F DOWNEINGS	1	(26)
Name of the Proprietor & his Qualificacon	Name of the towne & lands	Number of Acres by Estimate of the Country	Land profitable and the quantitie of it.	Land un- profitable & wast	Vallue of the sd. lands as they were let or worth to be let in ye yeare 1640.
William Earle of Strafford	Newtowne	A. R. P. 235 00 00	Arrable 120 Pasture heath 015	A. Redd Bogg 100	£ s. d. 20 00 00

Protestant													
The said Earle of Strafford	Ouldtowne	251	00	00	Arrable Meador Pastur	w	120 003 1 020	Shrubby Red Bo		008	35	OI	00
				Lan	d profit	able		Land	unprot	fitable			
Totall of the afores	aid lands of New	towne ]		Α.	R.	A.		А.	R.	P.			
& Ouldtowne is 48 Totall of the afores		3		278	00	00	and	208	00	00			
of Downeings is 10	and the second of the		1 0	750 uaere,	00 183 ac	oo res.	and	333	00	00			

#### BARONY OF CLANE

The aforesaid townes and lands of Newtowne and Ouldtowne together with Carough Gingerstowne, Downeower and Halverstowne, being all of the Earl of Straffords Estate, and adjoyneing the one to ye other meare on the East from the Lands of Castle – Keely to ye Bridge of Carough over the River Liffye, from thence to the lands of Osberstowne, from thence to ye Lands of Sigginstowne in the Barony of Naas from thence to the Lands of Newhall, from thence to Casheneskehy And from thence to ye Lands of Ballyvarry. On the West with the aforesaid Lands meere from the lands of Downeings to the lands of Whitestowne and from thence to the Lands of Laundanstowne, On the North the aforesd. meare from the Lands of Laundanstowne to ye Lands of Corkins and from the sd. Lands of Corkins to ye Lands of Castlekeely aforesaid And on the South the aforesaid lands, of Newtowne, Ouldtowne, Carough, Gingerstowne.

#### PARRISH OF DOWNEINGS

(27)

 $(29)^{1}$ 

Downeower and Halverstowne meare from the Lands of Ballyvarry aforesd. to a Lake comonly called Cantwells Lake, from thence to a place in ye Redd Bogg called Dowgerry, and from thence to ye Lands of Downeings aforesaid.

Claime

The aforesaid lands of Newtowne and Ouldtowne are Claimed by George Carr for and on the behalfe of the Earle of Strafford as the said Earle his Inheritance.

THE PARRISH OF TYMOCHOE meareth on the East from a place called Glashenvecher, to a place called Glashengollane in the Redd Bogg, from thence to ye Lands of Guiltowne from thence to ye Lands of Garvocke from thence to a place in the Redd Bogg called Glashenekyhy, from thence to a Streame called Aghcollongemcham, from thence to ye Lands of Downeings and from thence to ye Lands of Graiges On the West the said Parish of Timochoe meareth from a Brooke in the Red Bogg called Coshechilly, to a place called Black Dicth, On the North the said parrish meareth from the said place called Black Ditch to a place called Glashenvecker aforesd. And on the South the aforesd. of Timochoe meareth from the Lands of Graiges aforesaid, to a Streame called the Blackwater, from thence to a Lake called Loughnetorrenny and from thence to a Brooke in the Red Bog aforesaid called Coshechilly.

Name of the Proprietor and his Qualificacon	Name of the Towne & lands	Ac Est	mbr res by imate Count	of	Land pr able & quantit of it.	the tie	Land un profitable & wast.	e	Vallue of t lands as the let or wort let in ye 1640		hey were th to be yeare	
Thomas ffitz Gerrald of Clanbolge Esqr Irish papist	Tymochoe together wth. Derrymychonny Derrylaagh Derrylane Derrivarke Gleggencapple Derrycullen Bellenea and Dowgerry small parcells of Tymochoe aforesaid	А. 998	R. 00	P. 00	Arrable Meadow Pasture	A. 333 007 050	Shrubbywood Red Bogg	A. 008 609	£ 103	s. 13	<i>d.</i> 00	

#### PARISH OF TYMACHOE

#### PARRISH OF TYMOCHOE

Tymochoe aforesaid together with the severall Townes of Garvocke Giltowne and Derricorbe, all of the Parrish of Ballynefae and the aforesaid ffitz Gerrald his Estate meare on the East from the lands of Donmurchill, to ye Lands of Stablerstowne meareing in the Red Bogg, from thence to ye Lands of Ballynefae and from thence to a place called Glashebane, On the South from the said Lands called Glashebane to ye Midle of the Red Bogg meareing betwixt the Lands of Garvock and Courtduffe, from thence to the Lands of Hodgestowne, from thence to ye lands of Cowlecarrigon, from thence to a place called Black ditch in the Red Bogg On the West the aforesaid lands meare from the said place in the Red Bogg called Black Ditch, to Glashenvecher in ye Red Bogg, from thence to Glashengolane in the said Red Bogg, from thence to a place called Agheengeeragh, from thence to a place called Ownecrossy And on the North from Ownecrossy, to ye Lands of Donmurchill aforesaid.

There is upon the aforesaid lands of Tymochoe, one broken Castle.

Name of the Proprietor and his Qualificacon	Name of the towne and lands	Number of Acres by Estimate of the Country	Land profit- able and the quantitie of it.	Land un- profitable and wast	Vallue of the said lands as they were let or worth to be let in ye yeare 1640.		
Phillipp fitz Gerrald of Carrick Irish Papist	Hodgestowne	A. R. P. 170 00 00	Arrable 120 Pastu <sup>r</sup> he[ath] 030	A. Red Bogg 20	<i>li s. d.</i> 30 00 00		

Hodgestowne aforesaid meareth on ye East from the lands of Giltowne to the lands of Garvock, and from thence to the Lands of Courtduffe. On the West from ye Lands of Tymocho, to knockeballinlug. On the North from Knockeballinlug to ye Lands of Giltowne, And on the South from the lands of Courtduffe of Cowlecharrigan And from thence to the lands of Tymochoe aforesaid.

		PARRISH C	F TYMOCHOE		(31)	
Name of the Proprietor & his Qualificacon	Name of the towne and lands.	Number of Acres by Estimate of the Country.	Land profit- able and the quantitie of it.	Land un- profitable and wast.	Vallue of the said lands as they were let or worth to be let in ye yeare 1640.	
Edward Dungan of Blackwood Esqr Irish papist	Cowlecharrigon	A. R. P. 210 00 00	Arrable 080 Meadow 004 Pasture heath 020	A. Shrubbywood oo6 Red Bog Ioo	£ s, d. 040 00 00	
The said Edward Dungan Esqr	Courtduffe	242 00 00	Arrable 120 Meadow 002 Pastur heath 020	Red Bogg 100	030 00 00	
The said Edward Dungon of Blackwood Esqr.	Blackwood	287 00 00	Arrable 060 Meadow 007 Pastur heath 020	Shrubbywood 100 Red Bogg 100	027 II 00	
Totall of the aforesai Edward Dongan is Totall of the afores 1907 acres	739 Acres		\$ 333 00	ble Land un P. A. oo and 406 oo and 1034	profitable R. P. 00 00	

#### (30)

#### BARONY OF CLANE

The aforesaid Lands of Cowlecharrigon. Courtduffe and Blackwood meare on the East from the middle of ve Red Bogg betweene Courtduffe and Garvocke to the lands of Downeings, and from thence to the lands of Graiges On the West the said lands meare from a place called Black Ditch to the lands of Tymochoe and from thence to the lands of Hodgestowne On the North ye aforesaid lands meare from the said lands of Hodgestowne to the Middle of the Red Bogg aforesaid, And on the South from the lands of Graiges to a place in the sd. Red Bogg called Loughnetorrenny from thence to a Brooke commonly called Coshechilly and from thence to a place called Black Ditch aforesd.

#### PARRISH OF TYMOCHOE

(32)

(33)

Claime

Christopher Golborne Protestant, Claimeth the Rectorie of Tymochoe wth. Gleab Lands and all other pquisits thereunto belonging by Lres Pattents from King James beareing date the 19th of Aprill in ye 9th yeare of his Reigne made unto Robert Nangle of Ballisax for the terme of one hundred and tenn yeares and purchased from ye said Robert Nangle, by William Golborne Esqr deceased as by Deed dated the 2<sup>d</sup> day of March 1626 may apper.

There is upon the Lands of Blackwood aforesaid one Castle & one wast Mill.

THE PARRISH OF BALLYNEFAE meareth on the East from a Foard comonly called Aghashefae, to a Gutt or Lake called Laghdoffy from thence to a place called Loughgurry and from thence to a place called Glangowle On the West the said Parrish of Ballinefae meareth from the lands of Hodgestowne, to a place called Agheegeeragh in the Redd Bogg and from thence to a Streame called Owne Coshy On the North ye aforesaid Parrish of Ballinefae meareth from the said Streame called Owene Coshy, to ye Lands of Downemurchill in ye Barrony of Ikeathy and Oughterrenny, and from the aforesd. floard called Aghglashefae and on the South the aforesaid Parrish of Ballinefae meareth from Glangowle, to a place called Aghcollomgencham from thence to a place called Glankyhy and from thence to ye Lands of Hodgestowne aforesaid.

Name of the Proprietor and his Qualificacon	Name of the towne & lands	Number of Acres by Estimate of ye Country	Land profit- able & ye quantitie of it.	Land un- profitable and wast.	Vallue of the said lands as they were let or worth to be let in the yeare 1640.	
Robert Rochford of Kilbride Esqr Irish papist	In Ballinefae	A. R. P. 268 00 00	Arrable 123 Meadow 005 Pasture heath 040	A. Red Bogg 100	£ s. d. 60 00 00	
Thomas fitz Gerrald of Clonbolge Esqr Irish papist	In Ballinefae	010 00 00	Arrable 10	00 - 00 - 00	01 - 10 - 00	

### PARISH OF BALLINEFAE

PARRISH OF BALLINFAE

Name of the Name of the towne his qualificacion & lands.		Number of Acres by estimate of ye Country.	Land profit - able & ye quantitie of it.	Land un- profitable and wast.	Vallue of ye said lands as they were let or worth to be let in ye yeare 1640.		
Morrice fitz Gerrald of Kilmaoge Esqr Irish papist	Ballynefae	A. 07½ 00 00	Arrable 07 <sup>1</sup> / <sub>2</sub>	'	£ s. d. 01 02 06		
Totall of ye afore A. Ballinfae is 2851 -	R. P. >	Land profitable A. R. P. 1851 00 00	A. R.	table P. oo			

Ballinefa aforesaid meareth on ye East, from ye midle of ye Red Bogg betweene Ballynefae and Ballinecappagh to ye midle of the Red Bogg, between Ballinefae, and Currihulls, and from thence to the midle of the Red Bogg betweene Ballinfae and Downeings. On the West from the lands of Garvocke to the lands of Stablerstowne On ye North from the lands of Stablerstowne to ye Midle of the Red Bogg, betweene Ballinefae and Ballinecappagh And on the South from the midle of the Red Bogg betweene Ballinefae and Downeings to ye midle of the said Bog betweene Ballinefae and Blackwood and from thence to ye Lands of Garvocke aforesaid.

		PARRISH	OF BALLINEFAE		(35)
Name of the Proprietor & his Qualificacon	Name of the towne & lands	Number of Acres by Estimate of ye Country	Land profit- able & the quantitie of it.	Land un- profitable & wast.	Vallue of the sd. lands as they were let or worth to be let in ye yeare 1640.
Morrice fitz Gerrald of Kilmoage Esqr Irish papist	Stablerstowne	A. R. P. 185 00 00	A. Arrable 140 Meadow 005 Pasture 040		£ s. d. 36 00 00

Stablerstowne aforesaid meareth on ye East from the Lands of Kilmurry to ye Lands of Corkeragh, and from thence to ye lands of Ballinefae, On the west from the lands of Giltowne to ye lands of Donmurshill, On ye North from the lands of Donmurshill, to ye lands of Kilmurry, And on the South from ye lands of Ballinefae to the Lands of Gravock And from thence to ye lands of Giltowne aforesd.

There is one Castle and one Corne Mill upon ye aforesd. lands of Stablerstowne wch. were let wth ye Lands & the yearely value thereof included in the above Thirty Six pounds Rent.

Sr John Dongan of Castletowne knt. Irish papist	Corkeragh	а. 46	R. 00	P. 00	Arrable Pastur heath	A, 040 006		£ 10	s. 00	<i>d.</i> 00
---	-----------	----------	----------	----------	-------------------------	------------------	--	---------	----------	-----------------

Corkeragh aforesaid meareth on ye East from the Lands of Kilmurry to ye Lands of Ballynefae, On the North and West from the lands of Stablerstowne to ye Lands of Kilmurry, And on the South from the Lands of Ballinefae to the lands of Stablerstowne aforesaid.

		I	PARR	ISH (	OF BALLYN	AFAE					(36)
Name of the Proprietor and his Qualificacon	Name of the towne & lands	Number of Acres by Estimate of the Country.		Land profit- able & the quantitie of it.		Land profi and	lands let or	Vallue of the said lands as they wer let or worth to b let in ye yeare 1640.			
Thomas fitz Gerrald of Clonbolge Esqr Irish papist	Garvock	А. 174	R. 00	P. 00	Arrable Meadow Pasture	090 004 020	Red Bog	g обо	£ 13	s. 00	<i>d.</i> 00

163

(34)

### BARONY OF CLANE

The said Thomas fitz Gerrald	Giltowne	A. 260	R. 00	P. 00	Arrable Pasture	12 04		ed Bo	gg	100	£ 30	s. 00	d. 00
The aforesd. Thomas fitz Gerrald	Derricorbe	л. 46	R. 00	Р. 00	Arrable Meadow Pasture	0	IR	ed Bo	gg	40	05	00	00
			Lan	d pro	ofitable	1	Land	unproi	itable				
Totall of the afore Giltowne and Derr	А.	}	A. 280	R	. P.	and	A. 200	R. 00	P. 00				
Totall of ye afores A. Ballinefae is 996 <del>1</del>	R. P. >		696	00	00	and	300	00	00				.*

PARRISH OF BALLISHAE [BALLYNAFAE]

The aforesaid lands of Garvock Giltowne and Derricorbe together with Tymochoe And ye severall parcells thereunto belonging meare on the East from the Lands of Donmurchill to the Lands of Stablerstowne meareing in ye Redd Bogg, from thence to, the Lands of Ballineeaf, and from thence to a place called Glashebane. On the West from a place in ye Red Bogg called Black Ditch, to Glashenvecher a place soc called lyeing in the said Bogg from thence to Glashengollane in the said Bogg from thence to a place called Agheenegeeragh, and from thence to a place called Owenecossy. On the North from Ownenecossy, to the Lands of Donmurchill, And on the South from Glashebane to ye Midle of the Red Bogg, meareing betwixt the lands of Garvock, and Court Duffe, from thence to ye Lands of Hodgestowne from thence to the lands of Cowlecharrigon, and from thence to ye. aforesaid place in ye Red Bogg, called Black Ditch.

#### Claime

Christopher Golborne Protestant claimeth the Tithes of the Corne of Giltowne and Garvock aforesaid by Letters Pattents, from King James bearing date the 19<sup>th</sup> of Aprill in ye ninth yeare of his Raigne, Granted unto Robert Nangle of Ballisax for the terme of one hundred and tenn yeares, from whome William Golborne, Esqr ffather unto ye aforesaid Christopher purchased the same for the aforesaid terme of 110 yeares, as by Deed dated, the second of March 1626 produced before us more fully appeareth.

HEN: MAKEPEACE

There is one Acre of decayed Oake Trees upon ye aforesaid Lands of Giltowne.

IA. PEISLEY

SAL NICHOLS

(38)

(37)

### TIMBER WOOD IN THE AFORESAID BARRONIE OF CLANE Vizt.

Upon the lands of Currihills in the Parrish of Kilbeggs there is one Ash Parke, which is valued li s. d. to be worth Tenn pounds. IO 00 00

Upon the aforesaid Lands of Giltowne in the Parrish of Ballinefae there is one Acre of Decayed Oake Trees, upon a Hill called Knockroe.

INDEX OF IRISH PROPRIETORS

	Page	F.		Page			Page
А.		Morrice ffitz Gerrald	1.1	04	N. O. P. Q.		
		Thomas ffitz Gerrald		04			
George Aylmer	07	William ffitz Gerrald		13			
		William ffitzGerrald		16	R.		
		Morrice ffitz Gerrald		17			
		Thomas ffitz Gerrald		23	Robert Rochfort		04
B.		Morrice ffitz Gerrald		24	James Rochfort		05
		Morrice ffitz Gerrald		24	Robert Rochfort		33
		Morrice ffitzGerrald		25			35
		Thomas ffitz Gerrald		29			
С.		Phillip ffitz Gerrald		30	S.		
		Thomas ffitz Gerrald		33			
		Morrice ffitz Gerrald		34	William Sarsfeild		03
		Morrice ffitz Gerrald		35	Gerrald Sutton		04
D.		Thomas ffitz Gerrald		36	William Sarsfeild		06
D.		ritomas mitz Gerraid	1.1	30	William Sarsfeild		08
Sir John Dongan	03				William Sarsfeild		IO
Sir John Dongan		G. H. I. K.			william Saisiend	1.40	10
	15	G. n. i. k.					
Edward Dongan	31	L.			T. U.		
Sir John Dongan	·· 35	L.			1. 0.		
		Simond Luttrell		04	1		
		Simond Luttrell		06	W.		
E.		Simond Luttrell		16			
		Simond Luttrell		17	Nycholas Wogan		03
James Eustace	04		••	-/	Nycholas Wogan		13
Christopher Eustace	09				William Wogan		23
James Eustace	09	M.					-3
Christopher Eustace	11	272,					
omiscopher Eustace		Adam Missett		21	X. Y. Z.		

INDEX OF ENGLISH PROTESTANTS PROPRIETORS

1

Page	Page G.	P. Page
A. B. C. D. E.	G. William Golborne 11	Edward Peirce 04
, F.	H. I. K. L. M.	Q. R. S.
George ffitz Gerrald Earle of Kildare 03 The sd. Earle of Kildare 08	N. O.	Earle of Strafford 19
		T. U. W, X. Y Z.

INDEX OF TOWNES NAMES

			Page	1			Page				Page
А.				G				N.			
В.				Gingerstowne			19	Newtowne			09
				Graiges			24	Newtowne			26
Ballinecappagh			06	Garvock			36 .				
Ballinebooly			09	Giltowne			36				
Beaghtaghstown			io					0.			
Barretstowne			II					0.			
Ballardseix			II	H.				Ouldtowne			26
Blackwood			31					Outdrowne	••	••	20
Ballinefae	· · · ·	8	33	Hoarstowne		12	17				
Ballinefae			34	Halverstowne			20				
			54	Hodgestowne			30	P. Q.	R.		
C.							5				
Clane			03					S.			
Clane			04	- i.				э.			
Clane	3.2		05					Stuckens			
Castlekeely	1.10		13				6	Stablerstowne	••	**	21
Currihills		••	15	K.	(			Stabletstowne			35
Carrough	1.34	• •	19	10000							
Cowlecarrigon		• •	31	Kilmurry		• •	07				
Courtduffe	••	• •	31	Keapock		• •	08	T.			
Corkeragh		• •	35	Kilbegs		• •	15				
0	••		30					Tymochoe .	4 (C) (D	• •	29
D.				L.							
T				1.				U.			
Downeower	• •	• •	20	Lundanstowne		1	13	U.			
Downeings	••	• •	23	Longtowne	••		15				
Derricorbe	• •		36	Longtowne	••		16				
E.				Longtowne	••	•••	10	W.			
E.											
F				M				Whitestowne	• •		16
-				25							
Fleshtowne		• •	16	Maudlins		1.1	03	~ ~ ~ ~	-		
Fleshtowne	+2		17	Moode	• •		25	X. Y.	Z.		

# INDEX .


# INDEX OF TIMBER WOOD & OF COMONS

А.	Page	Page I Comons D.	Page
А.		Downeower 20 1	
Comons B. Barretstowne	 12	E. F. Comons K.	
Timber C.	 12	Timber G. Keapock	08
In Currihills	 16	Giltowne 37 L. M. N. O. P.	
Comons C.		Comons G Gingerstowne 20 Q. R. S. T. U.	
Clane Carrough	  05 20	W. X. Y. Z. Comons H.	
		Halverstowne 20	

INDEX OF OBSERVACONS

	Page		Page	М.	Page
А.		· · · · · · · · · · · · · · · · · · ·		м.	
		D		NY.	
В,		In Downeower One Castle &	21	N. In Newtowne	00
In Ballinecappagh	06	one Hall.	1	One Castle	eg
one Castle In Barrestowne	12	In Downeings One Hall	24	One Hall & one Mill	
One Castle & one Mill	12	One man			
In Blackwood One Castle	32	E. F. G. H. I.	•	O. P. Q. R.	
		7		S.	
С.		K. In Kilbegs	16	In Stablerstowne One Castle &	35
In Clane Four Castles Two Mills & Two Mills	., 05	One Castle		One Mill	
In Castlekeely	13	L.	1. 18 2. 3	Т.	
One Mill		A CONTRACT OF A CONTRACT		In Tymochoe	30
In Curryhills One Castle	16	In Laundanstowne one Castle	14	One Castle	
In Carrough One Mill	21			U. W. X. Y. Z.	

A true copy, JAMES MILLS, D.K.R. 17 - 12 - 01,



# COUNTY OF KILDARE Barrony of CA[R]BRYE


Parrishes in the said Barrony

 $(viz^t.)$ 

痛

DUNFERTH	03.
MOYLERSTOWNE	05.
CADDAMSTOWNE	09.
CARBRIE 1	13.
ARDKILL <sup>2</sup>	17.
CARRICK	23.
NURNY	27.
KILRIENNY	31.
BALLYNEDROMNY	33.

<sup>1</sup> Cf present parish of Kilmore for lands of Kilmore, and present parish of Kilrainy for lands of Kilrathmurry. <sup>2</sup> Cf., present parish of Kilpatrick for lands of "Teeknevane" (Ticknevan).



THE SURVEY OR ESTIMATE OF THE BARRONY OF CARBRIE taken by us whose names are hereafter subscribed by vertue of a Commission from the Righ Hon<sup>ble</sup> the Lord Deputy & Councell bearing date ye 20th of September 1654.

### Meares of the Barrony

The said Barrony of Carbrie meareth Eastward att the Bridge of Johnstowne being a passe over the River called the Black-water and goeth southward through the Bogg of Disert towarde ye Mill of Sckullogstowne from thence by severall lakes through a maine Red Bogg to a fforde called Bellana and Dirrilea by the Brooke called Glassen Chorick wch. leadeth towarde Drummechanna through another main Red Bogg wch. leadeth to a place called Black Ditch by a tuffe or small scrubb of wood called Tumnevaddera from thence there runneth a great lake weh. leadeth directly through the Red Bogg that leadeth to the wood of the ffewes or ffoarde called Belladoa through the wood from thence through another maine Red Bogg leading to the Pollglasse from thence through the same Bogg that goeth betweene Lullymoore and Derribremane to Cossicreene from thence through the same Red Bogg to Derlosk neare Cossiling from thence over the Brooke called the

Killagh wch. leadeth to Baintimogh from thence through the same Red Bogg to a place or lake between Cramicree and Derricod downe to Glassebane wch. leadeth to the river of Baine that goeth to Cassivanie a narrow passe on the West on the West side of the aforesaid Barrony leading to the Kings County the said river of Boine goeth from thence to Rynnafadd from thence to Achcorvaonee afoarde in the sd. River from thence to the ffoarde of Balliboggane from thence to the bridge of Clonard Northward of the sd. Barrony from thence to the ffoard of Ballmecarna anciently called Shrouchane Scarriff fene Cape from thence straight Northward by a ditch leading to Labbinly in the middle of a great Red Bogg wch. is betweene the Barrony of Carbrie and the County of Meath from Labbinly aforesaid by a ditch to the Black water wch. Black water runneth directly to the Bridge of Johnstowne first above menconed.

### Soyle

Carbrie is generally good for all sorts of Graine the lowe and weett grounde.

The land arable of the aforesaid Barrony of Common of Pasture of the said Barrony is generally

### Rivers

There is running through and by the Barrony of called the Blakcwater, the River Boine, and a Carbrie aforesaid three rivers vizt., the River river called Ahecorvony.

Passes

Passes over the said Rivers (vizt.) The Bridge of Johnstowne being a passe over the Blackwater and a place called Cassivanie being a narrow Passe

into the Kings County, and on the West side of the aforesaid Barrony of Carbrie.

# BARONY OF CARBRYE

THE PARISH OF DUNFERTH meareth Esward at the Brooke and Bogg that goeth from the Mill of Gurtin to the Blackwater wch goeth to the Bogg of Disert and Aghnescarriffe from thence nere to the Mill of Skullogstowne ffrom thence to a maine Red Bogg consisting of one thousand acres or thereabouts from thence to Bellena and Dirrilea; from thence through Glass Chorick; from thence through another maine Red Bogg to the tocher called Ballibrack from thence to Chergan to the Brooke that leadeth to Kilshanchoe from thence by a ditch leading to the tocher of Ballinemallagh and to a ditch to Crotty Nycholas; from thence to a ditch leading to a meare betweene Killshanchoe and Clonagh leading to the newe ditch neare Rath Daniell unto the Black Ridge from thence directly to the streame of the Mill of Gurtin wch. runneth directly to the Blackwater first above menconed.

Name of the Proprietour & his Quallificacon	Name of the towne & lands	Number of Acres by estimacon of the Country	Land profitable & the quantity of itt	Value of the sd. lands as they were lett or worth to be lett in the yeare 1640	
John Bermingham of Dunferth Irish Papist	The Mannor of Dunferth consisting of the severall towns or hamlets of Dunferth Disert Muchigh Mucklow Killien Killmurry Gurtin and Killshanchoe being 2 plow lands	3400 - 0 - 0	Arable 500 Meadow 040 Pasture Com 800	Shrubby wood 60 Red Bogg 2000	[£ s. d.] 300 - 0 - 0

# Parrish of Dunfirth

There is one house upon the lands of Dunferth aforesaid  $w^{ch}$  is valued to be worth thirty pounds There is one Corne Mille upon the said lands of Dunferth  $w^{ch}$  in the year 1640 was valued to be worth five pounds per ann.

There is two acres of Ash Saplins upon the lands of Dunferth aforesaid wch. are valued to be worth three pounds.

(3) 1

THE PARRISH OF MOYLERSTOWNE meareth southward from the tocher of Ballinemallagh by a ditch leading to Aherusk from thence to the tocher Gare and Boohbrack from thence to Derribane eastward to the floard of Bollistanck from thence by one Brooke leading to Ahenesumplane from thence to Crottiforis Shooanroe and Aghsollis from thence through the red Bogg to the Garre of Irry from thence through a maine Reg Bogg that leadeath to Glassmannane. And to the same Red Bogg westward of Ballinderry from thence to a double ditch that leadeth doone to a lake that meareth between the lands of Ballinderry and the lands Ballunerott that goeth to Clonleigh and to Killglasse in the High Rode of Ahekill Conrick from thence by a streame to the Mill of Clonuffe; from thence by one ditch that leadeth to the Red Bogg esward of Clonuffe into a ditch that meareth betweene Cadamstowne and Clonuffe from thence by one ditch to the floard of Kilkanrick and through Ummeriprehark to the ditch of Tonragee wch. meareth esastward wth. the lands of Caddamstowne from thence to a well called the well of the Three Landlords from thence by one ditch to Ahekilroe from thence by one ditch to Killagon leading to Bohernecroe to the end of Acrenehealy in Ballinemallagh And from thence to the ditch leading to the tocher of Ballinemallagh first above menconed.

Name of the Proprietour & his Qualificacon		Number of Acres by estimate of the Country.	Land profitable and the quantity of itt.	Land unprofitable and wast.	Value of the said lands as they were lett or worth to be lett in the yeare 1640.			
John Bermingham of Dunferth Irish Papist	Moylerstowne Caluestowne Clonkearane Ballinemallagh one plow land & 1/2 plow land	A. R. P. 640.0.0	Arable 400 Meadow 040 Pasture Com . 200		£ s. d. 200 : 0 : 0			
The said John Bermingham	Irry t of a plow land.	121 . 0 . 0	Arable 60 Meadow 06 Pasture Com : 40.	A. Shrubbywood 15	030.0.0			
Fotall of the aforesa	id lands is	Gross Number A. R. P. 76I. O. O	Land Profi A. R. 746 . 0	P	unprofitable A. R. P. 5.0.0			

# Parrish of Moylerstowne

<sup>1</sup>Page 4 blank in text

### PARRISH OF MOYLERSTOWNE

Moylerstowne Caluestowne Clonkerane and Ballinemallagh aforesaid meare betwene Caluestowne and Ballinderry on the west by a ditch upon the lands of Tonragee on the North from thence to the Well of the Three Land-Lords, from thence to one ditch to Ahekilroe, from thence to the ditch of Killagonee eastward wch. leadeth to Bohermore from thence all a longe to Acremehealy from thence to the tocher of Ballinemallagh mearing southward wth. the lands of Dright, from thence to Ahnesmutton Shroanroe and Ahsollis through the Red Bogg to the Garr of Irry wch. leadeth to the Red Bogg to the meare & streame betweene Caluestowne and Ballinderry first above menconed.

There is one Castle upon the lands of Moylerstowne aforesaid wch. is valued to be worth fourty pounds.

Irry aforesaid meareth on the south wth. a maine Red Bogg betweene Irry and Carbrye from thence rounde aboutt to the West and North wth. a little streame betweene Irry and Moylerstowne. And from thence to the Garr of Irry on the East.

Name of the Proprietoure & his quallificacon		Number of Acres by estimate of the Country.	Land profitable and the quantity of itt.	Land unprofitable and wast.	Value of the said lands as they were let or worth to be lett in the yeare 1640.		
Daniell Keigan of Ballinderry Irish Papist	Ballinderry ‡ of a plow land.	163 . 0 . 0	Arable – 60 Meadow – 10 Pasture Com : 40	Shrubby-wood 03 Red Bogg - 50	£ s. d. 30 . 0 . 0		

Ballinderry aforesaid meareth Southward wth. Glassenemannane through a maine Red Bogg wch. leadeth Westward to Nurny and to a doble ditch betweene the lands of Ballinderre aforesd. and the lands of Nurny Northward by a lake wch. leadeth to Clommegare from thence to the towne of Kilglasse. And to Ahekill Conrick from thence to the Mill of Caluestowne. And from thence by one meare to Glassenemanne first menconed.

There is one ruined Castle upon the aforesaid lands of Ballinderry wch. is valued to be worth five pounds.

#### PARRISH OF MOYLERSTOWNE

(7)

(6)

Proprietour & Name of the by estimate		Number of Acres by estimate of the country.	Lands profitable and the quantity of itt.	Lands unprofitable and wast.	Value of the said lands as they were lett or worth to be lett in the year 1640.	
	Clonuffe ½ quart of a plow land.	A. R. P. 145 . O . O	Arable – 60 Meadow – 05. Pasture – 50	A. Shrubbywood 30	$ \begin{array}{c} \pounds & s. & d. \\ 30 & . & 0 & . & 0 \end{array} $	

Clonuffe aforesaid meareth Northward wth. the Red Bogg neere Garrisker from thence by one ditch to the Mill of Clonuffe from thence to the foard of Kilkonrick And from thence by one ditch by the Red Bogg first menconed.

There is one Corn Mill upon the aforesaid lands of Clonuffe wch. in the years 1640 was valued to be worth five pounds per ann.

#### Claime.

The aforesaid William Huetson claymeth the above lands of Clonuffe has his inheritance.

### PARISH OF CADDAMSTOWNE

Dudley Colley of Carbrie Esq <sup>r</sup> Protestant.	Tonragee $\frac{1}{8}$ of a plow land.	A. R. R. 28 . O . O	Arable – Pasture –	20 08.		£ s. d. 07 . 00 . 0
Totall of the aforesa		Grosse Number A. R. P.		Profitable R. P.	А.	nprofitable R. P.

Tonrage aforesaid meareth on the east wth. the lands of Caddamstowne, On the West wth. the lands of Ballinderry, On the North wth. the lands of Caddanstowne And on the South wth. the lands of Moylerstowne.

> THE PARISH OF CADDAMSTOWNE meareth from the great Bogg betweene Morrally and Ballina to a ditch leading from the said Red Bogg to Ahenesaack from thence all alonge the Brooke of Glassentalsen & to the Black water wch. runneth to the Black floard by the sd. River to the Bridge of Johnstowne. And all along the said River leading on the east to ffierenglish from thence to the Black Ridge from thence by a ditch towards Rath Danniell from thence by a newe ditch wch. leadeth to Bohermore from thence to Killagone from thence by a ditch to Ahekilroe from thence to Akrenekilly from thence by a long ditch side to the lands of Tonrage or well called the Well of the three Land-Lords from thence by a ditch to Umenereharke from thence to the floard of Killin Carrick westward. And from thence from and by a ditch that goeth directly to the Red Bogg first above menconed.

# Parrish of Caddamstowne

Name of the Proprietour & his quallificaconName of the towne and lands.Roger Moore of Ballina Irish PapistBallina and Caddamstowne 1 plow land.		Number of Acres by estimate of the Country.	Land profitable and the value of itt.	Land unprofitable and waste.	Value of the sd. lands as they weere lett or worth to be lett in the year 1640.		
		A. R. P. 580 . 0 . 0	Arable – 140 Meadow – 020. Pasture Com : 300.	A. Shrubbywood 20 Red Bogg 100	£ s. d. 100 . 0 0		

<sup>1</sup> Page 8 blank in text

175

(9)1

# BARONY OF CARBRYE

The said Roger Moore	Martinstowne ‡ of a plow land.	300 . 0 . 0	Arable – 80 Meadow – 20 Pasture Com 200.	 030 . 0 . 0
The said Roger Moore	Thomastowne 1 of a plow land.	102 . 0 . 0	Arable – 60 Meadow – 02 Pasture Com : 40.	 020 . 0 . 0

### PARRISH OF CADDAMSTOWNE

(10)

			and the quantity and wast of itt.	
Che one Moyetie of Clonagh 2 quarter of a plow land.	A. R. P. 96.0.0	Arable – 50 Meadow – 02 Pasture Com : 40	A. Turfe Bogg 04	A. R. P. 20.0.0
The other moyety of Clonagh $\frac{1}{2}$ quarter of a plow land.	A., R. P. 96 . o . o	Arable 50 Meadow 02. Pasture Com : 40.	Turfe Bogg 04	20 . 0 . 0
ľ	of Clonagh 1 quarter of a plow land. the other moyety of Clonagh 1 quarter of a	he one Moyetie of Clonagh $\frac{1}{2}$ quarter of a plow land. he other moyety of Clonagh $\frac{1}{2}$ quarter of a $96 \cdot 0 \cdot 0$ A. R. P. $96 \cdot 0 \cdot 0$	he one Moyetie of Clonagh $\frac{1}{2}$ quarter of a plow land. he other moyety of Clonagh $\frac{1}{2}$ quarter of a quarter of a $96 \cdot 0 \cdot 0$ Arable - 50 Meadow - 02 Pasture Com : 40 A. R. P. Arable 50 Meadow 02. Arable - 50 Meadow - 02 Pasture Com : 40	he one Moyetie of Clonagh $\frac{1}{2}$ quarter of a plow land. he other moyety of Clonagh $\frac{1}{2}$ quarter of a plow land. A. R. P. Arable - 50 Meadow - 02 Pasture Com: 40 Meadow - 02 Pasture Com: 40 Meadow - 02 Pasture Com: 40 Meadow - 02 Pasture Bogg 04 Turfe Bogg 04

Ballina and Caddamstowne aforesaid meare On the North by the Red Bogg betweene Ballina and Morally And through the sd. Red Bogg to Ahenenagh and Killmorebrannagh from thence by a Brooke and ditch through the bogg of Ahelickifine from thence by a ditch Northward to Clonagh from thence to Ahene Crosse from thence by a meare through Monerig eastward by the ditch that leadeth betweene Clonagh and the aforesd. lands of Caddamstowne to Bohermoore ; from thence by a direct lyne to the ditch of Killoge from thence to the ditch of Ahekilroe all along to Acrenekilly from thence by one meare to the well called the well of the thre Land-Lords from thence by Tonragee to Ummerinehark that leadeth to Ahekill Canrick And from thence by one ditch to the Red Bogg first above menconed.

There is one ruined Castle upon the aforesd. lands of Ballina wch. is valued to be worth five pounds.

### PARRISH OF CADDAMSTOWNE

(11)

Martinstowne aforesaid meareth Westward att Knockbrack from thence along a brooke wch. falleth into the Blackwater in the County of Meath and runneth to the Bridge of Johnstowne; from thence by the Black Water untill itt cometh to a brooke wch. runneth by Gartin Mill Northward; from thence by the same brooke to Knockbrack eastward of ffeirenglish unto the Black Ridge from thence through a Bogg wch. leadeth to a foard that is the meare betweene the aforesaid lands of Martinstowne and the lands of Thomastowne aforesaid : And from thence directly to the lake and brooke of Knockbrack aforesd.

### PARISH OF CADDAMSTOWNE

Thomastowne aforesaid meareth att the Black Ridge att the ditch of the Gallane Southward of Rakneecrogh and Killienebooliforis to the Newe ditch of Clonagh Northward to Doah from thence by a little brooke or lake to the brooke of Ballina and Killmorebrannagh in wch. place the aforesd, two Acres of meadow lyeth wch. belongeth unto Thomastowne aforesd from thence by a line drawne sideling to the wood of Killmorebrannagh as a meare all alonge to Cloyduffe from thence to a ditch leading to a Brooke betweene Martinstowne and Killmorebrannagh from thence to Ahellana : And from thence through a bogg to Black Ridge first above menconed.

Clonagh aforesaid meareth from a floard called Dohea by one ditch to Bohermore Southward of the sd. towne from thence to Killagonne from thence by a ditch leading to Ahekilroe from thence to the ditch of Killogs from thence leading to Monnewater Rowe from thence to the little moore on the West side of the aforesaid towne of Clonagh from thence Mombeg, from thence to Ahenegrossie, from thence along to a ditch and to the floard of Ahelickifin and from thence leading unto Dohea first menconed.

There is one Castle upon the lands of Clonagh aforesd. wch. is valued to be worth twenty pounds.

### PARRISH OF CADDAMSTOWNE

Name of the Proprietour & & quallificacon	Proprietour & towne and lands		Land profitable and the quantity of itt.	Land unprofitable and wast.	Value of the sd lands as they were lett or worth to be lett in the year 1640.		
John Lye of Teeknevane. Irish Papist	In Kilmore- brannagh	A. R. P. 100.0.0	A. Arable 100		£ s. d. 24 . o . o		
James Wailsh of Kilmorebrannagh Irish Papist	In Killmore- brannagh	065 . 0 . 0	Arable 65		16 . 0 0.		

	Grosse number	Land Profitable	Land unprofitable
Totall of the aforesaid Parish ]	A. R. P.	A. R. P.	A. R. P.
of Caddamstowne is $\int$	1339 . 0 . 0	1211 . 00 . 0	and 128.0.0

Kilmorebrannagh aforesd. meareth from Ahelickifine all along the meare to Ahfalda from thence to Ahenean from thence to Ahnesuck from thence to Ahetulshane from thence to Anneka, from thence to the Black floard from thence to Ahenure, from thence to Ahne Cloghe-brack to the River and to the brooke leading to Ahnekaill, from thence to a foard called Aghanyhanvewe from thence to Sheanygransie, from thence to a lake leading up to the end of the Black Ditch betweene Thomastowne and Killmorebrannagh And from thence leading all alonge straight to Ahelickifin first menconed.

There belongeth to Kilmorebrannagh aforesd. one hundred acres of pasture comon, thirty acres of Shrubbywood And twenty acres of meadow wch. hath never beene distinctly meared as wee are informed; butt lyeth in common betweene the above proprietours John Lye and James Walsh.

177

(12)

М

THE PARRISH OF CARBRIE meareth on the West from a streame betweene Killmore and Ranachan that leadeth to Shroanroe. And from thence in and through a maine Red Bogg North ward betweene Carbry and Irry wch. said Bogg leadeth to the Ditch of Acredoris wch. leadeth to to Kilpatrick and meareth betweene Ardkill and the lands of Ballinane in the sd. parrish on the east from thence by the usuall meares to another maine Red Bogg Southward of Ballyhagan and Clonkeene And falleth into the River of Boine to Cassmane And from thence leadeth through the Bogg directly to the streame of Kilmore first menconed.

# Parrish of Carbrie

Name of the Proprietour & his qualificacon	Name of the towne & lands.	Number of Acres by estimate of the Country.	Land profitable and the quantity of itt.	Land unprofitable and wast.	Value of the sd lands as they were lett or worth to be lett in the year 1640.
Dudley Colley of Carbrie Esq <sup>r</sup> Protestant	The Mannour towne and lands of Carbrie, Clonheene Kilmore Cassevaine Ballinane fireagh Gurtin Presoogh. and Ballihagan two plow lands & one quarter.	A. R. P. 1300.0.0	A. Arable 500 Meadow 100 Pasture Com : 300.	A. Red Bogg 400	£ s. d. 220 , 0 , 0
The sd. Dudley Colley	Dirrigart	0018 . 0 . 0	Arable 12 Pasture 06		02.0.0

Totall of the aforesd, towne and land is

A. R. P. 1318.0.0 Land profitableLand unprofitableA.R.P.918.0.0and400.0.0

(13)

### PARISH OF CARBRYE

### PARRISH OF CARBRIE

The Mannour of Carbrie aforesaid meareth on the East wth. the lands of of Kilpatrick from thence neare Drummenikilly to a lake that leadeth to Dirriboy, from thence to Dohernekilly, from thence by the lane side to the Drumine of Ballivane from thence by Gurtin prescogh on the south wth. a lake that leadeth into a maine Red Bogg Southward of Ballihagan wch. said Red Bogg meareth upon the said lands unto the River of Boine wch. goeth Westward to Rassivanie from thence through the bogg of Killmoore to the lands of Clonmeene nere Killmore by wch. sd. lands of Kilmore there runneth a streame of water wch. is the meane betwene Commeene Clonmeane aforesd. and Kilmore, from thence to the little Bogg called Manin-Ribbagh, from thence by a percell of land betweene ffarrinmirishane and Mooretowne from thence by a ditch leading to a Croft called Crottinihinach belonging to Killmore avoresd., from thence by a laine side unto a streame called Shroanroe wch. said streame cometh downe from the maine Red Bogg that Lyeth Northward of Carbrie and leadeth to Monneroe neare Acredoris and by Acredoris to Kilpatrick first above menconed.

Dirrigart aforesaid meareth on the east and south wth. the lands of Killien Creagh On the north wth. the lands of Killrienny And on the West neare Cloghermuck upon the lands of Killienagh.

PARRISH OF CARBRIE							
Name of the Proprietour and his qualificacon	Name of the towne and lands	Number of Acres by estimate of the Country.	Land profitable and the quantity of itt.	Land unprofitable and wast.	Value of ye said lands as they were lett or worth to be lett in the yeare 1640.		
Sr. Luke ffitz Gerrald of Tecroghane Knight Irish Papist.	In Kilrathmurry and Ballimackey	A. R. P. 155 . O . O	Arable – 100 Meadowe – 005 Pasture Com 050		$\begin{bmatrix} f & s. & d. \\ A. & R. & P.^{1} \\ 30 & 0 & 0 \end{bmatrix}$		
Oliver Lynagh Irish Papist	In Kilrathmurry and Ballimackey	033 . 0 . 0	Arrable – 020 Meadow – 001 Pasture Com: 012.		10.0.0		
Peirce Lynagh Protestant	In Kilrathmurry and Ballimackey	033 . 0 . 0	Arable – 020 Meadow – 001. Pasture Com: 012		10.0.0		

	Grosse	e nun	rber	Land	l Profi	table		Land u	npro	fitable	
Totall of the aforesd. Parrish ]	А.	R.	P.	А.	R.	P.		А.	R.	P.	
of Carbrie is	1539 .	00 ,	00	1139	. 00	. 00	and	400	. 0	. 0	

Kilrathmurry and Ballimackey aforesaid meare on the East wth. the lands of Bunglasse from thence Eastward by a nue ditch wch is the meare betweene the aforesaid lands and the lands of Ballinlug on the south wth. the lands of Killrienny; on the West from the said lands of Kilrienny to a brooke upon the said lands of Ballicom And on the North from the said Brooke to the River Boine wch. runneth directly to Bunglasse first mensoned.

### Cheife rent.

There is a Cheife Rent of seaven shillings and six pence payable unto Dudley Colley Esq<sup>r</sup> outt of the above lands of Killrathmurry and Ballimackey.

<sup>1</sup>So in text.

179

(14)

THE PARISH OF ARDKILL meareth northward from Acredoris by one Red Bogg wch. leadeth to the Garr of Irry untill yo<sup>a</sup> come to Ahenesmutton from thence to the maine Red Bogg Estward of Dritt wch. said Red Bogg leadeth southerly to Belladea in the wood of Allon from thence by another maine Red Bogg wch. leadeth to Lullymore Derrinbrenane Dowlocke Buninanogh Cranmree and Denn Codd unto Glassebane from thence by one maine Red Bogg to the floarde of Ballishannon from thence by one lake to the land of Ardkill wch. said lake leadeth to the accustomed meare unto Acredoris.

# Parrish of Ardkill

Name of the Proprietour and his quallificacon	Name of the towne and lands	Number of Acres by estimate of the country	Land profitable and the quantity of itt.	Land unprofitable* and wast	Value of the sd. lands as they were lett or worth to be lett in the year 1640.
John Bermingham of Dunferth Irish Papist.	Dritt ½ plow land.	а. в. р. 1388 . о . о	Arable 150 Meadow 008. Pasture Com : 200	Shrubywood 0030 Red Bogg 1000	£ s. d. 100 , 0 , 0

Dryt aforesaid meareth eastward wth. a maine Red Bogg Southward wth. the lands of Parsonstowne and the lands of Clonagh westward wth. the lands of Ardkill; And Northward wth. the lands of Clonkeran and the lands of Ballynemallgh.

	(18)				
Name of the Proprietour and his qualificacon	Name of the towne and lands.	Number of Acres by estimate of the Country.	Land profitable and the quantity of itt.	Land unprofitable and wast	Value of the sd. lands as they were lett or worth to be lett in the year 1640.
William Bermingham of Parsonstowne Irish Papist	Parsonstowne 1 of a plow land	A. R. P. 330 . 0 . 0	Arable 180. Meadow 010. Pasture 140.	Red Bogg 100	£ s. d. 30 . 0 . 0

Parsonstowne aforesaid meareth wth. a maine Red Bogg Eastward to a Ditch leading straight from the said Bogg to the laine wch. leadeth from Conogh to Kil Caskin on the south. And from thence wth. the lands of Conogh and the lands of Ardkill Northward.

Dudley Colley of Carbrie Esq <sup>r</sup> Protestant	Ardkill and Collinstowne one plow land.	A. R. P. 370.0.0	Arable – Meadow – Pasture –	A. - 180 - 050 - 140	£ s. d. 50 . 0 . 0
---	--	---------------------	-----------------------------------	-------------------------------	-----------------------

Ardkill and Collinstowne aforesaid meare on the East wth. the lands of Dryt and the lands of Clonkerane on the North wth. the Garr of Irry and the maine Red Bogg towards Carbrye. On the West wth. the lands of Kilpattrick And the lands of Bolliuane. And on the South wth. the lands of Conogh.

NOTE.—The aforesaid lands of Ardkill and Collinstowne were demised by the above Dudley Colley unto Sir Thomas Carew Knight the said Sr. Thomas paying yearly the summe of tenn pounds sterl for the same Provided allways that if the aforesaid Dudley Colley should pay unto the sd. Sr. Thomas Carew the summ of three hundred pounds that then he the said Sr. Thomas Carew should pay fifty pounds per ann : for the premisses ; wch. said demise was made over unto Martin Sckurlock Irish Papist by Sr. Thomas Carew aforesd.

<sup>1</sup> Page 16 blank in text

(17)1

# PARISH OF ARDKILL

	(19)				
Name of the Proprietour and his quallificacon	Name of the towne and lands.	Number of acres by estimate of the Country	Land profitable and the quantity of itt.	Land unprofitable and wast.	Value of the sd. lands as they were lett or worth to be lett in the year 1640.
Dudley Colley of Carbrie Esqr. Protestant	In Conogh ½ plow land.	A. R. P. 145 . O . O	Arable 70 Meadow 15 Pasture Com : 60.		£ s. d. 24 . o . o
Peirce Berningham of Conach Irish Papist.	In Conogh ‡ of a plow land.	6g . o . o	Arable 24 Meadow 05. Pasture Com : 40.		08.0.0

Conogh aforesaid meareth on the east wth. the lands of Dright, on the South wth. the lands of Parsonstowne and the lands of Kilkaskin, on the West wth. the lands of Ballimame, and on the North wth. the lands of Ardkill, and the lands of Collinstowne.

Cheife Rent.

There is a Cheife Rent of five shillings per ann : and one barrell of oates Kilcock measure payable unto Dudley Colley Esqr. Protestant outt of the above lands in Conogh belonging unto Peirce Berningham.

		PARRISH	OF ARDKILL		(20)
Name of the Proprietour & his qualificacon	Name of the Towne and lands	Number of Acres by estimate of the Country	Land Profitable and the quantity of itt.	Land unprofitable and wast.	Value of the said lands as they weere lett or worth to be lett in the yeare 1640.
John Lye of Teekenvane Irish Papist.	Teeknevane Ballibrack 4 of a plow land.	A. R. P. 140 . 0 . 0	Arable – 140.		£ s. d. 20.0.0
The said John Ly of Teekenevane Irish Papist.	In Kilkaskin 25 acres : in Derimony 10. In Drumm 45 acres : in Ballinekill 45: in Kilpaterick 55 Acres.	180.0.0	Arable 180		30.0.0
William Bermingham of Parsonstowne Irish Papist.	A. In Kilkaskin 20 In Derimony 55½ In Drumn 20, In Ballinekill 20, A. In Kilpatrick 8 and ½ acre in extent, wch. makes of Rod measure.	160.0.0	Arable 160		26.0.0
Garrett Keating of Kilkaskin Irish Papist.	Twenty acres of Cuntry measure in Kilkaskin wch. make in Rod measure	030.0.0	Arable 030.		06.0.0

### BARONY OF CARBRYE

	Grosse number	Land Profitable	Land unprofitable
Totall of the aforesaid townes and lands of Teeknevane, Ballibrack Kilkaskin, Derimony, Drummin	A. R. P. 510.0.0	A. R. P. 510 . O . O	. A. R. P. 00.0.0
Ballinekill and Kilpattrick is Totall of the aforesaid Parrish of Ardkill is	A. R. P. 2812 . O . O	A. R. P. 1682 . O , O	A. R. P. and 1130, 0, 0

### PARRISH OF ARDKILL

(21)

(23)1

The aforesd. townes and lands of Teekenevane, Ballibrack, Kilkaskin Derimony, Drummin, Ballinekill, and Kilpatrick meare wth. a maine Red Bogg on the East wch. leadeth to Belladoa on the South, from thence through the Wood to the Red Bogg wch. leadeth to Loghne Cosh betweene the lands of Kilkaskin : and the lands of Porsonstowne on the West And from thence directly to the Red Bogg first menconed.

The pasture, meadow and underwood of the aforesaid townes and lands lye in Comon betweene the severall proprietours.

#### Rent Charge.

Sr. George Blundell Knight English Protestant, Claymeth the yearly rent charge of tenn pounds issueing and growing due outt of the lands of Teeknevane and Ballibrack aforesaid, By Virtue of a deede indented, bearing date the 14<sup>th</sup> of July 1639 made by the aforesaid John Lye of Teeknevane unto Sr. William Colley Knight his heirs and assignes for ever in consideracon of the sume of one hundred pounds with condicon of redeption upon repayment of the said sume of one hundred pounds; as in the said deede produced before us is more fully declared.

THE PARRISH OF CARRICK meareth Northward from the floard of Balliboggan by the River Boine unto the Double Ditch of Ballicom : from thence eastward through the Bogg towards Killinagh and through the same bogg of Killinagh to the lands of of Mooretowne southward, from thence to the lands and meares dividing betweene Ranachan and the Mill of Kilmore, from thence through the Bogg of Killmore downe to the River of Boine wch. said River of Boine leadeth to Kinnafadd a passe into the Kings County, westward from thence all along to the River of Ahecornany a private passage eastward into the Kings County from thence leading to Rahon, and from thence all along the said River to the ffoard of Belliboggan first menconed.

# Parrish of Carrick

Name of the Proprietour and his quallificacon.	Name of the towne and lands.	Number of Acres by estimate of the Country.	Land profitable and the quantity of it.	Land unprofitable and wast.	Value of the sd. lands as they were lett or worth to be lett in the year 1640.
John Bermingham of Rahin Irish Papist.	Rahin & Russelwood ≹ of a plow land.	A. R. P. 183.0.0	Arable – 80 Meadow – 20. Pasture – 60.	A. Shrubbywood 03 Turfe Bogg 20,	[£ s. d.] 30 , 0 , 0

Rahin and Russelwood aforesaid meare on the North wth. the River Boine. On the East from the River Boine wth. the ditch of Ballicone. On the South from the said ditch of Ballicoin to the turfe bogg. And on the West wth the ditch neare Grange.

There is one lowe pyle of a Castle wch. is valued to be worth five pounds upon the aforesaid lands.

# PARISH OF CARRICK

There is one Mill upon the aforesd. lands which is valued to be worth six pounds per ann:

There is one stone thatched house upon the said lands wch. is valued to be worth six pounds.

There is allose one dove house upon the primsses.

There is three acres of Timber wood upon the aforesaid lands wch. are valued to be worth four pounds.

	PARRISH OF CARRICK (24)					
Name of the Proprietour & his Quallificacon.	Name of the towne and lands	Number of acres by estimate of the Country.	Land profitable and the quantity of it.	Land unprofitable and waste.	Value of the sd. lands as they were lett or worth to be lett in the yeare 1640.	
John Bermingham of Carrick Irish Papist.	In Carrick ‡ &	A. R. P. 292 . O . O	Arable – 160 meadow – 012 Pasture Com : 100	Turfe Bogg 20	£ s. d. 60 . o . o	
NOTE.—Edward Bermingham of Grange retourned a Protestant by ye Jury whoe being demanded why they soe retorned him (hee having beene by some of us whoe did know him and tooke him for a papist) were answered that hee came before them & swore hee was a Protestant wch. was the ground & reason of theire so retourneing him.	In Carrick 🛓 qr. of a plow land.	088.0.0	Arable – 055. Meadow – 003. Pasture Com: 025.	Turfe Bogg 05	20.0.0	
John Bermingham of Carrick aforesd.	The one moyetye of Ballindoolin $\frac{1}{2}$ quarter of a plow land,		Arable 050. Pasture Com: 020.	Turfe Bogg 20.	15 . 0 . 0	
Edward Bermingham of Grange aforesd.	The other moyetye of Ballindoolin ½ quarter of a plow land.	090.0.0	Arable 050 Pasture Com. 020.	Turfe Bogg 20.	15.0.0	
The aforesaid John Bermingham of Carrick Irish Papist	In Grange and Kynnafad ½ quarter & ½ part of ½ part of a plow land.	A. R. P. 128.0,0	Arable ofo Meadow oo6. Pasture Com : 50.	Shrubbywood o2 Turfe Bogg 10.	40.0.0	

# BARONY OF CARBRYE

#### PARRISH OF CARRICK

Name of the Proprietour and his qualificacon	Name of the towne & lands	Number of acres by estimate of the Country.	Land profitable and the quantity of itt.	Land unprofitable and wast.	Value of the sd. lands as they were lett or worth to be lett in the yeare 1640.
Nore.—Edward Bermingham of Grange retourned a Protestant by the Jury whoe being demanded why they soe re- tourned him (hee having beene by some of us whoe did know him & tooke him for a Papist) were answered that he came before them & swore he was a Protestant wch, was the ground & reason of their so retourneing him.			Arable 60 meadow 06. Pasture Com : 50.	Shrubbywood o2. Turfe Bogg 10.	£ s. d. 30.00

Totall of the aforesaid townes ]	Grosse number.	Land Profitable		Land unprofitable
& land of Carrick, Ballindoolin, }	A. R. P.	A. R. P.		A. R. P.
Grange, and Kynnafad is	816.0.0	727 . 0 . 0	and	39.0.0

Carrick, Ballindoolin, Grange, and Kynnafad aforesaid meare from the North side of Carrick leading from the lane of Russellwood unto the Bogg of Carrick And unto the middle of the said bogg leading wth. the middle of the partish untill you come to the bog wch. is called Moninribbagh and the lake leading from thence Southward to Ahengowen from thence to Monneparkie and the hillog in the middle thereof from thence southward of the wood of Carrick by an ould ditch and lake leading betweene Attimacoris and Grange through the Curragh into the great ditch of Ahenesillagh from thence directly by a ditch of Boine wch. leadeth Westward to Kynnafadd and Aghcormony from thence to a ditch that meareth betweene the lands of Grange And the lands of Rahin wch. said ditch leadeth North and East along unto the lands of Russellwood and the Bogg of Carrick first menconed.

There is one demolyshed Castle with an orchard there unto belonging upon John Bermingham his lands in Carrick aforesd. wch. said Castle is valued to be worth thirty pounds.

There is allose two quarries of laying stoones upon the lands of Carrick.

There is floure acres with timber wood there upon upon the aforesaid lands of Grainge & Kinnafad wch. said t imber wood is valued to be worth six pounds.

There is on Castle upon the aforesaid John Bermingham his lands in Kinnafadd upon a straight leading into the Kings County wch. said Castle is valued to be worth thirty pounds. There is allose one Castle wth. an Orchard and Dovehouse upon the aforesaid Edward Bermingham his lands of Grainge wch. said Castle is valued to be worth fourty pounds.

There is eight acres of timber wood upon the aforesaid lands of Carrick wch. are valued to be worth twenty pounds.

(25)

### PARISH OF NURNY

PARRISH OF CARRICK.					
Name of the Proprietour and his quallificacon	Name of the towne and lands	Number of acres by estimate of the Country.	Land profitable and the quantity of itt.	Land unprofitable and wast.	Value of the sd. lands as they were lett or worth to be lett in the year 1640.
Dudley Colley of Carbrie Esqr. Protestant	Clonmeene Balligibbin & Ranachan one quarter & <u>1</u> quarter of a plow land.	A. R. P. 360.0.0	Arable 200 Meadow 020 Pasture Com : 100.	A. Shrubby wood 40	
Totall of the afores <sup>6</sup> Parrish of Carrick is		Grosse number A. R. R. 1359 . O . O	Land Prof. A. R. 1027 . 0	P. /	d unprofitable A. R. P. 52.0.0

Clonmeene, Balligibbin and Ranachan aforesaid meare southward wth. the River of the Boine neare Kynnafad from thence by a small ould ditch wch. leadeth directly to a great ditch of Ahensillagh, wch. is the ancient meare westward of the afores<sup>4</sup> lands of Clonmeene from the said lands of Ahensillagh to a lake in the Curra, betweene a place called Attimacony and Grange wch. leadeth Northwardly to the ould ditch neare the oak Park of Carrick from thence through and by a great lake betweene the said Park and the ditch of the arrable lands of Clonmeene aforesaid wch. said lake leadeth through a little Bogg called the Monnie by som small hillogs in the midst of the said Bogg Northward to the lake and to the floard of Ahdoa commonly called the foard of the Bogg of Ahdoa from thence to Kilsint wood & Monin Ribbagh from thence to the streame called the Garr easward from thence by one lake which leadeth to the great floard of Ranachan from thence by the streame of Killmore from thence by a streame neare Crottinboggon; and from thence by a maine shakeing bogg wch. leadeth to the aforesaid River of Boine southward.

Mortgage

The aforesaid lands of Clonmeene, Balligibbin and Ranachan are mortgaged unto Roger Moore of Ballina Irish Papist.

> THE PARRISH OF NURNY meareth from the dirch wch. cometh from the great Red Bogg called Roanroe betweene Carbrye and Nurny southward from the said Bogg to a ditch neare Cloneegare from thence to the Bogg from thence to Brides —weell from thence to the lands of Dirrigart and from thence by the streame of Ballicoin on the east from the sd. streame to the river of Boine And by the said River westward to the Bogg of Killrenagh from thence through one Red Bogg by the lake or streame to ffarrin in minrissan of the lands of Killmore from thence by the lane to Shoanroe wch. leadeth into the maine Red Bogg that is betweene Nurny and Carbrie and from thence to Roanroe first menconed.

# Parrish of Nurny

Name of the Proprietour & his Quallificacon	Name of the towne & lands	Number of acres by estimate of the Country.	Land profitable and the quantity of itt.	Land unprofitable and wast.	Value of the sd. lands as they were lett or worth to be lett in the yeare 1640.
Roger Moore of Ballina Irish Papist	Mooretowne $\frac{1}{4}$ of a plow land.	A. R. P. 70 . 0 . 0	Arable – 50. Pasture Com : 20.		£ s. d. 10.0.0

(27)

# BARONY OF CARBRYE

The sd. Roger Moore of Ballina.	Killien Creagh ½ quarter of a plow land.	75 . 0 . 0	Arable 45. Pasture Com: 20.	Turfe Bogg ro.	10.0.0
Roger Moore aforesaid	Balrennat ‡ of a plow land.	115 , 0 , 0	Arable 100 Meadow 003. Pasture Com : 010.	Shrubby wood o2.	20 , 0 , 0

### PARRISH OF NURNY.

Value of the said Name of the Number of acres Land profitable Land unprofitable lands as they were Proprietour and Name of the and the quantity lett or worth to by estimate of & wast. his qualificacon towne & lands. the Country. of ift. be lett in the yeare 1640. Nurny Roger Moore R. P. Arable £ s. d. Α. 45 of Ballina l quarter of a 87.0.0 Meadow 02 Red Bogg 30 10.0.0 Irish Papist plow land. Pasture Com: 10. Grosse number Land Profitable Land unprofitable

		Contraction of the second		the second
Totall of the aforesd.	2	A. R. P.	A. R. P.	A. R. P.
townes and land is	S	347 . 0 . 0	305.0.0 and	42.0.0
M. materia africad		termine Altaba descriptions for the	the meters Ded Door between	

Mooretowne aforesd. meareth from a ditch running from the maine Red Bogg betweene Mooretowne and ffreagh southward wch. said ditch leadeth downe & by a lake to the lane of Boherithiss [? Boherithip] and all alonge the sd. lane to the comon of fferinimirissone on the west from thence downe to the ould mill streame of Killmore and by the said streame to the more of Killienagh, from thence by a ditch Shroanroe neare Nurnv and from thence by a lake to the Red Bogg eastward wch. leadeth to the ditch comeing downe to the Red Bogg first menconed.

Killien Creagh aforesaid meareth on the West from the ditch of Lahareenekisslane wch. leadeth along to the lands of Dirrigart And by a lake to a ditch wch. leadeth up to the ould towne of Killien Creagh from thence by a ditch Esward wch. leadeth directly to Lahareenekisslane first menconed.

There is eight acres of Arrable land and flour acres of pasture of the aforesaid lands of Killien Creagh wch. lyeth wth.outt the aforesd. meare and joine upon the lands of Kilglasse by a ditch to the Monindea to the meadowe of Balsennott, on the east from thence by a trenche and a ditch southward to a place called the Killea And from thence by a ditch to Brideswell on the west from thence by a streame to the Red Bogg and from thence to a ditch coming out of Monindea.

#### Decree

It appeareth by a deccre outt of the Court of Adiudicacon of Claimes sitt att the Inns Dublin wch. decree beareth date the 23<sup>th</sup> October 1654 that the aforesaid townes and lands of Mooretowne & Killien Creagh were granted by the afores<sup>d</sup> Roger Moore in consideracon of the sume of two hundred pounds unto Sr. William Colle Knight for the tearme of flive hundred yeares by deed dated the first of Aprill 1634, provided that upon payment of the aforesaid sume of £200 unto the said Sr. William the above demise shoulde be void.

#### PARRISH OF NURNY.

(29)

.

(28)

Balrennot aforesaid meareth with the Bogg of Killienagh on the West, from thence by one ditch all along to Kilmore on the south, from thence by one ditch to Killea on the East, and from thence by one ditch to the Red Bogg of Killienagh first menconed.

There is one ould Castle upon the aforesaid lands of Balrennot wch. is valued to be worth twenty pounds.

There is allose upon the lands of Balrennott aforesaid one quarrie of laying stoones.

Nurney aforesaid meareth from a bogg up to one ditch westward from Shroanroe estward by a lake of the Red Bogg southward. And through the same bog to Roanroe estward. And by one ditch Northward to the moore of Killienagh And through the sd. moore or bogg first above menconed.

### PARISH OF KILRIENNIE

Name of the Proprietour & his quallificacon.	Name of the townes and lands.	Number of acres by estimate of the Country,	Land profitable and the quantity of itt.	Land unprofitable and wast,	Value of the sd. lands as they weere lett or worth to be lett in the yeare 1640
Sr. John Gifford Knight Protestant	Killinagh and Ballicoin $\frac{1}{4}$ and $\frac{1}{2}$ quarter of a plow land.	A. R. P. 160 . O . O	Arable 100 Meadowe 010 Pasture Com : 040	Shrubbywood 10.	£ s. d. 60 , 0 , 0

Totall of the aforesaid	J	A. R. P.	A. R. P.	A. R. P.
Parrish of Nurny is	S	507 . 0 . 0	455 . 0 . 0	and 52.0.0

Ballinagh and Ballicoin aforesaid meare Northward with the River of Boine Esward wth. the lands of Killrienny and Killien Creagh from thence by a brooke to a ditch leading to the lands of Derrigart and the lands of Cloghernick, from thence by a great ditch to Tworenia Ultagh, from thence by a ditch and lake to a maine Red Bogg betweene Killinagh and Carrick Southward, from thence through the same Bogg to Coghnekeeragh and through the same bogg to Brackaghmore, from thence to a great double ditch wch. leadeth directly downe to the River of Boine first mencomed.

Claime

Sr. John Gifford aforesd. Knight claimeth the aforesaid lands of Killinagh and Ballicoin as his inheritance granted unto him by pattent from the late King bearing date the 14<sup>th</sup> of December 1638.

THE PARISH OF KILRIENNIE commonly called Abbotts Land meareth from the Brooke of Killglasse leading neare Conteigh to ffarran Abbo and through the meadow by a lake neare Acremorevacaris from thence to Killinroe from thence by a ditch to the moore betweene Kilglasse and Garrisker and through the Bogg or moore to a lake under Knockanroe wch. leadeth to Brideswell from thence by a ditch to the top of the east hill towards Balrennott from thence by a ditch to a laine called Knockangowen wch. leadeth neare unto the towne of Ballrennott from thence by a lane to a place called Tohir Ishall belonging to the lands of Killien Creagh on the South from thence by a ditch to a lake wch. is the meare betweene Killien Creagh, Kilrienny and Derrigart wch. sd. lake leadeth to the ditch of Killienagh wch. leadeth to the Brooke that goeth to ffearlennon. And from thence to the glost of Balionane.

# Parrish of Kilriennie

Name of the Proprietour an his Quallificacon	Name of the towne & lands	Number of Acres by estimate of the Country.	Land profitable and the quantity of itt.	Land unprofitable and wast.	Value of the sd. lands as they weere lett or worth to be lett in the yeare 1640.
Thomas Loftus of Killion Protestant	Killriennie Kilglasse and Ballinglug ½ & ½ quarter of a plow land.	A. R. P. 320.0,0	Arable 200 Meadow 010 Pasture Com : 100.	A. Shrubby wood 10	£ s. d. 80.0.0

(31)1

Two thirds of ye tythes of the aforesaid parrish of Kilriennie belong to Sr. Robert King Knight and yeilded in the yeare 1640 tenn pounds per ann.

The other third part of the tythes of the said Parrish of Kilriennie weere possessed in the yeare 1640 by Leuiet Coll John Huetson then vicar and to be sett in the sd. yeare weere valued to be worth five pounds per ann :

THE PARRISH OF BALLINEDROMNY meareth westward at Bunglasse from thence by the River of Boine wch. leadeth to Aharuske Scarnnegorpe from thence by a ditch to Labbinly in the middle of a great Red Bogg : and from Labbinly wth. a straight ditch unto the Blackwater estward wch. said River leadeth to Ahanararah from thence to a great Red Bogg Glassetulsan and Ahanafort from the sd. Red Bogg to a floard called Affadda from thence by a ditch directly to a Red Bogg leading beyond the towne of Garrisker called the Kill, by a ditch Northward from thence by a mill pond close to the Mill of Clonuffe from thence by a streame to the floard of Kilkanrick and over the streame to a Croft called Crotti Clonteig from thence to the streame of Brideswell to the middle of the Bogg betweene Kilglasse and Garrisker from thence by a lake to Moninduffe wch, leadeth to the Bogg of Cornemuckelagh from thence to Ballinefahie from thence by a ditch leading westward of Loghanbrigh And from thence by a streame wch. runneth to a Bogg that goeth Bunglasse first above menconed.

# Parrish of Ballinedromny

Name of the Proprietour and his Quallificacon	Name of the towne & lands	Number of acres by estimate of the Country.	Land profitable and the quantity of itt.	Land unprofitable and wast.	Value of the sd. lands as they were lett or worth to be let. in the yeare 1640
John Bermingham Morrice Bermingham & Garrett Bermingham all of Garrisker Irish Papists joint proprietours of	Garrisker ‡ of a plow land.	A. R. P. 262 . O . O	A. Arable 80 Meadow 10 Pasture Com : 70	Shrubby wood oo2 Red Bogg 100	

Garrisker aforesaid meareth att the floard KilKanrick southward to ye. sd. towne to Crotti Clonteig belonging to Killglasse wch. leadeth to the ditch of Upper Ballmefae weastward unto Loghaunbrigh, from thence by one ditch wch. leadeth to a lake that divdeth betweene Ballincug and Garrisker from thence by a bogg that goeth to Acrelacase from thence by one ditch to the maine Red Bogg wch. meareth Ballina on the east from the said Red Bogg to one ditch wch. leadeth to the Mille of Clonuffe. And from thence to Ahekillranrick first menconed.

> <sup>1</sup>Page 32 blank in text <sup>2</sup>The letters "A. R. P." are printed as in text.

(33)1

### PARISH OF BALLINEDROMNY

### PARRISH OF BALLINEDROMNY.

Name of the Proprietour & his Quallificacon	Name of the towne and lands.	Number of Acres by estimate of the Country	Land profitable and the quantity of itt.	Land unprofitable and wast.	Value of the said lands as they weere lett or worth to be lett in the yeare 1640
Robert Doyly Protestant	A percell of land called Calfesland.	A. R. P. 17 . O . O	Arable og Meadow o5 Pasture Com : o3.		£ s. d. 02 . 0 . 0

Calfesland aforesaid meareth wth. the lands of Ballmekill on the West, and towards the East wth. the lands of Moyvally and the lands of Ballinedromny and from thence to the lands of Ballinekill aforesaid.

Edward Bermingham of Ballinedromny Irish Papist	Ballinedromny ‡ of a plow land.	A. R. P. 70 . 0 . 0	Arable Meadow Pasture Com :		Shrubby wood 10 Red Bogg 30	£ s. d. 30.0.0
--	------------------------------------	------------------------	-----------------------------------	--	--------------------------------	-------------------

Ballinedromny aforesaid meareth wth. the lands of Garrisker Southward wth. the lands of Balliomane, Westward wth. the lands of Ballinekill, Northward wth. the lands of Moyoally to the floard of Ahageereane. And from thence unto the Red Bogg Eastward.

#### Rent Charge.

Sr. George Blundell Knight claymeth a rent charge of tenn pounds per ann : issueing and growing due outt of the aforesaid lands of Ballinedramny, granted by the abovesaid Edward Bermingham by deede indented dated the 19<sup>th</sup> of December 1635 in consideracon of the summe of one hundred pounds unto Sr. William Colly Knight provided allways upon payment of the said sume of one hundred pounds the said deede should be void and of none effect.

#### PARRISH OF BALLINEDROMNY.

Name of the Proprietour & his Quallificacon	Name of the towne and lands	Number of acres by estimate of the Country.	Land profitable and the quantity of itt.	Land unprofitable and wast.	Value of the said land as they were lett or worth to be lett in the yeare 1640.
Thomas Ashe of Moyrally Irish Papist.	Moyvally ‡ of a plow land.	A. R. P. 480.0.0	Arable 120. Meadow 040. Pasture Com : 300.	A. Turfe Bog 20	£ s. d. 60 . 0 . 0

#### Rent Charge.

Sr. George Blundell Knight enjoyeth a yearely rent charge of twenty pounds issueing and growing due out of the above lands of Moyvally graunted by the aforesaid Thomas Ash unto Sr. William Colly Knight in consideracon of the sume of two hundred pounds with condicton of Redemption as in the said dede bearing date the 19<sup>th</sup> of December 1635 is sett forth.

There is one ruined castle and one tuck mill upon the aforesaid lands of Moyvally.

(34)

189

(35)

# BARONY OF CARBRYE

Patrick Plunkett of Longwood Esq <sup>*</sup> Irish Papist	Ballinekill and Ballionane $\frac{1}{2}$ plow lands.	A. R. P. 370 . O . O	A. Arable 120 Meadow 010 Pasture Com : 150.	A. Shrubbywood 40. Red bogg 50.	£ s. d. 60.0.0
The said Patrick Plunkett	Derrinlug ‡ of a plow land.	180 , 0 . 0	Arable 080 Pasture Com - 100		30 . 0 . 0

	OTODOC HUILDOL.	TROTTO T TOTTOODIO	mann anpiontable.
	A. R. P.	A. R. P.	A. R. P.
Totall of the aforesaid Parrish }	1479 . 0 . 0	1227.0.0 and	252 . 0 . 0

### PARRISH OF BALLINEDROMNY.

Ballynekill and Ballionane aforesaid meare wth. the lands of Longwood in the County of Meath on the North side from thence by a ditch all allong unto the River of Boine wch. said River meareth betweene the aforesaid lands and the lands of Scribog on ye west from thence by the Land of Cloynard to the tocher of Bunglasse, Southward wth. a great Red Bogg betweene the aforesaid lands, the lands of Kilrathmurry the lands of Ballinglugg and the lands of Garrisker And Esward by a ditch along betweene the aforesaid lands the lands of Ballinedromny and Calfesland And from thence to Longwood first menconed.

#### Rent Charge.

It appeareth by a decree outt of the Court for Adiudicacon of Claymes bearing date the  $23^{th}$  of October 1654 that the aforesaid Patrick Plunckett in consideracon of ye sum of one hundred pounds did by deed of ffeofment dated the  $4^{th}$  of July 1636 make over unto Sr. William Colly Knight the yearely Rent Charge or Anuety of tenn pounds outt of the two hamletts and ffeilds of Ballynekill aforesaid for the tearme of flourty years wth. condicon of redemption upon payment of the aforesaid summe of  $f_{cloo}$  wth. the arranges of Rent.

Deringlug aforesaid being a percell of lands wth. outt the meares of the Barrony is meared wth. the County of Meath as followeth vizt.—wth. the Blackwater mearing betweene the said lands and Deringlug the lands of Clunguffin and the lands of Ballin Esward from thence to the lands of Castle Rickard, Ahenehely Northward from thence by a ditch to Moyfin in the said County of Meath Westward from thence by a ditch betweene the lands of Derinlug and the lands of Longwood unto the Blackwater mearing upon Clongffyn aforesaid.

Two thirds of the tythes of all and singular the parrishes and townes in the aforesd. Barrony of Carbrie (excepting the parrish of Killrienny aforesd. are enioyed by Sr. George Blundell Knight, and weere worth to be lett in the yeare 1640 two hundred pounds per ann.

The other third part belonged unto the Vicar in the years 1640 and to be sett in ye said years were worth one hundred pounds per arm:

> JA: PEISLEY HENRY MAKEPEACE

SA: NICHOL

 $(36)^1$ 

190

<sup>1</sup>Page numbered 37 blank in text.

# INDEX OF IRISH PAPIST PROPRIETORS

	Page	D. E.	Page	М.	Page
А.					
Thomas Ash	35	ff.		Roger Moore Roger Moore Roger Moore	··· 09 ·· 10 ·· 27
В.		Sr. Luke ffitzGerald	15	John Moore	28
John Barmngham John Barmngham	·· 03	G.		N. O.	
John Bermingham John Berningham	··· 10 ··· 17	н. і.		р.	
William Bermingham Peirce Berningham William Berningham	18 19 20	К.		Patrick Plunckett	•• 35
John Berningham John Berningham Edward Berningham	··· 23 ·· 24 ·· 24	Danyeil Keighan Garrett Keating	·· 06 ·· 20	Q. R. S. T. U.	
Edward Berningham John Berningham Morrice Berningham	·· 25 ·· 33 ·· 33	L.		w.	
Garrett Berningham Edward Berningham	·· 33 ·· 34	John Lye John Lye	IO I2	James Welch	12
с.		Oliver Lynagh Peirce Lynagh John Lye	··· 15 ·· 15 20	X. Y. Z.	

# INDEX OF ENGLISH PROTESTANT PROPRIETORS

	Page	D.	Pgge		Page
A. B.		Robert Dayly	34	I. K.	
С.		E. ff.		L. Thomas Loftus	31
Dudley Colley Dudley Colley .	. 07 . 13 . 18	G. Sr. John Gifford	29	M. N. O. P. Q.	
Dudley Colley	. 19 . 26	H. William Huetson	07	R. S. T. U. W. X. Y. Z.	

# INDEX OF TOWNES NAMES

		Page	1		Page	C.		Page
А.						Caluestowne		 05
			Ballibrack	 	20	Clonkearane		 05
Ardkill		18	Ballinekill	 	20	Clonuffe		 07
			Ballindoolin	 	24	Caddamstowne		 09
			Balligibbin	 	26	Clonagh	 ÷.	 IO
В.			Ballrennot	 	27	Carbrie		 13
			Ballicom	 	29	Clonkeene		 13
Ballinemallagh	 	05	Ballinglug	 	31	Cassmany		 13
Ballinderry	 	06	Ballinedremny	 	34	Collinstowne		 18
Ballina	 	00	Ballinekill	 	35	Conagh		 19
Ballinane	 	13	Ballionane	 	35	Carrick		 24
Ballihagan	 	13 '			33	Clonmeene		 26
Ballimackey	 	15	1			Calfesland		 34

# INDEX TO TOWNES NAMES [continued]

			Page	I.			Page	N.			Page
D	).							Nurny			28
				Irry			03				
Dunferth			03				- Cher				
Disert			03					0			
Dirrigart			13	K.							
Dritt			17					P.			
Derrimony		÷	20	Killien		3	03	1			
Drummin			20	Killmurry			03	Parsontowne	·		18
Derringlug			35	Killshanchoe			03	A CONSTRUCTION OF THE			
		1.12		Killmorebranna			12	Q.			
				Killmorre			13	~			
				Kilrathmurry			15				
				Killcaskin			20	R.			
ff.				Kilpatrick			20				
				Kinafad			24	Rahin			23
ffreagh			13	Killienkreagh			27	Russellwood			23
nicagn	• •		+0	Killienagh			29	Ranachan			26
				Killriennick			31				
				Kilglass			31				
G				Trugiass			2.	S.			
	10			L.				0.			
Gurtin			03	1.							
Gurtin Presco	wh ···		13	M.				T.			
Graing			24	the second				1.			
Graing	• •			Mulchigh			03	Tonrage			07
Garrisker		÷.÷.	25	Mucklow	••	• •		Thomastowne	••		09
Galliskei	••		33	Movlerstowne	•••	• •	03	Teekenevane			20
				Martinstowne	11		05	recenevane	••	••	20
T	T			Mooretowne	• •	• •	09 .				
E	1.				11	• •	27	U. V. W.	v v	7	
				Monally	• •	• •	35	U. V. W.	A. 1.	he .	

# INDEX OF TIMBER WOOD & OF COMON


			Page	1	Е.		Page		Page
A	Α, ·				ff.			L. M. N. O. P.	
Com	ons B.			Tin	mber G.			R.	
Ballinekill Ballibrack		··· ··	21 21	Grange	••	• ••	25	Timber R.	
Timb	er C.				н. I.			Rachin Russellwood	23
Carrick			25					S.	
Coñic	ons D.			Tin Kynnafad	mber K.		25	Comon T.	
Derrinany Drummin	::	••	21 21		ions K,			Teekenevane	[21]
Tim	ber D.			Killmorebra Kilcaskin	nnagh 		12 12	V. W. X. Y. Z.	
Dunfirth			[3]	Kilpatrick			21		

# INDEX OF OBSERVACONS

			Page	D.	Page	L.	Page
Α.				In Dunferth one house & one mille	03	M. In Moylerstowne	. 06
In Ballinderry	<i></i>		06	one mine		one Castle	
one castle In Balline one castle	a	••	IO	' E. ff.		In Moyvally one castle & one mill	• 35
In Ballrennott one castle & one quarry.	••	••	29	G.		N. O. P. Q.	
				In Grange one castle & one Dove house	25	R.	
C.						In Rachin	. 23
In Clonuffe one Mill	••	••	07	н. і.		one mille and one dove house	
In Clonagh	••		11	K.			
In Carrick one castle & two quarries		••	25	In Killnafad two castles and one dove house	25	S. T. U. W. X. Y. Z.	

Examined

M. J. MCENERY.



# KILDARE Barronie of IKEATH[Y] and OUGHTERRENN[Y]

Parrishes in the said Barrony

CLONCURRY	· • •	 ••		••		03
SKULLOGSTOWN	E	 	·••		·	13
DONMURCHILL		 		•••		15
DONEDAE		 				17
MAYNHAM		 ••				21
BALRAINE		 				25
CLONSHANBOE		 				31
KILCOCK		 			• ••	33



THE SURVEY OR ESTIMATE of the Barrony of Ikeathy Oughterrenny taken by us whose names are hereafter subscribed by vertue of a Commission from ye Rt. Honob10 the Lord Deputy & Council bearing date ve 20th of Septembr. 1654.

### Meares.

meareth on the East wth. the River Levrin and Oughterrenny meareth wth. the River called the wth, some other ditches and lakes in ye Barrony Rye water and wth, ye Barrony of Deace in the of Sall<sup>1</sup>. On ye West ye said Barrony of Keathy County of Meath and on the South the aforesaid and Oughterrenny meareth with the River called Barrony of Keathy and Oughterrenny meareth Blackwater and divers Boggs and Moores ptly in with sevall Ditches and Lakes in ye Barrony of the Barrony of Carberry and partly in ye Barrony Clane. of Moyfenragh in the County of Meath. On the

The said Barrony of Keathy and Oughterrenny North the said Barrony of Keathy and

### Rivers.

vizt. The River Leyrin which runneth on ye wch. runneth on ye North side of the said Barrony. Eastside of the Barrony. The River called the

There is in the said Barrony of Keathy and thereon yt meareth betwixt the said Barrony and Oughterrenny and towne of Cloncurry one passe the Barrony of Moyfenragh in the County of Meath. leading from Dublin to Athlone wth. a Bridge

There runneth through and by the aforesaid Blackwater which runneth on the West side of the Barrony of Keathy & Oughterrenny three Rivers Barrony, and the River called the Rye Water

### Passes.

### Soyle.

The soyle of the aforesaid Barrony of Keathy indifferent good for corne and cattell. and Oughterrenny is generally low and wett and

### Mannors.

There is in the aforesaid Barrony of Keathy of Cloncurry The Manno<sup>r</sup> of Donedae The Manno<sup>r</sup> and Oughterrenny foure Mannors vizt. The Mannor of Rathcoffie and the Mannor of Maynham.

(2)

THE PARISH OF CLONCURRY meareth on the East with the parish of Kilkocke. On the West wth. ye River called Blackwater. On the North wth. ye River called Rye water, and on the South with the Parish of Donedae.

# Parish of Cloncurry

Name of the proprietor and his Qualificacon.	Name of the towne and lands.	towne and by estimate of		Land unprofitable and wast.	Vallue of the said lands as they were let or worth to be let in the yeare 1640
Note.—George Aylmer of Hartwell Esqr. retourned a Protestant by ye Jury but knowen to have continued with ye Rebells in ye first yeare of the Rebellion and to have gone to Mass wth. them, died a papist and bred his children all papists.	Cloncurry	A. R. P. 460.0.0	Arrable 250 Meadow 040 Pasture Com 150	Shrubby wood 20	£ s. d. 125 . 00 . 00
The said George Aylmer	Fenaghes	210 . 0 . 0	Arrable 120 Meadow 010 Pasture Com: 020	Shrubbywood 60	060 - 00 - 00
The said George Aylmer.	Killiaghtenry	128 . 00 . 00	Arrable 80 Mead9w 04 Pasture 20	Shrubby wood o4 Red Bogg 20	40 . 00 . 00

### PARISH OF CLONCURRY.

(4)

Name of the Proprietour and his Qualificacon	Name of ye towne and lands	Number of Acres by Estimate of the Country.	Land profitable and ye quantity of it.	Land unprofitable and wast.	Vallue of the said lands as they were let or worth to be let in the yeare 1640.	
The aforesaid George Aylmer of Hartwell Esq.	Corcranstowne	A. R. P. 126 . 00 . 00	Arrable 120 Meadow 006		£ s. d. 60 . 00 . 00	

[3]

#### PARISH OF CLONCURRY

The said George Aylmer	Ballykealan	040 . 00 . 00	Arrable 40		10 00.00
The said George Aylmer	Kilbride	15800.00	Arrable 120 Meadow 014 Pasture 020	Shrubby wood 04	60 . 00 . 00
		Land profitab	le Land un	profitable.	
Totall of the afore belonging unto Geo Hartwell Esq is II	orge Aylmer of (	A. R.	P. A. 00 and 108.	R. P.	

Cloncurry aforesaid lyeth Eastward of the River called Blackwater and the lands belonging to John Bemingham of Dunfert called the Diseart, Westward of Walter Hussey his lands of Cappochbegg. North of Mgrrice fitz Gerrald of Osberstowne his lands of Skullogstowne And southward of the Rye water and William ffitz Gerrald his lands of Rathtrowen in the County of Meath.

There is upon the aforesaid lands of Cloncurry one Castle which is vallued to bee worth fourty pounds sterl.

Fenaghes aforesaid lyeth Eastward of Morrice ffitzGerrald of Osberstowne his lands of Skulloghstowne Westward of Sr. Andrew Aylmer of Donedae knt. his lands of Kilmagarrog Northward of ye aforesaid George Aylmer of Hartwell his lands of Cultrym, and Southward of the said Aylmer his lands of Corranstowne

Killiaghterry aforesaid lyeth Eastward of William ffitz Gerrald his lands of Kilballynerin, Westward of James ffitz Gerrald of Lackagh his lands of Boystowne, Northward of John Aylmer of Ballykennan his lands of Nicholstowne and Southward of the Rie water and Christopher Hussey his lands of Ardram in the County of Meath.

There is upon the lande of Killiaghterry aforesaid one Mill wch. in the yeare one thousand six hundred and forty was held to be worth twelve pounds p annum.

Corcranstowne aforesaid lyeth Eastwarth of Morrice ffitzGerrald of Osbertowne his lands of Skullogstowne Westward of John Aylmer his lands of Ballykennan, Northward of George Aylmer of Hartwell his lands of ffenaghes and Southward of Sr. Paule Davis his lands of Grangemore.

#### PARRISH OF CLONCURRY.

Ballykeatan lyeth Estward of Morrice Fitz Gerrald of Osberstowne his lands of Skullogstowne. Westward of George Aylmer of Hartwell his lands of Fenaghes Northward of the said George Aylmer his lands of Cultrim and . Southward of the said George Aylmer his lands of Corcranstowne.

Kilbride aforesaid lyeth Eastward of the River called Blackwater and of John Bermingham of Dunferth his lands of Disert in the Barroney of Carbry, Westwards of George Aylmer of Hartwell his lands of Corkanstowne, Northward of Sr. Andrew Aylmer of Donedae his lands of Oredstowne, and Southward of the said Aylmer of Hartwell his lands of Cloncurry.

199

(6)

#### BARONY OF IKEATHY AND OUGHTERRENNY

Name of the Proprietor and his Qualificacon	Name of the towne & lands.	Number of Acres by estimacon of ye Country	Land profitable and ye quantity of it.	Land unprofitable and wast.	Vallue of ye said lands as they were let or worth to be let in ye, yeare 1640.
Edward fioster of Cloncurry Irish Papist.	Abby of Cloncurry.	A. R. P. 10.00.00	A. Arrable 10		£ s. d. 02 . 10 . 00

The said lands being parcell of Cloncurry is meared with Cloncurry (vizt.) Cloncurry Lands lye Eastward of the River called Blackwater and of John Bermingham of Dunferth his lands called the Desert, Westward of Walter Hussey his lands of Cappachbegg Northward of Morrice ffitz Gerrald of Osberstowne his lands of Skullogstowne and Southward of the River called the Rie water and William ffitz Gerrald his lands of Rathrowen in the County of Meath.

#### PARRISH OF CLONCURRY.

Name of the Proprietor and his qualificacon.	Name of the towne and lands.	Number of Acres by estimate of the Country.	Land profitable & ye quantity of it.	Land unprofitable and wast	Vallue of the said lands as they were let or worth to be let in the yeare 1640.
Mathew Aylmer of Ballycannon Protestant,	Ballicannon	A. R. P. 140. 00. 00,	Arrable 120 Meadow 020.		£ s. d. 30 . 00 . 00
The said Mathew Aylmer.	Nicholstowne	130 . 00 . 00	Arrable 120 Meadow 010.		30 . 00 . 00

	Land
Totall of the said Townes of 1	А.
Ballicannon and Nicholstowne is	270

Land Profitable A. R. P. 270.00.00

Ballicannon aforesaid lyeth Eastward of George Aylmer of Hartwell his lands of Corcranstowne Westward of Nicholas Wogan of Rathcoffie his lands of Porte Northward of the said Wogan his lands of Belgard and Southward of Sr. Paule Davis his lands of Grangemore.

There is upon ye aforesaid lands of Ballycannon one decayed stone house.

Nicholstowne aforesaid lyeth Eastward of George Aylmer of Hartwell his lands of Cloncurry, Westward of Walter White his lands of Kilm<sup>e</sup>.voyne, Northward of Sr. Paule Davis his lands of Grangemore and Southward of George Aylmer of Hartwell his lands of Killiaghterry.

#### Chiefe Rent.

The jury returne that there hath beene a Chiefe Rent or rent charge of fourty shillings payable unto George Aylmer of Hartwell out of the above said lands of Nicholstowne.

7.

#### PARISH OF CLONCURRY

PARRISH OF CLONCURRY.

Name of the Proprietor & his qualificacon	Name of the towne and lands.	Number of Acres by estimate of the Country.	Land profitable and ye quantity of it.	Land unprofitable and wast.	Vallue of the said lands as they were let or worth to be let in ye yeare 1640.
James White Protestant	Pitcharstowne Lochfea and Kilm°vyny	A. R. P. 170 . 00 . 00	Arrable 140 Meadow 020	Shrubby } IO wood	£ s. d. 35 . 00 . 00

The aforesaid lands of Pitcharstowne, Lochfea and Kilm<sup>e</sup>voyny lye Eastward of James ffitz Gerrald of Lackagh his lands of Whitestowne and Bogstowne, Westward of John Aylmer his lands of Nicholstowne, Northward of Sr. Paule Davis his lands of Grangemore and Southward of the Rye Water.

#### Claime.

Walter White sonne and heire of the aforesaid James White claimeth the aforesaid lands of Pitcharstowne, Lochfea and Kilmevoyne as his inheritance.

#### Chiefe Rent.

The Jury returne that there hath beene a Chiefe Rent of seaven shillings and six pence per annum payable out of the above townes and lands of Pitcharstowne, Lochfea, and Kilmevoyne unto George Aylmer of Hartwell Esq.

#### PARRISH OF CLONCURRY.

Name of ye Proprietour and his Qualificacon.	Name of the towne and lands.	Numbr. of Acres by estimate of the Country.	Land profitable and ye. quantity of it.		Vallue of the said lands as they were let or worth to be let in ye yeare 1640.
Sr. Paule Davis knt. Protestant	Grangemore	A. R. P. 250 . 00 . 00	Arrable 240 Meadow 010		£ s. d. 60 . 00 . 00
The said Sr. Paule Davis	Ballykechan	A. R. P. 160 . 00 . 00	Arrable 80 Meadow 20	Shrubby wood of.	20 . 00 . 00

)	Land profitable	Land unprofitable
The said lands of Grangemore A.	A. R. P.	A. R. P.
and Ballycheachan consist of 356	350.00.00 and	06.00.00

Grangemore aforesaid lyeth Eastward of George Aylmer of Hartwell his lands of Cloncurry, Westward of Sr. Paule Davis his aforesaid lands of Ballycheachan Northward of the said George Aylmer of Hartwell his lands of Corcranstowne and Southward of John Aylmer his lands of Nicholstowne

Ballykeachan aforesaid lyeth Eastward of Sr. Paule Davis his aforesaid lands of Grangemore, Westward of Nicholas Wogan of Rathcoffie his lands of Port, Northward of John Aylmer his lands of Ballykennon and Southward of Walter White his lands Pitcharstowne.

201

(8).

(9)

#### BARONY OF IKEATHY AND OUGHTERRENNY

(10)

Name of ye Proprietor & his qualificacon	Name of the towne & lands.	[Number of Acres by estimate of the Country.] <sup>1</sup>	Land profitable & ye quantity of it.	Land unprofitable and wast.	Vallue of ye [said lands as they were let or worth to be let in ye yeare 1640.]
Walter Hussey of Cappachbegg Irish Papist	Cappachbegg.	A. R. P. 260.00.00	Arrable 220 Meadow 010 Pasture 010	Bogg 20	£ s. d. 110.00.00

PARISH OF CLONCURRY.

Cappachbegg lyeth Eastward of George Aylmer of Hartwell his lands of Cloncurry, Westward of the said Aylmer his lands of Killiaghteerry, Northward of Sr. Paule Davis his lands of Grangemore and Southward of the Rye Water and County of Meath.

There is upon the lands of Cappachbegg aforesaid one Castle now wast.

William fitz Gerrald of Rathtrowen Irish Papist	Kilbarlynerin	go , oo , oo	Arrable Meadow Pasture	40 10. 30	Redbog	10.	£ . s d. 20 . 00 . 00
---	---------------	--------------	------------------------------	-----------------	--------	-----	--------------------------

Kilballynerin aforesaid lyeth Eastward of George Aylmer of Hartwell his lands of Cloncurry, Westward of Walter Hussey his lands of Cappachbegg, Northward of the said Aylmer of Hartwell his lands of Cloncurry and Southward with the River called the Rye water and the County of Meath.

	(11)				
Name of the proprietor and his qualificacon.	Name of the towne and lands	Number of Acres by estimate of the Country.	Lands profitable and ye quantity of it.	Land unprofitable and wast.	Vallue of ye. said lands as they were let or worth to be let in ye yeare 1640.
Sr. Andrew Aylmer of Donedae Irish Papish	Kilmagarrog	A. R. P. 43 . 00 . 00	Arrable 40 Meadow 03		£ 5. d. 20.00.00
The said Sr. Andrew Aylmer.	Oredstowne	130 . 00 . 00	Arrable 120. Meadow 010.		60 . 00 . 00

Land Profitable.

Totall of the said lands of A. Killmagarrog & Oredstowne is 173

173 . 00 . 00

Kilmagarrog aforesaid lyeth Eastward of George Aylmer of Hartwell his lands of ffenaghes, Westward of Nicholas Wogan of Rathcoffie his lands of Belgard. Northward of the aforesaid Aylmer his lands of Cultrim, and Southward of John Aylmer his lands of Ballykenan.

Oredstowne aforesaid lyeth Eastward of Morrice FitzGerrald of Osberstowne his lands of Skullogstowne, West ward of George Aylmer of Hartwell his lands of Corcranstowne. Northward of the said Morrice ffitzGerrald his lands of Skullogstowne, and Southward of George Aylmer of Hartwell his lands of Kilbride.

	Land	profit	table		Land	unpre	ofitable
Totall number of Acres of	А.	R.	Ρ.		А.	R.	P.
the aforesaid Parrish of Cloncurry is }	2312.	00.	00	and	154.	00.	00.
A. R. P.							
2466 . 00 . 00							

<sup>1</sup>This caption omitted in the text.

#### PARRISH OF CLONCURRY.

The great tithes of the aforesaid Parrish of Cloncurry was possessed in the yeare 1640 by Sr. Paule Davis knt. and ye small tithe of the said Parrish was possest in the said yeare by the Vicar Mr. Jordon, but how either of them were set in ye said yeare cannot be found out by reason yt most of the inhabitants of the aforesaid Barrony are either dead or transplanted into Connogh.

Note.—The Jury were informed that both the great and small tithe of Oredstowne, Corcranstowne and Ballycarroll were enjoyed in the yeare one thousand six hundred and forty by the aforesaid Mr. Jordan then Viccar.

#### Cheife Rent.

The Jury for ye aforesaid Barrony of Ikeathy and Oughterrenny returne that there is a Cheife Rent of Sixty pounds p anum payable out of ye aforesaid Parish of Cloncurry and the Parrish of Donedae unto Nicholas Wogan of Rathcoffie Esq Irish Papist.

## Parrish of Skulloghstowne

Vallue of the Number of Acres Land profitable Land unprofitable said lands as Name of the and the Proprietour Name of the by estimate of and wast. they were let or worth to be let and his towne and lands the Country. quantity of it. qualificacon in ye yeare 1640. Morrice ffitz Gerrald R. P. Arrable 300 s. d. A., A. Meadow 016 Shrubbywood 160 . 00 . 00 of Skullogstowne 420 . 00 . 00 02 Pasture 060. Red bogg Osberstowne 40. Irish Papist.

The towne and parrish of Skullogstowne aforesaid lyeth Eastward of the River called Blackwater, Westward of George Aylmer of Hartwell his lands of ffenaghes, Northward of Sr. Andrew Aylmer his lands of Donedae, And Southward of the said Sr Andrew Aylmer his lands of Ovedstowne.

There is upon ye aforesaid lands of Skullogstowne one stone house which is vallued to be worth twenty pounds sterling.

There is also upon the said lands one quarrie of stone.

#### Mortgage.

Charles Clarke Esq for and on the behalfe of Phillipp Wenman claimeth one mortgage of one hundred pounds upon ye lands of Skullogstowne aforesaid made unto him by ye aforesaid Morrice fitz Gerraid.

#### Lease.

The said Charles Clarke doth also for and on the behalfe of the aforesaid William Phillipp Wenman claime one lease of thirty and one yeares upon the aforesaid lands of Skullogs towne made in ye yeare 1635 by the abovesaid Morrice ffitz Gerrald unto the aforesaid Clerke he paying yearly the above sume of one hundred and sixty pounds sterl:

#### PARRISH OF SKULLOGSTOWNE.

The great and small tithes of the aforesaid parrish of Skullogstowne were in the yeare 1640 possessed by Christopher Golborne Clerke, but how the same were then set or worth to be set cannot be found out by reason yt most of the inhabitants of the aforesaid Barrony of Keathy and Oughterreny are either dead or transplanted into Connaught.

203

#### (12)

(13)

(14)

#### BARONY OF IKEATHY AND OUGHTERRENNY

## Parrish of Donmurchill

Vallue of the Name of the said lands as Land profitable Proprietor Land unprofitable they were let or Number of Acres and his Name of the by estimate of and ye quantity of it. and wast. worth to be let qualifica? on towne & lands. the Country. in ye. yeare 1640. Sr. Andrew Avlmer d. R. P. s. A. A. A. Donmurchill Arrable of 200 . 00 . 00 180 Red Bogg IO 90 . 00 . 00 Donedae Knt. Pasture 010 Irish Papist.

The aforesaid towne and Parrish of Donmurchill lyeth eastward of the River called Blackwater, Westward of Sr. Andrew Aylmer his lands of Donedae, Northward of Phillipp fitz Gerrald his lands of Stablerstowne, and Southward of Morrice fitz Gerrald of Osberstowne his lands of Skullogstowne.

The tythes of Donmurchill aforesaid were possessed in Anno 1640 by Christopher Golborne Clerke and to be set in the said yeare were valued to be worth twelve pounds per ann.

> THE PARRISH OF DONEDAE meareth on the East wth. the parrish of Clonshanboe, on the West wth. the Parish of Donmurchill, on ye North with the parish of Cloncurry and on the South with the parish of Mayneham.

## Parrish of Donedae

Name of the Proprietour and his Qualificacon	Name of the towne & lands.	Number of Acres by estimate of ye country.	Land profitable and ye quantity of it.	nd ye quantity and wast.	
Sr. Andrew Aylmer of Donedae Knt. Irish Papist.	Donedae	A. R. P. 153.00.00	Arrable 120 Meadow 020	A. Shrubby wood 13	£ s. d. 60 . 00 . 00
The said Sr. Andrew Aylmer Knt	Kilnemoragh	150 . 00 . 00	Arrable 120 Meadow 010 Pasture 006	Shrubby wood 04 Red Bogg 10.	60 . 00 . 00

Totall of the atoresaid lands of A. Donedae and Kilnemoragh is 303 Land profitable Land unprofitable A. R. P. A. R. P.

276.00.00 and 27.00.00.

Page 16 blank in text

204

(17) 1

(15)

#### PARRISH OF DONEDAE.

Donedae aforesaid lyeth Eastward of Sr. Andrew Aylmer his lands of Donmurchill, Westward of the said Sr Andrew Aylmer his lands of Clonshanboe, Northward of George Aylmer of Hartwell his lands of Kilmurry, and South ward of the said George Aylmer his lands of Cultrym.

There is upon the lands of Donedae aforesaid one Mill which is now wast.

Kilnemoragh aforesaid lyeth Eastward of Phillipp Fitz Gerrald his lands of Stablerstowne, Westward of William FitzGerrald his lands of Birtchballagh Northward of George Aylmer of Hartwell his lands of Kilmurry and Southward of Sr. Andrew Aylmer his lands of Donedae.

Name of the Proprietour & his Qualificacon	Name of the towne & lands	Number of Acres by estimate of ye Country.	Land profitable and ye quantity of it.	Land unprofitable and wast.	Vallue of the said lands as they were let or worth to be let in ye yeare 1640.
Nore.—George Aylmer of Hartwell Esq retourned a Protest. by ye Jury but knowen to have continued wth. ye Rebells in ye first yeare of the Rebellion and to have gone to Masse wth. them dyed a Papist and bred his children all Papist.		A. R. P. 164 . 00 . 00	Arrable 120 Meadow 014 Pasture 030.		£ s. d. 20 , 00 , 00
		PARRISH	OF DONEDAE.		(19)

Name of the Proprietor and his qualification.	Name of the towne & lands	Number of Acres by estimate of ye. Country.	Land profitable and the quanitty of it.	Land unprofitable and wasr.	Vallue of the said lands as they were let or worth to be let in ye yeare 1640.
The aforesaid Georg Aylmer of Hartwell Esq.	Kilmurry	A. R. P. 98.00.00	Arrable 60 Meadowe 10. Pasture 04.	Shrubbywood 04 Red Bogg 20.	£ s. d. 30 . 00 . 00
The totall of the a Cultrim and Kilmu Totall of the afore A. Donedae is 565.	A. R. arry is 262 . oo . asaid Parrish of R. P.	P. 00 }	rofitable L R. P. oo.oo and	and unprofitable A. R. P. 24.00.00 51.00.00	1

Cultrim aforesaid lyeth Eastward of Morrice ffitz Gerald of Osberstowne his lands of Skullogstowne Westward of Nicholas Wogan of Rathcoffie his lands of Belgard, Northward of Sr. Andrew Aylmer his lands of Donedae And Southward of George Aylmer of Hartwell his lands of Fenaghes.

Kilmurry aforesaid lyeth Eastward of Robert Rochford of Kilbride his lands of Ballinefae, Westward of William Fitz Gerrald of Blackhall his lands of Birtchballagh Northward of Pattrick Sarsfeild his lands of Ballinecappagh and Southward of Sr. Andrew Aylmer of Donedae his lands of Kilnemeragh.

(18)

#### PARRISH OF DONEDAE.

(20)

#### Cheife Rent

The Jury for the aforesaid Barrony of Keathy and Oughterrenny returne that there hath been a Cheife Rent of Sixty pounds p ann payable out of the aforesaid Parrishes of Donedae and Cloncurry unto Nicholas Wogan of Rathcoffie Esg.

The great and small tithes of the aforesaid Parrish of Donedae were possessed in the yeare one thousand six hundred and forty by Mr. William Pilsworth but how the said tithes were then set or worth to be set cannot be found out by reason yt most of the inhabitants of the aforesaid Barrony of Keathy and Oughterrenny are either dead or transplanted into Connaght.

> THE PARISH OF MAYNHAM meareth of the East with the Parrish of Straffan in the Barrony of Sallt, on the West the said Parrish of Maynham meareth wth. the parrish of Balraine<sup>1</sup> and on the South the said Parrish of Maynham meareth with the Parrish of Clane.<sup>2</sup>

## Parrish of Maynham

Name of ye Proprietor and his qualificacon.	Name of the towne & lands	Number of Acres by estimate of ye country.	Land profitable & ye quantitye of it.	Land unprofitable and wast.	Vallue of the said lands as they were let or worth to be let in the yeare 1640.
James Eustace of Clongowswood Irish Papist	Clongoweswood & Maynham.	A. R. P. 340 . 00 . 00	Arrable 220 Meadow 020. Pasture 060.	A. Shrubbywood 40	£ s. d. 200 , 00 , 00

Clongoweswood and Maynham aforesaid lye Eastward of Patrick Sarsfeild his lands of Ballynecappagh Westward of John Gaydon his lands of Irishtowne Northward of Patrick Sarsfeild his lands of Clane and Southward of the Earle of Kildare his lands of Panistowne.

There hath beene one Castle upon the aforesaid lands of Clongowswood wch. is now ruined and wast.

There is also eupon the said lands of Clongowswood one wast mill.

#### Lease

William Dixon Esquire Protestant Claimeth one lease of ninety and nine yeares upon the Mannor of Maynham with all and singular the appurtenances by vertue of a fine and divers deedes made in the yeare 1640 & 1641 by the above written James Eustace of Clongowswood unto Sr. Robert Dixon Knight his heires & assigns as by the said fine & deedes produced before us more fully appeareth.

Quaere, Ballynefae (Ballynefagh.)

<sup>2</sup> Northern boundary omitted ; quaere Donadea parish.

206

[21]

#### PARISH OF MAYNHAM

PARRISH OF MAINHAM.

Name of the Proprietor & his qualificacon	Name of the towne & lands.	Number of Acres by estimate of ye country.	Land profitable and ye. quantity of it.	Land unprofitable and wast.	Vallue of the said lands as they were let or worth to be let in ye yeare 1640.
Garrett Sutton of Richardstowne Irish Papist,	Richardstowne	A, R, P. 180.00.00	Arrable 140 Meadow 006 Pasture 014	A. Shrubbywood 20	£ s. d. 60 . 00 . 00

Richardstowne aforesaid lyeth Eastward of James Eustace his lands of Clongowswood, Westward of John Gaydon his lands of Irishtowne Northward of Nicholas Wogan of Rathcoffie his lands in Clane and Southward of the said Nicholas Wogan his lands of Danielstowne.

There is upon the said lands of Richardstowne one Castle which is vallued to be worth one hundred pounds ster

Garrett Sutton of Richardstowne Irish Papist	Hodgestowne	60 , 00 , 00	Arrable Pasture	50 07½	Bogg	021/2	10 . 00 . 00
George ffitz Gerrald Earle of Kildare Protestant.	Hodgestowne	A. R. P. 60 . 00 . 00	Arrable Pasture	50 7 <del>1</del>	Bogg	021	£ s. d. 10 , 00 , 00

#### PARRISH OF MAINHAM

Hodgestowne aforesaid lyeth Eastward of Sr. Andrew Aylmer of Donedae his lands of Kilnemoragh Westward of George Earle of Kildare his lands of Painestowne Northward of William ffitz Gerrald his lands of Birtchballagh And Southward of Sr. Andrew Aylmer of Donedae Knt. his lands of Clonshanboe.

Name of the Proprietor and his qualificacon	Name of the towne & lands	Number of Acres by estimate of the Country.	Land profitable & ye quantitie of it.	Land unprofitable and wast.	Vallue of the said lands as they were let or worth to be let in the yeare 1640.
Nicholas Wogan of Rathcoffie Esqr. Irish Papist.	Danielstowne	A. R. P. 53.00.00	Arrable 47 Pasture 06		£ s. d. 18 . oo . oo

Danielstowne aforesaid lyeth Eastward of James Eustace of Clongowswood his lands of Maynham Westward of Nicholas Wogan of Rathcoffie his lands of Clonagh Northward of Garret Sutton his lands of Richardstowne and Southward of ye said Wogan his lands of Rathcoffie.

207

(22)

(23)

## BARONY OF IKEATHY AND OUGHTERRENNY

		PARRISH C	OF MAINHAM.	1	(24)
Name of the Proprietor & his qualificačon	Name of the towne & lands	Number of Acres by estimate of ye country.	Land profitable and the quantity of it.	Land unprofitable and wast.	Vallue of the said lands as they were let or worth to be let in the yeare 1640.
William ffitz Gerrald of Blackhall Irish Papist.	Birtchballagh	A. R. P. 80.00.00	Arrable 60 Pasture 10.	Shrubbywood 10	£ s. d. 30 . 00 . 00
Maynham 773 .	R. P. }	Land profitabl A. R. P. 698.00.00	А.	profitable R. P.	

Birtchballagh aforesaid lyeth Eastward of George Aylmer of Hartwell his lands of Kilmurry, Westward of George Earle of Kildare his lands of Painstowne, Northward of Pattrick Sarsfeild his lands of Ballinecappagh and Southward of ye Earle of Kildare his lands of Hodgestowne.

The great and small tithes of the aforesaid Parrish of Maynham were possessed in the yeare one thousand six hundred and forty by Mr. Usher then Vicar; but what the same were set for or worth to be set in the said yeare cannot be found by reason yt most of the inhabitants of the Barrony are either dead or transplanted into Connaught.

> THE PARISH OF BALRAINE meareth on the East wth. the Parrish of Teightooe, on the West the said Parrish of Balraine meareth wth. the Parrish of Clonshanboe on the North it meareth wth. ye Parish of Kilcock and on the South the said Parish of Balraine meareth with ye Parish of Maynham.

## Parrish of Balraine

Name of the Proprietor and his qualification	Name of the towne and lands	Number of Acres by estimate of the country ye Country	& ye quantity	Land unprofitable & wast.	Vallue of ye. said lands as they were let or worth to be let in ye yeare 1640.
Nicholas Wogan of Rathcoffie Esq. Irish Papist	Rathcoffie	A. R. P. 230.00,00	Arrable 180 Pasture 040 Course Comons 010		£ s. d. 80 . 00 . 00
The sd. Nicholas Wogan	Rahin	041 . 00 . 00	Arrable 40	A. Shrubbywood oi,	20 . 00 . 00
The said Nicholas Wogan.	Clonfeart	108 . 00 . 00	Arrable 100 Meadow 005.	Shrubbywood 03.	21 . 05 . 00

208

(25)

#### PARISH OF BALRAINE

#### PARRISH OF BALRAINE.

		Land profitable	Land unprofitable
Totall of the aforesaid townes and lands of	)	A. R. P.	A. R. P.
A. R. P.	5		
Rathcoffie, Rahin and Clonfeart is 379 . oo . oo	)	375.00.00 and	04 . 00 . 00

Rathcoffie aforesaid lyeth Eastward of the Earle his lands of Painstowne, Westward of the said Earle of Kildare his lands of Graigsallagh, Northward of Nicholas Wogan of Rathcoffie his lands of Danielstowne And Southward of the Earle of Kildare his lands of Balraine.

There is upon the aforesaid lands of Rathcoffie one Castle wth. a stone house there unto adjoining both which are now ruinated and wast.

Rahin aforesaid lyeth Eastward of the Earle of Kildare his lands of Painstowne Westward of the said Earle of Kildare his lands of Graigsallagh Northward of Nicholas Wogan his lands of Rathcoffie, and Southward of the aforesaid Earle of Kildare his lands of Balraine.

Clonfeart aforesaid lyeth Eastward of Nicholas Wogan of Rathcoffie his lands of Graig, Westward of Oliver Rochfort his lands of Laraghes Northward of the Earle of Kildare his lands of Balraine. And Southward of Walter White his lands of Clonfost.

#### Lease

It appeareth by Deed indented produced before us beareing date the 12<sup>th</sup>. of Decemb : 1637 that Nicholas Wogan of Rathcoffie Esq aforesaid being seized in his demesne as of Fee, of the severall townes and lands of Rathcoffie Clonfert Graigpottle and Graygodder did grant the same unto Sr. Paule Davis Knt. to have and to hold ye same unto the said Sr. Paule Davis his executors, administrators and assignes from and after the death of ye survivor of Mathew Aylmer and Elizabeth his wife for the terme of ninety and nine years thence next ensuing in manner as in the said deed is expressed which said Mathew Aylmer and Elizabeth his wife are both dead by relacon of ye aforesaid Sr. Paule Davis.

#### PARRISH OF BALRAINE

#### Lease

It appeareth alsoe by a deed produced before us bearing date ye 14<sup>th</sup>, of Decemb: 1637 that the aforesaid Nicholas Wogan of Rathcoffie Esquire demised the aforesaid townes and lands of Rathcoffie, Clonfert, Graigpottle and Graygoddir unto ye aforesaid Sr. Paule Davis Knt. and one Oliver Woghan their executors administrators and assignes for sixty yeares next after the determinačon of the aforesaid Lease bearing date the 12<sup>th</sup>. of Decemb<sup>r</sup>. 1637 in manner as in the said deed is expressed.

Name of the Proprietor & his qualifica?on	Name of the towne & lands.	Num : of Acres by estimate of ye country.	Land profitable & ye. quantity of it.	Land unprofitable and wast.	Vallue of ye sd. lands as they were let or worth to be let in ye yeare 1640.
Morrice Eustace of Castlemartin Irish Papist	Baltrasny	A. R. P. 158.00.00	Arrable 140 Pasture 010	A. Shrubbywood o8	£ s. d. 63 . oo . oo

Baltrasny aforesaid lieth Eastward of Sr. Andrew Aylmer of Donedae Knt. his lands of Clonshamboe Westward of the Earle of Kildare his lands of Balraine Northward of the said Earle his lands of Painstowne and Southward of Nicholas Wogan of Rathcoffie his lands of Graig.

There is upon the aforesaid lands of Baltrasny one wast Milk.

0

209

(26)

(27)

	PARRISH	OF	BALRAINE	
--	---------	----	----------	--

Name of the Proprietor & his qualificacon	Name of the towne & lands	Numb of Acres by estimate of ye Country.	Land profitable & ye. quantity of it.	Land unprofitable and wast.	Vallue of ye said lands as they were let or worth to be let in ye yeare 1640
George ffitzGerald Earle of Kildare Protestant	Painstowne	A. R. P. II7.00.00	Arrable 85 Meadow 06. Pasture 20.	A. Shrubbywood of	£ s. d. 42 . 00 , 00
Sr. Andrew Aylmer of Donedae Knt. Irish Papist	Painestowne	15 . 00 . 00	Arrable 15.		07 . 00 . 00

Painestowne aforesaid lyeth Eastward of the Earle of Kildare his lands of Hodgestowne Westward of Nicholas Wogan of Rathcoffie his lands of Rahin Northward of James Eustace his lands of Clongowswood, and Southward of Morrice Eustace his lands of Baltasny.

There is upon the Earle of Kildare his lands in Painestowne one Castle.

There is also upon Sr. Andrew Aylmer his lands in Painstowne aforesaid one Castle which is vallued to be worth tenn pounds sterl. PARRISH OF BALLRAINE (20)

Name of the Proprietor and his qualificacon	Name of the towne & lands	Numb: of Acres by estimate of ye country.	Land profitable and ye quantity of it.	Land unprofitable & wast.	Vallue of the said lands as they were let or worth to be let in ye yeare 1640.
Nicholas Wogan of Rathcoffie Esq Irish Papist	Graigpottle	A. R. P. 104 . 00 . 00	Arable 80 Meadow 12.	A. Shrubbywood 12	£ s. d. 36 . 00 . 00

Totall of Nicholas Wogan aforesaid	Land	Profi	table	Land 1	unprot	fitable
his lands in ye Parish of Balraine (	Α.	R.	P.	А.	R.	Р.
A. R. P.						

1

is 480 . 00 . 00

464.00.00 and 16.00.00

Graigpottle aforesaid lyeth Eastward by Sr. Andrew Aylmer of Donedae his lands of Clonshanboe, Westward of Nicholas Wogan of Rathcoffie his lands of Clonfeart, Northward of Morrice Eaustace his lands of Baltrasny, And Southward of Nicholas Wogan of Rathcoffie his lands of Porte.

George fitzGerrald Earle of Kildare Protestant	Balraine	A. R. P. 39 . 00 . 00	Arrable Meadow	32 07	 £ s. d. 16 , 00 , 00
Nicholas Wogan of Rathcoffie Esq Irish Papist.	Balraine	OI . CO . OO	Arable	01.	00 . 05 . 00.

(28)

#### PARISH OF CLONSHANBOE

#### PARRISH OF BALRAINE

Name of the Proprietor and his qualificacon	Name of the towne & lands	Numb: of Acres by estimate of ye country.	Land profitable & ye quantity of it.	Land unprofitable and wast.	Vallue of the said lands as they were let or worth to be let in ye yeare 1640.
Sr. Andrew Aylmer of Donedae Kt. Irish Papist	Balraine	A. R. P. 81 , 00 , 00	Arrable 68 Meadow 13 Pasture 10		£ s. d. 34 , 00 , 00
Totall of ye afores land of Balraine is	said l	Lands Profitable A. R. P., 121.00.00	Land Unpi A. R. and oo.oo	Ρ.	
Totall of the afore A. of Balraine is 891	R. P. >	861 . 00 . 00	and 30.00	. 00	

Balraine aforesaid lyeth Eastward of Morrice Eustace his lands of Baltrasny, Westward of the Earle of Kildare his lands of Graiglin, Northward of Nicholas Wogan his lands of Rathcoffie And Southward of the said Nicholas Wogan his lands of Clonfeart.

The great and small tithes of the aforesaid Parish of Balraine were possessed in the yeare 1640 by Mr. Cragg viccar, but at what rent ye said tithes were then set for or worth to be set cannot be found out by reason that most of the inhabitants of the Barronie are either dead or transplanted.

THE PARISH OF CLONSHANBOE meareth on the East wth the Parish of Balraine on the West the said Parish of Clonshanboe meareth wth. ye Parish of Donedae, on the North ye said Parrish meareth with the Parrish of Kilcock and on the South the Parrish of Clonshanboe aforesaid meareth wth. ye Parish of Maynham.

## Parrish of Clonshanboe

Name of the Proprietor and his Qualificacon	Name of the towne and lands	Number of acres by estimate of ye, country.	Land profitable & ye quantity of it.	Land unprofitable and wast.	Vallue of ye said lands as they were let or worth to be let in ye. yeare 1640.
Sr. Andrew Aylmer of Donedae Knt. Irish Papist.	Clonshanboe	A. R. P. IIO.00.00	A. Arable 100 Meadow 006	Shrubbywood o4	£ s. d. 50 , 00 , 00

Clonshanboe aforesaid lieth Eastward of the aforesaid Sr. Andrew Aylmer [his] lands of Donedae. Westward of Nicholas Wogan of Rathcoffie his lands of Graigpottle Northward of ye Earle of Kildare his lands of Hodgestowne And Southward of Nicholas Wogan of Rathcoffie his lands of Belgard.

There is upon the aforesaid lands of Clonshanboe one Castle ruined and wast.

211

(31)

(30)

#### BARONY OF IKEATHY AND OUGHTERRENNY

		PARRISH C	OF CLONSHANBOE		(32)
Name of the Proprietor and her Qualificacon.	Name of the towne and lands.	Numb of Acres by estimate of ye country.	Land Pfitable and ye quantitie of it.	Land unprofitable and wast.	Vallue of the said lands as they were to be let or were worth to be let in ye. yeare 1640.
Anne Plunkett of Belgard Irish Papist.	Belgard.	A. R. P. 202 . 00 . 00	Arrable 180 Meadow 009 Pasture 004	Shrubbywood og	£ s. d. 81 . 00 . 00

Belgard aforesaid lyeth Eastward of Sr. Andrew Aylmer of Donedae his lands of Kilmaggarog Westward of Nicholas Wogan of Rathcoffie his lands of Graigpottle, Northward of Morrice Eustace his lands of Baltrasny And Southward of John Aylmer his lands of Ballykenan.

The great tithes of the aforesaid Parrish of Clonshanboe were possessed in ye yeare 1640 by Nicholas Barnewal of Turvoy; and the small tithes in the said yeare were possessed by Edward Peirce vicar; but for yearely rent either of them were then set for, or worth to be set cannot be found out by reason yt most of the inhabitants of ye Barrony are either dead or transplanted into Connaght.

Totall of the aforesaid Parish ]	Land	prof	itable		Land	Unpr	ofitable	
A. }	A.	R.	P.		А.	R.	P.	
of Clonshanboe is 312	299 .	00	. 00	and	13	+ 00	. 00	

THE PARRISH OF KILCOCKE meareth of the East with ye Parish of Laraghbrine in the Barrony of Sallt; on the West the said Parish of Kilcocke meareth with ye Parrish of Cloncurry, on the North ye said Parrish meareth with ye River called the Rye water, and on the South the said Parish of Kilcocke meareth with ye Parrish of Balraine.

## Parrish of Kilcocke.

Name of the Proprietor & his Qualificacon	Name of ye towne and lands.	Number of acres by estimate of ye countrie.	Land profitable & ye. quantiti of it.	Land unprofitable	Vallue of ye said lands as they were let or worth to be let in ye yeare 1640.
Morrice Eustace of Castlemartin Irish Papist.	In Kilcocke wth. ye moyetie of the Faire and Marketts.	A. R. P. 45 . 00 . 00	Arrable 40. Meadow 05.		£ s. d. 30 . 0 . 00
Nicholas Wogan of Rathcoffie Esq Irish Papist.	In Kilcocke wth. ye other moyety of ye Faire & markets.	50 , 00 , 00	Arrable 45 Meadow 03.	Shrubby } [] <sup>1</sup> wood	[] <sup>1</sup> Torn

<sup>1</sup> Square brackets in the columns to the right of page and elsewhere indicate that the original pages of text were torn.

212

(33)

#### PARISH OF KILCOCKE

INHERITANCE James White Protestant	In Kilcocke	65 . 00 . 00	A [1	T 7'
		PARRISH (	OF KILCOCKE.	(34)

Kilcock aforesaid lieth Eastward of James FitzGerrald his lands of Whitestowne, Westward of Sr. Paule Davis his lands of Branganstowne, Northward of Peter Hussey his lands of Courstowne, and Southward of the Rye water and James Boyce his lands of Colgagh in the County of Meath.

There belongeth to Kilcock over and above the before menconed lands fourteene acres of Pasture wch, lyeth in Comon betweene the severall inhabitants of the sd. towne.

Claime

Walter White sonne sonne and heire of the aforesaid James White claimeth ye aforesaid sixty five acres in Kilcocke as his inheritance.

George Goldsmith of Kilcock Protestant produced before us one Lease of two houses and backsides with liberty of Comon in Kilcock aforesaid made by Wm. Eustace of Castle Martin the tenth of December 1628 in consideration of ye sume of five pounds pd. by Letteece Goldsmith unto ye said Eustace to have and to hold ye premises unto the said Letteece Goldsmith her executors and assignes for ye terme of 51 yeares paying yearely during the said terme the sume of the twenty shillings sterl with othe clauses and conditions in manner as in the said deed is expressed.

The aforesaid George Goldsmith produced before us one lease made by Nicholas Wogan of Rathcoffie Esq ye 8<sup>th</sup>. of August 1638 unto him ye

 1
 ] id George Goldsmith of five houses or messuages in Kilcock wth.

 [
 ] sides and gardens together with seaven acres of arrable land lyeing

 [
 ] of Kilcock and one Craft called by the name of Crott

 [
 [ Torn ]

 ] creeuim to have and to hold the premises from

 ] after the date of the aforesaid lease for the full terme of

 [
 ] yearely unto ye said Nicholas Wogan the sume

 [
 ] rl in manner as in ye said Deed is expressed.

#### PARRISH OF KILCOCK.

(35)

Torn

The aforesaid George Goldsmith produced before us one lease bearing date ye 7<sup>th</sup>. of February in ye said yeare of the raigne of the late Kinge Charles made by William Eustace, Robert Dixon and William Sarsfield Esqr unto Edward Goldsmith his heires and assignes in consideration of the sume of twenty pounds paid unto the said W<sup>m</sup> Eustree & other considerations of one dwelling house & backside in Kilcocke wth. ye one moyetie of the meadow ground thereunto belonging & one Cottage adjoyneing thereunto with all and singler ye appurtenances together with fourty acres of arrable lands lycing in the fields of Kilcock aforesaid wth. all meadows, woods, & underwoods thereunto belonging & also the one moyety of the Customes Faires & Marketts of the towne of Kilcocke to have and to hold ye premises aforesaid from ye 3<sup>d</sup> day of May before ye date of this Lease for the terme of fifty and one yeares payeing yearly during ye said terme the sume of thirty pounds sterl. in manner as in ye sd. deed expressed.

Name of ye proprietrix and her qualificacon	Name of ye towne & lands.	Number of acres by estimate of ye country.	Land profitable & ye. quantitie of it.	Land unprofitable and wast.	Vallue of the said lands as they were let or worth to be let in the yeare 1640.
Ann Plunket of Belgard Irish Papist.	Porte.	A. R. P. 120 . 00 . 00	Arrable 120 Meadow 010		<u>ل</u> 49 [ ] <sup>1</sup>

Porte aforesaid lieth Eastward of John Aylmer his [ Westward of Walter White his lands of Clonsalt No [ Wogan of Rathcoffie his lands of Graig And South [ Nicholas Wogan his lands of Kilcocke.

<sup>1</sup>S juare brackets in the columns to the right of page, and elsewhere, indicate that the original pages of text were torn

#### BARONY OF IKEATHY AND OUGHTERRENNY

PARRISH OF KILCOCK.

Name of the Proprietor & his Qualificacon	Name of the towne and lands	Numb: of Acres by estimate of ye Country.	Land profitable & ye quantity	Land unprofitable and wast.	Vallue of the said lands as they were let or worth to be let in the yeare 1640.
James White Protes <sup>t</sup> .	Clonsast	A. R. P. 84 . 00 . 00	Arrable 80 Meadow 02	Shrubbywood o2	£ s. d. 20 . 00 . 00

Clonsast aforess id lyeth Eastward of Nicholas Wogan of Rathcoffie his lands of Porte, Westward of Oliver Rochfort his lands of Laraghes Northward of Nicholas Wogan of Rathcoffie his lands of Clonfeart and Southward of Peter Hussey his lands of Courtstowne.

Claime

Walter White Protestant sonne and heire of the above named James White claimeth ye aforesaid lands of Clonsast as inheritance.

#### Cheife Rent.

The Jury returne that there hath beene a Cheife Rent of one shilling p annum payable unto Nicholas Wogan of Rathcoffie Esq out of ye above written lands of Clonsast.

ſ	] Tcrn	Whitestowne Beestowne	A. R. P. 148.00.00	Arrable Meadow	A. 140 008	$ \begin{array}{cccccccccccccccccccccccccccccccccccc$
			1	1		1

#### PARRISH OF KILCOCK.

(37)

(36)

The aforesaid land of Whitestowne lye Eastward of John Aylmer his lands of Nicholstowne, Westward of Nicholas Wogan of Rathcoffie his lands of Kilcock Northward of Walter White his lands of Pitchfortstowne and Southward of James FitzGerrald his lands of Ballyfitch.

There is upon ye aforesaid lands of Whitestowne one quarry of Stone.

Name of the Proprietor & his qualificacon	Name of ye towne & lands.	Numb: of Acres by estimate of ye country.	Land profitable & ye quantitie of it.	Land unprofitable	Vallue of the said lands as they were let or worth to be let in ye yeare 1640.
Peter Hussey of Culmoytin Irish Papist.	Courtstowne	A. R. P. 87 . 00 . 00	Arrable 80 Meadow 04.	A. Shrubbywoods og	£ s. d. 30 . 00 . 00

Courtstowne aforesaid lyeth Eastward of Nicholas Wogan of Rathcoffie his lands of Kilcocke, Westward of the said Nicholas Wogan his lands of Graggodder, Northward of Walter White his lands [ Torn ] and Southward of the aforesaid Nicholas Wogan his lan [ Torn ]

214

#### PARISH OF KILCOCKE

PARRISH OF KILCOCK

Name of the Proprietor and his qualificacon.	Name of the towne and lands.	Numb: of Acres by estimate of ye country.	Land profitable and ye quantitie of it.	Land unprofitable and wast.	Vallue of the said lands as they were let or worth to be let in ye yeare 1640.
Sr. Paule Davis Knight. Protes <sup>t</sup> .	The one Moyetye of Branggans- towne	A. R. P. 40 . 00 . 00	A. Arrable 40		£. s. d. 10.00.00
James White Protestant	The other Moietie of Brangans- towne	40 , 00 , 00	Arrable 40		10 . 00 . 00

Branganstowne aforesaid lyeth Eastward of Nicholas Wogan his lands of Kilcock, Northward of the said Nicholas Wogan his lands of Grajgodder, Westward of the Earle of Kildare his lands of Mawes and Southward of the Ryewater and of the Earle of Kildare his lands of Newtowne in the County of Meath.

There hath been a Cheife Rent of one pound two shillings p and payable out of ye aforesaid lands of Branganstowne unto [*Torn*] ver Rochfort of Laraghes Irish Papist.

PARRISH OF KILCOCK

(39)

Name of the Proprietor & his qualificačon		Numb: of Acres by estimate of ye country.	Land profitable and the quantitie of it.	Land unprofitable & wast.	Vallue of ye sd. lands as they were let or worth to be let in ye yeare 1640.	
N cholas Wogan of Rathcoffie Esq Irish Papist.	Graygodder	A. 25 . 00 . 00	Arrable 30 Meadow 04.	Shrubbywood or	£ s. d. 12.00.00	

Graydder aforesaid lyeth Eastward of Peter Hussey his lands of Courtstowne, Westward of Oliver Rochfort his lands of Laraghes, Northward of the said Oliver his lands of Laraghes alsoe, and Southward of Sr. Paule Davis of Branganstowne.

' The said lands of Graydder are leased out unto Sr. Paule Davis knt. as appeareth.

Oliver Rochfort of Laraghes Irish Papist.	Laraghes and Roestowne.	A. R. P. 380.00.00	Arrable Meadow Pasture	7 ]	180 180 030	Shrubbywood 90	[ Torn	1
lands of Clonsast, Northward of the s	Westward of ye aid Earle of Kilds	and Roestowne lye I Earle of Kildare his are his lands of Graig is lands of Graigodd	s Îa[ [			Torn		
Totall of ye afore		Land Profitable A. R. P.	1	Land u	nprofi R [	it[		}
of Kilcocke is 100		996.00.00	and	98 .	00 1			1

215

(38)

#### COMMONS AND TIMBERWOOD

#### PARRISH OF KILCOCK

The great and small tithes of Whitestowne Boistowne and Kilcocke were possessed in the yeare 1640 by Mathew foster then viccar wth. the small tithes of all ye rest of the aforesaid Parrish of Kilcock. The rest of the great tithes of ye aforesaid Parrish were possessed in the sd. yeare by Nicholas Barnewall of Turvoy, but for what yearely rent the aforesaid tithes were set or worth to be set in the yeare one thousand six hundred and forty cannot be found out by reason that most of the inhabitants of the aforesaid Barrony of Keathy and Oughterrenny are either dead or transplanted into Connaght.

#### Claime

Walter White protestant sonne and heire to James White of Pitchfortstowne claimeth to pts of the small tithes of ye aforesd. parish of Kilcock as his inheritance.

## COMMONS BELONGING TO THE BARRONY OF KEATHY AND OUGHTERRENNY

vizt.

Belonging to Corcranstowne, Kilbride, Grangemore, Battykeachan, Ballikennan. Kilmagarrog. R. Α. P. Belgast, Port, Fenaghes, Cultrim, and Ballikealan, three hundred acres ; were of Belgart and Port 300 . 00 . 00 aforesd, have libertie of Comon onely upon one peice of ground wch. meareth betweene the lands of Ballikenan the lands of Belgart and the lands of Port. Belonging to Pitchfortstowne, Nicholstowne, Kilmackvoyne, and Lochfea, eighty acres. 080 . 00 . 00 Belonging to Baltrasny, Belgart, Port Graigpottle and Clonshanboe, one hundred acres. 100 . 00 . 00 Belonging to Clongowswood, Hodgestowne, Birtchballagh, Kilmurry, Ballinemylach, and Balline-060 . 00 . 00 booly, Sixty acres. Belonging to Rathcoffie, Rathin, and Painstowne, twenty acres 020 . 00 . 00 Belonging to Balraine, Laraghes, and Clonfeart, fouty acres 040 . 00 . 00 Belonging to Laraghes, Clonveart, Clonsast, and Graigodder fifteene acres 015 . 0 Torn Belonging to Laraghes, Clonfeart, Clonsast, Graigodder, Branganstowne and Courtstowne fourty acres 040 . [ 3 Belonging to Kilcock, Lochfea, and Courtstowne; fourteen acres 014 [ Totall 669 . o[Torn] The yearely vallue of ye abovesaid lands comon are included in ye vallue of the severall townes unto wch. they apptaine. SAL NICHOLS. JA: PEISLEY HEN: MAKEPEACE. (42) TIMBERWOOD IN THE AFORESAID BARRONY OF IKEATHY AND OUGHTERRENNY. Vizt. d. £ S. The timberwood upon the lands of Clongowswood is vallued to be worth twenty pounds sterling. 20 . 00 00 d. £ s. The timber wood upon ye lands of Laraghes is vallued to be worth forty pounds 40 . 00 . 00

216

(40)

(41)

## INDEX

#### INDEX OF IRISH PAPIST PROPRIETORS

А.	[Page]	ff.	Ľ	Page]	Q.	[	Page]
George Aylmer George Aylmer George Aylmer Sr. Andrew Aylmer Sr. Andrew Aylmer Sr. Andrew Aylmer	03 04 07 11 15 17	Edward ffoster Morrice ffitzGerrald William ffitzGerrald Morrice ffitzGerrald William ffitz Gerrald	··· ···	06 04 10 13 24	R. Oliver Rochford		39
George Aylmer George Aylmer Sr. Andrew Aylmer Sr. Andrew Aylmer	18 19 28 30	G.	÷		S. Garret Sutton		22
Sr. Andrew Aylmer B.	31	H. Walter Hussey		10	т.		
Ellin Butler	36	Peeter Hussey	••	37	w.		
C. D.		I. K. L. M. N. (	Э.		Nicholas Wogan Nicholas Wogan Nicholas Wogan Nicholas Wogan	 	23 25 29
E.		Р.			Nicholas Wogan		33 39
James Eustace Morrice Eustace Morrice Eustace	·· 21 ·· 27 ·· 33	Anne Plunket Anne Plunket		32 35	X. Y. Z.		

#### INDEX OF ENGLISH PROTESTANT PROPRIETORS

A. B. C.	[Page]	ff.	[Page]		[Page]
D. Sr. Paul Davis Sr. Paul Davis F	og 38	George ffitz Gerrald Earle of Kildare The said Earle of Kildare The said Earle of Kildare G. H. I. K. L. M. N. O. P. Q. R.	22 28 29	W. James White James White James White	08 33 36 38

#### INDEX OF TOWNES NAMES

А.	1	[Page]	С.		[Page]	D.	[	Page]
B.			Cloncurry Cloncurry Abby	 .:	03 06	Donmurchill Donadae Danielstowne	 	15 17 23
Ballikealan	 	04	Corcranstowne	 	04		 	-5
Ballicannon	 	07	Cappachbegg	 	IO			
Ballicheachan	 	09	Cultrym	 	18	E.		
Birtchballagh	 	24	Clongowswood	 	21			
Baltrasny	 	27	Clonfeart	 	25			
Balraine	 	29	Clonshanboe	 	31	ff.		
Belgard	 	32	Clonsast	 	36			
Branganstowne	 	38	Courtstowne	 	37	ffenaghes	 	03

## INDEX

## INDEX OF TOWNES NAMES [continued]

G.			[Page]	L.			[Page]	Q.	[Page]
Grangemore Graigpottle		•••	09 29	Laraghes	••		39	R.	
Gragodder H.	••		39	М.				Richardstowne Rathcoffy Rahin	··· 22 ·· 25
Hodgestowne			22	N.					25
L				Nicholstowne	••	••	07	S. Skullogstowne	13
				0.					
K. Killiaghterriry			03	Ouedstowne		••	II	T. U.	
Kilbride Kilballynerin Kilmagarrog	::	··· ··	04 10 11	Р.				W. Whitestowne	36
Kilnemoragh Kilmurry	•••	· · · · · · · · · · · · · · · · · · ·	17 19	Pitchardstowne Painstowne	••	•••	08 28		30
Kilcock			33	Port	•••	••	35	X. Y. Z.	
				INDEX OF	OBSI	ERVA	ONS		
Δ			[Page]	F ff (C )	нт		[Page]	R.	[Page]

А.		E. ff. G. H. I.	In Richardstowne 22
B.			one Castle In Rathcoffie 26 one Castle &
In Ballicannon one stone house.	07	K.	one house
In Baltrasny one Mill,	·· 27 ··	In Killiaghterry 05 one Mill	S.
С.			In Skullogstowne 13 one stone house &
In Cloncurry one Castle.	05	L. M. N. O.	one quarry of stone
In Cappachbeg one Castle.	10		
In Clongowswood one Castle & one Mill	21	Р.	T. V.
In Clonshanboe one Castle	·· 31	In Painstowne 28 two castles	w.
D.			In Whitestowne 37 one quarry of stone.
In Donadae one Castle	18	Q.	X. Y. Z.
		A true copy	

JAMES MILLS D.K.R.

18 - 12 - 01

218

# COUNTY OF KILDARE

Church Lands in the said County

## CHURCH LANDS CO. KILDARE

Note.—In the absence of pagination in the Civil Survey returns of Church lands, the numeration within square brackets has been provided to indicate the beginning of each new page of text and for the purpose of the indexes which have been compiled for this volume. It will be found that most names of lands specified are those of the parishes to which they belong "glebes" being usually located within such lands. As with the remainder of the text, the barony is the unit of the returns. The order in which the baronies appear is here indicated :

Page		Page		Page
Kilcae & Moone [1]	Carbrie	 [6]	Salt	[11]
Narragh & Reban [2]	Connell	 [7]	Ikeathy and Oughterenny	[13]
Offaly [3]	Clane	 [8]	X	
Kilcullen [6]	Naas	 [9]		

Abbreviations: par: parish: bar: barony.

of all & singular ye Bishops Lands, Deanes, names are hereafter subscribed by vertue of a within ye County of Kildare, taken by us whose September 1654.

Deane & Chapters Lands, Gleabe Lands or other Commission from ye Right Hon<sup>ble</sup> ye Lord Dep<sup>ty</sup> Church Lands, lying in the respective Barronyes & Councell, beareing date ve xx<sup>th</sup> Day of

## **BARRONY OF KILKAE & MOONE-BISHOPS LAND**

Name of the present or late Leassee	Name of the Towne & Lands	Number of Acres by Estimate of the Country	Land profitable & ye quantity of it		Value of the said Lands as they were Let or worth to be let in ye yeare 1640.
John Eustace	The Manse of Castledermott	A. R. P. 12.00.00	Arable – – 12		£ s. d. 05 . 00 . 00

#### PARRISH OF CASTLEDERMOTT

## BARRONY OF NARRAGH & REBAN-CHAUNTER LAND

#### PARRISH OF ST. JOHNS HOSPITALL

Name of the Name of the Number of Acres Land profitable Land unprofitable Value of ye said present or late Towne & Lands by Estimate of & ye quantity and wast Lands as they the Country of it were Let or Leassee worth to be Let in ye yeare 1640. R. P. £ s. d. ۸. A. 28 Teig Hanrahan In St. Johns 28 . 00 . 00 Arable 15 . 00 . 00 Hospitall

#### PARRISH OF ST. MICHAELLS

	Anne Curraghy als Murphy	In Athy	A. R. P. 20 . 00 . 00	Arrable – – 28		£ s. d. 15 . 00 . 00
--	-----------------------------	---------	--------------------------	----------------	--	-------------------------

<sup>1</sup>Cf., Kildare Book of Survey & Distribution for further particulars of Church lands (glebes) in this barony.

(I)

[2]

#### BARONY OF OFFALY

## DEAN & CHAPTERS LAND

#### PARRISH OF KILBERRY

Sr. Robert Merredith Knight	A. R. P. 420 . 00 . 00	Arable – 300 Meadow – 020 Pasture – 100		£ s. d	
-----------------------------------	---------------------------	---	--	--------	--

KILBERRY aforesaid meareth on ye East with the great Bog of Moneullagh On the West with ye River Barrow On the North with, ye Lands of Clowne And on the South with the Lands of Beartt.

There is one Castle upon ye Lands of Kilberry aforesaid.

There runneth one River through the aforesaid Lands of Kilberry wherein there is one Weare.

## GLEABE LAND

#### PARRISH OF FONTSTOWNE

Name of the Name of the Number of acres Land profitable Land unprofitable Value of the sd Present or late Towne & Lands by Estimate of & ye quantity & wast Lands as they Leassee the Country of it were Let or worth to be Let in the yeare 1640 A. R. P. Α. £ s. d. In Fontstowne Arable 12 . 00 . 00 12 02 . 00 . 00

#### PARRISH OF USKE

John Fountaine	In Uske	A. R. P. 20.00.00	Arable – 20	 £ s. d. 03.00.00
				 1

#### PARRISH OF NARRAGHMORE

In Narraghmore	A. ~ R. P. 16.00,00	Arable –	16	03. 04 . 00
1				

There belongeth one Castle unto ye sd. Sixteene Acres of Gleabe Land in Narraghmore.

## BARRONY OF OFFALY-BISHOPS LAND

#### PARRISH OF KILDARE

John Huetson	In Kildare together w <sup>th</sup> Knocknebane	A. R. 260 . 00 .	P. 00 Ar	able	A. 260	-	-	£ s. 60 − 00	d. - 00
--------------	---	---------------------	-------------	------	-----------	---	---	-----------------	------------

There belonged unto the said Bishops Land, the Walls of one Stone Building called the Bishops Pallace & two Tenem<sup>15</sup> being in Kildare aforesaid.

222

[3]

#### CHURCH LANDS IN COUNTY KILDARE

## DEANE & CHAPTER LAND

#### PARRISH OF KILDARE

Name of the present or late Leasee	Name of the Towne or Lands	Number of Acres by Estimate of the Country	Land profitable & ye quantity of it	Land unprofitable and wast	Value of ye sd. Lands as they were Let or worth to be Let in Anno 1640
John Huetson	In Kildare	A. R. P. 96 - 00 - 00	Arable – 96	· _ / _	f s. d. 20 - 00 - 00

There is one Castle or four Tenem<sup>ts</sup> in Kildare wch. belong unto the sd. Deane & Chapters Land.

The Lord Loftus	Knavinstowne of a plow Land	A. R. P. 100 - 00 - 00	Arable	A. - 100	 $\pounds$ s. d. 25 - 00 - 00
The sd. Lord Loftus	The two Killaurences ‡ of a plow Land	120 - 00 - 00	Arable	- 120	 25 - 00 - 00

#### PARRISH OF CARNE

John Sarsfeild	The one Moyetie of Carne $\frac{1}{8}$ part of a plow Land	II5 - 00 - 00	Arable Meadow Pasture	1 1 1	100 005 010	-		25 - 00 - 00
----------------	--	---------------	-----------------------------	-------	-------------------	---	--	--------------

KNAVINSTOWNE aforesaid meareth Eastward upon ye Lands of Knocknagalliagh, Westward upon the Lands of Rossweeke, Northward upon ye Lands of Ellistowne, and Southward upon the Lands of Knocknagalliagh The two Killaurences aforesaid are invironed round about wth. Ditches Nameless There is one Chappell of Ease upon ye aforesaid moyetie of Carne.

## GLEABE LAND

#### PARRISH OF BALLYSAX

[5]

Name of the present or late Leassee	Name of the Towne & Lands	Number of Acres by Estimate of the Country	Land profitable & ye quantity of it	Land unprofitable and wast	Value of ye sd. Lands as they were Let or worth to be Let in the yeare 1640
Mathew Foster	In Ballisax	10 - 00 - 00	Arable – Io		£ s. d. 01 - 10 - 00

[4]

### HALF BARONY OF KILCULLEN

Griffin Peirce and	In Ballisonnan	02 - 00 - 00	Arable -	02	00 - 10 - 00
	In Thomastowne				A CARLE AND
Teig Donnelan	In Inomastowne	01 - 00 - 00	Arable -	OI	 00 - 05 - 00
		PARRISH C	)F RAHANGA	N	
	In Rahangan	09 - 00 - 00	Arable -	09	01 - 16 - 00
M <sup>r</sup> Golborne	In Kilmoony	04 - 00 - 00	Arable -	04	 00 - 16 - 00
		PARRISH	OF LACKAGE	C.	2
M <sup>r</sup> Williamson	In Lackagh	02 - 00 - 00	Arable -	02	 00 - 06 - 00
		PARRISH	OF CARNE		
Mr Usher	In Carne	08 - 00 - 00	Arable -	08	 01 - 05 - 00
* *		PARRISH	OF NURNY		
John Huetson	In Nurny	02 - 00 - 00	Arrable –	02	 00 - 06 - 00
the second s		PARRISH C	OF DUNMURE	Y	
Griffin Peirce	In Dunmurry	01 - 00 - 00	Arabla	II	 00 - 03 - 00

#### PARRISHES OF BALLYSONNAN & THOMASTOWNE

There belongeth one Weare unto ye aforesd. Nine Acres of Gleabe Land in Rahangan.

## HALF BARRONY OF KILCULLEN-GLEABE LAND

#### PARRISH OF KILCULLEN

[6]

Name of the present or late Leassee	Name of the Towne & Lands	Number of Acres by Estimate of the Country		Land Unprofitable and Wast.	Value of the sd. Lands as they were Let or worth to be Let in ye yeare 1640
Major Merredith	In Kilcullen	A. R. P. 80 - 00 - 00	Arable – 80		£ s. d. 12 - 00 - 00

There is a Manse house belonging unto ye sd. Eighty Acres of Gleab Land in Kilcullen

224

## CHURCH LANDS IN COUNTY KILDARE

## BARRONY OF CARBRIE-GLEABE LAND

PARRISH OF BALLINEDROMNY

	T. C. V. J 1	A. R. P.	A.	£ s. d.
Robert Dayly	In Callesland	03 - 00 - 00 Arable	- 03	00 - 10 - 00

## BARRONY OF CONNELL-GLEABE LAND

PARRISHES OF KILMAOGE & RATHERNINE

Name of the present or late Leassee	Name of the Towne & Lands	Number of Acres by Estimate of the Country	Land profitable & ye quantity of it	Land unprofitable and wast	Value of ye said Lands as they were Let or worth to be Let in ye yeare 1640
Henry Usher	In Kilmaoge	<b>A. R. P.</b> $02 - 00 - 00$	Arable – 02		£ s. d. 00 - 06 - 00
Henry Usher	In Rathernine	07 - 00 - 00	Arable – 07	-	00 - 12 - 00
Henry Usher	In Kilmagalloge	01 - 00 - 00	Arable – or	-	00 - 05 - 00
Henry Usher	In Grangeclare	01 - 00 - 00	Arable – or	-	00 - 05 - 00
Henry Usher	In Donbirne	01 - 00 - 00	Arable - or		00 - 05 - 00

## BARRONY OF CLANE CHURCH LAND PARRISH OF CLANE

Name of the present or late Leassee	Name of the Towne & Lands			& Lands by Estimate of & ye quant		Land unprofitable and wast.	Value of the sd. Lands as they were let or worth to be let in the yeare 1640	
Maurice Fitz-Gerrald	In Clane	A. R. P. 30 - 00 - 00	Arable – 30		£ s. d. 04 - 10 - 00			

#### PARRISH OF DOWNEINGS PARRISH OF BALLINEFAE & PARRISH OF CAROUGH GLEABE Ld

Mr. Cragge	In Downeings	05 - 00 - 00	Arable	-	05	-	-	-	01 - 05 - 00
John Stearling	In Ballinefae In Carough	07 - 00 - 00 04 - 01 - 00	Arable Arable and one	- Rood	'07 04 le	-	1.1	-	02 - 05 - 00 01 - 05 - 00

There belongeth one house and Backside unto ye sd. four Acres of Gleab Land in Carough.

<sup>1</sup> Cf., Kildare Book of S. & D. for further particulars of glebe lands (p. 34).

[7]

[8]

F

BARONY OF NAAS

## GLEABE LAND

#### PARRISH OF CLANE

Edward Peirce	In Clane In Keapock In Newtowne	08 - 00 - 00 03 - 00 - 00 01 - 00 - 00	Arable	1	A. 12	-	 -	£ 01 -	s. d. - 16 - 00
M <sup>1</sup> Golborne	In Graigues In Tymochoe	03 - 00 - 00 02 - 00 - 00	Arable Arable	11	03 02	1.1	 -		- 09 - 00 - 10 - 00

## BARRONY OF NAASS-GLEABE LAND

			BOWDINGSTOWNE		
Name of the present or late Leassee	Name of the Towne & Lands	Number of Acres by Estimate of the Country Number of Acres & ye quantity of it		Land unprofitable and wast	Value of the said Lands as they were Let or worth to be Let in the yeare 1640
Christopher Golborne	In Bowdingstowne	05 - 00 - 00	Arable – 05		£ s. d. 01 - 00 - 00

There is one Castle wth. an orchyard thereunto adjoyneing wch. belongeth to ye five Acres of Gleabe Land in Bowdingstowne aforesaid.

#### PARRISH OF RATHMORE

Collonel John Hewson	In Rathmore	A. R. P. 16 - 00 - 00	Arable	A. 16	 $ \begin{array}{c} f_{02}  s.  d. \\ 02  -  08  -  00 \end{array} $
John newson					

#### PARRISH OF NAASS

John Sherlock	In Naass	06 - 00 - 00	Arable	 06	 00 - 15 - 00
		1		1	1

The said John Sherlock held from the Church in Naass one stone house together wth. one Mault house & ye one moyetie of another house, for wch. sd. premisses hee ye sd. Sherlock paid in ye yeare 1640 the Sume of one pound Six shillings per Ann.

There is one Stone house wth, two wast Tenem<sup>ts</sup> & one Croft in Naass, wch. were held from the Church of Naass by one widdow Guyer, shee paying for the same, the sume of Twenty shilling per Ann.

<sup>1</sup>Cf., Kildare Book of S. & D. for particulars of further glebe lands in this barony.

226

[9]

## CHURCH LANDS IN COUNTY KILDARE

## GLEABE LAND

#### PARRISH OF NAASS

Name of the present or late Leassee	Name of the Towne & Lands	Number of Acres by Estimate of the Country	Land profitable & ye quantity of it	Land unprofitable and wast	Value of ye sd Lands as they were Let or worth to be Let in ye yeare 1640
James Moore	In Naass	A. R. P. 05 - 00 - 00	Arable – <sup>A.</sup> 05		$f_{00} = 12 = 00$

The said James Moore held from the Church in Naass one stone house & two wast Tenem<sup>18</sup> for wch. hee paid the Sume of Six shillings Eight pence per Ann.

The said James Moore held alsoe one Abby called St. Augustins Abby, one Mault house, & four Gardens, together wth. ye abovesaid five Acres of Land, for wch. hee paid the abovesaid Rent of Twelve shillings per Ann. unto ye Exchequer.

Capt. William Sandes	In Naass	A. R. P. 61 - 00 - 00	Arable – 61	 $\begin{array}{cccc} \pounds & s. & d. \\ o8 & - & o0 & - & o0 \end{array}$

There belongeth one Castle & two Gardens, unto ye thirty Acres of ye aforesd. Sixty one Acres wch. belonged to ye vicaradge, The other thirty & one Acres belonged to ye Parsonage.

## BARRONY OF SALT-GLEABE LAND

PARRISH OF LARRAGHBRINE

Name of the Name of the Number of Acres Land profitable Land unprofitable Value of the sd. present or late Towne & Lands by Estimate of & ye quantity and wast Lands as they Leassee the Country of it were Let or worth to be Let in the yeare 1640 £ s. d. Mr Brierton In Laraghbrine 03 - 00 - 00 Arable 0I - 00 - 00 03

#### PARRISH OF TEIGHTOOE

The Sheriffe of Dublin	In Teightooe	07 - 00 - 00	Arable	-	07	-	-	04 - 00 - 00

There belongeth unto ye sd. Seaven Acres of Gleabe Land in Teightooe, one Castle wth. a Garden thereunto adjoyneing.

<sup>1</sup>Cf., Kildare Book of S. & D. (p. 9) for Glebe land in parish of Kill.

#### 227

[10]

[11]

## BARONY OF SALT

PARRISH OF LEIXLIP

Sr. Nicholas White Knight	In Leixlip	A. R. P. 30 - 00 - 00	A. Arable – 30		f s. d.
------------------------------	------------	--------------------------	-------------------	--	---------

#### PARRISH OF STRAFFAN

Mr Boules	In Straffan	23 - 00 - 00	Arable	-	23	-	-	f s. d. 05 - 15 - 00
		1						1

## GLEABE LAND

#### PARRISH OF KILDROUGHT

[12]

Name of the prsent or late Leassee	Name of the Towne & Lands	Number of Acres by Estimate of the Country	Land profitable & ye quantity of it	Land unprofitable and wast	Value of ye sd. Lands as they werz let or worth to be Let ln ye yeare 1640
Dame Mary Dongan	In Kildrought	A. R. P. 29 - 00 - 00	Arable – 29		f s. d. 07 - 05 - 00

#### PARRISH OF CASTLEDELAN

Mr Boules	In Castledelan	07 - 00 - 00	Arable	- 3	07	 03 - 10 - 00
					1	

#### PARRISH OF OUGHTERARD

M <sup>r</sup> Boules	In Oughterard	32 - 00 - 00	Arable – Meadow –	30 02	 06 - 10 - 00
M <sup>r</sup> Boules	In Lyons	06 - 00 - 00	Arable -	06	 01 - 04 - 00

## ABBOTTS LAND

#### PARRISH OF OUGHTERARD

M <sup>r</sup> Boules & M <sup>r</sup> Percivall	In Oughterard	A. R. P. 58 - 00 - 00	Arable – 50 Pasture – 08	 £ s. d. 10 - 00 - 00
and I CICIVAL	In Oughtenaid	30 - 00 - 00		10 - 00 - 00

#### CHURCH LANDS IN COUNTY KILDARE

# BARRONY OF IKEATHY & OUGHTERRENNY-GLEABE LAND

	Name of the owne & Lands	Number of Acres by Estimate of the Country	Land profitable & ye quantity of it	Land unprofitable and wast	Value of ye said Lands as they were Let or worth to be Let in the yeare 1640
Lieut: Wainman In	Skullogstowne	A. R. P. 04 - 00 - 00	Arable – 04		£ s. d. 00 - 15 - 00

#### £ A. R P A. s. d. Mr Usher In Mooretowne 08 - 00 - 00 Arable 08 0I - IO - 00 Mr Usher In Danielstowne 0I - 00 - 00 Arable OI 00 - 05 - 00

#### PARRISH OF CLONCURRY

Lieut. Thompson	In Cloncurry	12 - 00 - 00	Arable – 12	 03 - 00 - 00

#### PARRISH OF DONADAE

	Nicholas Stafford	In Donadae	<b>A</b> . <b>R</b> . <b>P</b> . 06 - 00 - 00		A. 06	01 - 10 - 00
--	-------------------	------------	---	--	----------	--------------

## **GLEABE LAND**

#### PARRISH OF CLONSHANBOE

Value of ye sd. Name of the Number of Acres Land profitable Land unprofitable Name of the by Estimate of & ye quantity of it and wast prsent or late Towne & Lands Lands as they the Country Leassee were Let or worth to be Let in Anno 1640 £ Α. R. P. Α. s. d. In Clonshanboe Arable Nicholas Stafford 02 00 - 10 - 00 02 - 00 - 00


Note.-That most of all the aforesaid Parrishes in ye Barrony of Ikeathy & Oughterrenny have belonging unto them Manse houses, or house plotts, wth. Garden plotts, besides the Gleabe Land

SA: NICHOLS

JA: PEISLEY HEN; MAKEPEACE


A true copy JAMES MILLS D.K.R. 29 Nov. 1901 [rol]

[14]



## APPENDIX A (CIVIL SURVEY, VOL. VIII).

# CHURCH LANDS, CO. KILDARE INDEX



## INDEX OF CHURCH LANDS

## INDEX OF CHURCH LANDS


## INDEX OF CHURCH LANDS CO. KILDARE

	[Page]				P	'age'
Athy, par St. Michael's, bar. Natragh and Rebai	1. 2	Kilmaoge, bar. Connell				-
Miny, par St. Michaels, Bar. Marragh and Rebai	1 4	Kilmoony, bar. Offaly			**	5
В.		Knavinstowne, bar. Offaly				4
Ballinfae, bar. Clane	8	Knocknebane, bar. Offaly				3
Ballisax, bar. Offaly	5	renoonieoune, our. onury				0
Ballisonnan, bar. Offaly	5		Ĺ.			
Bowdingstowne, bar. Naas	9	Lackagh, bar. Offaly				5
		Laraghbrine, bar. Salt				11
С.		Leixlîp, bar. Salt				11
Calfesland, par. Ballinedromny, bar. Carbrie	6	Lyons, bar. Salt				12
Carne, bar. Offaly, Chapel of Ease at,	4, 5					
Carough, bar. Clane	8	1	M.			
Castledelan, bar. Salt	12	Mooretowne, par. Mainhan	n, bar.	Ikeathy	and	
Castledermott, manse of, bar. Kilkae & Moon	ie 1	Oughterenny				13
Clane, bar. of Clane	8 (bis)					
Cloncurry, bar. Ikeathy & Oughterenny	13		N.			
Clonshanboe, bar. Ikeathy & Oughterenny	14	Naas, par. and bar. Naas				10
		Narraghmore, bar. Narragh	and Re	eban		3
D.		Newtowne, par. and bar. C	lane		- 4.4	8
Danielstowne, par. Mainham, bar. Ikeathy a Oughterenny	and 13	Nurny, bar. Offaly	••	• •	••	5
Donadae, bar. Ikeathy and Oughterenny	13		Э.			
Donbirne, bar. Connell	7	Oughterard, bar. Salt			12	(bis)
Downeings, bar. Clane	8					and a
Dublin, Sheriff of,	11	and the second s	R.			
Dunmurry, bar. Offaly	5	Rahangan, bar. Offaly				5
		Rathernine, bar. Connell				7
F.		Rathmore, bar. Naas				9
Fontstowne, bar. Narragh and Reban	3					
			S.			
G.	0	St. Augustine's Abbey, pa				10
Graigues, par. and bar. Clane	8	St. John's Hospital, bar. of				2
Grangeclare, bar. Connell	7	Skulloghstowne, bar. Ikeath	iy and C	ughterenn	у	13
		Straffan, bar. Salt				11
K.	8		-			
Keapock, bar. Clane	0		Τ.			11
Kilberry, bar. Narragh and Reban Kilcullen, bar. Kilcullen	0	Teightooe, bar. Salt Thomastowne, bar. Offaly	• •		* *	11
7701	<b>0 1</b>	Thomastowne, bar. Onaly	lano		• •	58
Kildare, bar. Offaly Kildrought, bar. Salt	10	Tymochoe, par. and bar. (	Jane	÷+	• •	0
Killaurences, The two, par. Kildare, bar. Offaly			U.			
Kilmagalloge, bar. Connell	7	Uske, bar. Narragh and R.				3
mininganogo, bar comon	,	1 Osto, bar. Harrage and it	oben			0

# INDEX OF CHURCH LANDS

#### INDEX OF LESSEES

	3	B.		[Pa	ge]			L.		Į	Page
Boules, Mr Brierton, Mr		 	•••	11, 	12 11	Loftus, Lord		 М.	••		4
Cragge, Mr Curraghy, Anne alia		C.  hy	••		8 2	Meredith, Sir Rober Meredith, Major Moore, James Murphy, Anne alias			  	··· ··· ···	$2 \\ 6 \\ 10 \\ 2$
Dayly, Robert Dongan, Dame Mar Donnellan, Teig Dublin, Sheriff of		D.   	  	· • • • • •	6 12 5 11	Peirce, Edward Peirce, Griffin Percivall, Mr	••• •• ••	P. 	  	 	8 5 (bis) 12
Eustace, John FitzGerald, Maurice		E.  F.		··· .	1	Sandes, Capt. Willia Sarsfield, John Sherlock, John Stafford, Nicholas Stearling, John	im  	S.  	  	·  	10 4 9 13, 14 8
Foster, Matthew Fountaine, John		••			53	Thompson, Lieut.		т.			13
Golborne, Christoph Golborne, Mr		G. 	::	 	9 5, 8	Usher, Henry Usher, Mr	 	U. 	 	 	7 5, 13
Hanrahan, Teig Hewson, Col. John Huetson, John	::	H.  	··· ···	  3,	2 9 4, 5	Wainham, Lieut. White, Sir Nicholas Williamson, Mr		w. 	.: ::	 	13 11 5



# APPENDIX B Barony of Ophaly, CO. KILDARE

(BOOK OF SURVEY AND DISTRIBUTION)



#### BARONY OF OPHALY, CO. KILDARE (EXTRACT FROM THE BOOK OF SURVEY & DISTRIBUTION)

Note.—As has been already noticed in the Introduction, the Barony of Ophaly is wanting in the Civil Survey text for County Kildare. To help to close this gap, an extract has been taken from the Kildare *Book of Survey and Distribution* (No. 2) in the Quit Rent Office set now lodged in the Public Record Office. The columns whose captions were taken from elsewhere in the same set give the 1641 proprietors, the names of denominations, the admeasured number of unprofitable and profitable acres. With the exception of the valuation of the lands in 1641, the information here supplied for each denomination is almost as full as that given in the columnar sections of the Civil Survey. It is to be noted, however, that the sum of denominations in the Book of Survey and Distribution is less than that of the Civil Survey due to the fact that the former were mainly concerned with forfeited lands.

This extract runs from pages 49 to 56 in the Kildare *Book of Survey and Distribution* and the numbers on the extreme right show where the pages commence in the original text. The index to proprietors and lands gives reference to the pagination of the original, as does the list of parishes following this note. The letters C.S. in the first column indicate that the Civil Survey was the source of information while the letter C surmounted by a cross signifies church lands. The asterisk given opposite Abbey land in Kildare (end of page 54) represents in the original a cross surrounded by a circle. I. p: or I. pa: indicates Irish papist; ptest: protestant.

#### PARISHES IN THE BARONY OF OPHALY

		page			page
Lackath	 	 49	Tully	 	53
Rathangan	 	 49-50	Pollordstowne	 	54
Killdingan	 	 50	Abbey Land of		
Duneney	 	 50	Kildare & Silliatt >	 	54
Nurney	 	 51	Moone Parish		
Killrush	 	 51	Gransclare	 	55
Thomastowne	 	 51	Cloncurry ]		55
Ballysannane	 	 52	Lullymore (		
Carne	 	 52	Ballybreckan	 	55
Ballysax	 	 52	Monasterevin	 	55
Kildare	 	 53	Walterstowne	 	56
Dunmurry	 	 53			

# BARONY OF OPHALY

# Killdare County-Ophaly Bar<sup>0</sup>

Nº of ye Plott in ye Downe Survey]	[Proprietors in Anº 1641 and their Qualifications]	[Denominations]	able acres by the Down Survey].	[Nº of profitabl acres by ye Down Survey]
		LACKATH PARISH		
1 2 3	James flitzGerrald I: p Moore in	Ballykelly        Cooleseikin        Lackagh        The Same	$\begin{array}{c c} \\ 040:0:00\\ \\ 163:0:00\\ \\ 338:0:00\\ \\ 480:0:00 \end{array}$	305:0:00 840:0:00 2100:0:00
		RATHANGAN PARISH		,
9 10 11 12 13	Jeoffrey Hayes I: pa: Tho: ffitz Gerrald	Bellanure Coolelan &         Killnabooly          Killanrence          Minagh          Ballyknavin          Ellistowne	}  	400:0:00 191:0:00 087:0:00 201:0:00 260:0:00 [page] 5
14	Peirce ffitz Gerald I: p:	Guidenstowne		297:0:00
C.S.	Earle of Killdare ptes <sup>t</sup>	Rahangan Watergrainge Ballysoughan Borequill Killmunny & Conlanstowne Killtechan	··· ··· ···	$\begin{array}{c} 1410:0:00\\080:0:00\\120:0:00\\080:0:00\\540:0:00\\500:0:00\end{array}$
		KILLDINGAN PARISH		14
4 5	Maur' ffitz Gerald	Killdingan Ballynacny & Strahard		543:0:00 037:2:00
		DUNENEY PARISH		1
8 6 7 C.S.	Maur' ffitz Gerrald Ir: pa: James ffitz Gerald I: p: Earle of Killdare	Rathmooke          {       Ballyknagh          Calliaghstowne          ffenure		118:0:00 360:0:00 140:0:00 110:0:00
		Dunneny Ballygrenny &           Ballynarny	}	360:0:00
		NURNEY PARISH		(51)
15	Peter Sarsfield Ir: pa:	Nurney	408:0:00	850:0:00
		KILLRUSH PARISH		
20 C.S.	James ffitz Gerrald L <sup>d</sup> : Visc <sup>t</sup> of Ely ptes <sup>t</sup>	Killrush & Tyreodone Killcock	::	1224:0:00 130:0:00
		THOMASTOWNE PARISH		
	Gerrald E. of Killdare	Thomastowne		215:0:00

# BARONY OF OPHALY

1 1	BAI	LLYSANNANE PARISH		[52]
[Nº of ye Plott in ye Downe Survey]	[Proprietors in Anz 1641 and their Qualificacons]	[Denominations]	[Nº of unprofit- able acres by the Down Survey]	[Nº of profitable acres by ye Down Survey]
21	Peirce ffitz Gerald Ir: p	Mulloghmoy		190:0:00
22	The Same	Halfe Tippenan Halfe Tippenan	. 028:0:00	181:0:00 160:0:00
23 24	Peirce ffitz Gerrald { Pet <sup>r</sup> Sarsfield Ir: pa:	Ballysannane & Menafilbeene Martinstowne	}	834 : 0 : 00 500 : 0 : 00
C.S.	Lord Visc <sup>t</sup> of Ely	Ironhill	·	405:0:00
		CARNE PARISH		
25½ C	Peter Sarsfield Ir: pa:	Carne		387:0:00
		BALLYSAX PARISH	-	-
26	Math: Nangle I: p Valerian Weisley of Dingen I:p:	Ballysax In y <sup>e</sup> Same	1	1166:0:00 016:0:00
C.S.	Morris ffitz Gerrald of Osterstowne I: p:	Moiety of Brownestowne .		215:0:00
		KILDARE PARISH		[53]
	Gerrald flitz Gerrald of Brownestowne	The one moiety of Brownestowne	}	576:0:00
C.S. {	Earle of Killdare James White ptest L <sup>t</sup> Coll. Jo <sup>n</sup> : Huetson ptes <sup>t</sup> S <sup>r</sup> Rob <sup>t</sup> Dixon Kn <sup>t</sup> ptest James White ptest	Kildare Rathwelkin & Mooretown In Killdare In Killdare Bralishan Rathmoyle Shuncloyle & Knocknagalliagh	c	$\begin{array}{c} 1600:0:00\\ 134:0:00\\ 006:0:00\\ 200:0:00\\ 060:0:00\\ \end{array}$
	I	DUNMURRY PARISH		
17 C.S. {	Alexd <sup>r</sup> Connor I: p Geo Earle of Killdare Idem	Moiety of Dunmurry		$\begin{array}{c} 294:0:00\\ 065:0:00\\ 053:0:00 \end{array}$
		TULLY PARISH		
18	Peter Sarsfield I: p	ffryerstowne		303:0:00
	Idem	Tully		878:0:00
19	John Lye Ir: pa:	Rathbride als Rathbridge .	. 137:0:00	670:0:00
28 {	The Curragh of Kildare belonging to divers Townes some unforfeited being fully described in y <sup>e</sup> Bar <sup>o</sup> Reference	Com on to ye adjacent Townes .		3122:0:00
L		Drumshrie	.1	050:0:00

# BARONY OF OPHALY

	POLI	ORDSTOWNE PARISH		[54]	
[Nº of ye Plott in ye Downe Survey]	[Proprietors in Ane 1641 and their Qualificacons	[Denominations]	[Nº of unprofit- able acres by the Down Survey]	[Nº of profitab acres by yº Down Survey	
27	Peter Sarsfield I: p	Loughbrowne Ballymany,		135:0:00 286:0:00	
C.S.	Geo: E. of Killdare ptes <sup>1</sup>	Maddingstowne Pollorstowne		- 1066:0:00 326:0:00	

16 *	Patr: Sarsfield I: p: Abbey Land	· · · ·	 Silliatt In Killdare	::	 	094:0:00 298:0:00	
	1		 		 		-

		GRANSCLARE <sup>1</sup> PARISH		[55]
C.S.	Charles Lord Moore ptes <sup>‡</sup>	Gransclare with Grans Inisky	}	060 : 0 : 00

#### CLÕCURRY AND LULLYMORE PARISH

C.S.	Earle of Kildare	 	Cloncurry Drinanstowne Capmarget Lullymore & Lullybeg	}	800:0:00
				}	800:0:00

#### BALLYBRECKAN PARISH

C.S.	E: of Kildare	 	ffassiaghin Earle	 	039:0:00
	1	1			

#### MONASTEREVIN PARISH

Killrostaghten Granscore Coolenifferagh Clochine Old Grainge Parsonstowne Clomga Gransbeg & Geoghill	C.S.	Lord Visc <sup>1</sup> of Ely ptes <sup>1</sup>	Old Grainge Parsonstowne	882:0:00
---	------	---	--------------------------	----------

	WALTERSTOWNE PARISH									
C.S.	Earle of Killdare		Walterstowne win Graiges	321:0:00						
			10ugere Grangeclare							

242

## INDEX OF LANDS

### INDEX OF LANDS

				P	age	1					Page
		A.		-	450			K.			
Abbey land					54	Kildare				53	3 54
inder g				••		Killanrence					49
		B.				T7:11		••	••		51
Ballybrackan					==	77193 3		••		•• =	3, 54
Ballybreckan	••	••			55	Killdare		••			
Ballygrenny	֥		• •		50	Killdingan		• •	••		50
Ballykelly	* *				49	Killmunny				• •	50
Ballyknagh		1.4	· · ·		50	Kilnabooly					49
Ballyknavin					49	Killrostaghten					55
Ballymany					54	Killrush					51
Ballynacny					50	Killtechan					50
Ballynary					50	Knocknagalliagh					53
Ballysannane					52						
TD 11	••	• •			52			L.			
	••		••		50	Lackath					49
Ballysoughan	••		••	• •		Loughbrowne					54
Bellanure		••		• •	49				••		55
Borequill					50	Lullybeg			••	••	55
Bralishan					53	Lullymore					33
Brownestowne				52,	, 53						
						34. 33		M.			= 1
		C.				Maddingstowne			• •	• •	54
Calliaghstowne					50	Martinstowne				••	52
Capmarget					55	Menafilbeene					52
Carne					52	Minagh					49
Carrigin Earle					53	Monasterevin					55
Ch (1) (		• •	•••		54	Moone					54
	••	• •	••	• •	55	Moore					49
Clochine			••			Mooretowne	••	••			53
Clomga		••		• •	55			• •	••	••	52
Cloncurry		* *			55	Mulloghmoy			• •	• •	04
Common					53			¥.			
Conlanstowne					50		7				51
Coolelan					49	Nurney	• •	••			91
Coolenifferagh					55			-			
Cooleseikin					49	011 0 1		Э.			E 2
0 1					53	Old Grainge	••	• •	••	• •	53
Curragh	• •	• •	• •		00	Osterstowne					52
		D.									
Diagon					52		1	Ρ.			
Dingen	••		••	••	55	Parsonstowne					55
Drinanstowne	• •	••		••	53	Pollordstowne					54
Drumshrie			••			Pollorstowne					54
Duneney					50	ronoistowne	• •				•••
Dunmurry					53			R.			
Dunneny					50	Debengen					50
						Rahangan		••	••		49
		E.				Rathangan		••	••	• •	53
Ellistowne				2.	49	Rathbride alias Rat					33
Linotowite						Rathbridge, See Ra	thbride			• •	
		F				Rathmooke				••	50
Fassiaghin Earle					55	Rathmoyle					53
Fenure					50	Rathwelkin					53
	••				53						
Fryrerstowne	••	••			00	1		S.			
		~				Shuncloyle					58
		G.				1 6111 11	••	••			54
Geoghill					55	Silliatt		••			50
Graiges, The					56	Strahard	••	••	•,•	••	00
Gransbeg					55			_	11		
Gransclare					55	land and the second sec		Ι.			
Granscore					55	Thomastowne					51
Gransinisky					55	Tippenan, Halfe					52
Guidenstowne					50	Tochertine					55
Guidenstowne	• •					Tully					53
		TT				Tyreodone					51
77.10		H.			50	Lyrcouone					
Halfe Tippenan	••				52	-		W.			
						TXZ-Hangton					56
and the second s		Ι.				Walterstowne	••		••		50
Ironhill					52	Watergrainge					50

# INDEX OF PROPRIETORS

#### INDEX OF PROPRIETORS

			[Page]				'Pa	ge]
	C.				Κ.			
Connor, Alexander		••	53	Killdare, Earl of ,, George, Earl	50 [bis], of	53 [ter], 5	5 [bis],	
	D			,, George, Earl				51
Dixon, Sir Robert			52, 53	,,				
Dongon, Sir John			54		L.			
	T			Lye, John		••		53
T21 T 1 TT	E.		51, 52, 55		М.			
Ely, Lord Viscount of		••	51, 52, 55	Moore, Charles Lord				55
	F.			moore, charles Lord			••	55
FitzGerrald, Gerrald			53		N.			
" James		4.	49, 50, 51	Nangle, Mathew		.:		52
" Maur'			50 [bis]					
" Morris			52		S.			
" Peirce			50, 52 [ter]	Sarsfield, Patr				54
", Thomas			49	,, Peter	5	1, 52[bis],	53[bis],	54
	н.				w.			
Haves, Jeoffrey			49	Weisley, Valerian				52
Huetson, Lt Col. John			53	White, James				53







