







COIMISIÚN LAIMHSCRÍBHINNÍ NA HÉIREANN IRISH MANUSCRIPTS COMMISSION

THE

CIVIL SURVEY

VOL. IX

COUNTY OF WEXFORD

Prepared for Publication with Introductory Notes and Appendices

BY

ROBERT C. SIMINGTON



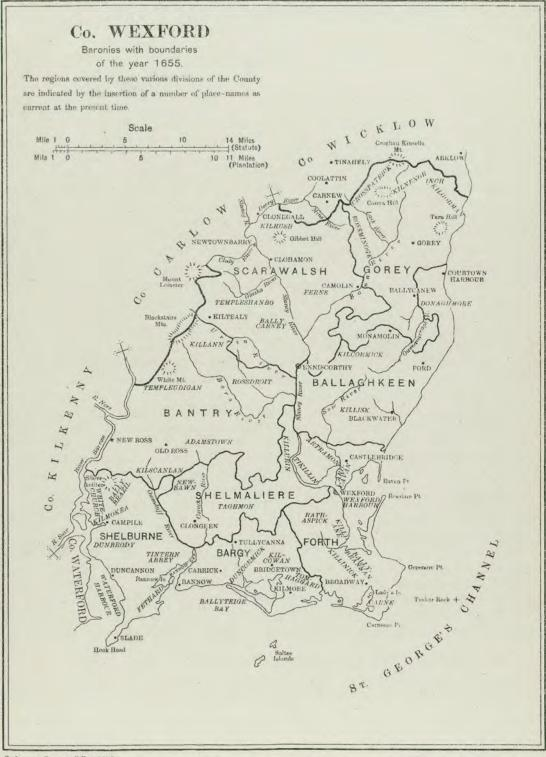
DUBLIN STATIONERY OFFICE

1953


To be purchased directly from GOVERNMENT PUBLICATIONS SALE OFFICE, G.P.O. ARCADE, DUBLIN or through any bookseller

Price : Two Pounds Ten Shillings.





Ordnance Survey Office 1953.



INTRODUCTION The Civil Survey

THE immediate circumstances leading to the taking of the Civil Survey (1654-6) were the statutory commitments of successive Parliaments, in England, in respect of advances of money, by way of adventure, and of the arrears of pay due by the Commonwealth Government to its own officers and soldiers. These obligations were to be satisfied in allotments of Irish land and, as a preliminary measure of enquiry, a survey of the country, founded upon the authentic information of the old inhabitants was directed to be made. The barony was selected as the territorial basis of the survey, as it was to be the ultimate area in which the allotments to the interests concerned were to lie. The extensive information required was of a geographical, proprietorial and economic nature and, for this purpose, the most able of the residents were to be constituted juries. These were to be empanelled by local commissioners appointed under commission.¹

In more than one of the commissions authorizing the survey, and directing the procedure to be followed, the survey to be made was distinctly named the Civil Survey. It was to be made under the jurisdiction of special courts called Courts of Survey. These Courts were to determine and record the possessions of the proprietors of lands and the tenures and titles of their respective estates. For this purpose, power was given to summon, and examine upon oath, such persons as might be considered competent to assist in the discovery of the facts; and further, to demand the production of such evidence of title as was considered necessary. Here, an analogy may be found to those courts which take cognizance of questions of fact only, arising between man and man in his civil capacity. Allowing that the Survey was made under the Civil Authorities, and also, that it was made by the people, or their most knowledgeable men, it is suggested that the Civil Survey was so called because it would be essentially a testified record of the facts concerning the possessions of the subjects, the citizens, and declared to on oath before courts appointed to ascertain such facts.

The Civil Survey was begun in June, 1654, and commissions continued to be issued during 1655 and 1656. Through the zeal and industry of the late W. H. Hardinge, Esq., M.R.I.A., its territorial extent, the names of the commissioners, and the dates of their commissions can be ascertained.² As to the extent of the Civil Survey, it comprehended the whole of Leinster, the whole of Ulster, with the exception of the barony of Farney, in the county of Monaghan; the whole of Munster, with the exception of Clare; in Connacht, only the county of Leitrim was surveyed. This represented in all a Civil Survey of twenty-seven counties. For the remaining five, the earlier survey, called Strafford's survey, was available. According to the Book of Distribution, the Gross Survey-the Survey immediately preceding the Civil Survey. was utilised for the barony of Farney.

What has survived of the Civil Survey extends to parts of three provinces, namely, for Munster-Tipperary, Limerick, Waterford, the barony of Muskerry, Co. Cork and part of one barony in Kerry; for Leinster-Dublin (except New Castle and Upper

See specimen of Commission and Instructions, p. xxxiii.
 See Mr. Hardinge's Memoir on Manuscript, Mapped and other Surveys (1640 to 1688), vol. XXIV., Trans. R.I.A.

Cross), Kildare (except Ophaley), Meath, Wexford (except Forth) and the city of Kilkenny; for Ulster-Donegal, Londonderry and Tyrone.

From this survival of the Civil Survey, and from the Commission and Instructions which have been preserved, the functions of the commissioners, the duties of the juries, and the method of exhibiting their survey may be learned.

The functions of the commissioners included the holding of Courts of Survey, and in having their ascertained particulars engrossed in one or more books, each barony by itself. These engrossments were to be returned, attested under the hands of three or more of the commissioners, to the Surveyor-General and a duplicate, in like manner, fairly engrossed, attested and sealed up to the Registrar for Forfeited Lands. It appears from the list of the commissioners for each county, that the same set operated in several counties. Thus, in Ulster, the identical commissioners were appointed for Antrim, Armagh and Down, and likewise another similar set for Derry, Donegal and Tyrone. In the south and east the same commissioners were appointed for Waterford and Queen's County ; and again the one set for King's County and Longford.

Before the Civil Survey was begun, it was recommended that the commissioners to be appointed should be the Commissioners of Revenue "upon the place" or "other able and knowing men in the countrey." The names, which have been preserved, can be identified with the family names associated with the landed settlements in Ireland, for a period considerably more than fifty years prior to the Survey. In the north, particularly, the commissioners would appear to have been proprietors of land. From time to time, new commissioners were appointed, as the attestations to the Survey, which has survived, show. Mr. Hardinge's list is that of the original commissioners.

The duties of the local juries were of the widest and most responsible nature. They were to be given "in charge to inquire and find out all and every the particulars " required to be ascertained. They were, when necessary, "to view and tread the meets and bounds of the premises, and to forme all such other matters and things as are perfectly inquirable in courts of survey . . ." These juries were composed as was indeed attested "—of "the most able and ancient Inhabitants of the country." Their names have survived for all the baronies of two counties—Tipperary and Limerick. It is possible to identify some of these jurors as proprietors, and it would not be an unreasonable conjecture to assume, in most cases, that they were relatives of proprietors—"brothers or elder sons. The juries for corporate towns appear to have been composed of the mayor, aldermen and burgesses, together with representatives of the professional and business interests. Additional jurors were added as assistants by special order. The name of the clerk appointed by two of the Limerick juries is given at the end of the lists of jurors for the barony of Pobblebrien and of the Liberties of Limerick.

Distinct juries were appointed for each barony and were selected as stated for their special knowledge of the territories within which they resided. The number comprising each jury varied. In Limerick they ranged from twenty-four to fortyfive for each barony; in Tipperary, from ten to twenty-three. For the distinct

¹ In the Surveys of Waterford and Dublin.

surveys to be made of Crown and Church lands the same jurors, in the latter county, were appointed.

The survey of each barony opens with a description of its meares and bounds, and, frequently, with an exposition of the nature of its soil. Its content according to the old land measure is set down, and the description not infrequently concludes with a summary of the parishes, manors and castles within the barony.¹ The boundaries of the parish follow, and at the end of each description, in the Tipperary text, there is a statement as to the value of the tithes. The lands comprising the parish, their owners, estimated area, what was profitable and unprofitable, and the respective valuations are then set out in tabular form, intersected by further descriptive particulars relating to the tenures or titles under which each denomination was held. Here the ancestral tenures of the Gael, and the Norman, existing in 1640, are exhibited and recorded, as well as titles " by patent from the Crowne."

Instances of the former will be found in the barony of Ikerrin within the text of volume one. There, the whole parish of Killea is shown to have been individually and "moyetively" distributed between numerous proprietors "all descended out of the house of O'Magher whose title they clayme (viz.) by fee from their ancestors." It is recorded of each that he was the proprietor of the fractional proportion specified by descent from his ancestors. These inherited divisions, the meares of which could "by no way be set forth distinctly" represented, doubtless, the shares to which the proprietors were entitled, individually, in the productivity of the soil. Whether the division was in pursuance of a Brehon decree, or family arrangement, is not recorded. But there is extant for certain lands in the neighbouring barony of Lower Ormond a copy of a Brehon judgment, dated 8th October, 1584, regulating the tenures thereof, and which directs "an honest, equal, brotherly division with each other according to the custom of their ancestors."²

In addition to the tenures, the description of the lands includes an account of their amenities. The area under timber, its distance from the nearest port, the presence of mills, and the varying succulence of rivers and streams, according to the season of the year, are amongst the particulars recorded^a in this section of the Civil Survey. And so, until every parish in the barony was completed.

Thus emerged the "old inhabitants" survey of their country, of its place-names, rendered phonetically into English of the time, of its ancient tenures, of its land measures and territorial divisions. It extended far beyond the discovery of forfeited lands, Crown lands, Church lands, the lands of the English and of Protestant lands, their owners and estimated areas. It revealed and preserved the memory of the ancient bounds, place-names, and antiquities of three provinces. It comprehended the detection of the wealth and valuation of the country in every form under and above the surface of the land. The Civil Survey is not limited to defining the boundaries of forfeited lands; it records the boundaries of baronies " and the course that

¹ The descriptive contents are fuller for some areas, particularly Tipperary and Wexford than others. The description of the rivers passing through, or by, the barony is a feature of the Limerick and other texts.

² 29th Rep. D.K.P.R., Ireland (1897). The judgment was transcribed and rendered into English by Mr. M. J. McEnery, M.R.I.A.

³ Notably for the southern counties.

the said meets and bounds doe runne." It gives independent dealings with lands, transfers by sale, bequests by testament, mortgages, and marriage settlements. It is a description of the physical features of the land from the highest to the lowest denominations—a geography of its mountains, its high roads, its rivers and streamlets, and simultaneously a record of the ownership and title to the lands which these natural boundaries surrounded or divided.

The purpose of the survey has been stated by Mr. Hardinge: "Many persons are under an impression that the Civil Survey was designed as the basis of the satisfactions afterwards made to the soldiers for arrears of pay due to them, and that it was rejected by the Government in consequence of complaints of its inaccuracy. Such an impression is altogether erroneous. This survey was not designed for the purpose assumed. It was a preliminary work, essential to the discovery and description in a legitimate and solemn manner of the forfeited lands, and from which lists technically called 'terriers' were afterwards supplied to the several surveyors for their admeasurement and mapping.

"It was by these maps, and their index sheets, when approved by the Surveyor-General, and sanctioned by Government, and not by the Civil Survey, that the land satisfactions were made to the soldiers and adventurers, as well as to the other interests afterwards let in by the Acts of Settlement and Explanation."

In the indexing of each barony, a uniform method was adopted throughout. The proprietors were distinguished by separate indexes, that of the English frequently coming first, and the Irish next. An index of the lands followed these¹, and then an index of "Observations."^s The place-names, however, in the barony and parish descriptions were not indexed; nor were the personal names referred to in the descriptive particulars relating to the title to lands by descent, through patent or conveyance. A full index will be forthcoming with the complete publication of the text for each county.

The pagination, in one respect, was also uniform. Each page was numbered at the top of the right-hand corner, and the index was based on this pagination. In some baronies, however, there is recorded a second pagination, on alternate pages. It occurs either at the bottom or side of the page, and suggests a reference to the folios in which the first entries may have been made.

As directed, a number of the commissioners, usually three, attested or certified the survey of each barony. Their names appear at the end, appended to statements certifying how and when the Survey was made. A statement as to the holding of the Courts of Survey, followed by the names of the jurors, precedes the description of each barony in Tipperary. The names of the Limerick jurors, "sworn and empanelled to enquire and return an exact Survey" appear after those of the Commissioners at the end of the baronies. The jurors for County Dublin are described as "the most knowing and sufficient men," though their names are not returned. The jurors for Waterford though not specified, are described as "the most able and ancient inhabitants of the country." The northern commissioners certified that the Survey was taken by them, and recorded the date.

¹ As this index was not furnished by the text for the northern counties one has been prepared specially and appears as an Appendix to Volume III.

² This is not forthcoming for the Limerick, Waterford and Dublin texts.

When completed, as already indicated, the Civil Survey was to be forwarded to the Surveyor-General, and a duplicate sent to the Registrar for Forfeited Lands. The former set, according to Mr. Hardinge, unquestionably reached its destination. He refers to the statement of Surveyor-General Stone that it was consumed in the fire of 1711. "This statement implies," says Mr. Hardinge, "that the set was complete, and in this office when the fire occurred, but the statement is inaccurate. A large portion of the set had been removed from the Surveyor-General's office . . . before the close of the year 1667—and was not afterwards restored." He then refers to the discovery, in 1817, by the Irish Record Commissioners of eighty-four "original Civil Survey Barony Books." in the library of Viscount Headfort at Kells, County Meath.

The subsequent history of these books is related in the Statement (see page xxxix) of the late Mr. M. J. McEnery, M.R.I.A., Deputy Keeper of Records, and Keeper of State Papers, 1914-1921. Acquired by the Commissioners of Woods, Forests and Land Revenues, they were deposited in the Quit Rent Office, and ultimately transferred to the Public Record Office. Mr. McEnery points out the importance of this addition to the latter office, where it was available for public inspection. Copies of the volumes were then supplied by the Record Office to the Quit Rent Office. A separate statement shows the counties and baronies which these represent (see page xl). With other documents from the Quit Rent Office collection these copies have now been lodged in the Public Record Office.

As to the duplicate set of Civil Survey barony books, destined for the office of the Registrar of Forfeited Lands, Mr. Hardinge says: "The set of barony books, which must be presumed to have reached the office of Registrar of Forfeitures, should have been transferred to the Auditor-General, as the other records of that office were, under the 6oth section of the Instructions annexed to the Act of Settlement, about the year 1678; but there exists no evidence whatever from which to infer such a transfer; and I am of opinion that this set of barony books were appropriated antecedently to that year by some person officially, or otherwise, closely connected with the Office of Registrar of Forfeitures; and that at this moment they are reposing in some private library"

It will have been observed from the first paragraph above that Hardinge had also contended that a large portion of the Civil Survey had been removed from the Surveyor-General's Office and he refers significantly to the discovery of the Headfort collection. Certain features however of the Wexford Civil Survey to which attention is drawn in the separate introduction (p. xiv) strongly induce the view that at least this unit of the Headfort set was derived from the Office of the Registrar of Forfeited lands.

The hope expressed in 1862 by Mr. Hardinge, that the publication of his Memoir, on the Manuscript and other Surveys of Ireland, would evoke inquiry, especially in England, may now be renewed.

The legal framework within which the Civil Survey was begun and completed will now be referred to briefly.

The source of authority for the taking of the Civil Survey, resides in that code of English Acts and Ordinances—passed between the years 1642 and 1653—contemporaneous with the wars begun in Ireland towards the close of 1641. A survey of forfeited lands was contemplated from the outset, and the opening Act of the code

prescribed the measures to be taken when the English Parliament should declare the existence of conditions which would permit of the survey being made.¹ By an Act passed in August, 1652, it was declared that a position had been reached when a settlement of the Irish nation might be effected.* " Early in 1653, when the Commissioners of the Parliament of England, for the affairs of Ireland, felt themselves in a condition to proceed with a survey of the forfeited lands, they had, as a necessary preliminary, to decide upon the manner of its execution. The ancient modes known in law were two :-- ist, by inquisition out of the Chancery or Exchequer, after the precedents of the surveys of the Desmond forfeitures; 2nd, by commission under the great seal, after the precedent set by James I. in the survey of the six escheated counties. The latter mode was adopted."³ On the 22nd June, 1653, a Commission, with Instructions, under the Great Seal of England⁴ was addressed to Charles Fleetwood, Esq., Lieutenant-General of the Army in Ireland, Edmund Ludlow, Esq., Lieutenant-General of the Horse, Miles Corbet, Esq., and John Jones.⁵ It constituted them Commissioners for putting in execution the instructions, thereto attached, for a perfect survey and admeasurement of various classifications of lands. They were authorised to appoint Surveyor-Generals, and "Surveyors under them," and "to constitute a fit person of integrity for the Office of Registrar." This Commission, with Instructions, was ratified and confirmed by the Act for the "Satisfaction of Adventurers and Soldiers " passed on the 26th September, 1653."

The Instructions, accompanying this Commission, prescribed the procedure to be followed, and the personnel to be employed in the three surveys directed to be taken-namely, a survey by inquisition, a survey by admeasurement, and what was called a "Gross Survey." Under-Surveyors, to be appointed by the Surveyors-General, were directed to "enquire and find out" the landed interests of the inhabitants, and also what were Crown lands and Church lands; for this purpose they were empowered to hold Courts of Survey. For the survey by admeasurement "persons skilled in the art of surveying " were to be appointed, subject to the approval of the Commissioners, under the warrant of the Surveyors-General.

On the grounds of the utmost urgency, the "Gross Survey" though the last to be named, was directed to be made first, irrespective of what the instructions provided, as to the other surveys. Commissions for this survey were issued, simultaneously, in August, 1653, to the public officers acting as commissioners of revenue, within the fifteen precincts into which the country had been divided. So unsatisfactory, however, were the returns from the Gross Survey," that official directions were given for the taking of abstracts from the Strafford surveys, and such "other papers, returns, or

⁸ Acts and Ordinances, Firth and Rait, pp. 722-53. ⁹ The Gross Survey has been defined as "a measurement of the surround of whole baronies." Larcom: History of the Down Survey, p. 313; see also contribution by Professor R. Dudley Edwards, Irish Times, October 2, 1943.

¹ Scobel : Acts and Ordinances : 17 Chas. I. c. 34, pp. 26-31. ² "An Act for the Setling of Ireland," Acts and Ordinances of the Interregnum, Firth and Rait pp. 598-603. ^a Hardinge's Memoir, p. 9.
 ⁴ Acts and Ordinances, Firth and Rait, p. 741.
 ⁵ Three of these were the Commissioners of the Parliament of England, appointed in 1650, for the purposes

of the Civil Government of Ireland. They were then empowered to put in execution in Ireland, all laws, in force in England for "the sequestration of papists' and delinquints' estates." The administration of justice the encouragement of learning, and the improvement of the revenue were to be the subjects of their consideration Dunlop : Cal. Doc. No. 1.

county books," as were available. The Gross Survey continued, however, until the following year, when it was suddenly stopped.¹ Then, by an order, dated the 14th April, 1654, addressed to the Surveyor-General, Benjamin Worsley, Esq., the other surveys, authorised by the Commission, with Instructions, of 22nd June, 1653, were directed to be begun.2

The initial proceeding under this order would appear to have been the consideration of the instructions to be issued for the making of the Civil Survey, and the Survey by admeasurement. A committee was appointed for the purpose, by the General Council of Officers, and it reported on the 11th May, 1654.3 This report was mainly concerned with the principles and the methods to be adopted and followed in the admeasurement of estates and their surrounds. As to the Civil Survey, the procedure had been already fully indicated by the Instructions of June, 1653, and the Committee then added nothing to these save a recommendation on the subject of the Courts of Survey. For "their better performance," the Committee advised that the instructions to be issued should be directed to the "Commissioners of Revenue uppon the place " or "other able and knowing men in the country." Whether by virtue of this recommendation or not, Commissions, with Instructions, began to be addressed, in the following month, to sets of Commissioners for each county in Ireland, excepting the counties of Clare, Galway, Mayo, Roscommon and Sligo. With regard to these counties "the Strafford survey, then extant, contained as specific an account of the lands, their proprietors and possessors, as any new work of the kind could do."4

The sequence in which the Commissions, with Instructions, were sent to the local Commissioners was based on the priority of the appropriations of the counties of Ireland specified in the Act of Satisfaction of September, 1653. Ten counties, in the first place, were set aside for the satisfaction of the Adventurers and Soldiers, and the earliest Commissions, with Instructions, were issued in respect of these counties. Fortunately, specimens have been preserved and are reproduced (see page xxxiii). It is from the examination of these that the magnitude of the Civil Survey will be learned.

Within this legal framework, the Civil Survey was begun. The last date of which there is any record for the issue of a commission is the 1st September, 1656, for county Monaghan. Eighteen commissions were issued in 1654, covering the same number of counties. There is strong evidence to support the opinion that the survey of these was completed before the summer of 1655, and a statement by Mr. Hardinge on this point will be quoted presently. Two-thirds of the work would, therefore have been completed in about twelve months. For the remaining nine counties, seven Commissions were issued between 1655 and 1656; the commissions for two counties-Cavan and Fermanagh, have not been found. While no definite date can be assigned for the completion of the Civil Survey, the year 1656 may be said to have witnessed the issue of the final Commissions under which its far-reaching enquiries were made.

It has already been stated that in more than one of the commissions, the surveys to be taken were distinctly named "The Civil Survey," This is the specific and

¹ Harding : op. cit. p. 12. ² Dunlop : Cal. of Doc. 485, vol. II., pp. 418-419. ³ Larcom's Hist. Down Survey, pp. 4-6.

 ⁴ Hardinge's Memoir, pp. 13-20.
 ⁵ See Digest appended to Hardinge's Memoir, p. 55 and p. 64, where attention is directed to this fact in the particulars for the Counties of Louth and Wicklow.

official appellation. Mapped admeasurements, contemporaneous with the Civil Survey, were at times also brought within this designation. "It was the unsatisfactory nature of the survey taken under this Order-the so-called Civil Survey-which led Petty to offer to undertake a more exact admeasurement of the forfeited lands in Ireland."1 This Order has been previously noticed. It was the Order dated 14th April, 1654, which, on the failure of the Gross Survey, directed the taking of the other surveys authorized in June, 1653. In pursuance of this Order, and by virtue of the Act of September, 1653, two distinct sets of instructions were issued ; one to the local Commissioners, for the taking of the Civil Survey, and the other, some time later, to the surveyors who were to admeasure the forfeited lands according to certain rules. The Report of the Committee appointed "to consider the business of the Surveys," dated September 24th, 1654, clearly shows that it was the considered inadequacy of these rules that led to Petty's proposals "for a more exact admeasurement."² The Civil Survey had been placed in other hands four months previously, and proceeded to a conclusion, in the manner first appointed, as what has survived of it definitely attests. Neither in authorship nor correction can Petty be identified distinctly with it. Rather his total dependence on the Civil Survey is a distinguishing feature of its history.

The Instructions to the Local Commissioners directed that out of the surveys taken, abstracts containing the names of lands, and their boundaries, should be delivered to those authorized to make the admeasurements. Petty's contract of the 11th December, 1654, left this procedure undisturbed." But time was the essence of this contract, so far as Dr. Petty was concerned. He had contracted to perform the work of admeasurement " within one year and one month next " after the date of his agreement. Immediately pressure began to be employed for one return or another. On the 20th December, it was ordered " that all commissioners which are employed in the civil survey do take care with all speed to furnish Dr. Petty or his assigns, with the abstracts of all the forfeited lands in each county and barony . . . to the end the said Dr. may be directed unto all and every of the said lands to be surveyed by him."4 On the 25th December, the "Committee touching the manner of Surveys" requested the Lord Deputy to obtain from the Committee "for the Civil Survey" an estimate of all the forfeited lands both profitable and unprofitable.⁶ On the 12th February following a further Order was issued : " Ordered, that it be referred to the committee for removing obstructions in the surveys undertaken by Dr. Petty, to meet . . . and consider of the proceedings of the commissioners for the civil survey, and how the concealments of lands may be remedied, how far the present surveys may be of use, and what course is to be taken for having true and full civil surveys returned to remain of record for public use. And they are to treat with the commissioners-general concerning abstracts to be given of the civil survey."6 The explanation of the urgency that had arisen is manifest from Dr. Petty's "Humble Remonstrance concerning his extraordinary Grievances." :7


¹ Dunlop: Cal. Doc. Note to Document No. 485, p 418. ² Larcom: Petty's Hist. Down Survey, p. 10. ³ Larcom: op. cit. pp. 23-29. ⁴ Larcom: op. cit. pa. 38. ⁵ Larcom: op. cit. pp. 40-41. ⁶ Larcom: op. cit. pa. 380. ⁴ Larcom: op. cit. pa. 380.

^{*} Larcom : op. cit. pp. 120-124. Dr. Petty's Remonstrance was addressed to the Council in March. 1656. p. 331 op. cil.

"And first," he complained, "your petitioner sheweth that through the backwardness of the Civil Survey, and want of abstracts, he was exceedingly damnifyed. At first, that having none at all ready at the first sealing of his contract hee, notwithstanding, out of zeale to promote the service sett out sixty instruments to enquire of the country, which proved soe confused, as that the whole charge of what was done untill the latter end of February was wholly lost." That Dr. Petty required more than abstracts is evident from the continued expression of his grievances, thus :

"For want of the bookes of the Civil Survey your petitioner hath been often put to the trouble and charge of two or three admeasurements instead of one." And, finally, he complained : "Your petitioner after long sollicitation finding noe hopes of having the civil survey of the countyes of Carlow and Wicklow, hath notwithstanding adventured to survey and measure them . . . to the end of the season for doeing the same might not slipp and bee lost, to the prejudice of the Commonwealth and the Army." In whatever quarter the delay may have rested, it can scarcely be ascribed to those charged with the taking and attesting of the Civil Survey. That, for the County Tipperary, for example, was completed, with the exception of two baronies, before the end of October, 1654, two months before the signing of Dr. Petty's contract. This will be seen from the separate statement on this county (see Vol. I., page xi). According to Mr. Hardinge, who had all the records at his disposal, "the Civil Survey of most of the baronies included within the said articles (Petty's agreement) was returned . . . before March 1655, and many of them before the date of Petty's articles of undertaking; so that no impediment interposed to prevent his making an immediate commencement of the admeasurement and mapping work." This certainly clears the jurors and local commissioners. It may be pointed out, however, that the Civil Survey was required for another purpose at this time. In the same month that Dr. Petty's agreement was made-December, 1654-commissioners commonly called the Athlone commissioners, were appointed in connection with the Transplantation proceedings. "As the whole nation was declared guilty of rebellion it lay on each claimant to prove the extent and nature of his estate. To check the claimants the commissioners were furnished with, amongst other books, the Civil Survey."1

Whatever may have been the cause of the "backwardness" of which Dr. Petty complained, his "grievances" may be interpreted, perhaps, as being amongst the earliest tributes to the Civil Survey. It is to be apprehended, however, that if some of the surveys were to prove less informative in descriptive detail than others, the deficiency was to be related to the pressure residential either in Petty's contractual obligations for the performance of his own survey, or in the requirements of "The Court of the Commissioners for the Claims and Qualifications of the Irish."



The Civil Survey of Wexford.

THE Civil Survey of Wexford was made under the authority of commissions dated 26th July and 1st December, 1654.¹ Though the commissions and instructions are not available, specimens of those issued for another county have been preserved and are included in this volume (p. xxxiii). It may be presumed that the terms of the commission and instructions were alike for all counties in respect of which they were issued. Some particulars of the original Wexford commission as to the names of commissioners, the baronies to be surveyed, the date of the commission and instructions have been preserved by Hardinge in his paper on Surveys in Ireland 1640–88.² According to this authority the Civil Survey of all Wexford baronies was directed to be made : Ballaghkeen, Bantry, Bargy, Forth, Gorey, Scarawalsh, Shelburne and Shelmaliere. With the exception of that of Forth, the present volume includes all the foregoing baronies. While the Survey of Ross town and liberties and Enniscorthy are also included that of Wexford town is not forthcoming. For this an alternative source will in due course be indicated.

Though the text for Forth barony is not available, evidence that the Survey was made is afforded by the Wexford Book of Survey and Distribution compiled subsequent to the Restoration. Particulars there recorded of proprietorship within this region, as at the year 1641, with details of lands and acreages have been abstracted and are printed as Appendix A (p. 295). It may be added that the origin and history of Books of Survey and Distribution, with an account of the various surveys and other documents of record from which they were compiled are set forth in the Introduction to the Roscommon volume—the first in this series—published by the Irish Manuscripts Commission. In addition to the abstract given in the Appendix there is also printed in the course of these notes (p. xx) the Civil Survey barony boundary description of Forth. This has been derived from the Wexford volume of the set of Books of Survey and Distribution in the Annesley collection, microfilmed in recent years by the National Library.

The distinct Civil Survey made of each of the baronies was attested by one or more commissioners—the names of the jurors have not been preserved—appointed to hold Courts of Survey in the baronies of the county. The attestation appears on the last page of the indexes to each barony and is the same throughout :

"Wexford 29 January 1654

" I doe attest the aforementioned survey to bee according to the nearest estimate (in each particular) that could be obtained by me both from the Jury and other the best information and observation which I had or could procure the same being carefully examined and is returned by me.

Ed. Bradinge "

¹ W. H. Hardinge: Memoir on Surveys, *Trans.* R.I.A., vol. xxiv, p. 62. ² *Idem* pp. 62-64.

This name, which is also rendered "Rradinge" in the text through what is likely an error in transcription, does not appear in Hardinge's list of Wexford Civil Survey commissioners comprising : Ambrose Andrews, Barth Hussey, Thos Dowse, Edmd Thomlins, Math. Slothard, Edwd. Withers—" and others." Mr. Bradinge's name, however, appears elsewhere.

In the British Museum (Add. MSS. 4765) are copies of the Civil Survey for the three baronies of Ballaghkeen, Bantry and Shelburne. The attestation clause is the same as in the present text save that it is expressed in the plural above the signatures of four commissioners one of whom was "Ed. Bradinge." The names of the other three attesting commissioners may be noted : "Barth. Hussey, Am. Andrews and Ed. Withers." Regarding the second name Hore in his *History of Wexford*³, who, incidentally does not appear to have been aware of the existence of the Civil Survey in the Headfort collection, has the following note : "Mr. Ambrose Andrews filled many positions. He was one of the Commissioners of the Revenue and a Justice of the Peace ; he compiled with others a Civil Survey of the county and was appointed one of the commissioners for examining the delinquency of the Irish proprietors."

It will be recalled that a duplicate of the Civil Survey was directed to be made and sent to the Registrar for Forfeited Lands. The appearance of the names of four commissioners in the British Museum copies suggests that these were made from the set sent to the Surveyor-General and that the present text represents the duplicate. In this connection attention is directed to the caption "Wexford 2" on the opening page of the barony of Shelburne (p. 165). It has been noted in the first introduction to this volume (p. vii) that Hardinge had expressed the view that this duplicate set had been " appropriated " before 1678 by some person associated with the office of Registrar of Forfeitures, and also that a large portion of the Surveyor-General's set had been removed before 1667.

The caption indicated at Shelburne barony and the divergence in the commissioners' names are the only direct evidence, to our knowledge, indicating that the Headfort collection, or part thereof, represented the duplicate set of the Civil Survey.

Commissioners were directed to return "distinctly by themselves" the Surveys of Forfeited lands, Church lands and Crown lands. The distinct return of lands within the first classification was achieved, and this applies to the inquisition for all counties, by the description "Irish Papist" written after the names of the proprietors coming within that qualification. Unforfeited lands, for the most part, were distinguished by their individual proprietors being described as either "English Protestant" or "Protestant."

The separate return of Church lands, including glebes, is not forthcoming. Evidence of its having been compiled is afforded by textual notes throughout the baronies to which further reference will be made. Particulars of tithes and impropriations were also doubtless the subject of a return, since they are not specified in the present text; it is not unlikely that such particulars were included with those of the Church lands.

Otherwise the information called for by Government was furnished barony by barony, as the present volume attests. It may be noted that though the value of the lands as they were " worth to be let " is given in respect of the year 1640, no year is mentioned

³ P. H. Hore: Town & County of Wexford, vol. V., p. 309. There are six volumes in this series the last of which appeared in 1911: Elliott Stock, 62 Paternoster Row, London.

for the proprietorship specified in the first column of the statistical sections. This must be regarded as "1641" in accordance with the Commission issued for the taking of the Survey.

The pagination of each barony is distinct in itself, and on it was based the indexes appearing at the end of the respective baronial returns. Distinct indexes are provided of proprietors within the classifications " Irish Papists " and " English Protestants " and similarly of their respective lands, castles and so forth. These indexes are preceded by "General Abstracts" distinguishing the estimated acreages and the qualities thereof -arable and pasture-belonging to the proprietors in the classifications already Care must be exercised in the use of these indexes, which do not include specified. the names of persons who were in receipt of chief rents or who were lessees or mortgagees. For example on page 129 the Bishop of Ferns is stated to be in receipt of a chief rent of "eight pence" in respect of the lands of Tomhagger from Richard Wadding. Likewise the summaries of estimated acreages of the lands of each parish are not always to be accepted without collation with the text. Some errors are obvious as in the instance of the parish of Mallrankin (Mulrankin).4 In this connection the text itself distinguishes the acreages of each denomination according to its agricultural use-arable, pasture and so forth; in the statistical abstracts, however, the arable and pasture acreages are grouped, otherwise the total figures in either of these classifications, though merely estimates, would be available at a glance. The admeasured acreages of the lands forfeited (in plantation measure) may be learned from the Books of Survey and Distribution ; instances examined showed that these were nearly a fourth greater sometimes considerably more than in the present text.

In one connection the usual format of the returns is extended. Within the baronies of Gorey (p. 10), Bargy (pp. 127-38) and throughout the whole of Shelburne (pp. 169-89) the text furnishes an additional column for names of lessees and mortgagees.⁵ While such particulars are infrequent in the first two baronies, they are entirely absent from the last; many blanks will also be found throughout the Shelburne section for the amounts of chief rents indicated as payable. These particulars are also wanting in the British Museum copies with which the present text has been collated.

It is held that the Civil Survey expressed for the first time the ecclesiastical unit of the parish as a civil circumscription. Certainly in the extensive grants of lands made on the occasion of the plantation of north Wexford (1611), some fifty years previously, their parochial location was not given. Excluding the town of Wexford, the present volume contains returns for 129 parishes; these comprise the eight baronies of the county with the towns of Ross and Enniscorthy. In the two baronies of Bargy and Forth the parishes are wholly contained; in the remaining baronies many parishes have a dual location being situated partly in one barony and partly in another; in other instances the remaining portions of the parishes are in adjoining counties. Of the 129 parishes so returned, 17 extend into more than one barony of the county and 7 more into the baronies of other counties. For convenience of reference a list

^{*} P. 156. The correct total is 1293 acres of which 1185 were arable.

⁶ Other columns should also be consulted; for example a mortgage is noted in that reserved for names of proprietors on p. 18.

showing the baronial locations of these " part " parishes is printed at the end of these notes."

In the History of the Diocese of Ferns⁷ by W. H. Grattan Flood there is printed a list (p. xxii) of parishes existing at the epoch of the Religious Revolution.⁸ Collation of their names with those of the Civil Survey show substantial agreement. There are examples however in both texts of the absence of corresponding names. This may perhaps be explained by unions of parishes effected between the Reformation and the date of the Civil Survey. Some names of parishes of the period of the former event not appearing under such names in the Civil Survey may be given, as also within brackets, the Civil Survey parishes by which they are there represented or included. (1) Clonleigh (Templeudigan parish, Bantry barony, p. 208); (2) Killag (Ballymagire Parish, Bargy, p. 149); (3) Killesk (Dunbrody parish, Shelburne, p. 187); (4) Kilscanlan (Old Ross parish, Bantry, p. 205) and (5) Templescobin (Rossdroit, same barony, p. 216).

Instances of names of parishes returned by the Civil Survey and not found in the list of the diocesan history quoted above are "Killuring" and "Chapel Caran" in the barony of Shelmaliere (pp. 103 and 104) represented by the present parish of Killurin; "Ballynaghallagh—Ballinegalla," barony of Bargy (p. 143) now Taghmon; the parish of "Ballymitty" in Shelmaliere (p. 89) is a further instance. Nor, it may be added, do the Civil Survey parish names last-mentioned within quotation marks appear in the Regal Visitation of 1615 printed by Hore in his final volume (pp. 266–74). Here again unions may explain the absence of conformity.

A most interesting feature of the return to this Visitation is the specification of the parishes within their seven rural deaneries : Forth, Bargy, Shelburne, Shelmaliere, Duffry, Oday and Shillelagh. The first four are the names of baronies returned by the present text,⁹ but it is not to be assumed that in all instances the parochial contents of the deaneries are the same as those of the baronies. The deanery of Bargy closely approximates to the barony of that name and similarly, though to a lesser extent, the deanery and barony of Shelburne. Within the deaneries of Forth and Shelmaliere there would appear to have been many parishes belonging to baronies other than of these names. The deanery of the Duffry included the parishes of Enniscorthy and Templeshanbo in the barony of Scarawalshe (p. 257) with the parishes of '' Scoby et Rosdroit '' and Killane in the barony of Bantry (p. 197). Finally, the deanery of Oday included parishes of the baronies of Gorey, Ballaghkeen and Scarawalsh ; parishes within the last two baronies also formed with others the deanery of Shillelagh.¹⁰

xvi

⁶ In the *Census* of Ireland, 1861 (Religion & Education) p. 26 the diocese of Ferns is shown as consisting of: Carlow county (part of) viz.: Moyacomb parish, in St. Mullin's Upper barony. Wexford county except Inch and Kilgorman parishes in the barony of Gorey ; and St. Mullin's parish in the barony of Bantry. Wicklow county (part of) viz.:—The parishes of Crosspatrick, part of, Kilcommon, Kilpipe, and Preban, in the barony of Ballinacor South; and the parishes of Carnew, Crosspatrick, part of, and Moyacomb, in the barony of Shillelagh.

⁷ Published 1916 Waterford : Downey & Co.

⁸ Source of authority not given.

⁹ Forth-see App. A, p. 297; for the three other baronies respectively see pp. 123, 165 and 79.

¹⁰ Carnowe (Carnew), Marcome (? Moyacomb), Kilcoome, Kilrush, Crosspatrick, Preban and Kilcommonwithin the counties of Wicklow, Wexford and Carlow.

three baronies, known as the Irish baronies, had been constituted some ten years before the date of the Regal Visitation.¹¹

Attention may now be called to some names of parishes returned by the Civil Survey which do not appear on the Ordnance Survey maps or in the Census returns. The parishes within which they appear in such publications are added within parentheses: St. Imoge, barony of Bargy (p. 152) (Bannow), Keneigh, Shelburne barony (p. 176) (Tintern); Carnagh, barony of Shelburne (p. 186), (Tellarought).

When collating parishes shown on the O.S. maps or in former Census returns with those of the Civil Survey it should be recalled that legislation of the 17th and 18th centuries empowered the union and division of parishes and the creation of new parishes, the first enactment in this connection being of the year 1662.¹² Of the papers relating to these proceedings formerly in the Public Record Office, it would appear that the indexes made in 1868, under the direction of Sir Bernard Burke, alone survive.¹³ The creation of the new parish of Newtownbarry is here indicated by a reference to the separation in 1775–6 of certain townlands belonging to the parish of Templeshanbo, the largest parish in the diocese. Likewise the creation in 1830 of the new parish of Ballycarney from parts of the parishes of Ferns, Templeshanbo and Newtownbarry. Out of Templeshambo also was formed in 1805 the parish of Monart.

In the final volume of Hore's *History of Wexford* (p. 295) there is printed an account "of the parishes of every description or denomination" of the Diocese furnished in

¹¹ For the location of territories it will be convenient to have in conjunction with the present text the inquisition of 18th Jan. 3rd year of James I directing the formation of these baronies: "The 5 baronies following in the co. Wexford, commonly called the English baronies of the said county, to wit, of Foarte, Bargy, Shirbirne, Shilmalyre and Bantry, with Mounck's lands, and all the lands from the top of the mountain of Slewcarraghe unto the river of the Barrow, on the east side of the said mountain and river, being all parcells of the said Barony, and the territories thereof, commonly called the Irish countries, shall be divided into 3 several baronies to be named and distinguished as followeth :—the Barony of Ballaghkeyne, containing the Morowes and the Inch in the Morowes, McDamore's country, and all the ecclesiastical lands within the said barony belonging to the late priory of Glascarigs which barony is bounded on the [____] by the sea, on the south side to the barony of Shilmalyre, on the west to the river of the Slane, and on the north to Kylhobucke and Kynselaghs : the barony of Goory, containing [] and McVadock's country and Broyckenaghe, and the spiritual lands called Farren-Murry, on the east side of the Banne, which barony is bounded on the east side to the mayne sea and McDamer's country, on the south side to the Morowes and Kilhobucke, on the west side to Shillelagh, and Cossher, and on the north side to the shires of Arcloe; the barony of Scarrewailsh containing the Duffry the lordship of Eniscorthy, together with Farrenvarse, Farrenhamon, Farrenoneile, Fasaghslewboy, Clunhanricke, the lordship of Ferna, Kylcolnelyen, Kilhobrucke, and the bishop's lands both sides of the Banne, which barony is bounded on the south side with the Barony of Bantry and Mounks lands to the top of Barreskuller, on the west to the top of the mountain of Stwoleyne, and so along to the river of Clody, and from thence to the Slane, and up along the river of Dyrre unto Carnowe, on the north to the Kynsellaghe's and McVadock's country, and on the east side to the Broykenaghe and Morowes. The barony of Ballaghkeyne aforesaid contayneth in McDamore's country 13 marte lande, but the Abbeyland of Glascarige, or the lands of Morowes and Inch, the jury know not how to devide either by mart lands or quarters. The barony of Goory containeth in Kinsellagh and the temporal lands of Boyckenagh, 20 marte lands, and in McVadock's country 7 marte lands, but the contents of the lands in Farrenmorrey the jury know not, either by marte lands or quarters. The barony of Skerrewailshe containeth in Kylhobucke 6 marts, in Kylcowhelyen 5 marks, in Clanhanricke, Farrenhennon, Farrenoneile and Fasaghslewboy 20 marts, but the contents of the lordships of Fernes, Enescorthy, and the bishop's lands the jury cannot divide either by marte lands or quarters. The Duffrey containeth 7 quarters which the jury cannot devide into Marte lands or quarters." I. R. Com. Inquisitions, Leinster.

 12 14 & 15 Chas. II, Cap. 10. An Act of 1827 to consolidate and amend the laws for unions and divisions recites the code of legislation enacted since 1662. Section 2 of 7 & 8 Geo. IV, cap. 43 directs : "That . . . it shall be lawful for the Lord Lieutenant with the assent of the Privy Council . . . to divide old parishes or to separate any parish or part of a parish heretofore united . . . and to unite parishes . . . and to erect such divided or united parishes or parts of parishes into new parishes with all parochial rights." By section xxii proceedings were to be enrolled in the Rolls Office of High Court of Chancery. . . .

18 Index to Church Papers, P.R.O., 1A, 52, 147; see also Liber Munerum, vol. II, part VII, pp. 269-70.

1810 by the Registrar of the Consistory of Ferns, Mr. T. Bridson; there is also available in this connection Canon Leslie's "*Ferns Clergy and Parishes*."

A feature of the barony descriptions of the present text, which should prove helpful in the study of the old topography of the county, is the specification of the distances in "large" miles, presumably Irish, between the places forming the boundaries. Usually the description begins by stating the distance from the castle of Wexford of the nearest part of the relative barony. This feature also characterises the parish boundaries of southern baronies; in Bantry there is the added information of the extent of the circuits of the barony and its parishes. While the northern baronies of Ballaghkeen and Scarawalsh are disappointing in this connection, the description of Gorey provides linear particulars. Here, for example, it is recorded that the "Great Hill Thorhill being both high and rocky" is within half a mile of the "great sea."¹⁴

An unusual and, at first sight, mysterious boundary location occurs in the Bargy barony and parish descriptions; "The river . . . leading northward and dividing the lands of Rosgarland . . . and the lands of Colebrooke in the *peere* of Kilkevan . . ." (p. 125), Parishes likewise are stated to be located within a particular peere; Balleconnick parish (p. 138) "is commonly reputed part of the peere of Kilmanan." The word is occasionally rendered *peare*.

According to the description of Forth barony (p. xx) that region was divided into "twelve Peeres six whereof (nearest the sea) are commonly distinguished and called by the name of the Six Lower Peeres, the other six toward the mountaine are called the Upper Peeres . . . some of which Peeres consists of three parishes, some two or one."

What was signified may be inferred by analogy from the description of Bantry (p. 199): "This barony was by ancient custom divided into six divisions or quarters containing in all 89 plowlands . . . In each quarter whereof are several parishes and part of other parishes."

Vocabularies of the well-known dialect peculiar to Bargy and Forth have not proved helpful,¹⁶, and if anything one of the chorographic accounts of the latter barony written for Sir William Petty in 1684 by Robert Leigh, of Rosegarland, increases rather than clarifies the problem.¹⁶ Here the word used is "*Peece*": "The barony of Shilburne is devided into quarters or peeces (as they are termed in that country), and is the same thing with Hundreds in England, viz., the Peece of Dunbrody, the Peece of the Hooke, the Peece of Sleuculter and the Peece of Tintern."

The Civil Survey rendering of the word *peere* is of frequent repetition and further it has the already noted alternative spelling *peare*. After the word *peeces* in the foregoing quotation there is the remark in parenthesis "as they are termed in that country"

xviii

¹⁴ See p. 174 of *Knight's Fees* in co. Wexford where this is identified as Tarahill by Dr. Brooks. There are two townlands of Tarahill, one in the par. of Kiltennell, and the other in that of Kilcavan both in the barony of Ballaghkeen. The "Barony of Torkill with the town of Arklow" pertaineth to the King: See Presentments of Juries, 1538, Co. Wexford, *Journal* R. S. A. I., vol. x, p. 40 (Annuary 1868–9).

of Balagniceen. The Barony of Forkill with the town of Arklow pertainent to the King : See Presentments of Juries, 1538, Co. Wexford, Journal R. S. A. I., vol. x, p. 40 (Annuary 1868–9).
 ¹⁵ Glossary of the old dialect of the English colony in the baronies of Forth and Bargy by Jacob Poole : ed. Wm. Barnes : London, Smith, 1867. This vol. includes a relative contribution by Dr. Russell, Pres. of St. Patrick's College, Maynooth. There is also a vocabulary printed in the Dublin Society vol. for Wexford.
 ¹⁶ Journal R. S. A. I., vol. V. (consec.) p. 454.

thus emphasising an unusual description. This could scarcely apply to the common word then in use meaning piece. The explanation may be that in the transcription of Leigh's text the letter r was misread as c or alternatively that the transcriber being naturally puzzled assumed from the context that "peece" was intended.

Regarding the Forth dialect Colonel Solomon Richards who also wrote an account of this region for Petty said "Whoever hath read old Chaucer . . . will better understand the Barony of Forth dialect than either an English or Irishman that never read him though otherwise a good linguist." 17

Apart from such specifications of internal baronial divisions the Civil Survey regional delineations rarely depart from the routine naming of boundary points. An exception, however, may be noted in the description of the "Great Island," now a peninsula, in the parish of Kilmokea, Shelburne barony (p. 167) :

"At the east point of the said island meets those three incomparable sisters commonly called the three famous rivers of Barrow, Nore and Syure whose lovely embracements make the harbour deep and spacious safe for navigation which plentifully enricheth the several parts of this nation by traffic and commerce with shipping both foreign and domestic"

This island had various names including at an early period that of Insula Hervei (Hervey's Island) and is thus said to have commemorated Hervey de Montmorency, who had accompanied his uncle, Strongbow, to Ireland.¹⁸

Not to be confused with the foregoing is another "Great Island," returned within the parish of Ardkeavan (Ardcavan) in the barony of Shelmaliere (p. 113). There is here at Sir Thomas Esmonde's proprietorship of this island and other lands, the interesting textual note : " This made choice of for General Moncke."

No reference, it may be added, to the Saltee islands, south of Bargy, has been found in the Survey.

Likewise in describing parish boundaries, also rich in place-names, the surveyors occasionally permitted themselves a little diversion to note an historical event or to attempt a fanciful etymological explanation as at Fethard, Shelburne barony (p. 172):

"The Cunny Borrough Land [of Fethard] extends due south a myle to a small pill or inlett of the sea which ebbs and floweth halfe a mile above the Towne of ffethard, on the other side of the same Inlett the land extends half a mile farther south to a peece of High Ground commonly called Bagg and Bunn, Remarkable for the ruins of the fortifications of the first English Conquerors of this nation yett remaining there . . . thence due north a large halfe mile to ye Brooke of Clonlard . . . from the said Brooke the land extends due east a quarter of a mile to another Brooke at a floard commonly called Pull-for a name retained (as is credibly spoken) since the first English Conquerors landed who marching that way cried Pull-for meaning Pull forward for victory from the said Pull-for the land of Dungulph extends itself to the Castle of Dungulpe . . . "10

The agricultural economy of the county, the crops grown and descriptions of the soil are outstanding features of the Wexford Civil Survey. Exclusive of the barony of Forth, some 64 mills are returned within the rural regions; of these 10 belonged to Bargy.

¹⁷ Jrnl. R.S.A.I. vol. VII, p. 86. ¹⁸ Hore: *History of Wexford*, vol. II, p. 197. There are numerous references to the "Great Island" in *Cal. Ormond Deeds*, ed. Curtis, vols. IV and V.

¹⁹ Hore, vol. IV, p. 336, quotes this description taken from the Down Survey, adding a note that "Pillford" was evidently the place referred to. In the same vol. (p. 429) Hore prints a contribution from Goddard H. Orpen : "Baginbun Head is a rock-bound promontory . . A persistent tradition has linked its name with the landing in Ireland of Robert FitzStephen . . . We know however . . . that FitzStephen landed on Bannow Island and Strongbow at or near Passage in Co. Waterford . . ."

The crops grown, or suitable to be grown, are specified in respect of almost every group of lands forming the respective estates within five baronies. Wheat, rye, barley and oats are of frequent repetition. Where the soil was good for all sorts of corn, as well as pasture, the fact is pointed out. "Good pasture" and "indifferent good pasture" are so distinguished. Land in Shelburne barony (p. 171) was reported good for "black corn, barley, and some wheat, but very barren of grass and hard pasture for cattle."

Throughout the barony of Bantry these notes are given at the end of the parish returns and are of a summary nature. Thus at Rossdroit (p. 218) there is this description: "The soyle is barren and yields no corn without improvement being covered over with heath and firs, but it is adorned with goodly woods for main timber fit for building and for pipe staves, hogghead and barrell staves."

It is regretted that such particulars are wanting in respect of Bargy, the barony with the most mills.

The position which tillage then occupied in the economy of the county is further illustrated by the high proportion of land returned as "Arable." Among the northern baronies that of Scarawalsh is pre-emiment in this connection; Ballaghkeen would appear to come next. Abstracting the detailed figures for this barony, though they are merely estimated acreages, it was found that of the total grouped as "Arable and Pasture" 86% represented the former.

Taken in conjunction with the other features noticed above, and of the further particulars of churches, abbeys, castles, mills and stone-houses, the text thus presents an intimate view of one territorial unit of the country, and of the life of its people, in mid-seventeenth century Ireland.

While the text for the barony of Forth is wanting it is hoped that the publication of this volume will occasion diligent search, particularly in private libraries, leading to its recovery. Meanwhile the happy circumstance of the boundary description of the barony having been copied into the Annesley collection of Books of Survey and Distribution from the Civil Survey, permits of its reproduction here.²⁰ This may also help in the identification of the missing text:

THE BARONY OF FORTH

"The said Barony of Forth in the County of Wexford is scittuated South from the Castle of Wexford bounded on the South East wth. the sea; about the middle of the said Barrony there runs up an inlet of water to a foard called Asaly which upon a straight Lyne is four miles from the said Castle; from the said Foard there runs an Isthmus or Necke of Land East about four miles further ; at the poynt of wch. land there is a Forte called by the name of Roslare which secures the Harbour of Wexford; and from the said Forte the land falls of South East about four miles to a poynt called Greene Oare ; which is much taken away with the sea, being bounded wth Clavey ground, from the said poynt it go [es] Southwest four miles to a poynt of land called Castletowne alias Molliordockes bounded wth. a ledge of rocks which is the farthes part of the land of that Barony, Westward (and the nearest to Wales of any land in Ireland) which point is in a straight lyne from the Castle of Wexford, about tenn miles and from thence it takes its extent by the sea three miles due west, to the lands of Ballyhally in the barony of Bargie and there is devided by a great Lough called Loghsale which Lough extends itself from Ballyhally to the Castle of Lingstowne about two miles eastward; and from the Castle of Lingstowne there runs a small brooke direct North which hath its beginning at the bogg of Randolstowne and soe runs

²⁰ 1 am indebted to Mr. Breandán MacGiolla Choille for the transcription from the microfilm at the National Library.

to the bridge of Bargie which brooke divides the two baronies of Forth and Bargie. Thence from the aforesaid Castle of the Bridge of Bargie (and little streame thereby) the limitts of the aforesaid Barony pointeth up to the topp of the mountaine called the mountaine of Foarth, Northward, leaving on the east the castle of Fardistowne and the Castle of Newcastle (in Bargie) on the west ; which said Barony of Bargie hath meared all along from the sea side to the aforesaid mountaine (being about eight miles) whence allsoe the bounds of this Barony come downe from the Top of the mountaine to Newbawne, including the lands of that towne, thence to Little Clonard and soe to Newtowne, thence to the windmill and Knocks of the Comons of Wexford, and runs downe to Peters Gate being the walles of Wexford, meared from the said mountaine with the barony of Shillmaliere, and Comons of Wexford on the Northside. This barony is divided into twelve Peeres six whereof (nearest the sea) are comonly distinguished and called by the name of the six Lower Peeres, the other six toward the mountain are called the Upper Peeres, the names of the first menconed Peeres are Carne-Island, Killraine, Kilscorran, Roslare and Tacumshan. The six last are Ballymore, Maglasse, Ballybrennan, Rathmacknee, Drynagh and Rahaspeck. Some of wch Peeres consists of three parishes, some two or one. The number of Parishes in the said Barony are two and twenty all which you will find particularly and distinctly sett downe by their names as followeth (vizt) " . . .

In conjunction with this description there is also happily available the outstanding account of the barony, written about 1680 for Sir William Petty. Under the editorship of Herbert F. Hore it was printed in the Journal of the Kilkenny and South-East Ireland Archaeological Society for the year 1862-3 (pp. 53-84).21 It is entitled : "A briefe description of the Barony of Fort, in the county of Wexford, together with a relation of the disposition and some peculiar customs of the ancient and present native inhabitants thereof." From internal evidence it has been conjectured that it was it written by a member of the well-known Wexford family of Synnott. Extending to some thirty printed pages this Description furnishes inter alia an account of the natural features of the barony, of freeholders specified by name, and a "Catalogue" of churches and religious houses many of which had been demolished. The barony is stated to have have been very populous, to have contained numerous villages of narrow extent and farms few of which exceeded 200 acres. Describing the people as "very laborious and industrious " particularly as regards their agricultural employments, the whole barony "viewed in time of harvest represents a well-cultivated garden with diversified plotts." The religious character of the people is exemplified and their abstemious habits thus chronicled : "They never eate flesh on Fridays or Saturdays, few use eggs, butter or milk on Fridays [and] abstained always from flesh on Wednesday."

The habitations of the gentry and "plebians" are likewise described, the mansion houses of the former numbering 30: "Theyre houses built with stone-walls sclated; having spacious halls . . . all howses at present having chimneys." Of the dwellings of the people "theyre habitations compleatelie built with mudwalls soe firme and high as they frequently raise lofts thereon . . ."

A quotation from this unknown author may also be given summarising, it would seem, what one would expect to find in detail if the Civil Survey for the barony of Forth were forthcoming.

"The said barony in longitude extends from the north-west part of the Commons of Wexford, inclusive, unto the extremest point of Carne, Kemp's Cross about ten miles. Its breadth, dilated from the west side of the mountain of Fort, six miles, comprehending

²¹ Vol. VII (consec. series) R. S. A. I.

by ancient computation 20,000 acres of arable land, naturally not fertile, but by the sollicitously ingenious industry and indefatigable labour of the inhabitants soe improved and reduced to that fecundious perfection, that it abounds with all sorts of excellent Bread-corne and Graine, Gardens, orchards, fruits, Sweet Hearbs, Meadows, pasture for all sorts of cattle (wherewithall its plentifully furnished) not much infferiour, if not equivalent to the best in Ireland, though not generally soe great in body or stature . . ."

One cannot leave this interesting Description without noting the references (p. 75) to the good relations existing between the people of different religious persuasions in the barony prior to 1641, a happy circumstance which the author maintains continued during the commotions which followed. In this retrospective mood he recalls (p. 72) another matter pertinent to the Civil Survey text—the Commonwealth's Transplantation project: "None of the Cominalty or plebian natives of that Barony was transplanted or banished . . . only such as were signally known and accused to have persevered in their loyalty in bearing arms for his Majesty of England . . . Some gentry of that barony preferred exile before transplantation into Connaught confiding divine benignity would restore his sacred Majesty Charles 2 and settle him in his throne . . ."

Finally, in regard to this barony, students may be reminded of the researches of Mr. Philip H. Hore published in the *Journal of the Ui Ceinnsealaigh Historical Society— The Past* (Nos. 1-4). Mr. Hore's entries begin with the year 1173, some being derived from sources which were in the Public Record Office prior to 1922 and are no longer extant. The Annuary for 1868-9 of *The Journal of the Kilkenny Archaeological Society* should also be consulted.²²

The text provides the genealogist with a wide range of names, those of native Irish proprietors characterising the three northern and north-eastern baronies of Gorey, Ballaghkeen and Scarawalsh; the expert will distinguish the Welsh-Flemish among the Normans and "New English" in the south of the county. Many Irish names in the first category represent descendants or assignees of the grantees under the Plantation by James I in 1611. Publication of the Civil Survey now permits convenient collation with the *Calendar* of Patent Rolls for that reign under different heads. Instances examined in one connection showed agreement in the grantees' surnames, lands and acreages.

Within the baronies of Bantry, Scarawalsh and Gorey some twelve Cavanaghs are returned as proprietors. This name furnishes a link with the erstwhile most powerful family in Leinster, and one of the most powerful in Ireland. Its former possessions may indeed also be said to be recalled by other textual names representing the succession to Cavanagh territories confiscated in national and local upheavals in the 16th century—Masterson, Wallop, Mountgarrett:

"The Kavanagh families descended from Donnell Reagh, namely those of Enniscorthy, Ferns and the sept of Morogh, lost their property and status by Tyrone's war. Art Buoy the younger of Ferns was slain by Heron in 1549, and Walter Galde of this family, who for a long time was the terror of Wexford, was executed in 1581. The last chief of this line, Donogh McCahir, was in rebellion in 1599. The property of this family with that of Slioght Murogh was planted in the reign of James I. The line of Enniscorthy held somewhat longer. Donnell Spaniagh was the head of this family."²⁸

22 Vol. IX (consec. series) R. S. A. I.

²³ "Fall of the Clan Kavanagh," by Rev. J. Hughes, Journal R. S. A., vol. XII, p. 301.

Two Cavanagh entries in the Civil Survey may be noted, both appearing at p. 214, parish of St. Mullins, barony of Bantry. Here "Morgan Cavanagh, Irish Papist" is returned as the proprietor of "Ballileigh " estimated to contain 500 acres. It is stated that these lands were held in the year 1640 as " the inheritance of Dowling Mac Morrogh Cavenagh." It would appear from a "Genealogical Table of the Clan Kavanagh "24 that this Morgan Kavanagh was descended from "Dermot Lavderg" a son of Gerald Cavanagh, Lord of Ferns (ob. 1431) who had divided his lands between his three sons ; this Gerald is shown to have been a brother of Donnell More Kavanagh, King of Leinster.

The second entry is in respect of "Bryan Cavanagh a Protestant" of Borris, Carlow county, whose lands of "Ballinecooligh" are estimated at 490 acres. The genealogical table quoted shows that this proprietor was descended from Cahir Mac Art Cavanagh, created Baron of Ballyane by patent dated 8th February 1553.25 In this patent Cahir Mac Art is recognised as chief of his sept and of all the inhabitants of the countries of "McAmore, Edward Duffe, Fedorghe" and the Duffry.

The fate of the remnant of the possessions of this ancient and historic line belongs rather to a discussion of the Wexford Book of Survey and Distribution : some were confiscated, others were not.

Collation of the Civil Survey with the Calendar of Patent Rolls (James I) is useful in another connection-the determination of the changes in the names of proprietors during the intervening period. The absence of the name MacDamore [Mac David More] 26 in the present text is a case in point. Though some six persons of this name appear in the Calendar as receiving grants from the Crown (1612-20), the Civil Survey shows that the lands so granted were in other hands in 1641. This circumstance appears to confirm the representations made in an undated petition to the English Privy Council by Redmond McDamore on behalf of himself and of the gentlemen and freeholders of McDamore's country which was in the barony of Ballaghkeen. 27

The petition may be briefly summarised. Having reassured themselves of regrants, the petitioners surrendered their lands in 1600 under the Defective Titles Commission; through the action of undertakers who had obtained grants of their lands a commission had been appointed to investigate the King's ancient title derived from Viscount Beaumont ; that it was not until the jury was conveyed to Dublin where its membership was increased, and where it was censured in the Star Chamber that the "long slept title " was found. The petition concludes

"that Sir E. Fisher obtained an injunction to dispossess the petitioners of their lands which they and their ancestors held by descent time out of mind, which was executed in March last in most rigorous manner by soldiers with force and arms, to the great amazement and utter ruin of the petitioners, their wives and families being many thousand souls. They held by descent and not by tanistry. They ask for a grant of their lands as surrendered."

It should be explained that Sir Edward Fisher had obtained a grant in the MacDamore country of 2,000 acres in 1611; this was surrendered and a new grant issued later.28

Hore makes the following comment :29

28 Cal. Pat. Rolls, Jas. 1.

²⁴ Op. cit.

 ²⁵ Morrin's Calendar of Patent or Close Rolls, p. 308.
 ²⁶ For this expansion, see Chichester Letter Book, ed. R. Dudley Edwards, printed in An. Hib. No. 8, p 37 and Cal. I. S. P. 1611-14, p. 234. ²⁷ Printed by Hore in the 6th vol. of History of Wexford, pp. 463-4.

²⁹ Op. cit. p. 464.

"We cannot find any reply to, or compliance with the requests of this petition. It will be noticed the petitioners claim to hold by descent. Sir George Carew, Governor of Munster towards the close of Queen Elizabeth's reign asserts that the MacDamores and MacVaddocks of the county Wexford were of English descent, but according to the Book of Leinster these two families are descended from Murchadh na nGall (Dermod of the English), that is, Diarmaid Mac Murchadha, or MacMurrough, King of Leinster... The names of MacDamore and MacVaddock are at present [1911] unknown in the country of Wexford, the former being disguised under the anglicised form of Davis, and the latter under that of Maddock."

Bearing on the date of the above petition it is observed that the Lord Deputy Chichester who visited Wexford in the summer of 1612, at the King's request, refers in a letter addressed to Sir Humphry May, dated 13 September, 1613, to complaints that were being made against him " for the dispossessing and pityful usage of 60,000 souls supposed to be turned out of their ancient dwellings and freehoulds, and forced to lye upon the ground." 30

No doubt there were many protests received, but this report of the Lord Deputy to the Chief Groom of the King's privy chamber savours much of the substance of Redmond McDamore's petition and so far helps to establish its approximate date.

The grants to the McDamores in the Calendar of Patent Rolls³¹ relatively of lands of small extent, can scarcely be regarded as a consequence of the above petition, if this was presented circa 1612. Attention may, however, be called to the names of the proprietors returned by the Civil Survey in respect of lands passing under one of these grants. First the name of the grantee under letters patent of 30 March 1618, passing certain lands " in McDamore's country " : Gerald McEdmond McDamore, gentleman. 32 At p. 38 of the Civil Survey, parish of Ardmaine, barony of Ballaghkeen, the proprietor of part of the lands³³ so granted is stated to be Oliver McGerrott Redmond. It is for genealogists to confirm or otherwise whether this proprietor represented a son of the patentee and a grandson of Redmond McDamore of the petition. Other lands in the same patent, and located in the same parish and barony are returned by the Civil Survey in the possession of John Redmond.34

Hore doubtless had evidence to support his statement that the McDamore name had been disguised under that of Davis in his time.

As regards the other family of McVaddock (McVadick) referred to by Hore, its possessions, as at the year 1641, are returned by the present text under "Wadocke," in the Barony of Gorey, reference to their possessions being given in the index at the end of the barony under the name "Vadick." The name McVadock occurs in The Description of Ireland, 1598, where the editor, Father Edmond Hogan, has a note (p, 63) to the effect that the person of this name referred to in his text as one of the "Principall Gentlemen" of the county Wexford was descended from Murchadh a brother of Dermot McMurrogh; he gives, at the same time, a similar descent for McDamore, also in the category of county gentlemen.

One final instance in connection with this name may be noted. By patent³⁵ of 6 July

²¹ The grants to the MacDamores will be found on pages 362, 390 and 428 of the *Calendar*. ³² The lands granted to him were: Ballynecurmore, Ballynecurbegg, Ballybrackan, Glancregan, and Glanbarren " and his dwelling house "-30 Mar. 16th year Jas. I.

³⁰ Chichester Letter-Book, op. cit. p. 128.

 ³³ Ballinecurry.
 ³⁴ Glanbarren, Askengarren, Ballirvangan, and Monyfarny.
 ³⁵ Cal. Pat. Rolls, Jas. I, p. 390.

1612 a third share in the lands of Ballygarrett, Ballyowen and Ballinecoole in the territory of Kilcheele was granted to each of the following persons: (1) Tirlagh boy McEva McVadick, (2) Morish McGerald McVadock and Donogh McGerald McVadick and (3) Owen McDonnell Roe McVadick—their total shares amounting to 395 acres

At p. 6 of this volume the foregoing lands are returned within the parish of Killinhugh, barony of Gorey in the joint ownership of Tibbott Wadocke, Morish Wadocke and Owen McDonnell Cavanagh, the acreage given being similar to that quoted above. It is not perhaps unreasonable to assume that the last-named had succeeded to the share of Owen McDonnell Roe McVadick and that in this instance the latter name had become merged in that of Cavanagh.

Other Irish names surviving in the Civil Survey proprietorial classification are "Morchoe" of which there are some ten in Ballaghkeen and Gorey, twelve "O'Breines" in Scarawalsh and *inter alios* "Kinshelaghs" Doyles, Dorans and O Dorans, this last recalling hereditary brehons of Leinster. The textual indexes of both 'Irish Papists" and "English Protestants" for Gorey barony should be consulted in regard to the latter names.

* * >

Though the separate return of Church lands is not available some textual annotations may be helpful. They consist of references such as "Entered in ye Booke of Bishops Land" or "*Vide in libro episcopali*." These appear either in the column reserved for proprietors' names or in the matter descriptive of denominations or townlands.³⁶ A partial clue is therefore provided as to the position as at the year 1641. Two references are in respect of Church lands in Ferns parish. The first is to a group of lands returned in the tabular sections on p. 266 as containing 600 acres and shown to be in the proprietorship of Edward Masterson, "Irish Papist"; of these lands it is stated that they were anciently Bishop's land and reputed to be a parish in themselves; there is the further revealing note that these lands were estimated to contain at least 2,000 acres; this suggests that the first acreage quoted had been derived from a Crown grant. It will be observed that the boundary description was interrupted by these observations and was continued on the next textual page.

The second comes at the end of the foregoing descriptive matter on p. 267, where for particulars of "The Lowertowne of Ferns and the lands threunto belonging, vizt. Kilborow Kilthomas and Bolinasboge . . ." reference is directed to the Book of Bishop's land.

In his final volume (pp. 283-6) Hore prints from the Wexford Book of Survey and Distribution details of lands belonging to the Bishopric of Ferns and Leighlin and of the glebes attached to the different parishes. This compilation represents the position after the Restoration when the Lord Bishop Boyle, according to Hore, secured "a liberal grant of lands out of the estates of the Roman Catholic gentry." In this connection should be recalled the provisions of the Acts of Settlement and Explanation directing that (I) the lands and revenues of which ecclesiastical persons had been deprived "through the fury and violence of the late times" should be forthwith restored, and (2) that such augmentations should be made to ecclesiastical persons out of such lands as were formerly held or reputed to be held in fee farm of any bishop

36 See pages 85, 86, 114, 266-7.

under rent or other duty or service. 37

Erck^{ss} furnishes a concise account of the ancient See lands and of their alienation specifying numerous fee-farm grants made between 1540 and 1588. Hore quotes Bishop Ram's return to the Regal Visitation of 1615 showing that the revenues had fallen from £500 per annum to £66.6.8 at the time of his advancement in 1605; the reasons given by Bishop Ram at a Visitation of 1622 are also printed by Hore in his final volume (p. 257) : that all the manor lands had been alienated either in fee or by long leases by several of his predecessors, notably Alexander and John Devereux; that chief rents had been diminished and that 16 plowlands in Monebat and Rathanan had been utterly lost to the See. He had recovered the manor of Fethard and also the townland of Hivington [? Havenstown] by law which Hugh Allen had leased to Edward Devereux.

The position at the date of the Civil Survey is indicated by another source.

Church lands with other forfeited lands, were directed to be admeasured by the Commonwealth government, and Petty's return is printed in Larcom's History of the Down Survey (p. 139). Here the acreage of church lands in each barony of the county as admeasured by him in 1656, is specified, the total thereof being 6,763 plantation acres. Save for glebes, there were no Church lands admeasured in Gorey, Bantry or Shelburne baronies. The names of the lands surveyed in the remaining regions are here given³⁰ except for the barony of Forth; the Church lands of this barony are specified in the course of Appendix A. (p. 299-307).

In the augmentation grant made in 1667 to the Lord Bishop of Ferns of lands representing 4.814 statute acres it is observed that the first places specified—Sledagh and Polmanagh-were lands which had been alienated from the See of Ferns by fee farm lease in 1548.40 Doubtless evidence was forthcoming as to the alienations of other lands included in the Lord Bishop's grant ; to facilitate collation with the Civil Survey and to aid in the determination of ancient See lands an abstract of the augmentation grant is given here.41

Students of Wexford history will ever be indebted to Herbert F. Hore and to his son Philip for their monumental work, and to the latter particularly for having made available, in six volumes, the results of many years of arduous research. These may be said to constitute regional surveys preparatory to a general history of the county, which regrettably failed to materialise notwithstanding the author's intentions. In

xxvi

³⁷ 14 & 15 Chas. II, ch. 2 and 17 & 18 Chts. II, Ch. 2, sec. 25.

 ³⁸ Ecclesiastical Register, pp 123-4, Dublin, 1827.
 ³⁹ From Down Survey and Wexford Book of S. & D.—Castlebridge and the two Polereganes (par. of Ardcavan), Ardnagh and Littlecovlecull (par. Tamon), Ballingley and Coolegrenon (par. Ballingly), barony of Shelmaliere;—Havenstowne, New Castle and Gainstowne (par. of Kilmenan), barony of Bargy:—Ballineviden, Ballinetegert, Ballevoulin, Balligurtin (par. of Kilmockrish), Doncloque and Reamore (par. of Killacoomy), Ballenemony, Ballehery, Raghemisky, Garryglasse, Kilvemanagh (par. of Kilnemanagh), Clonmovvogh Ballagh—Clooverballaghlagg, (par. Monemoling), barony of Ballaghkeen :—Lower Ferns, Killvoroe, Kill Thomas and Ballonasloy, (par. of Ferns), barony of Scarawalsh.

 ⁴⁰ Erck, op. cit. p. 123.
 ⁴¹ Grant to Richard Lord Bishop of Fernes dated 22 Jan. 1667: Sledagh or Shedagh— Polmanagh— Tomhagar (part)—Tallakauna — Crosse — Hookfield a member of Killioan — Redmonds-Parke, barony of Bargy. Grange in the parish of Shartmon—Ballygillan — Churchtowne (part) — eight tenement house-steads in St. Peter's parish, Rathtown—Crosse land Cloghest—Cross land of Ballymuphan—John Devereux's part of Kingstowne — Crosse Linchestowne — Maglass — Clone — Hardigagan — Killiloge — Great Clonard Little Clonard, barony of Forth. Molinouty or Mollmoutry — Newtowne — Slevey — Coolraghin and Ashes-towne—Knocktarton, barony of Shelmaliere. Ballyfernoge — barony of Shelburne. Cregan—barony of Bantry. 15th Report Ir. Rec. Com.

xxvii

catalogue of which is printed as Appendix B. (p. 315) to this volume. Of the period contemporaneous with the Civil Survey many documents are printed in the first, fourth and fifth volumes; these were transcribed prior to 1922 in the old Public Record Office, Dublin, and are now the one likely available source for the subjects to which they relate. As an alternative to the Civil Survey for the town of Wexford attention is directed to a "Booke of Valuation," *circa* 1663-4, printed in the fifth volume, pp. 338-54. This gives an account of each house in the town, its length and breadth, and parochial location with the names of the proprietors in 1641; the names of the existing tenants—Wexford had been reserved to the State by the Act of 26 September 1653—whom Hore says were mostly Cromwellians, and the letting value. A similar "Valuation" it may be added, of the town of Fethard is printed in the fourth volume pp. 333-4.⁴²

Scattered through his volumes, related to particular localities, Hore prints very many documents of the Commonwealth period—orders, petitions and so forth. Amplification here of Dunlops *Calendar of Documents* may be noted. For example on pp. 508–9 of Hore's sixth volume an Order dated 31 December 1656 a dressed to the High Sheriffs of Leinster directing that returns be made of transplantable persons, who had remained untransplanted, is given in full. No returns in this connection had been received from several counties including Wexford ; the particulars required were to be furnished in accordance with the method of the "printed form " then sent. What was projected is here indicated by particulars being called for in respect of the "wives, children, or next heirs" of those who had already transplanted and who had not removed themselves.

In the same volume (pp. 502-6) three lists of transplantable persons are printed. In the first which includes a column headed "Date of Inquisition, 1653." the substance of each transplanter in either stock or tillage is given, together with the number of persons by whom the transplanter was to be accompanied. The stock of "Joane Sutton" of "Ballycarrocke" [Ballykeeroge in Shelburne], who would be accompanied to Connacht by 225 persons, is of interest : 240 acres of winter corn, 400 acres of summer corn, 218 cows, 80 garrans (ploughing horses), 200 sheep and 100 goats.

Collation with the Civil Survey (p. 186) shows that William Sutton, "Irish Papist" was the owner in 1641 of Ballykerogemore on which stood "A large castle."

There can be but few types of Anglo-Irish documents emanating from official sources and of importance for the study of local history of which there are not specimens in Hore. "Like its predecessors," states the author in his introduction to the fifth volume, "this work is based on a series of chronicles extracted from the Rolls and the State Papers principally." From the thirteenth century onwards, Memoranda Rolls, Plea Rolls, Exchequer Rolls, Ministers' Accounts and other sources are generously abstracted and translated. South Wexford, notably the barony of Shelburne, is the terrain of the first three volumes. In his introduction to the fourth Mr. Hore states : "This volume completes the history of the barony of Shelburne, the richest (although

⁴² Similar "Valuations" of Cork and Waterford cities were published in the sixth volume of the present series; these were made in pursuance of the Act 14 & 15 Chas. II, sec. IX, which directed the satisfaction of arrears of pay due to soldiers in the service of Chas. I before June 1649 out of *inter alia* all houses and tenements in walled towns not already set out to adventurers.

xxviii

the smallest of all the baronies in Wexford) in the ruins of Abbeys, Castles, etc., comprising the monasteries of Dunbrody and Tintern, two preceptories of religious knights, the extinct boroughs of Clonmines and Fethard and the important Fort of Duncannon . . . It is doubtful if another district of equal area in broad Ireland is haunted by so many ancient memories and associations . . ."

In the final volume in which it was announced that the publication of a general history of the county had been abandoned, Mr. Hore observes with regard to the northern territory of Gorey: "Nothing to record from 1296 until the district was created a barony in 3 James I." and again: "The history of the north of the county is also as nearly as possible a history of the Clan Kavanagh and in a minor degree that of the Clan O'Byrne." In this final volume (p. 466–7) the author further observes that many names of townlands on the Patent Rolls of James I "cannot now be identified with their present names." The Civil Survey which Mr. Hore would have found helpful was at the period of his compilation in the Quit Rent Office, and though he was aware that such a Survey had been made—having utilised the copies in the British Museum—the text formerly at Headfort, Kells, was apparently not examined by him.

For the identification of many Wexford place-names in feudal documents, students are indebted to Dr. Eric St. John Brooks' *Knights' Fees in Counties Wexford, Carlow* and Kilkenny (13th-15th Century).⁴³ The documents on which this Commentary is based derive from the circumstances of the partition of Leinster in 1247 among the daughters of Earl William Marshall whose sons had all successively died without issue. Each parcener or her representative received a separate County Palatine as the purparty or partitioned share, with all the liberties and prerogatives formerly enjoyed by Strongbow and the Earl Marshal in the entire seigniory of Leinster. Wexford, then a lordship, was duly allocated and remained a County Palatine until the Statute of Absentees 28 Henry VIII.

The successive feodaries, transcribed by Dr. Brooks, contain the names of the military tenants, the extent or number of their fees and place-names. These latter he for the most part identifies and discusses the feudal descents. The preliminary particulars of the feodaries are accompanied by the modern names of the places concerned, with their parochial and baronial location; this is at once a guide to the area under identification.

Here emerge in their feudal relationship very many names which will be found to have survived in a proprietorial classification in the Civil Survey returns of four hundred years later—Barry, Keating, Wadding, Devereux, Synnott, Hay and a host of others

Knights' fees are identified by Dr. Brooks in each of the eight baronies of the county. The names of former Wexford baronies and territories appear rendered phonetically in the language of the day : Keir, Shyrmall, Duffr. "The limits of the Barony of Keir" states Dr. Brooks (pp. 43-4) "may be deduced from the first charter (1231-4) of Taghmon . . . its extent can be indicated roughly as including the parishes of Ross-droit, Clonmore, Ballyhoge, Killurin, Whitechurchglynn, Ardcanrisk, Kilbrideglynn and perhaps Doonooney . . ." These parishes will be found within the Civil Survey baronies of Bantry and Shelmaliere. The Fees identified are of the years 1247, 1307, 1324 and 1425.

What Dr. Brooks has thus achieved for the feudal history of Wexford is a desideratum

⁴³ Ir MSS. Comm. 1950.

for later documents of record, notably the Patent Rolls of James I. Hore's observations have already been quoted in this connection as to the difficulty of the identification of places. Wexford lands, the subject of grants during this reign, are usually described as residing within a particular native territory or district which may have expanded or contracted during preceding centuries. Names of "countries" frequently appearing include MacDamore, Kinselagh, Murrowes, Duffrey, Bracknagh, Kilhobuck, Kilcheele, Rahins and so on. The patents of course also specify the names of the individual lands and their acreages. It is hoped that the publication of the Civil Survey will stimulate the parochial and baronial identification of these localities whose bounds were apparently very well known in the 17th century.

A desirable undertaking for Wexford, as well indeed as for other counties is the superimposition and reproduction of the Down Survey on the six-inch Ordnance Survey maps. A distinguished lead has already been given in this connection by the great Irish scholar John O'Donovan, who superimposed the Down Survey of 1656-7 for Antrim and Derry on the Ordnance Survey six-inch sheets for these counties. By this process the revolution which has taken place in the rendering of place-names, the changes effected in parish and barony boundaries or by the creation of new parishes, the reemergence of old parishes united from time immemorial are brought to light, it may be said, at a glance. Supplementing and vastly expanding O'Donovan's achievement is the collection of Quit Rent Office maps at present located in the Public Record Office, Dublin. For official purposes most if not all of the denominations of land the subject of the Down Survey-comprehending most Irish counties-were superimposed on six-inch maps. This exceptional cartographical undertaking executed at the hands of qualified draughtsmen and representing the labour of many years was largely based on all that had survived, prior to 1922, of the original Down Survey, now no more. This means in effect that, with certain qualifications, the main work of superimposition has been done and it is gratifying to learn that the Irish Manuscripts Commission has under consideration a proposal to make it available for the purposes of local history.

An instance of the significance of the superimposition of the Down Survey may be given. There is first to be noted the parish of Ballymagire in the barony of Bargy at p. 149 of the present volume; likewise the specification, on the same page, of the names of the townlands comprising the parish one of which is also called Ballymagire. This parish and townland name likewise appear on the Down Survey map which when superimposed on the relevant 6" Ordnance sheet shows a striking variation of place-names, Killag taking the place of the former parish name and Richfield that of the old denomination of Ballymagir. A similar instance of the disappearance of the name of a parish and of the townland from which it apparently derived its name is that of St. Imoge (p. 152).

The wide powers given by Government to the Boundary Survey authorities comprehended the transfer of townlands from one parish to another, similarly of parishes from one barony to another, and finally of parishes and townlands to counties other than those to which they had formerly belonged.⁴⁴ At an early stage in these

⁴⁴ The code of legislation begins with the Act of 1825—6 Geo. IV, cap. XCIX, continued by 6 & 7 Wm. IV, C. 84, etc. Under this legislations detached portions of baronies included or insulated in other baronies were in future to form integral parts of the baronies in which they were contained; there was a similar provision as to counties.

proceedings townlands of the baronies of Scarawalsh and Ballaghkeen were transferred to the barony of Gorey.

Thus it would seem that while the Ordnance Survey school of Gaelic scholars was reviewing local history for the purpose of establishing a standard of orthography for place-names, the Boundary Surveyors were revising the old geography of the country for the purposes of local and imperial taxation.

There is the further consideration that the recognised geographical division of the country prior to the Boundary Survey revision, in so far as it entered into contemporaneous records and documents would be misleading to investigators of later periods unfamiliar with the revisions which had taken place. For example the part parish of Arklow returned by the present text (p. 12) as within the barony of Gorey appears on the O. S. map and in the Census returns as part of the parish of Kilgorman. Descendants of emigrants from this area having only the parish name to guide them might well be baffled if they sought exclusively among the records of Wicklow for evidence of their forebears.

In the regrettable absence of Ordnance Survey memoirs the topographer and the genealogist are alike without ready guidance in these matters and to add to their difficulties revised Ordnance Survey maps issued since 1898 do not show parish boundaries nor is the parish any longer the unit of Census returns.

These are the immediate reasons for making available the old and the new geography of Ireland by the method which has been proposed and indicated above. There is the further desideratum and moreover a matter of prime importance : the reconstruction of the Down Survey itself by collation with what has survived of the original maps in different connections.

In addition to the sources for Wexford history given by Hore and Brooks and in the pages of the *Journal of the Ui Ceinnsealaigh Historical Society—The Past*, the student has now available for consultation the recent *Reports* of the Trustees of the National Library furnishing lists of manuscripts in Ireland and abroad copied by microfilm or "photostat." The carriage of many Wexford proprietors during the war begun in 1641 was the subject of inquisition after the Restoration; this is given in the well-known volume of the Irish Record Commission for Leinster. It may be noted here that by an inquisition taken at Enniscorthy on 2 June 1663

"Philip Hore late of Ballyshellane in the County of Wexford, gentleman, was possest of all the estate that Phillip Hore his father had in the said county and received the issues and profits thereof—The said Philip the younger was in actual rebellion, and had a foote company under his command; and at the beginning of the rebellion was of the age of 16 years and capabel to carry arms."

O'Hanlon's catalogue of the Ordnance Survey collection for Wexford, printed at pp. 392–97 of the *Journal of the Kilkenny Archaeological Society*, Vol. I, New Series (1856–57)⁴⁵ provides a valuable guide to many sources. He adverts, *inter alia*, to fading calligraphy: "The Extracts are from the 'Irish Calendar' (Irish and English character) referring to saints supposed or known to have had a connexion with the county of Wexford)... from Colgan's *Acta Sanctorum* (English translation with

45 Vol. IV. (consec. series) R. S. A.I.

INTRODUCTION

English comments in pencil-marks by Dr. O'Donovan, and almost obliterated)—en passant, it would be desirable . . . that some careful and competent scribe would retrace these characters in ink, as they are of much historic value . . ." O'Hanlon also notes that O'Donovan's letters written from Gorey in 1840 were illustrated by Wakeman in "eight beautiful pen-and-ink sketches of old remains." He has also listed the tracings of maps of the county Wexford contained in the second volume of Extracts :

"the first taken from Mercator's 'Atlas'; the second do; the third from Speed's 'Ancient Map' 1610; the fourth, do; the fifth Map of County Wexford from Down Survey; the sixth from the Railway Map and the seventh, a coloured hand-traced Map of the county of Wexford with the names of a few localities marked in the Irish character."

With the present volume the publication of the Civil Survey text formerly in the Quit Rent Office concludes. This series in MS. form, now in the P.R.O., consists of over eighty large folio volumes each representing a particular barony. Subdivided into provinces there are 34 volumes for Munster, 13 for Ulster and 35 for Leinster—constituting a third of the counties of Ireland. This collection has now been published in nine closely-printed quarto volumes with many appendices including supplementary texts for Muskerry barony, county Cork and for the city of Kilkenny, acknowledged at the time. It is hoped to make available at an early date, in a supplementary volume, the Civil Survey barony boundary descriptions entered in the Annesley set of Books of Survey and Distribution brought to light within recent years ; another discovery has been a copy of the text for the whole barony of Louth, co. Louth.

The invaluable help afforded to me by the late Very Rev. Professor T. Corcoran, S.J., D.Litt., will be ever a treasured memory. Father Corcoran read all my introductions up to the seventh volume, his suggestions on each occasion adding to my deep indebtedness to him. The guidance of the late Mr. James Morrissey, Deputy Keeper, P.R.O., has already been acknowledged. For reading this final introduction and for helpful suggestions the Very Rev. Professor J. Ryan, S.J., D.Litt., has earned my special thanks. To Mr. Diarmid Coffey, Assistant Deputy Keeper, P.R.O., I have also to express my gratitude for facilities afforded in many connections; likewise to the Directors and staff of both the National Library and the Ordnance Survey. For his help in proof-reading and compilation of appendices for the present volume my grateful thanks are due to Mr. Breandán Mac Giolla Choille.

From the outset, until her death, I had the devoted assistance of my late wife both at the Quit Rent Office and in my home. In the essential collation of the transcript of the text before dispatch to the printer I had her constant and valuable help as likewise in proof-reading and in all matters pertaining to the preparation of the early volumes for publication.

May the whole work be DO CHUM GLÓIRE DÉ AGUS ONÓRA NA HÉIREANN.

R. C. S.

xxxii

PART PARISHES*

Parishes				Baronies					PAGE
Adamstowns .				∫Shelmaliere					94
				Bantry					201
Arklow				∫Gorey					12
				Arklow, Co. Wicklo	W				-
Ballynaslaney				∫Ballaghkeene					65
				Shelmaliere					110
Carnagh				∫Shelburne					186
				Bantry					213
Carnoe (Carnew)				(Scarawalsh		-			262
curros (curron)				{Shillelagh, Co. Wich					_
Clonmore				(Shelmaliere					103
				{Bantry					220
Crosspatrick				Gorey					9
crosspanick	•••			Ballinacor S. and S	hillelagh	, Co. Wi	icklow		9
Ferns				(Scarawalsh					26#
rems	••	•••	••	Gorey					265 26
Inch				(C					
Incn	••	•••		Arklow, Co. Wickle	w				10
Kilcormocke (Kilcormi									
KIICOI MOCKE (KIICOI MI	(CK)	•••		{ Gorey { Ballaghkeen					25 58
Killinhue-Killinhugh	(Kilnoh	101							
Killinne-Killinnugh	(minan)	ue)		∫Gorey ∫Scarawalsh					5 264
Willowing Wilming /W									
Killuring-Kilurine (R	(inurin)			{Shelmaliere Bantry					104 221
7211-1-2									
Kilpipe	•••			{Gorey Ballinacor S., Co. V	Nicklow				8
Triterial									
Kiltrisk	••	**	••	{ Gorey { Ballaghkeen					24 41
Massan (Massan h)									
Mocoyne (Moyacomb)		•••		{Scarawalsh St. Mullins', Carlow	and Shill	lelagh. Co	 Wickle	 w	260
Manager 11									
Monemoling (Monamol	in)	••	••	{ Ballaghkeen Gorey					48 22
Denne (Denning									
Rossemenog (Rosmino	ge)	•••	••	Scarawalsh Gorey					264 17
04 7-1-2-									
St. John's	•••	•••		{Shelmaliere Bantry					101 224
CL 35.				-					
St. Margaret's	••	•••	••	{ Ballaghkeen { Shelmaliere		11			58 117
St. Mooling's (St. Mul	lin's)	••		{Bantry St. Mullin's, Carlow	••			**	214
at									
Skreine (Skreen)	••	• •	••	{ Shelmaliere Ballaghkeen	••		••	••	117 60
-						•••	••	••	
Templeshannon	••	••	••	{ Ballaghkeen { Scarawalsh	••		•••	•••	72
m · m					••	••		••	270
Toime-Toume (Toom	e)	••	**	{ Gorey Scarawalsh	••		••	• •	18
Whitechurch				(Shelburne					272 183
Winconuron				Bantry					203
			-						

* See foregoing notes p. xv-xvi.



Commission for Surveying of Lands.'

THE said Commissioners,² by virtue of the authority and trust committed unto them in and by one Act of Parliament,^a entitled, "An Act for the speedy and effectuall Satisfaction of the Adventurers for Lands in Ireland, and of the Arreares due to the Souldiery there, and of other publique Debts," do hereby authorize and appoint Henry Waddington, James Shane, Henry Greenoway, and Sebastian Brigham, Esgrs.,4 or any three or more of them, to hold and keep one or more courts of survey, for inquiring and finding out of all and every the honors, baronies, castles, mannors, messuages, lands, tenements, rents, annuities, reversions, remainders, possessions, and other hereditaments whatsoever, which at any time since the twenty-third day of October, in the year 1641, did belong unto any person or persons, whose lands upon the said 23rd day of October were, or at any time since are forfeited to the Commonwealth by vertue of an Act of Parliament, entituled, " An Act for the speedy and effectual Reducing of the Rebels in his Majestie's Kingdome of Ireland to their due Obedience to his Majestie and the Crown of England,"⁵ or by any other Act or Acts of Parliament,⁶ and likewise to inquire of and find out all such honors, baronies, castles, manors, lands, tenements, rents and hereditaments belonging unto the Crown in the year 1630, or at any time since; and also to inquire of and find out all honors, baronies, castles, mannors, lands, tenements, rents, or other hereditaments, lately belonging to any archbishop, bishop, dean, dean and chapter, or other officer, belonging to that hierarchy in Ireland, in the right of his archbishoprick, bishoprick, deanery or office aforesaid, within any of the baronies of Kilkeny, Rathconrath, Demifoore, Moyashell or Moycashell, Moygoish, Corkerry, Delvin, Ffarbill, territory of Birrawny, lands of Moydrum, within the county of Westmeath, together with all houses, edifices, timber, woods, mines, and other appurtenances belonging to all and every the premises within the county and places aforesaid; and to survey the same and make returne thereof distinctly by themselves, that is to say, fforfeited lands, with the appurtenances, by themselves; Crown lands, with the appurtenances by themselves; and lands belonging to the said hierarchy, by themselves. In the holding and keeping of which courts of survey, the said Henry Waddington, &c., or any three or more of them, are hereby authorized and required to send for such persons as they shall judge any way able to informe them concerning the premises to come before them, and examine the said persons, upon oath, for the

¹ Taken from Petty's History of the Down Survey, Edited by T. A. Larcom, pp. 382-386.

² Charles Fleetwood, Miles Corbett, John Jones.

³ 26th September, 1653.

⁴ These names agree with those set out by Hardinge Surveys in Ireland, pp. 60-61.

⁵ 17 Charles I.

^{*} The Acts are recited in the Commission of 22nd June, 1653 (Firth and Rait: Acts and Ordin. : p. 741).

XXXIV

better discovery of what they know in and about the said premises. And it is further ordered, that in making returns of the said survey the said Henry Waddington, &c., doe observe and put in execution the instructions hereunto annexed; and that before they doe act anything by vertue of this commission, they doe take the oath ensuing, viz.: "You shall faithfully promise and swear, in the presence of the great and mighty God, that you shall well and truly execute the power and trust to you committed, by vertue of this commission and instructions, according to the best of your skill and knowledge." And the said Henry Waddington and James Shane are to administer the said oath each unto other. And they, or any one or more of them, having so taken the said oath, are hereby authorized to administer the same unto the rest of the persons hereby appointed for the execution of this commission and instructions, as aforesaid.

DATED AT DUBLIN, THE 2ND OF JUNE, 1654.

Instructions to be observed by Henry Wadington, James Shane, Henry Greenoway, and Sebastian Brigham, Esqrs., in the Holding and Keeping of Courts of Survey of the Honors, Baronies, Castles, Lands, Tenements and Hereditaments, in and by the annexed Commission given them in Charge to survey, and in the surveying of the same accordingly.

You are forthwith, upon receipt of your commission, to meet in some convenient place within the said county, to take the oath prescribed in your said commission, for the due execution of the trust thereby committed unto you, and to consider in what barony or place you shall judge it most convenient to appoint the first court of survey to bee kept, in order to the prosecution of your said commission, and accordingly to appoint time and place for that end. And for the more effectual performance of the said service, you are authorized to adjourne from time to time, and from place to place, in such manner as you shall judge to bee most conducible to the speedy and effectuall discharge of the said work. And in the first place you are to survey, according to the tenor of your commission and these instructions, the baronies of Clonlownan, Moycashell, Moygoish, Corkerry, Delvin, Ffarbill, territory of Birawny, and lands of Moydrum adjoyning thereunto, being the baronies that are fallen by lot to the souldiery within the said county.

You are with all convenient speed to enter into and upon all and every the honors, baronies, mannors, castles, messuages, and other the lands, tenements, and hereditaments whatsoever mentioned in your commission, lying within the said county of Westmeath. And by your oathes of good and lawfull men, and by all other lawfull wayes and meanes, you are to inquire and find out the premises, and every of them, with their and every of their appurtenances. And you are to view and survey the same, or cause the same to be viewed and surveyed, so as the premises and every of them may (either by your own view, or by the view and testimony of good and lawfull persons, upon oath) bee certainly, distinctly, and entirely known from other lands, by their respective qualities, quantities, or number of acres by estimation (according to one and twenty foot to the perch, and one hundred and sixty perches to the acre), also by their names, scituacion, parish, or place where the same doe lye, with their respective meets and bounds ; the bogs, woods, and barren mountains, belonging to the respective premises, or any of them, being mentioned, and the quantity thereof estimated and distinguished from the profitable lands in the said survey. And for the better execution of your said commission, you are, as often as you see cause, to summon one or more juries, and to give them in charge to inquire and find out all and every the particulars of these instructions, and to cause such juries, when and as often as you shall judge if necessary, to view and tread the meets and bounds of the premises, and to forme all such other matters and things as are perfectly inquirable in courts of survey, as you shall give the same in charge unto them.

You are, by the like waies and meanes, to inquire of and find out the true yearly value of the premisses, and of every of them, as the same were lett for, or worth to be lett, in the year 1640, or at any time before; and also what part of the premisses are chargeable with any pious and charitable use or uses; and also to inquire of and survey, or cause to be surveyed, the buildings, houses, edifices, timber, woods, open quarries, or mines, upon the premises—and to make true and particular returns of the same in your bookes of survey.

You are to call before you all such persons as now are, or formerly have been, stewards, bayliffs, reeves, or collectors of rents, issues, revenues or profits of the premises, or any part thereof; and likewise all such persons as now are, or formerly have been, tenants of the premises, or any part thereof, and also such other persons as you conceive may best know the premisses, or any of them, or as many of the said persons as you can conveniently summon to appear before you, and to examine them upon oath concerning the meets and bounds of the premisses, and concerning the rents, issues, profits, valuations, royalties, perquisites of courts, tythe, or impropriations, rights, titles, and other emoluments unto the premises, or any of them, belonging or appertaining, or held, or enjoyed with the same. as parte, parcell, or member thereof, or appendant to the same, together with their and every of their particular values, which you are distinctly to returne in your bookes of survey as aforesaid.

You are further strictly to inquire and examine as aforesaid what court-rolls, rentalls, bookes of survey, books of accompts, or what other records, evidences, or writings touching every the premises or any part of them, any of the said persons have come to the knowledge of ; and where and in whose custody the same do remayne ; which said court-rolls, rentalls, bookes of accompt, or other records, evidences, and writings you are to demand and receive into your custody.

In returning your survey of any honors, mannors, lands, tenements, or hereditaments, belonging to the Crown, or to archbishops, bishops, deans, deans and chapters, or other officers belonging to that hierarchy, you are particularly to inquire, by your waies and means aforesaid, what leases are in being of any part of the said last-mentioned premisses, when the same did respectively commence, for what terme granted, to whom the same were so granted, what rents and other duties were reserved thereupon, who are the present tenants of such lands so granted, and in whose right they hold the same, and when and from whom such right is or hath been made over unto them, or unto the persons for or from whom they hold the same respectively.

In case you find variance in the evidence which shall be given, touching the extent or valuation of the premises, or any part of them, or any other particular given in

COMMISSION FOR SURVEYING OF LANDS

charge, and if the said variation or difference bee considerable, or if you conceive the evidence to differ from truth to the prejudice of the Commonwealth, or any other person, you are in those cases, as well by your own view as by such other good waies and meanes as you judge fitt, to informe yourselves of the truth in such particulars, and to certify as well the said evidence at large as your own judgment touching those particulars with the reasons inducing you to vary from such evidence.

- Where you shall find no possibility, by reason of the wastnes or depopulation of the country, to make so particular a survey as is directed, or to inform yourselves so exactly of the meets, bounds, or other certenties of the premisses, or any of them, as is before required, you are in such cases to use your best wayes and meanes you can for the discovery of all and every the particulars herein given you in charge, and to certify upon all such particulars the manner of your proceedings and the causes why you cannot returne the said survey of them according to the instructions given you.

And because it is required that the quantity or number of acres contained in the premisses, and in every part or parcell of them, should be distinctly and particularly admeasured, you are, therefore, out of the survey taken by you of the premises, and every part of the same, to cause an abstract to bee drawn, containing the names of all and every such parcells of land as shall bee by you surveyed in every respective barony, according to the tenor of your commission, with their respective bounds and meets, and the parishes or places where the same do respectively lie, not mentioning the quantity or value of the same ; and the said abstract so drawn you are to deliver to such persons as shall be authorized and commissioned to admeasure the same. In which abstract you are to distinguish which of the said lands are forfeited lands, and also which lands are Crown lands, and which lands are lands lately belonging to any archbishop, bishop, dean, dean and chapter, or other officers of that hierarchy to the end the same may be distinctly admeasured, and distinct plotts returned of the same.

And for the better assistance of the said persons who shall be appointed to admeasure the premisses, or any part of them, you are hereby authorized and required by warrants under your hand, to appoint (out of the inhabitants of the said county), such and so many fitt persons as shall be judged necessary to attend the said surveyors in admeasuring of the premises, or any parts thereof, for to show and tread out the meets and bounds of any of the said lands respectively; and also to informe and make known, as often as there shall be occasion, the meets of the several baronies and parishes, and the course that the said meets and bounds doe runne.

And for the more full and better discovery of the interest of the Commonwealth in or out of lands in the said county, you are further authorized and appointed to inquire what other lands in any of the baronies aforesaid are claymed by any English or Protestants, how meared, scituate, and bounded, and in what parishes or places respectively the said lands doe lye, what number of acres such lands so claymed do respectively conteine by estimation, according to the measure of 21 floot to the pole, and 160 poles to the acre ; what leases, annuities, rents or other profits are made off, or is issuing or of right ought to issue out of the same to the Commonwealth, in right of any person or persons who have forfeited their interests in the same to the Common-

XXXVI

wealth; which you are likewise to return in your survey, therein setting down the particular yearly values of every such lease, annuity, rent, or other profitt.

Having finished the survey of every the said baronies within the said county, according to the aforementioned rules and instructions given you, you are to cause the same to bee fairly ingrossed in one or more bookes, setting down the survey of , each barony by itself, and to return the same, attested under your hands, or the hands of any three or more of you, together with this Commission, and instructions, close sealed up, to the surveyor-generall, and a duplicate thereof, in like manner fairly ingrossed, attested and sealed up, to the register for forfeited lands in Ireland,—at Dublin, together with all records, evidences, and writings which shall come to your hands concerning the premisses or any part of them. In the returne, transcription or making up of which survey, or in any other thing relating to the premisses, you are further to observe such instructions as shall bee sent you by the said commissioners of the Commonwealth, or by the surveyor-generall.

You are to use all expedition in the execution of the aforementioned instructions, that the service of the Commonwealth may not bee retarded thereby; and for the more effectual performance of the severall duties herein directed, you are hereby authorized to employ such and so many persons under you for writing, ingrossing, and transcribing of such depositions, surveys, and duplicates, as you are to take and returne by vertue of the above said commission, and to give to each of them such allowance as you shall think fit, provided no unnecessary or immediate charge bee contracted thereby upon the Commonwealth; and that no one person receive for his paines in writing or transcribing the depositions and surveys as aforesaid above the rate of twenty shillings per week.

Lastly, you are not without speciall lycense or order in writing from the said commissioners to discover to any person the particular values, extent, or the like certeinties of the premisses to bee by you surveyed, according to this commission, other than what was before directed to such as shall bee appointed to admeasure any part of the said premisses, nor to keep any coppies of the same with your selves or with any of those that shall bee employed by you.

DUBLIN, 2 JUNE, 1654.

C. F. (CHARLES FLEETWOOD). M.C. (MILES CORBETT). J. J. (JOHN JONES).



LIST OF ABBREVIATIONS

Ac		• .	acre
aĪ		•	alias
ara, ara	ıb, arr.		arable
Ir.		•	Irish
mead.	•		meadow
pt.	•		part
pcell			parcel
past.		•	pasture
psons.	• •	•	persons
unprof.			unprofitable
wch.	•		which
wth.		•	with

C.S.	•	•	•	Civil Survey
0.S.				Ordnance Survey
P.R.O.				Public Record Office
Q.R.O.				Quit Rent Office
S. & D).			Survey & Distribution

Note on the MS. Materials for the Civil Survey of 1654-56.

(Public Record Office and Quit Rent Office, Ireland).

In the Headfort Collection of Records purchased by the Commissioners of Woods Forests and Land Revenues of the Crown in 1837 there were several volumes (portion of a complete set) of the Civil Survey made of certain counties of Ireland in the year 1654-5; these volumes were then deposited in their Quit Rent Office, Dublin.

This Quit Rent Office collection of Survey Books included all the barony volumes for the Counties of Donegal, Limerick, Londonderry, Meath, Tipperary, Tyrone, Waterford, Dublin (except Newcastle and Uppercross), Kildare (except Ophaley), and Wexford (except Forth). Detailed lists of these barony volumes are given in a report on the Headfort Collection, printed in the Reports of the Irish Record Commissioners, Vol. II, pp. 21-24.

The Civil Survey was undertaken for seventeen other counties; but it would appear that any Surveys for these counties perished in the fire in the Surveyor-General's Office (Essex Street, Dublin), in 1711.

The Civil Survey consists of Returns of the extent and value of the forfeited lands. It contains very many facts not noted in the particulars and tables accompanying the subsequent mapped Down Survey which was throughout facilitated by the Abstracts made from the Civil Survey.

The Commissioners of Woods, Forests and Land Revenues, at the instance of Mr. J. Harper Scaife, the Superintendent of their Dublin Office, offered this Quit Rent Office Collection of Civil Survey Volumes to the Public Record Office of Ireland, on condition that copies of these Volumes should be prepared in the Public Record Office and furnished to them for constant use in the Quit Rent Office, Dublin.

Mr. James Mills, Deputy Keeper of the Records, gladly accepted the offer. Copies were prepared at the Public Record Office during the years 1900-1910, fresh batches of Civil Survey volumes being deposited there after copies of volumes in the previous batch had been furnished to the Quit Rent Office. By the close of 1910, this work was completed; all the original Civil Survey Books were deposited in the Public Record Office, and copies of them, as stipulated, had been furnished to the Quit Rent Office.

The Quit Rent Office also received a copy of an official copy of the Civil Survey of the barony of Clanmorris, Co. Kerry, presented to the Public Record Office during the above period; the original Survey is not forthcoming.

These volumes were a very important addition to the Records of the Land Settlement under the Commonwealth already in the Public Record Office. They were then available for public inspection, with every facility. They were highly useful as regards local history

xI MANUSCRIPT MATERIALS FOR THE CIVIL SURVEY OF 1654-56.

and as to certain questions of title. They were specially valuable for topography, the Surveys of some counties being particularly rich in boundary names and place names now often obsolete, or till now unknown.

The principal reason for their transfer was that Records of such value ought to be deposited in the Public Record Office. There they perished in the Summer of 1922.

Happily the Civil survey copies furnished to the Quit Rent Office, and now deposited there, substantially counter-balance that loss; some of them were compared with the originals by Mr. James Mills, then Deputy-Keeper of the Records, and the remainder by the writer of this Note, then Certifying Officer. All may be accepted as true and authentic copies of the originals destroyed in the year 1922.

MICHAEL J. MCENERY,

Certifying Officer, P.R.O., 1899–1910 Assistant Deputy-Keeper, 1912–1914. Deputy Keeper of Records and Keeper of State Papers, 1914–1921.

11 March, 1931.

MS. MATERIALS FOR THE CIVIL SURVEY OF 1654-56.

THE CIVIL SURVEY (1654-6) was made for twenty-seven counties and comprehended the whole of Munster, with the exception of county Clare, the whole of Ulster, with the exception of the barony of Farney, county Monaghan, all of Leinster, and part of Connacht, namely, the county of Leitrim. What has survived, so far as can be ascertained, is exhibited in the following statement comprehending the whole or part of eleven counties. To this list is now added the Civil Survey of the barony of Muskerry, Co. Cork, that of Kilkenny city and that of part of Clanmaurice barony, Co. Kerry. In a supplementary volume will be made available the text for the barony of Louth, co. Louth, and the Civil Survey barony boundary descriptions entered in the Annesley set of Books of Survey and Distribution.

Province	County and Baronies	Date of Commission	Dates of Inquisitions	Observations
MUNSTER	TIPPERARY Ikerin Eliogarty Illeagh Slievardagh and Compsy Middlethird Iffa and Offa Upper Ormond Lower Ormond Kilnamanagh Kilnalongurty Clanwilliam Arra and Owny Town of Clonmel Church and Crown Lands (Fourteen volumes)	2nd June 1654	26th July 1654 24th ", "," 24th ", "," 2nd October 1654 28th July 1654 21st February 1654-5 13th September 1654 5th September 1654 6th October 1654 25th February 1654-5 24th July 1654 20th August 1655 { 24th 26th 27th and 28th July 1654	Complete baronia collection.

MANUSCRIPT MATERIALS FOR THE CIVIL SURVEY OF 1654-56 xli

Province	County and Baronies	Date of Commission	Dates of Inquisitions	Observations
MUNSTER Con.	LIMERICK Clanwilliam Connelloe Cuanagh Coshmay Costlea Kenry	2nd June 1654		There is no separate volume for Crown and Church lands in this collection.
	Owthynbegg Pobblebrien Small County Kilmallock Town and Liberties Limerick Liberties (North and South) (Twelve volumes)		22nd August 1655	
4	WATERFORD Coshmore and Coshbride Deacyes Galtier Glanehery Middlethird Upperthird Liberties of Waterford (Seven volumes)	2nd June 1654	1st February 1654–5	Though in the Head- fort collection before its purchase by the Commrs. of Woods and Forests the Civil Survey of the Crown and Church lands was not amongst the vol- umes transferred. It reached the Record
	KERRY Clanmaurice (one volume) (part)	28th July 1654	(Date not disclosed in Quit Rent Office copy of certified copy which was presented to the	Office ultimately, however, but was not copied for Q.R.O. See Hardinge, Surveys in Ireland, page 17.
ULSTER	TYRONE Clogher Dungannon Omagh Strabane (Four volumes)	28th July 1654	Record Office) 8th March 1654–5	The Church lands are included in each vol- ume.
	DONEGAL Boylagh and Bannagh Ennishowen KilmcCrenan Raphoe Tirhugh (Five volumes)	28th July 1654	8th March 1654-5	ditto ditto
	DERRY Town and Liber- ties and barony of Coleraine, Ken- aght, Loughins- holin, Tirkerin and Liberties of Derry (Four volumes)	28th July 1654	8th March, 1654-5	ditto ditto

xlii MANUSCRIPT MATERIALS FOR THE CIVIL SURVEY OF 1654-56

Province	County and Baronies	Date of Commission	Dates of Inquisitions	Observations
LEINSTER	DUBLIN Balrothery Castleknock Coolock Nethercross Rathdown (Five volumes)	4th October, 1654	3rd November 1655	Baronies of Newcastle and Upper Cross wanting. The Church lands are included in each volume.
	KILDARE Carbury Clane Connell Ikeathy and Oughterenny Kilcullen Kilkea and Moone Naas Narragh and Reban	20th September,1654	Certificates signed by three commissioners in each instance, but date not recorded.	Barony of Ophaley wanting.
	Salt Church Lands (Ten volumes)	l		
	MEATH Deece Dunboyne Duleek Half-Foore Kells Mohergallion Moyfenrath Navan Ratoath Skreeen Slane and the ten poles in County Cavan Lune (Twelve volumes)	2nd June 1654	23rd March 1654-5	There is also in this collection a "Valua- tion and return of ye towne of Kells" taken under instructions dated "18th day of fiebruary in fifteenth year of his Maties Raigne." In all thir- teen volumes for the County. At the end of the volume for the barony of Mohergal- lion, there is a list of the lands belonging in the See of Armagh.
	WEXFORD Ballagheene Bantry Bargy Gorey Scarawalsh and Enniscorthy town and Liberties Shillbyrne Shillbyrne Shillbyrne Shillbure {Ross town and Liberties {Ross town and Liberties {Eight volumes}}	26th July 1654	29th January, 1654-5	Barony of Forth wanting.

Civil Survey of Wexford, Vol. IX.

TABLE OF CONTENTS

PAGE

31

THE BARONY OF GOREY

PARISHES :

	PAGE		P	AGE			I	PAGE
KILLINHUE .	5	KILGORMAN		13	BALLICON	NOWE	• •	21
KILPIPE (part) .	8	KILKEVAN		14	MONEMOL	ING (part)	22
CROSSPATRICK (part	t) 9	KILLMAKELLOG	Е.	16	KILTRISK	е (ра	rt) .	24
KILNENOR .	9	Rosmenoge		17	KILCORMO	OCKE	(part)	25
INCH .	IO	TOIME (part)		18]	FERNS (p	art)		26
Arklow .	12	LESKIN		20				
ABSTRACTS OF LA INDEX OF PROPR		0 0		ists " and	l English	Propr	rietors	27 28
INDEX OF LANDS								28
INDEX OF PROPR	IETOR	S (English Prote	estant	s) .				29
INDEX OF LANDS								29
INDEX OF CHURC	CHES, A	BBEYS, CAST	LES,	MILLS	, ETC.			30

THE BARONY OF BALLAGHEENE

PARISHES :

P	AGE		P	AGE		PA	GE
KILTENNELL .	35	MONEMOLING (part)	48	SKREINE		60
ARDMAINE .	36	KILNEMANAGH		49	ST. NICHOLAS		61
KILLENAGH .	38	Mylenagh		51	KILLISKE		62
KILTRISKE (part)	41	KILLYLIE		53	KILMOLOGE		64
DONOGHMORE .	41	CASTLE-ELLISH		55	BALLYNESLANEY	(part)	65
KILMOCKRISH .	43	BALLYVOLLOWE		57	Edermine		66
KILLANCOULY .	45	ST. MARGARET'S		58	BALLYHUSKERT		68
BALLYVALDEN .	47	KILCORMOCKE (par	t)	58	TEMPLESHANON		72

xliii

TABLE OF CONTENTS

				PA	IGE
ABSTRACTS OF LANDS belonging to "Irish Papists"	' and	English	Prote	estants	74
INDEX OF PROPRIETORS ("Irish Papists")		+		+	75
INDEX OF LANDS	•		*		75
INDEX OF PROPRIETORS (English Protestants)		•		•	76
INDEX OF LANDS	•				77
INDEX OF CHURCHES, CASTLES, MILLS, ETC.					78
THE BARONY OF SHILMALEER					79

PARISHES :

	P	AGE			PAGE		PAGE
TAMON		82	KILBRIDE		95	Ardcroman	109
BALLINGLEY (part)		86	Custaffe (alias Ballyshealan)	*	97	Ballyneslany (part)	IIO
HORETOWN		86	ST. JOHN'S (part)		IOI	TAKILLEN	III
KILGARVAN		88	ARDCANRUSH		IOI	Ardkeavan	113
BALLYMITTIE		89	CHAPEL CARAN		103	ARDCOLLOM	115
BALLYLOLAN		90	CLONMORE (part)		103	ST. MARGARET'S	 117
CLONGEENE		91	KILLURING		104	SKREINE (part)	117
ENCH		93	CARRIGGE		105		
Adamstowne (part)	•	94	Kilpatrick		108		

7

					1	PAGE
ABSTRACTS OF LANDS belonging to "Irish Pa	pists"	and E	nglish l	Protest	ants	118
INDEX OF PROPRIETORS ("Irish Papists")						119
INDEX OF LANDS						120
INDEX OF ENGLISH PROPRIETORS AND	LAN	IDS			1.0	121
INDEX OF CHURCHES, CASTLES, MILLS,	ETC.				*	122
THE BARONY OF BARGY				,		123

TABLE OF CONTENTS

ı

PARISHES :

		PAGE		PAGE		PAGE
Tomhagger		127	KILLKEVAN .	139	Banno .	150
KILTURKE		130	Ambrosetown .	141	ST. Імоск	152
KILMORE		132	BALLYNAGHALLAGH.	143	CARRIGGE	154
Kilmanon		135	DUNCORMICKE .	144	MALRANKAN	155
BALLYCONNIC	K	138	BALLIMAGIRE .	149	Kilcowan	157

ABSTRA	ACTS	OF LANDS belo	nging t	o "Ir	ish Paj	pists"	and	English	Protes	tants	159
INDEX	OF	PROPRIETORS	(" Iris!	h Paj	pists '')	i.					160
INDEX	OF	LANDS	•		•						161
INDEX	OF	PROPRIETORS	(Englis	sh Pr	otestai	nts)		. •		÷	162
INDEX	OF	LANDS	•		•		•			• •	162
INDEX	OF	CHURCHES, CA	STLES	, MI	ILLS, I	ETC.				. 1	63-4

THE BARONY OF SHILBYRNE

PARISHES :

PAGE		PAGE			I	PAGE
TEMPLETOWNE 169	KENEGH	. 176	WHITECH	URCH		183
Нооке . 171	AWENDUFFE	. 178	BALLYBE	AZIL		185
Fethard . 172	CLANMINE	. 180	CARNAGE	ť.		186
Tentern . 175	KILMOKEA	. 181	DUNBRO	DY		187
ABSTRACTS OF LAND	S belonging to "Iri	sh Papists'' a	nd English	Protest	ants	190
INDEX OF PROPRIE	FORS (" Irish Pap	oists '')		•		191
INDEX OF LANDS	1.					191
INDEX OF PROPRIE	rors (English Pr	otestants)	•	•		192
INDEX OF LANDS						192
INDEX OF CHURCHE	S, CASTLES, MI	LLS, ETC.			.1	93-4
LIST OF CLAIMANTS			4			195

. 165

TABLE OF CONTENTS

THE BARONY OF BANTRY	v				-	AGE 197
THE DARONT OF DANTE			•			
PARISHES:						
PAGE	CADALOW (port)	PAGE	KILVRIN		-	AGE
Adamstowne . 201 Whitechurch (part) 203	CARNAGH (part) ST. MOOLING'S	· 213 · 214	CORLEGA		•	221
BALLYANE . 204	KILLEGNEY	. 215	of Ki			221
OLD ROSSE . 205	Rossdroit	. 216	WHITECH			222
TEMPLEUDIGAN . 208	KILCOAN	. 218	ST. JOHN			224
KILLANEY (part) . 211 CHAPPLE . 212	DUNONEY CLONMOORE	219 . 220	BALLYKE	YOGE	•	224
ABSTRACTS OF LANDS belo	onging to "Irish Pa	apists" an	d English Pr	otestan	ts	229
INDEX OF PROPRIETORS	(" Irish Papists '	')				227
INDEX OF LANDS .						227
INDEX OF PROPRIETORS	(Protestant)					228
INDEX OF LANDS .						228
INDEX OF CHURCHES, CA	STLES, MILLS,	ETC.				229
ROSS TOWN AND LIBERT	IES					231
SI. MARY'S PARISH .						234
ROSS LIBERTIES .						250
ABSTRACT OF LANDS of "	Irish Papists.					254
NIDEN OF DEODDIETODO						
INDEX OF PROPRIETORS	• •		· · · · ·		•	254
INDEX OF LANDS .						254
THE BARONY OF SCARAV	WELLSH .		÷		•	257
PARISHES :						
PAGE 260	WILL INTER (Pour	PAGE	Kuroown	T	P	AGE
MOCOYNE . 260 KILRUSH . 260	KILLINHUE (part FERNS	. 265	KILCOME TOMBE-7		:	271 272
CARNOE (part) . 262	CLOUNE	. 205	TEMPLES			-
Deservery	Terrent more in the		1 2000 20200			-/-

Rossemenog . 264 Templeshanon . 270

xlvi

	1	ABLE OF	CONTI	ENTS					xlvii
									PAGE
ABSTRACTS OF 1	LANDS of	"Irish Papi	sts'' and	1 Engli	sh	Protestant	S	•	288
INDEX OF PRO	PRIETORS	("Irish Pa	pists'')	•	•		•	•	289
INDEX OF LAN	DS .		1	•	·	•			290
INDEX OF PRO	PRIETORS	(English H	Protestar	nts)		•	•	•	291
INDEX OF LAND	DS		•		•	•	•	•	291
INDEX OF CHU	RCHES, CA	ASTLES, M	IILLS,	ETC.		•		•	292
ENNISCORTHY A	AND LIBE	RTIES			•	•		•	293
APPENDIX A:									
THE BARONY C	F FORTH	_							
Extract from th	he Book of	Survey and	Distrib	oution				•	295
PARISHES :						1.6			
	PAGE			PAGE	1			1	PAGE
St. Peter's	. 299	BALLIMOO	R	302		ISLAND			305
RAHASPICKE	. 299	KILLINICH	£ .	. 303		St. Marg	ARET'S		305
DRYNAGH	. 299	SHARTMON	D .	303		CARNE			305
KILLIANE	. 300	BALLIBRE	NAN .	303		KILRANE	4		306
RATHMACKNEE	. 300	ST. MICHA	EL'S	304		ST. ELLE	N'S		307
KILMACKREE	. 300	Killcora	NNE .	304		Rosslahl	R		307
Kildewan	. 300	TECOMSHA	NE	304					
MAGLASS	. 301	ST. IBERI	us .	305					
INDEX TO PRO	PRIETORS								308
INDEX OF LANI	DS .		•		•				309
APPENDIX B.:									
HORE COLLE	CTION-No	OTE .		÷			•	•	313
LIST OF MAN	USCRIPTS								317

NOTE ON MAPS

The outline Map of Wexford, showing Boundaries of Baronies A.D. 1655-56, prefixed to this volume, is intended to aid the historical student by showing the relative positions and extent of these historic divisions. A few modern place-names have been added to serve as additional guiding points.

The Civil Survey, A.D. 1654-56, was followed by the Maps of The Down Survey A.D. 1655-58 made under the direction of Dr. (later Sir) William Petty, Surveyor-General.

As for other counties, the eight large-scale Barony Maps of The Down Survey for Wexford have been reproduced, full size, from the set now in the Bibliotheque Nationale, Paris. They will be found most useful in connection with the Civil Survey *Prices* :—Uncoloured 3s. 6d. each; coloured as in the Paris Maps 7s. 6d. each.

The following Ordnance Survey maps and plans will in varying ways be also of use :---

COUNTY INDEX MAPS TO THE 6-INCH SHEETS—showing Barony and Parish boundaries (scales from $1\frac{1}{2}$ miles to 3 miles to 1 inch). Price 5s. od.

THE COUNTY "QUARTER-INCH" MAP. 1:253440-4 miles to 1 inch. (In sheets 18" x 12")-

- (a) In five colours—paper flat 2/6; folded and covered, 3/-; linen backed flat 3/-; folded and covered 3/6.
- (b) In two colours-paper flat 2/6; folded 3/6.

Sheets of the "HALF-INCH" MAP OF IRELAND; $I: 126720-\frac{1}{2}$ inch to I mile (in sheets $27'' \ge 18''$)—Published in two forms—(a) Hillshaded, (b) layers. Prices (for both forms)—Paper flat 3/-; Paper folded and covered 3/6.

Sheets of the "ONE-INCH" MAP OF IRELAND. I: 63360—I-inch to I mile (in sheets $18'' \ge 12''$): In five colours—Paper flat 1/6; Paper folded and covered 2/6; Linen backed flat 2/6; Linen backed folded and covered 3/-.

In outline (with contours)-Paper flat 3/-.

Combined sheets of the coloured Edition in sheet sizes greater than $18'' \ge 12''$ are available at prices ranging from 2/- paper flat to 3/6 linen backed folded and covered.

TOWNLAND MAPS (Published by Counties):

I: 2500-25.344 inches to I mile (in sheets 36" x 24"-popularly known as 25inch plans.

These plans show all classes of detail and the area of each enclosure is given in statute acres; *price* 7/6.

I: 10560—6-*inches* to I *mile* (in sheets $36'' \ge 24''$): These sheets show all detail including field boundaries as in the case of the I: 2500 (25.344 inch) plans, except that the area of townlands only are given in statute acres, roods and perches; *price* 7/6;

All Ordnance Survey Publications may be purchased from the Ordnance Survey Office, Phoenix Park, Dublin; or the principal Agent: The Government Publications Sale Office, G.P.O. Arcade, Henry Street, Dublin; and Agents in principal cities and towns.

xlviii



WEXFORD COUNTY

The Baron^y of GORY

The names of the severall Parishes and Parts of Parishes therein conteyned

KILLINHUE[†] PTE OF KILPIPE² PTE OF CROSSPATRICKE³ KILNENOR INCH⁴ ARKLOWE⁵ KILGORMON KILKEVAN

A

KILLINALLOGE ⁶ ROSSEMENOGE PTE OF TOIME ⁷ LESKIN ⁸ BALLICONNOWE ⁹ PTE OF MONEMOLING ¹⁰ PTE OF KILTRISKE ¹¹ PTE OF KILCORMOCKE ¹²

PART OF FERNES.13

¹Cf., present Kilnahue parish. ²Remainder of par. in Ballinacor barony, co. Wicklow. ³Remainder of parish in baronies of Shillelagh and Ballinacor, Wicklow co. ⁴Quaere remainder of parish in barony of Arklow, co. Wicklow. ⁶Cf., present parish of Kilgorman. ⁶Cf., present parish of Kilmakilloge ; *guaere* remainder in Ballaghkeen barony. ⁷Cf., present parish of Toome ; remainder in Scarawalsh barony. ⁸Cf., present parish of Liskinfere. ⁹Cf., present parish of Ballcanew. ¹⁰Cf., present Monamolin parish ; remainder in Ballaghkeen barony. ¹¹Remainder of parish in Ballaghkeen barony. ¹²Remainder of parish in Ballaghkeen barony. ¹³Remainder of parish in barony of Scarawalsh.

[1]

WEXFORD COUNTY

The Baron' of GORY

The names of the several Parishes and Paris of Parishes therein conteyned

FART OF FERNES.18

*O₁, provide the state parking the main loss of park in both name, so, Wieldow, "Romain loss of parking in an analysis of parking the state of the state of parking the state of parking the state of the state of parking the state of parking the state of the state of parking the state of the state of

The Generall Discription of the Barony of Gory [11]

with its meetes and boundes

The said Barrony lieth directly North from the Castle of Wexford, This neerest part of it distant fourteene miles begiñing at the Skeaghdonelldonie wthin a mile and a halfe to Arkloe, in the Countie of Wicklow To the Bogg of Tonagh halfe a mile thence to the Gate of Ballikilly half a mile from thence by the small brooke to Balicroly one mile Thence to the Brooke of Askifinsan one mile and halfe Thence to the Sheard or Gapp of the Hill of Killoharlare halfe a Mile from thence by the highway to the River of Bann one mile Thence to the topp of Crocohan a high stony hill both long and large one mile and a halfe Thence to the Northside of Carriggnegallin Through Boggie rocke land one mile Thence to the moore neere Ballinegrosse one mile from thence along the brooke to the foard of Davidstowne Three quarters of a mile, Thence along the Brooke halfe a mile And from that Brooke Through Barnederne to the Mill of Geleroe one mile (All the said bounds and meetes are bordering on the Countie of Wicklowe and the meare thereof all upon the northside Then from the Mill of Geleroe directly through ye moore and Bogg to Tobernenudoge halfe a mile Thence to the brooke of Clasnecally one mile and halfe and from thence to the topp of Knocktober halfe a mile bordering upon the land of Shilely within the Countie of Wicklow and lieth southwest Thence on the Topp of an Hill above Bearnkilkeavan southwest one mile Bordering upon Shilely afores^d thence by the Brooke along to the stone crosse of Ballie lis one mile on the west side of Bordering on the Barrony of Scarriwalsh And thence by the small brooke of Darricaragh on mile Thence in the topp of a high hill Along to the topp of Slycliny halfe a mile Thence [III]

in the Topp of another high Hill to Bearnekony one mile Thence along the little streame to Tomalico halfe a mile. Thence to the Toorlog of Mologhnae

being a small High Hill unto Caranthreegoule halfe a mile Thence through the wood to Lementyny halfe a mile Thence along in the littel streame to Barrecoroughbollinbraykon one mile thence along a ditch to the River of Bane halfe a mile Thence along the sd River to Bounleany one mile distant from the Castle of ffearnes two miles Thence to Leaneagh and through the great bog unto Tollowbegg one mile all on the west side bordering upon the Barrony of Scariwalsh and thence to the small brooke of Ballioutragh and soe to the foard of Ourlagh a quarter of a mile On the east side bordering upon Scariwalsh from thence along the Littel streame to the Ditch of Ballincarrig, and from thence by the small streame to the littel Brooke of Coolenem^tciry on mile and a halfe Thence along the littel streame and moore to Ballatrolan two miles on the east side bordering upon Scariwalsh Thence along the littel streame through the moore and bogg to the Toghker of Ballitore one mile and a halfe, one the west side of Carrickwalsh within one mile to fearnes From thence through ve Moore and boggs to the River of Dier and thence along by the Moore to Skaghballidooingan in the top of a high hill one mile and a halfe one the west side bordering upon Scarriwalsh and thence to the foard of Aghgully and the littel streame so to Cooleaghe and the black river Thence to the Toker of Balliorly two miles one the east side bordering upon the Barrony of Ballaghgeene from thence through the Moore to Kispanienecarny. Thence in the valey by the brooke to Bearnecliduffe one mile one the east side bordering upon Balligeene, and thence by the ditch through Knocknemalkott to the small streame about Coolebeg Then In the valley to ye small Bory two miles thence through the bogge and streame of Bory to Poulnemucky in the great Bogg of Bory Thence through the said bogg of Conder Ballirahin three miles From thence in the Valley a quarter of a mile Thence in the topp of Cariglegan to the littel streame under Kiltriske two miles Thence along the streame and through the bogg to the Valley of Ballinmung halfe a mile to the maine sea Then by the sea to Shanbally one the south along the great river of Ownvara two miles bordering on the Barony of Ballageene Thence along the said River to Poulmclogky one mile and a halfe bordering on the south side of Ballaghgeene Thence to Carrickapuckea halfe a mile so downe the hill to the littel streame under Culisbell unto the land of Gariedermottower one mile bordering upon Ballaghgeene one the south thence through the valley and littel streame to the river

of Bllichahell, on the south side, then along the said river to the Mill of Gorie and from thence to the bogg under the church of Kilkelocke one mile bordering upon the south on the Barrony of Ballaghgeene, thence through the same bogg to the Topp of the Great Hill Thorhill, being both high and rocky w¹bin halfe a mile to the great sea Then downe the hill bottome to the sea one mile from thence along by the side of the sea on the south unto the land of Killinury being of the Lordship of Arklowe, and within two miles of Arklow, thence along the littel streame to Coolerow and one mile one the north side bordring the Countie of Wicklow. Thence along the ditch to Skeaghdoneldonie within two miles to Arklow on the north side bordering one the Lordshipp in the Countie of Wicklowe

THE SEVERALL INDICES [V]

to the ensuing Survey are sett downe at the end of this booke as followeth viz.

In the 35th page of this booke is a Generall Abstract of the Number of Acres in each parish with their severall qualities belonging to Irish Papists

In the 36th page is a generall Abstract of the Number of Acres in each parish, wth ther severall qualities belonging to English Protestants

In the 37 & 38 pages is an Alphabetticall Index of each Irish Papist Name and also of the townes and lands belonging to the said Irish Papist

In the 39th & 40th Page is also an Index of the English Protestants Names and also of ye townes & lands belonging to them

In the 41th page is an Index of the Castles weares Mills Churches &c formerly belonging to Irish Papists.

In the said 41th page is an Index of the Castles weares mills churches and the townes and lands belonging to Englsh Protestants

Billinhugh Parish [Killinhugh]

THE DESCRIPTION OF ITTS MEETES AND BOUNDS

The said Parish of Killinhugh Begineth at Cullishell And thence along to Rahin Accearla from thence to Barnercagh and so to MinieAurim Thence to Cromlin and then to the River of Bann one the west side Then along the said River of Bann to Pouldster Thence to Glantirte so to Barneslewbane, and from thence to Comlacie on the North, Thence west by the brooke along to Knockbraindan so still along the brooke to the stone crosse of Ballyelice, one the west. Thence North along the Hill to Skeaghnetrusby, from thence one the topp of the hill to Leametinea. From thence in ye topp of Conochill (a high rock) to the foard of Ballaghderrin on the north. Thence along the brooke to the river of Bann, Thence to the Barnetaffin so to Glanmoycrue, and thence along the ditch to ye brooke of Goriebeg on the North Thence south along to Tobberisa And then to the streame of Culishell on the south wheare itt begann

	and the second second	BILLINHUGH [K	ILLINHUG	H]		
Proprietors names and qualifications	The denomination of each percell of land	The number of Acres by estimation	The qualitie and quantitie of profitable land		The unprofitable land	The value in ye yeare 1640
Walter Plunckett Protestant	Killmichell Cullishell Balingarie Ballywing & Ballinrahin	Two hundred & fifty AcresArab Past Wood240 : 00 010 : 00Two hundred fourscore and nineteen acr.Arab Past Mead290 : 00 009 : 00Three hundred AcresArab Past280 : 00 Past		010:00	[£] 20: 00:00 25:00:00 25:00:00	
		839 Acres	Mead	010 : 00	010:00	
	1	KILLINH	UGH			(2)
Proprietors Denomination names of land		Number of Acres	Profitable Land		Unprofitable Land	Value in ye yeare 1640

All the last prementioned lands were in the yeare 1640 held as the Inheritance of Walter Plunckett Protestant Bounded from the topp of Sleavebane on the west to six trees on the east mearing with Balligullon, thence to the Bann on the south east and by the river to Lasmucky Thence to Glanmotrue on the north mearing with the Lord Esmonds lands thence to Sleavebane mearing with Mr. Mastersons lands on the northwest

Kullyshell bounded on the west wth Moyneneallan on the north wth Killinhugh on the south wth Tomready and on the east with Ballimenan

The soyle will yeild rye and oates

Brein Darcy	Teintesken	On hundred thirty Acres	Arrab Pastu }	130 : 00	[£] 10:00:00
Irish Papist		130 Acrs	E.C.		

The said lands weire in the yeare 1640 held as the inheritance of Brien Darcy

Bounded from the end of Tinteskin to the River of Bann, one the north by the said River to Ballydoragh on the south Thence to Cleighrahinduffe south east so to Teinteskin on the east

The soile will yeilde Rie and oates.

¹The letter B is underlined in text and So written in margin.

τ

BARONY OF GOREY

Irish Papist Glandorane forty & five Acres Wood Shrubs $\left\{ \begin{array}{c} \text{Oo5: oo} \\ \text{Oo5: oo} \end{array} \right\}$	Edmund Wadock Irish Papist	Glandorane		Wood	}140:00 }005:00	[£] 10:00:00
---	-------------------------------	------------	--	------	--------------------	-----------------

The said lands weire in the yeare 1640 held as the inheritance of Edmond Wadocke Irish Papist

Bounded on the west with Killowen North with the River of Bann South with Glandoran and on the east wit Culishel

The soyle will yeild rie and oates.

Tho Masterson Irish Papist	Ballidorough Killowne & Ballicorall	Three hundred fifty and eight Acres	Arab Past } Mead Wood	344:00 008:00 006:00	a traile to	21:00:00
and an and	-	358 Acrs	mood			

The said landes weire in the yeare 1640 held as the inheritance of Tho Masterson Irish Papist.

Bounded from Moyingurin to the River of Bann on the north, then to the Brooke of Curcologh on the east Then to the River of Bann on the west y^n by the Brooke of Crumillin on the south to the place wheare itt began.

The soyle yeilds Rie and Oates.

	KILLINHUGH							
Proprietors names	Denomination of land	Number of Acres		itable and	Unprofitable land	Value in ye yeare 1640		
Tibott Wadocke Morish Wadocke Owen McDonell Cavanagh Irish Papists	Ballinecooly Ballewen Balligerrot	Three hundred fourscore and fifteen Acres	Arrab Past } Wood Mead	370 : 00 020 : 00 005 : 00	Carlon and a second sec	[£] 30:00:00		

The said lands weire in the yeare 1640 held as the inheritance of Tybott Wadocke, Morish Wadocke & Owen McDonell Cavanagh, Irish Papists

Bounded from Aghneskaghleagh to the Trascarmoore on the west, Thence along to ye Gap of Kilmicke on the north, so to the brooke under Kilmickell, thence to Bann and on the Bann to Bunelaskie one the east, Thence to the place whear it began

The soyle yeilds Rie and Oates

Owen Wadocke Irish Papist	Bollicrine	One hundred & four score Acrs	Arab Past Wood Mead	165:00 010:00 005:00	Antipation and	15:00:00
	Ballintlea	One hundred fourty & foure Acres	Arab Past Wood	134 : 00	-	10:00:00

The said lands weire in the yeare 1640 held as the Inheritance of Owen Wadocke Irish Papist.

Bounded from Poulnetabride to Scaghneconage one the east Thence to Kildirt so along to the Brooke under Tineshinagh on the north, Thence to the place wheare it began. The soyle yields Rie and Oates.

6

PARISH OF KILLINHUGH

Roger Wadock Irsh Papst	Moyclone	Two hundred twenty and nine Acres	Arrab Pastu }	229	eneral	100 20 : 00 : 00 : 00
	and the second	229 Acrs	ie.			

The said lands weire in the years 1640 held as the inheritance of Roger Wadocke Irish Papist Bounded from the River of Bann wth on the north on the west with the lands of Moneseed. Thence to the brooke of Cumaghduffe so by the said Brooke to the Bann on the East. The soyle yeildes Rie and Oates

		KILLINHU	GH	and figur with thirds	e sérve auff(4)
Proprietors names	Denomination of lands	Number of Acres	Profitable land	Unprofitable land	Value in ye yeare 1640
Lord Esmond Protestant	Ballyogullan & Leyran Aghnamalmyne	Two hundred & Thirtie Acres One hundred fourty & five Acres	Arrab Pastu } 225:00 Wood 005:00 Arab Past } 145:00	ant an eilen sig d an eilen sig dere solt signal he han eit sidle berivnets en si	10:00:00
	Aske kill & Ballyfarrell	Two hundred & three score Acres 635 Acrs	Arab 260 : 00 Past }	and env hereity	16:00:00

The said lands weire in the yeare 1640 held as ye inheritance of the Lord Esmond Papists

Balliogullan bounded from Aghneclofine to the six trees mearing wth Kilmichell one the north and one the west and east with Carane Leyran bounded one the west wth Moneseede, North wth Kilmichell, south wth Ballyogullan and on the east wth Ballymorishaine. The last three bounded on the west wth Meatbore North with Comlahan, south with Knockbrandan and on the east wth Moneseede

The soyle will yeild Rie and Oates.

Sr Edward Wingfeld Protestant.	-Mongan & Anagh-	Seaven hundred Acres	Arrab Past } 690 : 00 Mead 010 : 00	60:00:00
		700 Acrs	and a second second second	the lot to date of to man

The said lands wiere in ye yeare 1640 held as the inheritance of Sr Edw Wingfeild Protestant Bounded on the east with Monescede one the west with Logan with Palice on the south and with Balintlea on ye north

The soyle yeilds Rie and Oates.

2 0		1 - Lat	KILLINHUGH	and the second second	1. (25 AV	(5)
1970 - 1993 - 1782	Proprietors names	Denomination of land	Number of Acres	Profitable land	Unprofitable land	Value in 1640
A Ruind Castle & Mill	Henry Masterson Protestant	Moniseede & Ballyloskie	Eight hundred Acres	Arab 780 : 00 Past 020 : 00		70 : 00 : 00
	4.9 1	W. Install Lag St.	800 Acrs	and apple appending the		

The said lands weire in the yeare 1640 held as the inheritance of Henry Masterson

Bounded on the west with Logan on ye north with Bohany with Leytran on the south and wh Clonemannach in ye Parish of Rosmenock on the east.

The soyle yeilds Rie and Oates.

BARONY	OF	GOREY	
DUUCHT	OI.	GOUPT	

Abell Ram Protestant	Killinhugh	One hundred & fifty Acrs	Arab } 150:00 Past }	12:00:00
		150 Acrs		

The said lands weire in the yeare 1640 held as the inheritance of Able Ram

Bounded on the east with Glandoran on the west with Ballinrahin, on ye north wt Creagh and on the south with Gorie

The soyle yeilds rie and oates.

-	Lord Mountnorris Protestant	Creagh & Ballyloghnan	foure hundred Acres	Arab Past }	400:00	30 : 00 : 00
	t.		here any			and a second sec

The said lands weire in the yeare 1640 heald as the Inheritance of Lord Mountnerris Protestant

Bounded with Molonfin on the west wth Ballyowen in the Parrish of Killmakelocke on the north wth Gorie on the south, wth Killinhugh the east

The soyle yeilds rie and oates

The number of Acres contained in this Parish		Arrab }	4972	
are five thousand one hundred & five }	wheareof	Wood Mead	0066	5105 in all

Part of Killpipe Parish

THE DESCRIPTION OF ITTS MEETS AND BOUNDS.

The bounds of as much of the said parish as lyeth in this barrony begin at Aghballydavid and from thence to Ballytotane on the west side then to the topp of Coughill, Thence to the brooke of Morlan on the south side and soe along the streame to the west side of Barnedoine, and from thence to Aghballydavid on the west wheare itt began

(6)

-	Proprietors Names	Denomination of Lande	Number of Acres	The qualitie and quantitie of land profitable	Unprofitable land	The value in the yeare 1640
A maner house & Castle ruin'd	Sr Edward Wingfeild Protestant	Ballynebarnie & Killcashell Bollyasknescorurie	Five hundred Acres	Arab } 435 : 00 Past } Mead 005 : 00 Arab] 500 : 00	060 : 00	[£] 40:00:00
		andr (are	Acres 940 Acr [? 1000 Ac.]	Past }	60 : 00	Contractory Annual Contractory

The said landes weire in the yeare 1640 held as the inheritance of Sr Edward Wingfeild Protestant Bounded as in ye Description above spetifide The number of Acres contained in this Parish] In all 940 Acres

are nine hundred & fourty 1

Arab & Pastu 935 Mead 005

¹Including the "unprofitable" land the correct total is one thousand acres.

8

PARISH OF KILLNENOR

Part of Crospatrick Parish

THE DESCRIPTION OF ITS MEETES AND BOUNDES.

The bounds of as much of the said parish as lyeth in this barronie begin at Aghviller thence to Tobernedudogg on the west then to the brooke of Clashmealy on the North Thence to Knocktober Northwest. Thence to the topp of the hill of Learnetynea and thence along to Aghviller wher it began.

Proprietors	Denomination	Number	Profitable	Unprofitable	[Value in 1640]
Names	of Land	of Acres	land	land	
Sr Edward Wingfeild Protestant	Comerduffe Logan Ballingormen Curaghnebrockny	Six hundred & fiftie Acres	Arab Past mead 010:00 Wood 010:00 Bogg 030:00 Moor		[£] 50 : 00 : 00

The said lands weire in ye yeare 1640 held as the inheritance of Sr Edward Wingfeild Protestant Bounded as is before in ye description is exprest

The number of Acres contained in this Parish are six hundred & fifty

Arab	2 600)		
Past	3	1		
mead	OIO	5	in a	11 650
wood	010			
moor	030	J		

Killnenor Parish

THE DESCRIPTION OF ITS MEETES AND BOUNDS.

The said parish begineth in the Tope of Crochan and from thence to the River of Bann on ye west side and from the River of Bann unto Glantelta on the south side, Then from thence by a small brooke to Aghavannye on ye east from thence unto the lands of Gurtin on the North, Thence unto Crochan whear itt begann

Proprietors names	Denomination of lands	Number of Acres	Profitable land	unprofitable land	The value in ye yeare 1640
Mathew Foord Protest ^{nt}	Ballifada	Five hundred & nine Ac ⁷⁸	Arab Past Wood 050 :	And Include an annual state	[£] 50 : 00 : 00
	Rathpeirce Monerobin Askfunsin	Three hundred fourescore & nineteene Acres	Arab Past } 399 :	00	40 : 00 : 00

The said lands weire in the yeare 1640 held as the inheritance of Mathew floord Protest^{at}

Bounded on the north wth Crochan on ye south with Newtowne in the Parish of Inch East wth Kilnenor Church & on the west wth the Bann

The soile yeilds rie and oates.

Will Doyle Ir. Papist	Ballycrohan	One hundred & twenty Ac	Arab.] 120 : 00 Past }	12:00:00
II. I apist		a twenty Ac	Tast)	

The said lands weire in the yeare 1640 held as the inheritance of W^m Doyle Irish Papist

Bounded from Croachan to Bann on ye north wth Ballineban on the south, east with Balliclantcoe Thence to Croachan on ye west

The soyle yeild rie & small oates

BARONY OF GOREY

			KILLNENOR	Hart of Ch		8
	prietors ames	Denomination of land	Number of Acres	Profitable land	Unprofitable land	Value in 1640
	Thomas and	Tomcoyle Tineban Tomtone	Five hundred Acres	Arrab Past } 480:00 Mead 005:00 Wood 015:00	ione el	[£] 50:00:00
DATE of State	Share and	Aghcullen Pallice	One hundred and fifteene Acr. five hundred Acres	Arab Past } 105:00 Wood 010:00 Arab Past }		12:0:00 40:00:00
Tirla Mor	anagh	Mollanegroach Ballineban	One hundred and three Ac [‡] Threescore & seaventeene Acres	Mead 020:00 Arab 103:00 Past 077:00 Past 077:00		7:00:00 6:00:00
		internet and a second second	1295 Acrs	F	1	Line and

The said lands weire in the ye yeare 1640 held as the inheritance of Sr Thomas Esmond Papist The two last excepted, Mollanegroach being in the yeare 1640 the Inheritance of Eneas Cavanagh & Ballyban ye inheritanne of Tirloch Morchoe. The lands of the first five above mentioned townes are bounded with Molanegroagh, one the north with ye River of Bann in ye west with Annaghmoore, on the east and on the south wth Glanmotrue

The two last are bounded with Rathpeirce on the north, west wth the topp of Croachan on the east with Tomcoyle & ln ye south with Gurtin

The soile yeildes rie and oates.

The number of Acres conteyned in this Parrish	Arrab Pasture }	2223	In all 2323
are two thousand three hundred twenty three f	Woode Mead	0075	

Inch Parish

THE DESCRIPTION OF ITS MEETES AND BOUNDS

within a mile and a halfe to the Castle of Arklowe to the meare of Corancroobin, then to the river one the north and south, And from thence to of Owengorman on the south.

The said Parish beginneth (mearing upon the lordshipp of Arklowe & Countie of Wicklowe streame under Corcavan on the west, from thence

monite for date

	Proprietors Names	Denomination of Land	Number of Acres	Profitable Lands	Unprofitable Land	Mortgagees & Leasees ¹	The Value in 1640
A ruind fort & Mill	Wm Doyle Irish Papist	Forthchester	Two hundred Acres	Mead oro: oo Wood oro: oo Arrab 180: oo Past	270 11-0	Thes lands	20:00:00
0.111.0		Gurtinns	Two hundred {	Arrab 170:00 Pastu } Mead 003:00 Wood 027:00	- Second	in Mortgage with Alderm Wakefld & M ^x Plunkett	20:00:00
15Cm5-1.49		Kiltybegs	Two hundred Acres	Arrab] 195:00 Pastu] Meado 005:00 Arrab] 185:00			25:00:00
100 1 82.5	Wm. Plunkett Protestant	Mointure & Ballybradagh	Two hundred Acres	Past } Mead 010:00 Wood 005:00			25:00:00
			800 Acres				

The said lands weire in the yeare 1640 held as the Inheritance of Wm Doyle Irish Papist.

Bounded with the River of Owengorman one the east, one the west wth Cooleneglause North with Ballifada, and on the South with Cullreny

The soile yeilds rie and oates.

¹Except for one other item of a similar nature on p. 18 this column is blank throughout the text of the barony.

PARISH OF INCH

INCH	-		-	-
	T	ЪT	m	H.

		and the second se			
Proprietors names	Denomination of land	Number of Acres	Profitable land	Unprofitable land	Value in the yeare 1640
Tho Wafer Irish Papist	Ballylorckan	One hundred and twelve Acres	Arrab Pastu } 102:00 Mead 005:00 Unde [*] wood 005:00	8	[£]

The said lands weire in the yeare 1640 held as the inheritance of Thomas Wafer Irish Papist.

Bounded with Killebegs on the south, with Ballibradagh on the east wth Forthchester on the west and on the north wth Moyntoyre

The soile yeilds rie & oates

Antho Cavanagh Irish Papist & Two hundred I fourscore & I	Arrab Past } 270 : 00 Mead 015 : 00 Und ¹ wood 010 : 00
---	---

The said lands weire in the yeare 1640 held as the Inheritance of Anthony Cavanagh Irish Papist. Bounded on the North wth Ballykilty, south wth Ballyogullin on the east wth Ballylin and one the west wth Ballelorckan

The soyle yeilds rie and oates.

Joseph Miles Protestant	Ballykillty & Ballycroaney	Three hundred fourtie and eight Acres	Arab Past Mead Under	338:00 002:00 008:00	o Charlenna Daurs Stirfon Entand SaA (SSO	35:00:00
	al .	348 : Acrs	1	hat		1.5062.017

The said lands weire in the yeare 1640 held as the inheritance of Joseph Miles English Protestant Bounded on the north with Ballyshan, south with Ballyogullin on the east with Scarnagh, and on the west with Gurtins

The soile yeilds rie and oates.

-	1-1 10 do	9 1 104 0 m	INCH	a fabricanan name n an an an an Maria	la di sina dinasi Mantana di sa	
	Proprietors names	Denomination of land	Number of Acres	Profitable Land	Unprofitable	Value in the yeare 1640
A ruind Castle two mills & a mano ^r house	Mathew Foard Protestant	Ballynowe Cullgrenie & Cullnesmuttane	Six hundred Acres 600 Acrs	Arab Past Mead Wood 015:00	dina Mina Mina Mina Mina Mina Mina Mina M	40 : 00 : 00

The said lands weire in the yeare 1640 held as the inheritance of Mathew Foard Protestant Bounded on the north wth Ballycroney, one the south wth Scarnagh on the east wth the Gurtins And on the west with Monerobin in the Parish of Killnenor

...... mi partifi 4

The soile will yeild rie and oates.

IO

o a s 12 no hos an slovA he

BARONY OF GOREY

- 10	1	1	Two hundred	Arab \ 168:00	
	Sr Thomas	Cooleneglouse &	Acres	Past f	18:00:00
-0.2	Esmond Papist	Ballynconlogher		Mead 003:00 Wood 029:00	A REAL PROPERTY.
	Papist	The halfe of	1	Wood 029:00 Arab 180:00	
Two		Coroncrobbin	Two hundred	Past	25:00:00
ruind		å	Acres	Mead IO:00	-5
Mills		Ballybane	Astal Income	Wood 010:00	for the sect
		Ballyocan	Three score	Mead 010:00	5:00:00
	-		Acres	Wood 010:00	
			The Carlot of Ca	Arab] 040:00	-
			460 Acres	- Past f	

The said lands weire in the yeare 1640 held as the inheritance of Sr Thomas Esmond Papst

Cooleneglouse Ballyconlogher and Ballybane are bounded wth Tincunickie on ye east wth Tometone on the west with the Gurtins on the north and wth Inch on the south.

The soile yeilds rie and oates.

Coranerobin and Ballyockan are bounded on the parish of Kilkeaven on ye east wth Kilnerin, north with ye Parish of Arcklow and on the south wth the Parish of Kilgorman

The soile yeilds rie and oates & some wheate

The number of Acres contained in this Parish are two thousand six hundred & fifteen

}	2408	In	all	2615	Acs	
,	0129	2	an .		1100	
	}	0129	} (In	In all	In all 2615	In all 2615 Acs

Part of Arcklow Parish

THE DESCRIPTION OF ITS MEETES AND BOUNDS.

1

The bounds of as much of the said parish as parish of Inche on the north and with the parish lyeth in this Barronie meareing upon the Lordshipp of Arklowe and the County of Wicklowe, on ye north & south And bounded upon the meare and

12

Proprietors names	Denominatiõ of land			and the second sec	Unprofitable land	The value in 1640
The Daughters & Coheires of Edward Cavanagh Irish Papists	Killmichall Kilpatrick & Killowne	Foure hundred fifty and foure Acres	Arab Past } Mead	439 : 00 015 : 00	14-5-1	[£] 45 : 00 : 00
THOM T GUISTS	ALLIOWING .	454 Acr.		_	in the local second	

The said lands weire in the yeare 1640 held as the inheritance of 1

Bounded on the north wth Ballyogullin, one the south with Killinure one the east wth Clonranly, And one ye west Castletowne

The soile yeilds rie and oates.

1	Cullroe &	Two hundred	Arab]	195:00	
Wm. Plunckett Protestant	Ballymortagh	& eleaven acres	Past) Mead Undrwood	011:00	25:00:00
	Ballylene & Kilm [®] Candocke	Two hundred foure score and eleaven Acrs	Arab Past Mead Undrwood	277 : 00 010 : 00 004 : 00	35 : 00 : 00
		502 Acrs			

The said lands weire in the yeare 1640 held as the inheritance of William Pluncket Protestant

Bounded on the west and east with the River of OwenGormocke North with Ballymacdermoteroe and on the south Ballyloskie. wth

The soile will yeild Oaten barly and some wheate.

¹Blank in text.

PARISH OF KILGORMON

PART OF ARCKLOW PARISH

Proprietors	Denominatiõ	Number of	Profitable	Unprofitable	Value in the
Names	of land	Acres	land	land	yeare 1640
Jno Doile Protestant	Ballyteige & BallyoGullin	Two hundrd three score & eight Acre	Mead 012:00 Undrwood 040:00 Arab 216:00 Past 3		28:00:00

The said landes weire in ye yeare 1640 held as ye inheritance of Jno Doile Protestant Bounded with Scarnagh on the west North with Ballynatin, one ye south wth Caricke and one ye east with Culroe The soile yeilds rie and oates

Henry Masterson Protestant	The halfe of Clorany	Threescore & thirteene Acres	Arab Past } Mead	070 : 00 003 : 00	6 : 00 : 00
		73:00 Acr			

The said lands weire in the yeare 1640 held as ye inheritance of Henery Masterson Protestant Bounded with Kilmickell on the north, on the south with Clone, east wth Casteltowne and on the west with Monigarrowe, The soile yeildes rie & cates

The n	umber of .	Acres cont	eined in th	ns Parish
ar	e one thou	isand two	hundred fo	oure score
ar	nd seavent	teen whe	arof	

ast }	1197]	In
fead	0051	
Vood	0049]	

Kilgormon Parish

P

NV

THE DESCRIPTION OF ITS MEETES AND BOUNDS.

The said Parish begineth at Kilpatricke on the south and from thence unto the parish of Arklowe mearing with Ballyogullin, from thence unto the parish of Inch, mearing with the said Parish on ye West, Thence unto the Parish of Kilkeavan on the east from thence to Kilpatricke wheare it began

all 1297

2		KILGORM	ION	1.2151	102.00 \$ 103	14
Proprietors names	Denomination of land			Profitable land		Value in 1640
Henry Masterson Protestant	Clones	Two hundred Acres & Eleaven	Arab Past Mead	200 : 00 0II : 00		[£] 20:00:00
Trousiant	Castletown & Motibane	Three hundred & foure score Acres	Arab Past Mead	360 : 00 020 : 00		40 : 00 : 00
	Ballynecree Tamshillagh & Morigarogh ¹	Two hundred & fifty acres	Arab Past Mead Undrwood	220 : 00 025 : 00 005 : 00		25 : 00 : 00
	The halfe of Cloranye	Three score & eighteene Acres	Arab Past Mead	075:00		7:00:00
		919 Acrs				

The said lands weire in the years 1640 held as the inheritance of Henry Masterson Protestant

Bounded on the east with OwenGormon on the west wth Pluncketts and in the Parish of Arcklowe, with Kilpatricke on ye north and with the maine sea on the south

The soile will yeild wheat and barly and oates

¹ In text the letter r is underlined and "So" written in margin.

13

BARONY OF GOREY

Sr Thomas Esmond Papist	Moykoyll & Barroge	Two hundred Acres	Arab Past } unwood Mead	140:00 051:00 009:00		25:00:00
estimate	Carandarogh & Caranaltarogo	fourescore & tenn acres	Arab past } Mead	084 : 00		9:00:00
	Agheare Kilbegnett Taghcurye & Ballymaca	Two hundred Acres	Arab Past } mead	190:00 010:00	-	26:00:00

KILGORMON

All the last within mentioned lands weire in the yeare 1640 held as ye inheritance of Sr Thomas Esmond Papist. Bounded on the north with Owengormon, on the south with the maine sea one ye east wth ye hill of Torchill and one the west with Kilkeavan

The soyle yeilds wheat and oates and some barly

The	number of acres contained in this parish are	7
	one thousand foure hundred & nine Acres	5

Arab]	1269)		
Past f Mead Wood	0084	In all	1409

Kilkeavan Parish

THE DESCRIPTION OF ITS MEETES AND BOUNDS.

from the bottom of the great Hill of Torchill unto Inch, From thence through the Hill of Knocktyan hill on the east

The said Parish begineth at ye Tochar under along to the River of Bann on the west Thence Timcurie in the Parish of Kilgorman on the south along the river of Bann to the brook of ffintrochan Thence to Glan¹ the northeast so along to the Aghnegeragh to the north side of the parish of Bridg of Gorie from thence to the topp of Torc-

Proprietors	Denominato	Number	Profitable	Unprofitable	Value in
names	of land	of Acres	land	land	1640
S [*] Thomas Esmond Papist	The halfe of Corncrobin & Ballylacie	Two hundred Acres	Arab 180:00 Past Mead 010:00 Wood 010:00	and and a	23:00:00

KILKEAVAN

Number of Profitable Proprietors Denomination Unprofitable Value in of land Acres land land names 1640 Foure hundred. Sr Thomas Ballelyne Arab 381:00 [£] Esmond Cullenoghe & Acres Past 40:00:00 Papist Tomnehely mead 009:00 undrwood oio : oo

16

15

PARISH OF KILKEAVAN

20 Jun : 44	Kilkeavan	Three hundred Acres	Arab 300:00 Past		[£] 26:00;00
A ruin'd Castle Esmond Papist	Ballynesraha	Two hundred Acres	Arab Past meado 009:00		18:00:00
Lasha water and a start of the	Clonsillagh	Three hundred Acres	Arab 290:00 Past } mead 010:00	es an eller be the armet offer	ab the courts
Acres	Tineknucker	five hundred Acres	Arab Past } 495 : 00 Meado 005 : 00		40:00:00
A mano ^r	Corcanan	One hundred and twenty Acres	Arab Past } 106:00 Wood 010:00 Mead 004:00		12:00:00
house & Castle ruined	Limbericke Tineshinagh & Teilnerin	Two thousand Acres	Arab Past. } 1938:00 Mead 0012:00 Wood 0050:00		200:00:00
		3820 Acres		Antib a ve	from the sta

The said lands weire in the yeare 1640 held as the Inheritance of Sr Thomas Esmond Papist.

Bounded on ye east wth Torchill on the west with Ballynecrenge one the north with ye River of Bann and one the south with Coulenegloose

The soile yeilds rye and oates

	and the second second	KILKEAU	VAN		17
Proprietors names	Denominatio of land	Number of Acres	Profitable land	Unprofitable land	Value in 1640
Francis Wafer & Abraham Strang Papists	Aske & Toberduffe	Three hundred ninety and seven Ac ^r	Arab Past Mead 010:00	Unpro o20:0	30:00:00
r obiere		397 Acrs	ligentity to that side it	tion and the second	with the fill of fermotives.

The said lands weire in the yeare 1640 held as the inheritance of Francis Wafer and Abraham Strainge Irish Papists Bounded with Ballynloghan on ye east wth Killenan on the west wth Clonsillagh on ye north and with Ballinglan on the south

The soile yeilds rie and oats.

Garrot me Edmond & Owen me Tirlagh Kinshelagh	Ballinloghan	Threescore & seaventeen Acres	Arab Past. }	077 : 00	d'term ID	7:00:00
Iris Papists		77 : Acrs				Profestica

The said lands weire in the yeare 1640 held as the inheritance of Garrot meEdmond and Owen MeTirlagh Kinshelagh Irish Papists.

Bounded on the north with the Aske on the south with Killmure on the east with Clountie and on the west with Ballategin

The soile yeilds Rie and Oates.

BARONY OF GOREY

Mr. Edward Chichester Protest ^{nt}	The halfe of Kilmur & Ballinglan	Two hundrd Acres	Arab Past Mead	192 : 00 008 : 00		24 : 00: 00
		200 Acr			ine a	

The said land weire in ye yeare held as the inheritance of Mr. Edward Chichester Protestant

Bounded on the south wth Ballynecargie wth Tyncurie on the east on the west wth Ballyloghan, and with ye Ask on ye north

The number of Acres conteined in this Parish are four thousand foure hundred and four- teene whearof	Arrab Pastu Mead Wood	4577 0058 0099	4694 in all.	
	wood	00995		

Kilmakelloge Parish

18

THE DESCRIPTION OF ITS MEETES AND BOUNDS

Cullishell one the west from thence along that Glanmore on the northwest where it began

The said parish begineth at Glanmore and Brooke to William Reagh his floard on the east. from thence by a ditch along to the brooke of Thence to Knocksauine and so directlie by the Gory-beg on the northwest then along the said brooke to the Church of Killmakelloge on the brooke to Toberisa, and so to the Brooke of south east Thence to Aghdave And then along to

Proprietors	Denominatio	Number of		fitable	Unprofitable	The value
names	of land	Acres		and	land	in 1640
Lord Mountnorris	Gorie Allius	Two hundred	Arab	185:00		[£]
& others	Newberrie	Acres	Mead	015:00		30 : 00 : 00
-		200 Acrs				

The said towne of Gorie was formerly a Corporation now ruined and belonged to severall proprietors vizt the Lord Mountnorris, Sr Adam Loftus, Sr Wm Parsons &c who weire burgesses for the same The land is bounded on the west with the Hill of Gorie north with the land of Bellitegin, south with the land of Clonatim and one the east with Garridermottore.

		KILMAKE	LLOGE		-	19
Proprietors names	Denomination of land	Number of Acres	Profitable land		Unprofitable land	Value in 1640
William Plunkett Protestant	Clonatin & Adghdawe	Two hundred Acres	Arrab Pasture Meado	} 180 : 00 020 : 00		25:00:00

The said lands weire in the yeare 1640 held as the inheritance of William Plunket Protestant

Bounded one the south with Kilmurie and one the east wth the land of Milltowne one the west with Gorie, and on the north wth Ballaghteigin

The soyle yeilds rie and oates

16

PARISH OF ROSMENOGE

a fiort in repaire & Protestant a decayed Mill	Goriebegg & Ballowenbegg	One hundred Acres	Arab Pastu Mead 010:00 Undwood 010:00	15:00:00	
		Tomredy & the Hill of Gorie	Foure hundred Acres	Arab Past } 400:00	38:00:00
			500 Acres		

The said lands weire in the yeare 1640 held as the inheritance of Abell Ramme Protestant

Bounded on the west with the land of Cullishell, on the north wth Kreagh south with the streame of Gorie and on the east wth Gorie.

The soile will yeild rie and oates.

Edward Chichester Protestant	Cultincurie	Fourescore	Arab past. } mead Wood	65:00 06:00	9:00:00
		80 Acrs	Wood	09:00	

The said lands weire in the yeare 1640 held as the inheritance of Edward Chichester Protestant

Bounded on the south with the lands of Rahingurin, East with the Lands of Kilmuick west with the lands of Clonatim and on the north wth Toberduffe

The soile yeilds rie and oates

The number of Acres conteined in this Parish) are nine hundred foure score Whearof

Arab }	910 J
Mead	051
Wood	019

o80 in all.

20

Rosmenoge Parish

THE DESCRIPTION OF ITS MEETES AND BOUNDS

The said parish begineth at Clearksbridg and Sleavgline on the west Thence along the Hill to so by a brooke to Pouldister And thence along the Barnroney and then by a brooke to Tomlico so to brooke to the stream of Lasky and to the Mill of Cranetrigoule one the west Thence to the brooke Monyseed on the northwest Thence along the of Ballitemae, and through Dramnecarrick along brook to Mon. Thence through the moore to to the River of Bann, Then along the said River Dericarragh and thence in the topp of the Hill to to Clearkesbridge wheare itt begann

Proprietors names	Denominatio of land	Number of Acres	Profitable Land		Unprofitable land	Value in 1640
						[£]
	Rosemenocke &	Nine hundred three score &	Arrab } Pastu }	902:00		80:00:00
	Moyngbeahea	two Acrs	Mead	005:00		
Thomas Masterson Irish Papist			Wood	055:00		
	Iland and Bollytibott	Two hundred & foure score	Arab Pastu }	250:00	in the second	
		Acres	Wood	030:00		
	Bollinegrangeall & Caricklegan	Two hundred Acres	Arab Past }	190:00		15:00:00
	and the second s		Wood	010:00		
		1442 Acrs				

The said lands weire in the yeare 1640 held as the Inheritance of Thomas Masterson Ir. Pap.

Bounded on the east wth Camollin lands, with Toberbride in the Parish of Carnowe one the west with the town of Caran on the North, and with Ballincurin in ye parish of Tome on the south.

The soyle yeildes rie and oates.

AUSHEAUG						2.1	
Proprietors Names	Denomination of Land	Number of Acres	Profitable Land		Unprofitable land	Value in 1640	
Henry Masterson Prot-stt	Clonemanaghmore Knockbrande	Three hundred Acres and twenty	Arab Pat Wood	240 : 00 050 : 00		24:00:00	
	Raghinconogher	One hundrd 420 Acrs	Bogg Arab	030:00		10:00:00	

DOGNENOG

The said lands weire in the yeare 1640 held as the Inheritance of Henry Masterson Protestant

Bounded on the east with the Scroole, west with Askekile in the Parish of Killinhugh with Ballymorrischam, one the north and south wth Ballytibbott

	the solie years he and oates
Ine	number of acres conteined in this Parish]
	are one thousand three score and two & }

Arab } Pastu {	1712 }	1862	in	all	
Mead	0005				
Wood	0145				

[Toime Parish]

THE DESCRIPTION OF ITS MEETES AND BOUNDS.

lyeth in the Barrony biginne at Barngigh and Bunleany, so along the Brooke of Leanagh unto thence through Cromlin to the River of Bann, the floard of florlagh on the east side from thence Then along that River unto Carraghtomnelan on by the streame and bogg of florlagh to Tinvellen the west, From thence to the brooke of Bollye on the south east, thence to ye foard of Ballaghvea, and along the said Brooke to Askekill thence so by a Boooke to Killuragh, and from thence to through a Wood to Bealtriagh. From thence Barnegee, on ye east wheare itt begann it goes by a ditch and brooke to the River of Bann

The bounds of as much of the said Parish as one the northwest, Then by the said river to

TOIME						
Proprietors Names	Denomination of land			fitable nd	Unprofitable land	Value in 1640
Thomas Masterson Papist	Ballinrie & Ballishane	Two hundred Acres	Arab Past Wood Mead	165 : 00 025 : 00 010 : 00		[£] 20 : 00 : 00
A mortgage to Mr. Plunkett one Ballynrie ¹	Ballyduffe & Caraniclockan	Three hundred Acres	Arab Past Wood	270 : 00 030 : 00		30 : 00 : 00
Site Laity Hile	Tomecoile	One hundred Acres	Arab Past Wood Mead	77:00 15:00 08:00		12:00:00

The said lands weire in the yeare 1640 held as the inheritance of Thomas Masterson Papist

The fowre first are bounded on the west with the land of Cloinhanrick north with Rosenanogge south with Ballineheilins and one the east with Tonne Tomcoile bounded on the west with Ballyotragh, north with Tobbeerenerine south wth Ballymenan and on the east wth Ballyredigh

The soile will yeild rie and oates.

¹This note appears in an uncaptioned column appearing after that for "Unprofitable Land"; except for one other similar item on p. 10, this column is blank throughout the text.

PARISH OF TOIME

W ^m Plunkett Protestant	Ballyncolly Ballincury Knockaneha	Three hundred Acres	Arab Past } Mead Past	285 : 00 010 : 00 005 : 00	30 : 00 : 00
	Ballaghclare Ballintlea Tonne	Three hundred Acres	$\left. \begin{array}{c} { m Arab} \\ { m Past} \\ { m Mead} \end{array} \right\}$	295 : 00 005 : 00	30 : 00 : 00
	in in in in	600 Acrs	/	and the second	

The said lands weire in the yeare 1640 held as the inheritance of Wm Plunkett Protestant

Bounded on the west the Grange and with the River of Bann on the northwest wth Cloghteskin on the south, and on the east with Balliclare

The soyle will yeild rie and oates

TOIME

Proprietors Denomination Number of Profitable Unprofitable Value in Land Names of land Acres land 1640 Ballaghclogh Three hundred Arab] 290:00 Ballyogullin Acres Past 30:00:00 Lord Mountnorris & Grange Mead 010:00 Protestnt Cloghleoge Four score and Arab 80:00 foure Acres Past Mead 04:00 9:00:00 384 Acrs

The said lands weire in ye yeare 1640 held as the inheritance of the Lord Mountnorris Protestant

Bounded with Melshocke on the North, wth Ballaghclare on the east on the south wth Clounmoore, and on the west wth Cranecreagh

The soile yeildes rie and oates

Henerie Masterson Protestant	The halfe of Ballioughteragh & Cloumore	Two hundred and twelve Acres	Arab Past } Mead	197 : 00 015 : 00	 20:00:00
	A Description of the	212 Acres			 - 1 -

The said lands weire in the yeare 1640 held as the inheritance of Henerie Masterson Protestant

Bounded on the west wth Coranecrenagh one the north wth Ballyogullin on the South wth Tomcoyle, and with Ballinredy on the east. The soile weilds rie and cates

The solie years he and baces				
The number of Acres conteined in this Parish) are one thousand seaven hundred foure >	Arab }	1659	In all 1796.	
score and sixteene Whearof	Mead	0062		

BARONY OF GOREY

Leskin Parish

THE DESCRIPTION OF ITS MEETES AND BOUNDS.

extending itselfe from thence unto Carrigpuckie so to Rahenearla, Thence to Barnegee on the North side from thence one the topp of the hill along to Barnballyhasty, thence to Kilenorrow so by the small brook to the foard under Ballyogullin on the west Thence along the brooke to Tullobegg, one

The said parish begineth at the foard of Aghgany the southeast then along the said brook to the ford of Forlagh one the east. Thence along the streame and Bogg to Ballyfarnock, thence through the wood to Owenduffe, and from the said Owegduffe to Owenvara on ye southside. Thence alonn the said river of Owenvara to the foard of Aghany.

	Proprietors Names	Denominatio of land	Number of Acres	Profitable Land	Unprofitable Land	Value in 1640
A Castle a Manor house & Mill ruind	William Plunket Protestant	Cloghneskin & Cane Tobernerine	Seaven hund ⁴ fourescore & nineteene Acres Two hundred three score and sixteene Acres	Arab Past Mead779:00 020:00Arab Past Mead266:00 010:00		[£] 80 : 00 : 00 25 : 00 : 00
	-	Ballincurry & Moynsleave	Three hundred fourscore and fifteene acres	Arab 380:00 Past 010:00 Wood 005:00		35 : 00 : 00
			1470 Acres			1

The said lands weire in the yeare 1640 held as the inheritance of W^m Plunkett Protestant

Bounded on the west the parish of Toine North with the river of Banne South with Killowen and on the east with Tomecoyle

The soyle will yeild rie and oates

LESKIN PARISH								
Proprietors Names	Denominatio of land	Number of AcresProfitable landUnprofitable Land						Value in 1640
Wm Plunkett Protestant	Ballymeanans & Moyngnellan	Five hundred Acres and thirty eight	Arab Past Mead	518 : 00 020 : 00	-	[£] 50 : 00 : 00		
		538 Acres						

The said lands weire in the yeare 1640 held as the Inheritance of William Plunket Protestant The said lands are bounded with the same meetes together wth the last within mentioned lands of the said William Plunkett

Thomas Masterson	Clonveran	Fourty and seaven acres	Arab } Past } Mead	43:00	5:00:00
		47 Acres	mead	04.00	_

The said lands weire in the yeare 1640 held as the inheritance of Thomas Masterson Papist

Bounded on the west wth Tomcoyle on the north wth Moyngnellan south with Owenvara, and on the east with Ballinemonagh

The soile yeilds rie and oates.

PARISH OF BALLICONOWE

Henery Masterson Protestant	The halfe of Clonmore	Fiftie Acres 50 : Ac ^{rs}	Arab Past Mead Wood	40 : 00 05 : 00 05 : 00	5:00:00
--------------------------------	--------------------------	---------------------------------------	------------------------------	-------------------------------	---------

The said lands weire in the yeare 1640 held as the inheritance of Henery Masterson Protestant

Bounded on ye west with Ball oughterragh north with Tobernerin, south with Crancroer and one the east with Bollinreadie

The soile yeilds rie and oats

The number of Acre Parish are two thous		Arab Past (2026	In all 2105
and five	Whearof 5	Mead Wood	0069	

Balliconowe Parish

THE DESCRIPTION OF ITS MEETES AND BOUNDS.

conowe on the east so by the river of Owen Varra along the streame Owenbegg to Ullinoge from to Owenduffe then by the said Owenduffe to Bally- thence by a small gutter to the River of Owenvarra fernocke, thence along the streame to the foard on the southeast then along ye said River to the of Forlagh on the West and from y' foard to Bridg of Balliconowe on the north.

The said Parish begineth at the bridg of Balli- Newditch from thence directlie to Owenbegg so

Proprietors names	Denomination of land	Number of Acres	Profitable land		Unprofitable land	Value in 1640
	Ballyconowe Ballynemony Corancoer	Five hundred Acres	Arab Past Wood Mead	430 : 00 050 : 00 020 : 00		[£] 50 : 00 : 00
Chomas Masterson Papist	Ballyduffe Tomgarowes Ballywilliamore	Three hundred & foure score Acres	Arab Past } Mead Wood	362 : 00 010 : 00 008 : 00		35 : 00 : 00
	Ballynemoynge Balliteige Caranorth Ballintlery Ballynekilly	Five hundred Acres	Arab Past Mead Wood	470 : 00 010 : 00 020 : 00	T	58:00 00
	Ballicarroll	Foure score and nine Acres	Arab Past Wood Mead	73:00 10:00 06:00		7:00:00
		1469 Ac:				
		BALLICO	NOWE			27
Proprietors Names	Denomination of land	Number of Acres	Profi		Unprofitable Land	Value in 1640

All the last within mentioned lands weire in the yeare 1640 held as the inheritance of Thomas Masterson Papist Bounded on the west with Ballynecargie North wth Clounmore, south wth Balliwalter and East with Tomgady

BARONY OF GOREY

Aeneas Kinshalagh Ir. Papist	Ballincarge & Smithstowne	Three hundred Acres	Arab Wood Mead	280:00 010:00 010:00	30 : 00 : 00
---------------------------------	------------------------------	------------------------	----------------------	----------------------------	--------------

The said lands weire in the yeare 1640 held as the inheritance of Aeneas Kinshalagh Irish Papist

Bounded on the west wth Ballymoore North with Clanmoore, south wth Ballywilliamor, & on the east wth Ballyduff.

Anthony Cavanagh Ir. Papist	Ballinredy &	Two hundred Acres	Arab Past. }	140:00	
	Bollyfinge		Wood Bogg }	050:00	20:00:00
			Mead	00:010	

The said lands weire in the years 1640 held as the inheritance of Anthony Cavanagh Ir. Papst.

Bounded on the west with Ballywilliamore, wth Tomgarowe on the North South with Ballycarroll, on the east with the streame of Owenbeg.

The number of Acres conteined in this parish are one thousand nine hundred three score & nine.	Arab Past Mead Wood	1755 0066 0148	In all 1969.	
	Wood	0148		

Part of Monemoling Parish

THE DESCRIPTION OF ITS MEETES AND BOUNDS.

The bounds of as much of the said Parish as lieth in this barony begin at the Mill of Kilcorckie, thence along against the brooke unto Monmore on the North west, from thence along the Brooke to Kilcoulsie streame on the West, then along the said streame and Moore to Cosbeanecarine on the south west from thence along the land and Valey and for the most parts by a Ditcn to the end of Knocknemalaght Ditch so to Askam^omonegar on the south West, Then along the said Gutter

or sinck to the streame of Bonrie, And by ye said streame to ye river of Owenvarra in the midst of Boggbourie on ye south east And from thence wth ye said River of Owenvara to the Castle of Tomduffe on the east. From thence along by a ditch & brooke to Storns. Thence in ye bottome to Owenbegge on ye north soe downe the said streame to the Mill of Kilcorkie where it first began

28

Proprietors names	Denomination of Land	Number of Acrs	Profitable land	Unprofitable land	Value in 1640
Anthony Kavanagh Irish Papist	Kildoude, Culbegg Culleinstyrea Molanreagh Tranbaghteele Kildromen Knockduffe &	Seaven hundred three score and eight Acres	Arab & } 748:00 Past } Mead 020		[£] 79 : 00 : 00
	Knocknemalaght	768 Acr			

The said lands weire in the yeare 1640 held as the inheritance of Anthony Kavanagh Irish Papist. Bounded on the west wth Balloughdrolan north wth Balliwollogh South with Killcorkie and on the East with Courte The soyle will yeeld rie and oates.

PARISH OF MONEMOLING

Barnaby Kavangh Irish Papist	Ballinvallie	One hundred & seaven Acres	Arab Past } 103:00 Mead 004:00		10:00:00
		107 Acr		-	
	west w th Ballinesra, v		ritance of Barnaby Kav e north with Lasglashin		
Proprietors	Denominatio	Number of	Profitable		
Names	of land	Acres	Land	land	Value in 1640
Griffin Kenshalagh Ir: Papist	Ballynesragh & Ballintoice	Two hundred Acres	Arab Past } 191:00 Mead 006:00 Wood 003:00		[£] 20 : 00 : 00
Bounded on the			itance of Griffin Kensh Ballevalleron the sout		
Edmond Kenshalagh Ir Papst	Curaghtoban & Lasglasin	One hundred & sixteene Acres	Arab Past 090:00 Undwood 016:00 Mead 010:00		12:00:00
Sr Walsingham Cooke Protestn [‡]	Cullentreagh Anagh Curaghduffe & Ballinedromens	Four hundred & fourty Acres 440 Ac	Arab Past 375:00 Undrwood 035:00 Mead 030:00		49 : 00 : 00
	west w th Ballinvalley	to held as the inher , with Culbegg on th	ritance of Sr Walsingha ie north south w th Owe		e east with th
	1	MONEMOLI			30
Proprietors Names	Denominatio of land	Number of Acres	Profitable Land	Unprofitable Land	Value in 1640
Tho. Masterson Papist	Monegreneis	foure hundred Acres	Arab Arab A00 Past		[£] 40 : 00 : 00
		400 Acrs.			
	1	1		erson Papist.	

BARONY OF GOREY

Part of Kiltriske Parish

THE DESCRIPTION OF ITS MEETES AND BOUNDS.

The bounds of as much of the said Parish, as on the south east so along the said brooke to lyeth in ye Barony begin at Aghnecrigh, thence Lesseingea on the south, thence along the meare along against ye River of OwenVarra unto Bourygerron on ye west from thence by a ditch to Culroe meare on the east then by the said ditch and gutter to the brooke under Kiltriske Church

Sr Morgan Kavaghnagh Ir Pap st	Ballaghny & Ballycarane	Three hundred & fifty Acres	Arab Past } Mead Wood	334:00 010:00 006:00	34:00:00
	-	350 Acrs	Wood	000.00	

The said lands weire in the yeare 1640 held as the inheritance of Sr Morgan Cavanagh Irish Papist. Bounded on the west wth Anagh on the north wth Parkenshooke, south with Brues and on the east with Ballagh

		KILTRIS	KE		31
Proprietors names	Denominatio of land	Number of Acres	Profitable land	Unprofitable land	Value in 1640
Sr Walsingham Cooke Protestant	Kiltrisk Knockydaucke Cullentrendell Ballyart Carandonel Corbally Glantiffin Knockdell Tullybegg Mongan Banockroe Poulcomiske Ballycourategh Colastinick	F ve hundred Acres 500 : Acrs	Arab Past Wood Bogg Mead o40:00		[£] 60:00:00

The said lands weire in the yeare 1640 held as the inheritance of Sr Walsingham Cooke Protest^{nt} Bounded with the bogg of Bogry on the west, wth Ballaghne on the north south with Clonedange and on the east with Cooleroe.

The soile will yeild rie and oates.

Lord Mountnorris Protest ^{nt}	Ballym ^e molin Glongny & Ballynestadagh	Two hundred & fourty Acs	Arab Past } Mead underwood	212:00 020:00 008:00	25:00:00
		240 Acrs.			

The said lands weire in the yeare 1640 held as the inheritance of the Lord Mountnorris Protest^{nt} Bounded on ye west wth Balaghye, north wth Ballyredmond south with Ballynemoyne and on the east with Monecligh

The number of Acres conteined in this Parish are one thousand four score and Tenn whearof M	Past } 956 Past } Nead 070 Vood 064	In all 1090	
---	--	-------------	--

PARISH OF KILCORMOCKE

Part of Kilcormocke Parish

THE DESCRIPTION OF ITS MEETES AND BOUNDS.

The bounds of as much of the said Parish as lyeth in this Barony begin at the Togher of Balliorlmore thence along the River on the east to the Brooke through the Moore and wood to the to Aghnegully on the east, from thence on the ffoard of Ballygarraltduffe on the west from thence brooke to the River of Owenduffe on the southeast, along the brocke to ye River of Deere on the North- And then along the said River to the Togher of west Thence along ye river to Aghnemooke on the Ballyorlimore on the south wheare it began.

west side of Moyagh, from thence along the Valley to the Highway one the west, then from that way by a brooke valey and ditch, through the more

Proprietors Names	Denominačon of Land	Number of Acres	Profitable Land		Unprofitable land	Value in 1640
Thomas Masterson Papist	Ballicargin & half of Tobergeall Bollyneaheny Knockneskagh Moyagh Ballitrassie Knockevacka	foure hundred three score & fifteene Acres foure hundred Acres	Arab Past } Mead Arab Past }	467 : 00 008 : 00 400 : 00		[£] 40 : 00 : 00 30 : 00 : 00
	1	875 : Acr:				

The said lands weire in the yeare 1640 held as the inheritance of Thomas Masterson Papist.

Bounded on the west with Iffernocke on the north wth Ballintrogher, on the south with Mollanreagh and on the east wth Balliorlimoore

The soile yeilds rie and oates.

KILCORMOCK

Unprofitable Proprietors Denomination Number of Profitable Value in names of land Actes land land 1640 Lord Mountnorris Kilculssie & Three hundred Arab 1 28:00:00 300:00 Protestant halfe of Acres Past (Tobergeall 300 Acres

The said lands weire in the yeare 1640 held as the Inheritance of the Lord Mountnorris. Protestant

Bounded on the west with Bailincargie, North wth Ballireagan, south wth Monegrenie and on the east with Balliorlimore

The soile will yeild rie and oates.

Brean O Doran Protestant	Garribritt	Two hundred Acres	Arab Past } 200:00	18:00:00
		200 Acrs		

The said lands weire in the yeare 1640 held as the inheritance of Brean O Doran Protestant

Bounded on the west wth Knockneskagh, north wth Ballicorlimore, south with Owenduffe and on the east wth Ballimotagh

The soile yeilds rie and oates.

(32)

BARONY OF GOREY

A ruind Rick Edward Mill Papist	Balliorlimore	Two hundred & three score acres	Arab 260:00 Past }	30:00:00	
			260 Acres		

The said lands weire in the yeare 1640 held as the inheritance of Richard Edward Protestnt

Bounded on the west with Knockneskagh North wth Tobbergall south with Tomnebully and one the east with Garrybritt

The soile will yeild rie and oates.

KILCORMOCK						
Proprietors Names	Denomination of land	Number of Acres	Profitable land	Unprofitable Land	Value in 1640	
Andrew Doran Protestnt	Tomnebolly	Two hundred & fifty acres	Arab 250:00 Past } 250:00		[£] 25:00:00	
		250 Ac.		-		

The said lands weire in the yeare 1640 held as the inheritance of Andrew Doran Protestant

Bounded on the west with Tobergeall, north with Ballitrassie, south with Monegrenie and one the east with Balloirlimore.

The soile yeild rie and oates.

	Acres conteined in this Parish	
are one thous	and eight hundred fourescore }	
and five	Whearof	

Part of the Parish of Fearnes

THE DESCRIPTION OF ITS MEETS AND BOUNDS.

The boundes of as much of the said Parish Thence to Moneturlog and from thence ot Kilkesan as lieth in this barony beginn at Ballincargie on the on ye south Thence to Ballincargie whear it east and from thence to Tombrach on the west beganne

 $\begin{array}{c} Arab \\ Past \\ Mead \end{array} \begin{array}{c} 1877 \\ 0008 \end{array} \right\} 1885 \text{ in all.}$

Thomas Masterson Ir. Papist	Culetoyre Ballihedicke Bolecahire	Three hundred Acres One hundred &	Arab Past } Underwood Arab }		25:00:00
		foure score Acres	Past 5	180 : 00	
		480 : Acr			

The said lands weire in ye yeare 1640 held as the inheritnace of Thomas Masterson Ir Papist

The two first are bounded on the east wth Ballincargie west wth Ballintoher north with Ballynekilly and south wth Bollecahire bounded south and west wth Tombrach North with Monedurlock and on the east with Agh-Bollecreene nemoe.

The number of Acres conteined in this parish) are four hundred and foure score

 $\begin{array}{c} Arab \\ Past \\ Wood \end{array} \right\} \begin{array}{c} 43^{\circ} \\ 005^{\circ} \end{array} \right\} In all 48^{\circ}.$

A GENERAL ABSTRACT OF THE LANDS BELONGING TO IRISH PAPISTS IN YE SEVERALL PARISHES IN THE BARRONYE OF GORYE DISTINGUISHING THE QUALITIES THEREOF.

The Parishes Names	5	Number of Ac Arable & Pasture	Mead	Wood	Moore	Sande	The whole number of Ac. in each Parish	Unpro.1
Killinhue		1512	0018	051	00	00	1581	OI
Kilnenor		1365	025	025	00	00	1415	07
Inch		1490	071	106	00	00	1667	09
Arklowe		0439	015	000	00	00	0454	12
Kilgorman		0414	025	051	00	00	490	14
Kilkevan		0464	010	000	00	00	0474	16/20
Rosminoge		1342	005	095	00	00	1442	20
Toime		0512	018	070	00	00	0600	22
Leskinn		0043	004	000	00	00	0047	24
Balliconowe		1755	066	148	00	00	1969	26
Monemoling		1532	040	019	00	00	1591	28
Kiltriske		0334	010	006	00	00	0350	30
Kilcormocke		1127	008	000	00	00	1135	32
Fearnes	•••	0430	000	050	00	00	0480	34
The whole		12759	0,315	0,621	00	00	13,695	20

36

A GENERAL ABSTRACT OF THE LANDS BELONGING TO ENGLISH PROPRIETORS WITHIN THE SEVERALL PARISHES IN THE BARRONY OF GORRY, DISTINGUISHING THE QUALITIES THEREOF.

Names		Number of Ac. Arable & Pasture	Mead	Wood	Moor	Sande	The whole Number of Acres	
Killinhue		3460	049	015	00	00	3524	10
Kilpipe		0935	005	000	00	00	0940	06
Crospatrick		0630	OIO	OIO	00	00	0650	06
Kilnenor		0858	000	050	00	00	0908	07
Inch		0918	007	023	00	00	0948	09
Arcklowe		0758	036	049	00	00	0843	12
Kilgorman		0855	059	005	00	00	0919	14
Kilkevane		4073	058	089	00	00	4220	16
Kilmakeloge	1.1	0910	051	019	00	00	0980	[18], 20
Rosminoge		0370	000	050	00	00	0420	22
Toime		1147	044	005	00	00	1196	26
Leskinn		1983	065	010	00	00	2058	28
Monimolong		0375	030	035	00	00	0440	30
Kiltriske		0622	060	058	00	00	0740	32
Kilcormock		750	000	000	00	00	0750	34
The whole		18644	0474	0418	00	00	19536	

¹The unprofitable acreages are not shown, the figures appearing in this column being those of the pages at which the respective parishes appear; the correct pagination for Kilkevan is 15/17.

INDEX

AN INDEX OF THE NAMES OF IRISH PAPISTS.

			Page				Page			Pa	age
A, B, C				K.	C	le		S.			
[Cavanagh; see	Kavana	gnj		Owen mcDonell		~ ~	03	Abraham Stran	ge		17
Т).			Eneas Kinslagh Anthony Kavar		10, 27	08				
L				Edward Kavana			12	V.			
Bryan Darcy			02	Owen mcTirlogh	Kinsh	ogh	17	Edmond Vadocl	ce		02
William Doyle			07	Barnaby Kavar			28	Tibbott Vadicke			03
Winnanie Doyle			~1	Griffin Kinslagh			29	Morish Vadicke			03
				Edmon Kinslag			29	Owen Vadicke			03
					·			Roger Vadicke			03
				M.							
E.			14	[McEdmond; s		er E].					
				Thomas Masters	son	02, 22	, 25,	W.			
Sr Thomas Esm	ond		14,			26, 29,		Wadocke See V	adock	e ở	
		15	, 16	m 1 1 1 1 1			34.	Vadicke		• •	7.0
Garrott mcEdm		• •	17	Turlogh Murche			08	Thomas Wafer		• •	10
Richard Elward		••	33	Lord Mountnor	ris	**	18	Francis Waffer		••	17
					and the second second	-		and manufactures in a		-	
AN	INDE	XC	F TH	E TOWNES NA	MES	BELO	NGING	TO IRISH PA	PIST	s.	
			_								-
			Page				Page	0			Page
А.				Delementer				G.			
A sele curlling			-	Bolycreine	••	• •	3	Glandoran			~
Aghcullin		• •	2	Ballincleagh -			3	Gurtinns			2
Aghdere Arke		• •	14	Ballinecooly Ballewen			3	Guitinns		••	9
AIKC	**	• •	17	Balligarrett	11	••	3				
				Ballecroghan	1.1.1		3 7	I.			
B.				Ballynebane			8	Island			20
				Ballybradough			9				
Balliconlogher		11	11	Ballylurkan			10				
Ballybane			II	Ballydermotroe			IO	К.			
Ballyokan			II	Ballycargin			32	Killowan			2
Barroge			14	Ballyneherey			32	Killebeggs			9
Ballimacca			15	Ballintasey			32			-[Page]	
Ballylacy	**	**	15	Ballgortimore			33	Kilmekell			12
Ballylim			16	Ballehedicke			34	Kilowen			12
Ballenesraha			10	Ballycalure	1.1		36	Kilbegnett		• •	14
Ballynlaghan			17					Kilkenan		• •	16
Ballytibbott		* *	20	С.				Kildorode Kildormine			28 28
Ballenegrangeal Ballinree		••	20 22	U.				Knockduffe	••	••	28
Ballyshane	• •	• •	22	Cooleenglosse			II	Knocknemallott			28
Ballyduffe	11		22	Corrongrobbin			II	Knocknescagh			32
Ballyconnogh			26	Corrondoroge			14	Knockavanagh			32
Ballynemony			26	Carenalteroge			14				5-
Balleduffe			26	Coroncrobbin			15				
Balliawilliamore			26	Cullenogh		See.	16	L.			
Ballinemony			26	Clousilough			16				
Balliteige			26	Coreconnon			16	Limricke	11		16
Ballincrery			26	Corryclegan			20	Lasglassin			29
Ballinekelly	**	++	26	Carrymeclokan			22				
Ballycorrall			26	Clonveran	* *		25				
Ballincarge			27	Corancoer	2.4	**	26	M.			
Ballinreddy	**	+ +	27	Cooroner		× i	26	Manufation			
Ballyfinge	* *	**	27	Coolebegg	* *	P.W.	28	Moycloine Mollane Groach		••	38
Ballynevally		* *	28	Coolinsterea Corotoban			28	Mollane Groach Moventowre		••	9
Ballenesiragh		11	29		* *		29	Moycoyle	••	• •	
Ballintoeigh Ballaghanee	1	1.5	29	Culletoyre	a.a.	12	34	Moyenbeaha	••	•••	14 20
Ballikeran			30	F.				Molinreagh			28
Ballidorough			30 2	г.				MonyGreins			30
Ballycorrall			2	Forthchester	**		00	Moylough			32
			-						22		

INDEX

AN INDEX OF THE TOWNES NAMES BELONGING TO IRISH PAPISTS

(Continued)

	Page	1		Page	1			Page
P.		S.			Tomtonne			8
Dellase					Tacurrey			14
Pallace	08	Scarough [?Scarn	agh—p. 10]		Towmehely			16
		Smithstowne .		[27] .	Tinckknucke			16
					Tyneslunagh			16
		Т.			Teilnerin			16
		and the second s			Toberduffe			17
R.		Tenleskin .	1 12	2	Tomcoyle			22
		Tomcoyle .		8	Tomgarough			26
Rosemenoge	20	Tinebawne .		8	Tobergeall	•••	••	32

(39)

AN INDEX OF THE NAMES BELONGING TO ENGLISH PROTESTANTS.

Α. Page | Page В. W. Ballimacury .. 24 1.1 C. Ballincanan 25 Sr Edward Wingfield .. 4, 6 Ballenendromens . . 2917, 19 Ballyart Sr. Edward Chichester 31 . . Sr. Walsingham Cooke Banke Roe · · 31, 29 31 Balliacouraleigh 31 Index of Townes Names belonging to Ballinmeolin ... 31 D. English Protestants Ballinstadagh 31 Page John Doyle ... 13 A. . . Bryan O Doran ... 33 Andrew Doran .. 34 Aghnalimynee * * C. 4 Askehill ... 4 E. Anagh Cullgshell Y 4 Askefunsin ... 7 Creagh ... 5 Aghdawe Comerduffe Lord Esmond 19 6 ... Anagh Lord Esmond & al Curaghnebrockney .. 29 6 .. 18 Culroe 12 B. Clonrany ... 13 F. . . Clones ... 14 . . Ballingarie I Castletowne Mathew Foard 14 7, II Ballimnge 1 Clonrange ... 14 Ballinrahin Clonatim T 19 . . H. Ballicullan Cultimcurie 4 . . 19 Ballifarrell Clonemanaghmoore .. 4 21 Henery Masterson 5, 13, 14, 21, Balliloskie Cloghlegge .. 5 23 23, 25 Balliloghnan ... 5 Cloumoore ... 23 Ballinebarren 0. 6 Cloghneskin 24 ... Balliasknescornrie ... 6 Cane ... 24 ... Ballingormen ... 6 Cllunemoore O Doran; See Doran 25 ... Ballifada Cullintreagh 78 20 Ballikitty Curaghduffe 29 M. Ballicroney 8 Cullentrendell 31 Ballimortagh 12 Corandonell . . 31 Lord Mountnorris Ballyleene 5, 23, 31, 33 12 Corbally 31 .. Joseph Myles IO Ballyteige 13 Collastunke 31 Ballyogullin 13 P. Ballinecree I4 Ballinglan 17 G. Walter Plunket Ballowenbegg I . . 19 ... Ballintolle William Plunket 12 22 Gore; alis Newborough 18 Ballincury Goriebegg .. 19, 22, 24, 25 22 IQ Ballaclare 22 Hill of Gorie 19 Ballintlea Ballaghelogh Ballyogullin Grainge 22 23 R. 23 Glantiffin 33 23 Glongany 31 .. 5, 19 Ballioughteragh ... Abel Ram Garryvritt . . 23 ... 31

AN INDEX OF THE TOWNES NAMES BELONGING TO ENGLISH PROTESTANTS.

				(Co	ontinued)						
	K.				L.		1	Paulsconiske	-		31
Killmichell			I	Leyran			4				5-
Killinhugh			5	Logan			4		R.		
Killcassell			6					Rathperice			7
Killmekadocke	**		12		M.			Rahinconogher			21
Kilmure			17								
Knockbranden			21	Mongan		4	, 3I		Τ.		
Knockaneha			22	Monseede			5	Tomshittagh		44	14
Kiltriske			31	Monerobbin			7	Tomredy			19
Knockydanke			31	Motybane			14	Tonne			22
Knockdall		**	31			- (Page	40)	Tobernerine			24
Kilcullsie			33	Morregarough			14	Tallebegge			31
				Monesleane			24	Tobergeall	4.2		33
				Mounghellan	**	1.1	25	Tomnebolly		**	34

AN INDEX OF THE CASTLES, MILLS WEARES, CHURCHES, ABBYES & STOREHOUSES on the severall townes & landes formerlye belonging to Protest^s and such of the saide Castles, Mils, &c. as are not tenantable are marked with ye letter R.

Townes Nam	les	Castles	Mills	Weares	Churches	Abbeyes	Storehouses	
Ballinow		oi R	02 R	00	00	00	01	Page 11
Balinebarny		or R	00	00	00	00	OI	06
Clogneskin		or R	oi R	00	00	00	00	24
Goribeg		00	oi R	00	00	00	00	19
Moneside		OI R	oi R	00	00	00	00	05

AN INDEX OF THE CASTLES, MILLS, WEARES, CHURCHES, ABBEYES, & STOREHOUSES on the severall townes and landes, formerly belonging to Irish Papists & such of the said Castles &c as are not tenantable are marked with the letter (R) for a Ruine.¹

Pallice	 01	OI	00	00	00	00	08
Limbricke	 oi R	00	00	00	00	00	16
Balicnokan	 00	02 R	00	00	00	00	II
Balioctimore	 OI R	oi R	00	00	00	. 00	33
Balinesra	oi R	00	00	00	00	- 00	16

WEXFORD, JANUARY 29, 1654.

I doe attest the aforementioned Survey of Gorie and the liberties thereof to be according the neerest estimate in each particular that could be obteined by us both from the Jurye and other the Best information and observation wch we had or could procure the same being carefully examined is returned by me.

Ed Readinge

A true copy. M. J. MCENERY,

15th November, 1909.

41

¹There is an uncaptioned column in the text, after that for "Storehouses" which is blank save for the return "oI R" at "Limbricke" page "16."

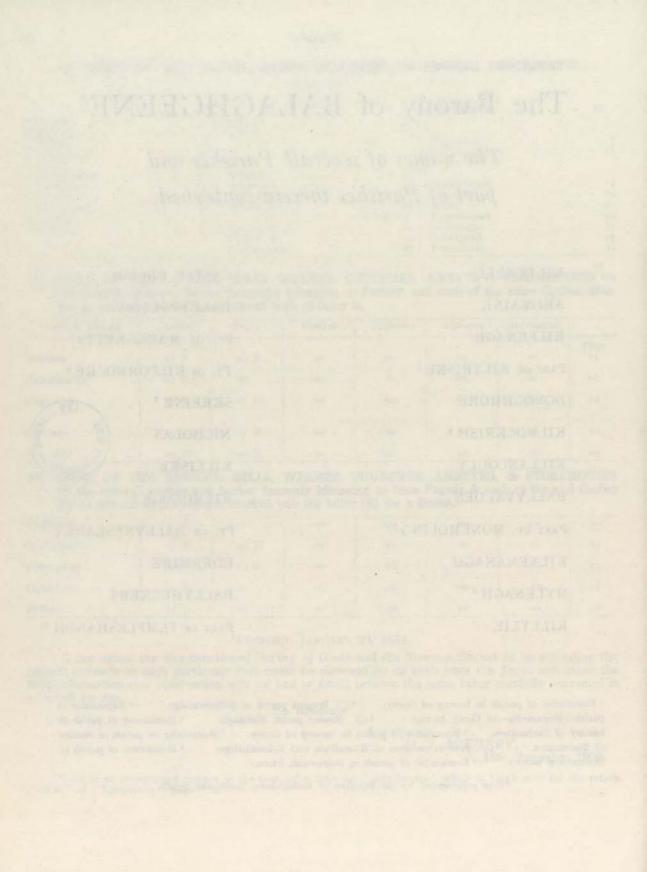
The Barony of BALAGHGEENE*

The names of severall Parishes and part of Parishes therein conteyned.

KILTENELL ARDMAINE KILLENAGH PART OF KILTRISKE ¹ DONOGHMORE KILMOCKRISH ² KILLANCOULY BALLYVALDEN PART OF MONEMOLING ³ KILNEMANAGH MYLENAGH ⁴ CASTLE ELLISH BALLYVOLLOWE PT. OF MARGARETTS ⁵ PT. OF KILCORMOCKE ⁶ SKREINE ⁷ NICHOLAS KILLISKE KILMOLOGE ⁸ PT. OF BALLYNESLANEY ⁵ EDERMINE BALLYHUSKERT PART OF TEMPLESHANON ¹⁰

¹ Remainder of parish in barony of Gorey. ² Cf. Present parish of Kilmuckridge. ³ Remainder of parish—Monamolin—in Gorey barony. ⁴ Cf., present parish Meelnagh. ⁵ Remainder of parish in barony of Shelmaliere. ⁶ Remainder of parish in barony of Gorey. ⁷ Remainder of parish in barony of Shelmaliere. ⁸ Cf., present parishes of Kilmallock and Killmakilloge. ⁹ Remainder of parish in Scarawalsh barony.

*Now represented by the baronies of Ballaghkeen North and South.



The Generall Discription of the Barony of Balakeen (als Ballaghgeene)

With the meets and bounds thereof :--

The said Barony lyeth directly North from the Castle of Wexford the nearest part of it distant foure miles, Begining at Barnestacky joyning with the Ocean where boates used to land And from thence doth it meere wth Killmechowe (being in the Barony of Sheelmaleere) Northwest in a valley to the Road of Barnebory thence eastward the road to a valley called Glanstoinine thence northwest that Glanne to a Logh Doulogh then athwart that Logh to Clashnecarne from thence Westward to a By-way on the Northside of Loghnebeist so along that way and a moore to Crosseart And from thence by a ditch to a Brooke leading to ye foard of Ballihow (which meereth betwixt Sheelmaleere Barony and Ballaghgeene, Sheelmaleere standing south of it) And so along northwest against a little Brooke to Aghcargin thence still against that Brooke to Aghfarney wch meereth wtih Kilcorily (being of Sheelmaleere Barony and standing south from that ffoard) Then from that foard against the Brooke along a moore westward to a ditch and by that ditch to Mulannengoure where there is a great stone thence westward to Cloghfin from whence it goes by a ditch to the Road leading to Aghneglofin in the River Sooe which meereth wth Castle Soe (being of Sheelmaleere Barony and standing south of that foord) Then along the River of (2)

Sooe to a Brooke that meereth betwixt Rahale and Toberfennogee being of Sheelmaleere Barony and standing south of that Brooke thence to Knockanimmirysin which meareth wth Monemore standing south of that part of Ballaghgeene thence to Aghoryvarney and so along the Brooke to Aghneboedumney wch meereth with Ballineslany (being part of Sheelmaleere Barony and standing south of that place) thence through Monecloghmullen to Glannenorrish and along that Brooke that runneth in that Glan to the River

C

of Slanne opposite to Ballikeoge wch standeth on the other side of the River Westward of Ballaghgeene And thence along the River of Slanne northwards to Eniscorthy from thence in the River Slanne to the Blackwater, then along that River meering betwixt Ballagheen and Scarriwalsh Barony (standing North of the said River) till it come to a Brooke that meareth with Tomnefunshoge (being of Scarriwalsh Barony) then along that Brooke to a foord called Aghcrahin, so along that Brooke to a place called Monegorroge & thence by a ditch eastwards to a little spring water that runeth into the Blackwater to a foord called Aghinemiude thence along the blackwater to the foord Aghnehenscycarry wch foord meereth with Tomnefunshoge aforesaid thence along a little spring to an old tree that meereth wth Corbally being of Scarriwalsh Barrony and standing northwest of that tree thence by a sinck northward to the Road then eastwards the Road to Barinneilart wch meereth with Ballimortagh being also of Scarriwalsh Barony and standing Northwest of that Barne, thence by a Quicksett hedge to a Brooke (that meereth wth Scarriwalsh Barony and standeth Northwest of that Brooke) and by that Brooke unto the Road betwixt Wexford and ffearnes then athwart that Road along a By-way to Barmonynecallydy meering wth Ballinow in the Barony of Scarriwalsh which standeth north of that way, thence along a moore to a foord called Aghnegully meering wth Ballygonngan (being of the Barony of Gory and standing north of that foord) then along that Brooke till it runn into the Blackwater thence against that River to the Tochor or Bridge of Aghmore, meering still with ye Barony of Gory which standeth northward of Ballaghgeen, thence still against the River to a Brooke that meereth betwixt Rahendarrige and Tomnebolly thence against that Brooke betwixt Loghneglogh and Monegreany (which standeth northward of that Brooke in the Barony of Gory) to a Road then athwart that Road and eastward by a ditch unto a double ditch, then by the said ditch three furlongs southward then eastward (3)

by another ditch to Barnevonnecurry and thence eastwards a mile to a sinck called Askyvickmorrochow-meering betwixt Court and Coulbeg (which is of the Barony of Gory and standeth north of that sinck) thence by a ditch southward into a Bogg meering with Ballinesra being of Gory Barony thence along the Bogg to the Brooke that runneth at Poulnemucky into the Bogg of Boyry which Brooke meereth with the Barony of Gory that stands northwards of it thence by that Brooke to Owenvara a River so called then against that River to the meere betwixt Couleroe and Ballinvangan then by a quicksett ditch eastward to the Road and so crosseth the Road at Barinvagan and from thence eastwards to the Land of Balliclinhue thence westward in a valley meering with Cultrendille in ye Barony of Gory thence along a Ouicksett ditch meering wth the Gleabland of Kiltriske (in the Barony of Gory) to a ffoord called Aghvaliderrigge in the River of Owencheith and so downe the River eastward to the end of the ditch of Lasighnegy where stands an old Bridge, thence up a streame to Barnegeilie meering wth Clonegany in the Barony of Gory thence by a highway to a valley on the North with the Lands of Balinestodagh in the Barony of Gory thence crosseth the River Owencheith directly to Skaghmunimore, from thence to the ffoord called Aghnecree in the River of Owenvara and along the said River three miles northward to a Well called Tobercilly from thence directly up the Hill of Carriggpuky meering with Tinknuick in the Barony of Gory, thence downe northward to a ffoord called Aghwilliamrea from thence Northward the Brooke meering with Culreisell (which standeth westward and being part of the Barony of Gory) thence on the southside of Gory drmottore and then directly eastward to a floord called Agheloige, thence northward a Brooke that meereth wth the Landes of Gory unto the Mill of Gory aforesaid thence by a High way leading from that Mill eastward to ye Streame of Killmakelloge thence northward to a place called Bealegorime, thence directly by a Quick-sett ditch meering with Kilmury in the Barony of Gory so eastward a little valley directly to Torowhill Rock unto the Topp thereof thence downe the dissent eastwards directly to the streame of Craneneile meering with Killkeave (in the Barony of Gory) and then along that Streame to ye Ocean.

(4)

THE SEVERALL INDICES

to the ensuing survey are set downe at the end of this Booke as followeth (vizt)

In the 69th Page of this booke is a Generall Abstract of the number of Acres in each Parish with their severall Qualities belonging to Irish Papists.

În the 70th Page is a Gen'all Abstract of the number of Acres in each Parish with their sev'all Qualities belonging to English Protestants.

In the 71^{st} & part of the 72^{4} page is an Alphabetical Index of each Irish Papists name And on the 72, 73, & 74^{th} page is an index of the Townes & Landes belonging to the said Irish Papists

In part of the 74, 75, & 76th page is also an Index of ye English Protestant Proprietors names wth the Landes and Townes belonging to them.

In the 77th page is an Index of the Castles, Weares, Milles, Churches, &c, on the Townes & Landes formerly belonging to Irish papists.

In the said 77th page is an Index of the Castles, Weares, Milles, Churches &c on the Townes and Landes belonging to English Protestants.

Kiltenell Parish

THE DISCRIPCON OF ITS MEETES & BOUNDES

The said Parish beginneth at the end of the Streame of Caranenilie as it runneth into the maine sea, and so up that Streame westward to the Topp of Torohill, then downe the dissent westward in the valley till it come to a smale Bogg next adjoyning to Killmory in the Parish of Killmechelock, thence to a Quicksett ditch bounding the meere of Coultynchury and so along to Bealegorum then by a ditch westerlie bounding the Land of Ballicramcluny and so streackt to Kilmechelock Streame and by the Streame that come from that untill it come to the foord at the end of a Lane thence to the High-way leading to the Mill of Gory & so turning southward of the Mill leading the Road from Gory directly unto Benock and so downe to the old Bridge of Bolleany, then downe the River untill it run into the maine sea, and so along ye Strand northward untill it come to the end of the Streame of Caranenilie where first it begun.

Proprietors names and Qualificacons	ye denominacon of each pcell of Land	the number of Acres by Estimacon	and Q	Quality Quantity able Land	The unpro fittable Lands	the value in the yeare 1640
Edward Chichester Protestant	Kildermott & Cranenilie Glanvany & Ballimahise	Two hundred Acres Two : Hundred Accres.	Arab: Wood	160 : 00 040 : 00 200 : 00		
	Ballinecarrick	one hundred Acres 500 : Acr'.	Arab: Past'	060:00 040:00		

KILTENELL PARISH

KILTENELL PARISH

Proprietors Denominacon Number proffitable unpfitable Vallue in names of land of Acres. Land Land 1640 Two hundred Arab: a decayed Ballinnony 200:00 stone Acres. house one hundred Arab: Ballicamclony 030:00 Acres Mead: 010:00 wood 060:00 one hundred Arab: 030:00 Monyaleexander Acres wood 070:00 Edward one hundred Arab: Chichester Rahinnegurrine 100:00 Protestant & fifty acres Moore 050:00 Tomsilagh Two hundrd Arab 150:00 Acres wood 050:00 A stone Kilbride and Two hundrd Arab: 150:00 house in Courtowne Acres Mead 050:00 repaire Ballicale and Two hundred & fourescore Arab: 280:00 Coulnevan Acres Knockduffe ffiftie Acr' Arab 050:00

(5)

(6)

A mill in	Knockwilin	fifty Acres	Arab:	050:00		
repaire	Beanock	three hundred Acres	Arab:	200 : 00	unp: 100	
	Ballinescartane	Three Score and tenn Acres	Arab: Moore wood	030 : 00 030 : 00 010 : 00		
A Decayed Mano [*]	The Demeanes of Prospect	ffiftie Acres	Arab: Mead:	040 : 00 010 : 00		
house		1650			100	

KILTENELL PARISH

All the said Lands within menconed were in the yeare 1640 held as the Inheritance of Edward Chichester Protestant Bounded on the east with the sea along, on the North with Kilkeavan Kilmurry and Killmackelloge, west with Gory Culishell and Tinknuicke and on the south with ye River of Owenvara unto the Ocean. The soyle with improvemt will yeild wheate, rye, barley and oates.

The number of Acres conteyned in this parish are two thousand	1
one hundred & ffifty wherof	3

(Arab: &)			
pasture:	1770	Te	-11	
{ mead:	0070 }	In	an	2150
wood	0230			
moore	0080			

(7)

Ardmaine Parish

THE DISCRIPCON OF ITS MEETS & BOUNDES.

The said parish beginneth where the River of Owenvary runs into the sea, and so up against that River to the old Bridge of Bolleny then up the said River Northward of the Parish untill it come to the foord of Ackneleackie and then rises out of the foord & River eastward to the Brooke of Ballinchillie and so crosseth southward in the Brooke of Ballimorogh till it come to the Sillock foord, thence directly to the ditch of Balliwalter and so along that ditch southward to Askennynie then along Askennynie untill it come to Ashcarrigue in Breanock then along Breanock till you crosse over to the ditch of Monyfarny eastward to Ownevoulrony thence along into ye sea where it turnes northward along the Strand untill it come to the end of the River of Ownevary where first it began.

			ARDMAINE PAR	ISH	In case of the	_
	Proprietors names and Qualificacons	ye denominačon of each pcell of Land	the numbr of Acres by Estimacon	the Quality & Quantity of pfitable Land	ye unpfitab. Land	The value in the years 1640
A Stone house Decayed	Peirce Synnott Ir: Papist	Coranvready	Three hundred Acres	Arab: 250:00 wood 050:00		

Proprietors	Denominaĉon	number of Acres	Profitable land		unpfitable land	Value in 1640
a transmission	Ballinetra	One hundred Acres	Arab:	100 : 00		And the second second
	Ballidane	One hundred Acres	Arab:	100 : 00		and the second
Peirce Synnott Ir Papist	Ballingielock	one hundred Acres	Arab:	100 : 00	-	1
Mr. Jo. a cons on this estate.	Ballinecilly	one hundred & threescore Acres	Arab: Wood	140:00 020:00		li 120 : 00 : 00
	Ballinegrane	ffourescore & nine Acres	Arab:	089 : 00		r.
	Glanridery	ffourescore Acres	Arab: Moore	015:00 065:00		
	Ballibreacan	one hundred twenty six Acres	Arab: Mead'	120:00 006:00		
when the state of the state of the		755 Acr'	-			Section 14

ARDMAINE PARISH

All the aforesaid Landes were in the Yeare 1640 held as the Inheritance of Peirce Synnott Irish Papist Bounded on the east side with the Ocean on the North with the River of Owenverra On the West with Bolleany and Ballimorregh and on the South wth Balliloskie and Ballinecurrie unto ye Ocean. The Soyle veildes Wheate, Rye, Barley & Oates.

ARDMAINE PARISH								
	Proprietors names	Denominacon of land	Number of accres	Profitable Land	unpfitable Land	Value in 1640		
	Edward MeJames Kenshalagh Ir. Papist	Bolleany	One hundred and twenty Acres	Arab: 120:00	in the second second	13:00:0		
		Con al	120 Acr'.	Constraint and	the same of	and Agained		

The said Landes of Bolleany were in the yeare 1640 held as the Inheritance of Edward Mac James Kenshalagh Irish Papist.

Bounded on the east with Ballinegelock, North with the River of Owenverra, & on the West with the same & south with Balliwalterbeg

The soyle yeildes wheate, Rye, and oates.

Owen mac Cahir Redmond Ir: Papist	Balliloskie	one hundred acres	Arab wood	60 : 00 40 : 00	08:00:0
er i tral	Personal second of	IOO acr			and and a state of the state of

The said Landes of Balliloskie were in the yeare 1640 held as the Inheritance of Owen mac Cahir Redmond Irish Papist.

Bounded on the east with the Brooke of Brenoge and on the North with a Quicksett ditch meering with Ballinegranne West with Ballinehorne and Balliwalter, & on the south with a Quick: sett ditch meering with Garrinow

The Soyle will yeild Wheate, Barley & Oates.

(8)

Oliver McGerrott Redmond	Ballinecury	Threescore Acres	Arab:	60:00:	9:00:00
Ir. Papist.		60 Acr'	-		

The said Landes of Ballinecury were in the yeare 1640 held as ye Inheritance of Oliver mac Gerrott Redmond Irish papist.

Bounded on the East wth Glanrederie, North wth Ballibreckan, on the West with the Brooke of Breanock & on the south with Monefarny.

The soyle will yeild Wheate, Rye, Barley & Oates.

	AR	DMAINE PARISI	E			(10)
 Proprietors names	Denominacon of Land	Number of Acres.		fitable	un p fitable Land	value in 1640
	Glanbarren	one hundred Acres	Arab	100 : 00	-	[£]
John Redmond	Askengarren	one hundred Acres	Arab:	100 : 00		30:00:00
Ir' Papist	Ballinvangan	ffourescore & fifteene Acres	Arab:	095 : 00		
	Monyfarny	Twelve Acres	Arab:	012:00		
		307 Acr'.				

The above said Landes were in the years 1640 held as the Inheritance of John Redmond Irish Parist Bounded on the east wth the Ocean on the North with Glanrederie and Ballinecurry West with the Brooke of Breanock & on the South wth Monganecoolen and Towrduffe The soile will veild Wheate Barley & Oates

The number of Acres conteyned in this Parish are One Thowsand six hundred ffortie & two whereof	Arab. & pasture meadow wood Moore	1461 0006 0110 0065	In all 1642.	
--	---	------------------------------	--------------	--

Killenagh Parish

THE DESCRIPCON OF ITS MEETS AND BOUNDES.

downe and from thence to the River of Ownevary that Brooke through Monmore to the Streame of then up the River southward to the Manno^r house Askenvnie and thence to a ditch that leadeth to of Tomduffe thence along the River to the floord Balliwalter which standeth on the Northside of of Aghnecry, from thence eastward between the Parish, from thence by a tree called Silock Balliachny and Parkeneshooke a little on the 7117

Northside of Skaghmonymore then turneth from the said Scagh towardes the Towne of Parkenesheoke unto the valley that meereth with Ballicaran in the Parish of Kiltriskie so downe that valley

The said Parish beginneth at the end of Glan- to the Brooke of Ownechicke, turning northwards boure into the Brooke of Ballimoragh to the Streame of Ballinekily north of the Parish and soe up that Streame to Molanchourgall, thence through a little Moore unto Glandowne, so into the River of Ownevary where it first began.

		KI	LLENAGH PAR	RISH			
	Proprietors names and Qualificacons	ye Denomination of each pcell of Land	ye number of Acres by Estimacon	res by Quantitie of		the unpfitable Land	ye value in the yeares 1640
A ruined Mannor house & Mill		Tomduffe	one hundred Acres ffiftie Acres	Arab: wood Arab:	80 : 00 20 : 00 50 : 00		10-1-1

(11)

PARISH OF KILLENAGH

	Cia Walainaham	Coolockbeg	ffiftie Acres.	Arab: wood	40:00 10:00	112	in the second second
	Sir Walsingham Cooke Protestant	The Three Rahins	one hundred and ffiftie Acres	Arab:	150 : 00		
		Killenagh	ffifty Acres	Arab.	050 : 00		
and the second	5	Balliduffe	one hund ^r d Acres	Arab:	100 : 00	notes.	1
	-	Ballwalter	three hundred Acres	Arab: wood Moore	200 : 00 050 : 00 050 : 00	-	
	and horizontaria	Monganecolen	one hundred & thirty Acres	Arab: wood	120 : 00 010 : 00	1. 11.1-51-	
			930 Acr'	aillar tan			

KILLENAGH PARISH

Proprietors Denominacion Number Profitable unpfitable Value in names of Lands of Acres Land Lands 1640 [£] Two hundred Arab: 200:00 Toureduffe & ffifty Acres Sr Walsingham Cooke 200:00:00 one hundred Protestant & ffourteen Garrynow Arab: 114:00 Acres 314 Acr'.

All the said Landes last premenconed were in the yeare 1640 held as ye Inheritance of Sr Walsingham Cooke Protestant

Bounded on the east with the Ocean from the River of Donnoghmore unto Glanahulla and then with Lands of Ballemanan, on the North with Monefarny Balliloskie & Bollnehorne West with the River of Owenvara, and on the south with Parkeneshooke, Brues and Ballinegam unto the Ocean.

The soyle will yeild Wheat, Barley and Oates.

Edward Me James Kenshalagh Ir'. Papist	Balliwalterbeg	ffiftie Acres	Arab: wood	40:00 10:00	07:00:00
	and the second second	50 Acr'.	and some	and the second	- Carteria

The said Landes of Balliwalterbeg were in the yeare 1640 held as ye Inheritance of Edward mac James kenshalagh Irish Papist

Bounded on the east with Balleany & on the North with the same on the West with the River of Owenvarra, & on the south with Argurtine

The soyle will yeild Wheate, Barley and Oates.

39

(12)

(13)

Proprietors name	Denominačon of Land	Number of Acres	Profitable Land		unpfitable Land	Value in 1640
Alexander	Rahin	ffourescore & eight Acres	Arab: wood	80 : 00 08 ; 00		[£]
Redmond Ir. Papist	Argurteen	one hundred acres	Arab wood	80 : 00 20 : 00		30:00:00
	Coulnegulin	one hundred acres	Arab wood	80:00 20:00		
	1	288 Acr'.				

KILLENAGH PARISH

The above said Landes were in the yeare 1640 held as the Inheritance of Alexander Redmond . Irish Papist. Bounded on the east with the Land of Bollemorregh, on the North with Bolleany and Balliwalterbeg on the West with the River of Owenvarra & on the south with the Land of Bollenehorne and Balliwalter.

The soyle will yeild Wheate, Barley and Oates.

Charles Redmond Ir. Papist	Ballimhorny	ffiftie Acres	Arab: Moore Wood	30:00 10:00 10:00	04:00:00
	1.41	050 Acr'.			and the second

The said Landes of Ballinhorny were in the yeare 1640 held as the Inheritance of Charles Redmond Irish Papist Bounded on the east with Balliloskie, North with Rahin & Coulnegullin on the West with the River Owenvarra & on the south with Balliwalter.

The soyle will yeild Wheate, Barley and Oates.

	I HI	KILLENAGH	PARISH			(14)
Proprietors names	Denominaõon of land	Number of Acres			unpfitable land	Value in 1640
Art Mc Quine Redmond Ir'. Papist	Ballimorogh	ffiftie & two Acres	Arab: wood moore	20:00 15:00 17:00		04:00:00
		052 Acr'.		1		

The said Landes of Ballimorogh were in the yeare 1640 held as the Inheritance of Art mac Quine Redmond Irish Papist.

Bounded on the east wth the lands of Ballinekilly, on the North with ye land of Balleany, on the West with Rahin & Coulnegullin & on the south with the land of Bollenehorne and Ballislokie. The soyle will yield Wheate, Barley & Oates.

Sr Walsingham Cooke Protestant	Parkeneshooke	Two hundred and five acres	Arab:	205:00	20:00:00
		205 acr'		_	First Participant

The said Lands of Parkeneshooke were in the yeare 1640 held as ye Inheritance of Sr Walsingham Cooke Protestant Bounded on the east with Brues North with the two Rahins, West with Owenvarra, & on the south with Ballaghny

The number of Acres conteyned in this		Arab & pasture	1039		
Parish are one thousand eight hundred fourescore & nyne.	whereof	wood moore	0173	In all 1889.	

Part of Kiltrisk Parish

THE DISCRIPTION OF ITS MEETS AND BOUNDES

lyeth wthin this barony begin at ye Lough of Brues the west thence bounding with Ballinestidagh on the east, from to a ditch mearing with Colockboy on the south.

The boundes of as much of the said Parish as on ye north thence to the River of Owencheich on

Proprietors names	Denominacion of land	Numbr of Acres	pfitable land		unpfitable land	Value in 1640
Arthur Anslye Bru Protestant	Brues	fliftie and seaven Acres	Arab: wood	40:00 17:00		
	1	57 Acr'.				

Donoghmoore Parish

(15)

THE DISCRIPCON OF ITS MEETS AND BOUNDES

Ownvoylronow runneth into the sea, thence up againe that Brooke westward unto Brenock standing in the north part of the Parish, then along Brenock southward to the end of ve Streame of Askeneynie thence southward by a ditch of ffurze that meereth with Rahinmore in the Parish of Killenagh and so directly in the Brooke that meereth between the Coylogboy and Parkenshooke, thence up a ditch that leadeth to the Road which comes from Gory then southwards along the said Road by the land of Bruass on the west unto Bearnegouly thence downe the streame of Scroole to the end of the ditch of Lasing so along that ditch to Ownchick thence downe the River southward to a foord called Athnemoe upon

The said Parish beginneth where the Brooke of Ownchick so westward up a ditch by the Gate of Ballinnony on ye North side thence westward to a ditch next to the Mott of Kiltriskie and so by that ditch southward to the Brooke that meereth with Coultrendell & Balliclinhew from thence up in a valley that meereth wth Carandonell through the Brooke that leadeth eastward from Carandonell to Balliclinhew then southward into Glandowne so directly eastward along the streame of Askengryvag to the Land of Ballinloe and through the middle of that Moore to Costanly into the maine sea then along the Strand Northwards by the old Abbey of Glass garrick, so by the old Church of Donnoghmore along to Ownvoylronow where first it began.

the state of the s		DONNOGHMOOD	RE PARISH		
Proprietors names & Qualificacons	ye Denominačon of each pcell of lands	ye number of Acres by estimacon	ye Qualities & quantitie of pfitable Land	the unpfitable Land	ye value in the years 1640
Arthur Anslye Protestant	Balligarralt	one hundred & ffourescore Acres	Arab: 180 : 00		
	alla	180: Acr'.			

		DONOGHMOORE	PARISH			(16)
Proprietors names	Denominación of lands	Number of Acres	Profitable lands		unpfitable lands	Value in 1640
	Ballinrenig & Gerie	one hundred and ffiftie Acres.	Arab: Wood	100 : 00 050 : 00		[£]
	Parkemor	one hundred and nyne Acres.	Arab:	109:00		
Arthur Anslye	Clonevan	ffourescore and ten Acres	Arab:	090 : 00		-
Protestant	Ballicanvan	eighteen Acres	Arab:	018:00		140 : 00 : 00
	Scoole	one hundred & fourteen acres	Moore	114:00		
	Monyclie	one hundred fourescore & nine Acres	Arab:	189 : 00		
	Balliwalter	one hundred & seaven Acres	Arab:	107 : 00		
	Ballinowlortt	one hundred & nine acres	Arab:	109 : 00		
	2 2 2 3 1	886 Acr'.		at the		

All the last p^emenconed Landes were in the yeare 1640 held as ye Inherirance of Arthur Anslye, Protestant Bounded on the east with the Ocean north with Ballimony & Ballinegam west wth Ballinestidagh, Clonganny Ballawinny & Killaniduffe south with Dundrum and Balliteige.

Glassgarick Cahore Kilmihill & Ballinemongie	five hundred Acres.	Arab:	500 : 00	100 : 00 : 00
Phase Land (or more " + 1)	500 Acr'.	Part - C	To friend with all y	CARGE IN THE STREET

The said Landes were in the yeare 1640 held as the Inheritance of Bounded on the east with the Ocean North with Tourduffe west wth Balligaralt Gery & Clonevan & south with Balliwalter & Ballinowlort.

DONOGHMOORE PARISH					basi sib to b	(17)
Proprietors names	Denominación of Land	Number of Acres		fitabl ands	unpfitable Lands	Value in 1640
	Ballingame	one hundred and ffiftie Acres	Arab: wood Moore	140 : 00 002 : 00 010 : 00		09:10:6
Sr Walsingham Cooke Protestant	Colockboy	fforty Acres	Arab: wood	38:00 02:00		Printer I To
Tiotestant	Tengury	ffiftie and two acres.	Arab: wood	46:00 06:00		05:4:0
	1 martine	242 acr.'	aluga- an			

The above said Landes were in the yeare 1640 held as the Inheritance of Sr Walsingham Cooke Protestant. Bounded on the east with Balligaralt North with a ditch mearing with Tourduffe west with Rahin & Parkenshooke & on the south with Brues and Balliremock.

+

The soyle will yield Wheate, Oates & Barley.

PARISH OF KILMOCKRISH

Melszer Synott Ir. Papist	Ballinuony	Two hundred twenty and	Arab:	222 : 00	-	[£]
II. Lapist	Balliclinhew	two acres threescore &	Arab	064 : 00		30:00:00
	Killunyduffe & Rahinloskie	foure Acres. threescore Acres.	Arab:	060 : 00	1	
		346 : Acr'.	-			

The said Landes were in the yeare 1640 held as the Inheritance of Melszer Synnott Irish Papist.

Bounded on the east with the Lands of Moneclye North with the River of Owenchick meering with Clonganny West with a Quick Sett ditch meering with the Gleab of Kiltriske and so with Cooltrindell, Crandonell and Coolroe, and on the South with Dundrum.

The soyle will yeild Wheate, Barley & Oates.

The number of Acres conteyned in this Parish are two thowsand one hundred ffiftie and foure.	Arab & pasture wood Moore	1972 0060 0122	In all 2154
--	------------------------------------	----------------------	-------------

Kilmockrish Parish

THE DISCRIPCON OF ITS MEETS AND BOUNDES.

The said Parish beginneth at Cosrusky and thence eastward to Aghvallyyermod from thence Westward by a sinck to a ditch, and by that ditch westward to Elinvacouse thence southward by a spring water to the River of Killancully thence westward against the River to Aghnevarnog thence southwest by a Quicksett ditch to James mc Hughes Buraca thence northward by the said ditch to the Turff moore of Krimore thence along the Street and the Lane runing northwest from Krimore to Moneredmond thence by the ditch northwest to the Brooke of Ballaghskagh then along that Brooke to agreater, thence eastwards that River to Cassaghmorrogh thence south east by a ditch to Bunaskynemictiry then along a sinck to a place called Sychan from thence southwards to Aghnedruglogh thence to Barraghinchorranlosky thence in a By-way to Crosincardane and thence by a ditch unto Lahrahen thence along a sinck to the foord of Ballaghbullart, thence northwards to Clinemony thence by that ditch east and northwards after unto Glandownie thence along a sinck to the Road, then along the Road unto Baraskynegiragh thence along the aforesaid sinck to Balliheige thence along the Water runing into the sea at Costanligh, thence along the Strand to Cosrusky where it began.

		KILMOCKRISH	PARISH		
Proprietors names & Qualificacon	ye denominacon of each pcell of land	ye number of Acres by estimacon	ye Quality & Quantity of pfitable land	ye unpfitable Lands	ye value in ye yeare 1640
Lord Mount Norris Protestant	Castle Morcho Taininvony Litter Ballinure Balliheige Tanekrie Taneddan Kilmockrish Ballingarran Ballinloe Ballihoboge	one Thowsand two hundred three score & tenn acres.	Arab: & }1200:00 past'. 0070:00		[£] 158 : 15 : 00

(19)

All the last within menconed landes were in the yeare 1640 held as ye Inheritance of the Lord Mountnorris Protestant Bounded on the South with Killancully, on the West with Ballinnedane on the north-with the Bogg of Bory, on the east with the sea

The soile wth improvmt will yeild Wheate, Rye, Barley & Oates.

(18)

Proprietors names	Denominačon of lands	Number of Acres		ofitable ands	unpfitable Lands	Value in 1640
James Morchoe Ir'. Papist	Balliadame & Ballibran	two hundred fforty and eight Acres	Mead Past: wood Arab:	003:00 006:00 003:00 236:00		[£] 32:00:00
	and the part of	248 Acr'.	Contract of	and surger and		from million

The said Landes were in the yeare 1640 held as the Inheritance of James Morchoe Irish Papist.

Bounded on the south with Balliengan on the west with Krimore on the North with Ballinloe & on the east wth Kilmockrish

The soile with improvmt will yeild Wheate, Rye, Barley & Oates.

Teige Morchoe Ir'. Papist	Kilmolony	ffortie Acres	Mead Past: Arab.	01:00 02:00 37:00	05:00
	The state of the last of	o4o acr'.	and I sugar	a farment a	and the second of

The said Landes were in the yeare 1640 held as the Inheritance of Teige Morchoe Irish Papist.

Bounded on the south with Balliadame, on the West with Krimore on the North with Ballinevadane, & on the East with Ballibran

The soile with improvmt will yeild Wheate, Rye, Barley & Oates.

KILMOCKRISH PARISH

(20)

Proprietors names	Denominación of lands	Number of Acres	profitable lands		unpfitable lands	Value in 1640
Tirlagh Morchoe Ir'. Papist	Dundrome	one hundred thirty and eight Acres.	Mead: Past' wood Arab:	002:00 006:00 001:00		15:00:00
	1 TOTAL	130 Acr. [?138]	- Alab.	129:00		

The said Landes were in the year 1640 held as the Inheritance of Tirlagh Morchoe Irish Papist.

Bounded on the south with Castle Morchoe on the West with Ballinure on the north with Balliclinhew & on the east wth Balliheige.

The soyle with improvmt will yeild Wheate, Rye, Barley & Oates

The number of Acres conteyned in this Parish are one thowsand six hundred ffourescore and sixteen	whereof	$\begin{cases} Arab & past \\ meadow \\ wood \end{cases}$		In all 1696.
nourescore and sixteen		(mood	0004)	

Killancouly Parish

THE DISCRIPCON OF ITS MEETS AND BOUNDES.

The said Parish beginneth at the Ocean in a place called St Anns thence northward to a ditch close on the Westside of Ballinemony then by that ditch to a Brooke and against that Brooke untill it meereth another little Brooke thence northwards to the Road, leaving six Ridges westwards of that little Brooke then a thwart the Road and north-(21)

ward by a double ditch unto Turlognedrysagart thence by a ditch to Rounnegore from thence along a sinck to the House of Beggerin thence southeast along a sinck to a quick sett ditch till it come to James mac Hughes Barrack thence along by a ditch to Aghnevarnoge thence along that Brooke to the Brooke westwards of the mill of Kilmockrish, so along that Brooke untill it meereth a Brooke northwards of Killancully then upwards against that Brooke to Eilinvacouse thence northwards by a ditch to Crosechan from thence northward to Baraskyseininne thence along a sinck to the Brooke, thence eastward till it come into the Ocean thence along the Strand southwest to St Anns where it began. Another part of this Parish which cannot be bounded with that aforesaid is bounded as followeth (vizt) It beginneth at the ffoord of Ballaghballart, thence westward a sinck through a ley to a place called Laghrahin, thence by a ditch to Crosse me Ardane thence in a By-way to Ballan Corranlosky thence

southward a sinck to ye Brooke of Ballibran then against that Brooke to Aghnedryglogh thence northward to a place called Sychan from thence along a sinck to Bunaskinemicktiry thence by a quick sett ditch to the River at Cassaghmorrogh, thence against that River to a Willow bush thence along a sinck through a moore to a double ditch then along that ditch to Crossinvaghchile, and from thence by another ditch called Bealfoure thence by a ditch to Ballaghclare, thence by another ditch unto Smuttanan Crochie unto the Highway thence northward by that way a furlonge then westward to the three stones thence up westwards to Aghinvunyyoe from thence northwards the Brooke to Aghballagh in derreige thence southward along the way to Barnehaske, thence along the Sinck southeast Thomchathelina thence by a ditch to Coulban thence east an underwood to the River of Boyry thence southeast the Bogg of Boyry on the North of Ballinrahin to a ditch meeting betwixt Coulroe and Barinvaniggan soe along that ditch athwart the Road in the Meere betwixt Coulroe and Balliclinhue thence southward by a ditch to the Road, then westwards the Road to a Sinck called Glandownie thence southward that sinck two furlongs thence westward to a ditch and then by that ditch to Clynemony then along the old way to the floord of Ballaghballart where it began.

		KILLANCOUL	Y PARISH		(22)
Proprietors names and Qualificacons	ye Denominačon of each pcell of Lands	the number of Acres by Estimacon	ye Qualitie & Quantity of pfitable lands	The unpfitable Lands	ye value in the yeare 1640
Lord Mount-Norris Protestant	Ballinemony Ballinehaske Ballinegan Two Kilcancullys Sillurnagh Killnesmuttan Ballinocklorchan Balliawoy Ballinemacsimon- fine	one Thowsand one hundred ffourescore and foure Acres.	Arab: & Past. Mead.' 0010 : 00		[£] 118 : 04 : 00

The said Landes were in the yeare 1640 held as the Inheritance of the Lord Mountnorris Protestant.

Bounded on the south with the sea, on the West with Ballindrissoge Killnow & Garran on the north with Balliadane and Kilmockrish and on the east with Castle Morchoe.

The soyle with improvent will yeild Wheate, Rye, Barley & Oates.

Michael Connor Ir': Papist	Coulroe	one hundred ffourscore & sixteen Acres.	Mead': past: Arab':	001:00 040:00 155:00	20:00:00
	alle a de la	196 Acr'.	A Property and	L-Street scents	Land to work and

The said Landes were in the yeare 1640 held as the Inheritanc of Michael Connor Irish Papist.

Bounded on the south with Ballinure West with Ballinrahin on the North with the Mangan and on the east with Dundrom.

The soyle with improvmt will yield Wheate, Rye, Barley & Oates.

KILLANCOULY PARISH

(23)

Proprietors mames	Denominačon of land	Number of Acres one hundred twentie & six acres	pfitable Lands		unpfitable Lands	Value in 1640
All a herring and	Ballinrahin		Mead', wood' arab:	003:00 010:00 113:00	the rolls are	[£] 12:12:00
Lord Mount-Norris Protestant	Tantesgin	three score & one acre	past. Arab:	004 : 00 057 : 00		06:02:00
	Tomgarrowe & Moyngmore	ffourescore & seaventeen Acres.	Mead'. Past'. Arab:	003:00 020:00 075:00		09:14:00
	inst of days und	248 Acr'.		la int us		AND A CONTRACTOR

The said Landes were in the yeare 1640 held as the Inheritance of the Lord Mountnorris Protestant

Ballinrahen Bounded on the south with Tantesgin west with Roanmore on the North with the Bogg of Boyry and on the east with Coulroe Tantesgin bounded on the south with Ballaghballart West with Ballinloe North with Ballinrahan and on the east with Ballinure Tomgarrowe & moyngmore, Bounded on the south with Roanmore, on the West with Ballinsraduffe on the north with Ballihughreagh & on the east with the Bory.

The Soile wth improvmt will yeild Wheate, Rye, Barley & Oates.

Meiler Browne Ir.' Papist	Ballisraduffe ffunshoge Ballinbarny Knockdullin Tobersculibin Knocksbemoling	three hundred & ffourscore Acres	Arab & 373:00 past 373:00 Mead'. 003:00 wood 004:00	38 : 00 : 00
	Intockshemoning	380 : Acr'.	and the second s	

The said Landes were in the yeare 1640 held as the Inheritance of Meiler Browne, Irish Papist.

Bounded on the south wth Ballinehowne & Ballinvacky West with Rahineskin & Rahenduffe North with Clanrany & Cloun Morchoe on the east with Tomgarrowe

The number of Acres conteyned in this Arab' & pasture Parish are two Thowsand florty & whereof Mead'. foure. wood		In all 2044	
---	--	-------------	--

Ballivalden Parish

THE DISCRIPCON OF ITS MEETS & BOUNDES

The said Parish beginneth where the Blackwater runneth into the Ocean thence along against the River northwest to a ffoord called Aghnegragh one mile, thence northward against a Brooke to a ffoord called Aghcargin thence still northward against the Brooke to a ffoord called Aghvolehin from thence eastward to a ffoord called Aghinvoty thence eastward through a turff moore called Roannegebly¹ to a ditch called Clyncarran thence eastward by a ditch to Glanegue, thence northward to a ditch called Clyntonnoile & then northwards to a little Moore, thence eastwards to Carranroe thence northward to Knockinvoully thence eastward to Turlognedrysagart thence southeast by a double ditch till it meets the Road then straight through ye Road and six Ridges westwards of a little Brooke that runeth from Ballinhaske till it come into the Brooke of Ballaghnegh, thence along the Brooke to a ditch that is southward of the Brooke then along by that ditch leaving the Ruined houses of Ballinemony eastward neere the ditch thence along a By-way southward to a place called St Anns where it cometh into the sea thence Westward two miles and a halfe along the Strand meering with the Ocean to the Black water againe.

		BAL	LIVALDEN PAI	RISH	Part a		(25)
	Proprietors names & Quallificacons	ye Denomination of each pcell of Lands	ye number of Acres by Estimacon	& Qi of p	Quality nantitie fitable and	The unpfitable Land	ye value in the yeare 1640
A Ruined Castle	Lord Mountnorris Protestant	Balliconiger Knockesilloge Ballivalden Killnow Ballingowne Garrymule Kilmacody Ballivodran Ballivodran Ballivodack Ballindubride Ballidrissack	one thowsand six hundred ffiftie and one Acres 1651 Acr'.	Mead: Past: Arab:	0008:00 0100:00 1543:00		[£] 165:02:00

The abovesaid Landes were in the yeare 1640 held as the Inheritance of the Lord Mountnorris Protestant

Bounded on the south with the sea, on the West with Ballineclase, Inch, Ballinglogh, Killeagh, Moneharrige, Ballinlode and part of Garryaden, on the North with Ballitarsny, Tanhnuck, and the Garrans & on the east with Ballinhaske, Ballinemony

The soyle wth improvent will yeild Wheate, Rye, Barley & Oates.

Hugh Morchoe &	Killeagh	Two hundred	Mead	002:00	42 : 00 : 00
Edmond Morchoe	&	ffortie &	Past'.	010:00	
Ir'. Papists	Monenarrige	one Acres	Arab'	229:00	
		241 Acr'.			

The said Landes were in the yeare 1640 held as the Inheritance of Hugh Morchoe & Edmond Morchoe, Irish Papistes. Bounded on the south with Ballinglogh and part of Ballinconiger, on the West with Ballinemony and Ballinlede on the North with Ballingowne & Ballinodran & on the east wth Garrymule

The soile with improvmt. will yeild Wheate, Rye Barly & Oates.

¹Quaere, Roannnegelly.

(24)

BALLIVALDEN PARISH	
--------------------	--

Proprietors names	Denominačon of lands	number of Acres	profitable Lands		unpfitable Lands	Value in 1640
Francis Talbott Protestant	Ballinlogh	threescore Acres.	Past. Arab:	04 : 00 56 : 00		[£] 07:00:00
		60 Acr'.	The seal Pro-			and the

The said Landes were in the yeare 1640 held as the Inheritance of Francis Talbott Protestant.

Bounded on the south wth part of Balliconger on the West wth Ballinemony on the north with Monenarrige & on ye east wth Killegh.

The soyle wth improvmt will yeild Wheate,	Rye, Barl	ey & Oates.			
The number of Acres conteyned in this Parish are one thowsand nine hundred fifty & two }	whereof	$\begin{cases} Arab & \& \\ Pasture \\ Meadow \end{cases}$	} ¹⁹⁴² 0010	In all 1952	

Part of Monemoling Parish

THE DISCRIPCON OF ITS MEETS AND BOUNDES.

The Boundes of as much of the said Parish as lyeth in this Barony begin at a Tochor called Cominroan from thence westwards along unto a Brooke betwixt Rahendarrige & Tomneboly then northwards that Brooke to a Bogg called Buncurcoly thence eastwards by the Brooke to ye Road between these parts & ffearns thence eastwards by a ditch unto a double ditch and south that ditch till it turneth eastward to Barnonecurry thence eastward a mile to a sinck called Askivickmorroughchowe meering betwixt Court and Coulbeg, then along that sinck to a ditch that leadeth southward to the bogg meering betwixt Court & Ballinsra (being of the Barony of Gory) then southward the Brooke runing in that bogg till it come to a greater Brooke then westward the same Brooke along to the floord of Ballaghderrig & along the Brooke westward till it meetes two little Brookes runing into the same then against the next of those to Clowne westward along a turffe moore that Tochor where it began.

PART OF MONEMOLING PARISH							
Proprietors names & Qualificacons	ye Denominačon of each pcell of lands	ye number of Acres by Estimacon Seaven hundred & six Acres.	ye Qualitie & Quantitie of pfitable land		The unpfitable Lands	ye value in the yeare 1640	
Robert Maisterson Ir'. Papist	Court Balliedmond Garrydaniell Logneglogh Barinylanny		Wood Mead Past. Arab:	002 : 00 005 : 00 030 : 00 669 : 00		70 : 12 : 00	
		706 : Acr'.		-		-	

The said Landes were in the yeare 1640 held as the Inheritance of Robert Maisterson Irish Papist.

Bounded on the south with Ballinvally & part of Clcune, on the west with the other part and Ballitrassy, on north with Monegreny & Coulnemicktiry and on the east with Ballinsra.

The soile with improvmt will yeld Wheate, Barley, Rye & Oates.

(26)

PARISH OF KILNEMANAGH

Owen Mo Ir'. Paj	Contraction of the second s	0	ne hundred & foure Acres.	Past Arab'.	16:00 88:00	10:00:00
	144 H		104 Acr'			
Boun	ded on the south		the West with ?		Owen Morchoe Irish in the north & east wi	
	Kilkorkie & Tomgady			300:00	60:00:00	
ALIII	II. I apist		300 Acr			
Boun the states The states The states	ded on the east v North with a B soile will yeild Ry	vith the Land of Ba rooke. re, Oates and Barle conteyned in this	ullifine & Coolen y. whereof		$ \begin{array}{c} \text{ inthony Kavanagh Ir} \\ \text{th wth Corotoban we} \\ \text{re} 1103 \\ 0002 \\ 0005 \end{array} \right\} \text{In all n} $	st with Ballinedrom

THE DISCIPCON OF ITS MEETS AND BOUNDES.

The said Parish beginneth at Coulnehealy in the River eastward of Aghmore from thence Westwards to the ffoord of Garryglasse thence Westwards against the Brooke to Barmonyfinny thence upwards directly into the hight of the Hill Skreg to ffaighownregh thence northward the dissent of the Hill to the Road at Barmoninisky, thence southward by a ditch to Taneheroge thence along a ditch eastward to Balliherry thence northward a sinck into the Brooke betwixt Knockskamoling and Rahenduffe thence southeast a thwart a knock to the Road betwixt Kilnemanugh and ffunshoge where there is three stones thence southwards the Road to a ditch & by that ditch eastward to Ballagh Clare thence along a ditch to Bealfoure thence by a ditch to Crosinvechile, thence along a sinck into ye place where it began. Another part of this parish which cannot be included within the meares abovesaid, is bounded as followeth vizt It beginneth att the floord called Ballaghderrige thence eastward along the brooke to a place called Poulnemucky where the said Brooke runneth into the River of Boyry thence southward against the River, untill it come out of the River westwards in the meere betwixt Tomgarrow & Kilpatrick & still westwards an underwood to Barnecoullaghbanny thence along by a ditch to Barinchlynow, thence along by a ditch to Baraskyvallynemire, thence eastwards along the Road unto the place where it began.

The source with those of and white stores and

	and so the	KILNEMANAGH	I PARISH	10/ 4 8 0	1	Date 1 - A
Proprietors names & Qualificacons	ye Denmoinačon of each pcell of lands	ye number of Acres by Estimacon	ye Qualit Quantit pfitable	tie of	The unpfitable Lands	ye value in the yeare 1640
Richard Synnott Ir' Papist	tt Ballinaicky	Threescore and three Acres	Past Arab'.	04:00 59:00	na larat Marina	[£] 06:06:00
		063 Acr'	and much			-

The last within menconed landes were in the yeare 1640 held as ye Inheritance of Richard Synnott Irish Papist Bounded on the south with Ballinegrisagh on the west with Raheneskea, on the north with Brownes Lands and on the east with Ballinebarny.

The soyle with improvmt will yeild Rye and Oates,

Proprietors names	Denominacon of lands	number of Acres	profitable lands		unpfitable lands	value in 1640
	Two Ballinehowns	Two hundred Acres	Past: mead	00 : 00 00 : 00		-
Henry Kennay Protestant	Ballinegrisagh Kilpatrick &	one hundred	Arab Mead.	190:00		25:00:00
	Mongmore		- Wood Past.	004:00 006:00		
		300 Acres	Arab:	088:00		

The said landes were in the years 1640 held as the Inheritance of Henry Kennay Protestant

The two Ballinehownes & Ballinegrisagh are bounded on the south wth Garryban on the west with Clounchine on the north with Ballinebarn and Ballisraduffe and on the east with Tomgarrow, Kilpatrick & Moyngmore bounded on the south with Ballivolling on the West wth Ballihughreagh on the north wth Ballinvally and on the east wth the Boyry The soile wth improvent will yeild Wheate, Rye, Barley and Oates.

A ruind	Nicholas Connor	Ballinvally Carranmore	one hundred ffiftie &	Mead: Past'.	002 : 00 020 : 00	[£] 19:00:00
Mill	Ir'. Papist	Keilnecircky Balliduffe	ffoure Acres	wood Arab:	004 : 00 128 : 00	
			154 Acr'.			and some after

The said Landes were in the yeare 1640 held as the Inheritance of Nicholas Connor Irish papist Bounded on the south with Kilpatrick west with Ballishancarrigh on the north with the Court & on the east with the Boyry

TEXT STIDBE A ST A CITY TO A TEXCET

The soyle wth improvmt will yeild Wheate Rye, Barley & Oates.

	KILNEMANAGH PARISH							
Proprietors names			number Profitable of Acres Lands					value in 1640
George Turnor Ir'. Papist	Ballihughreagh	One hundred and eight Acres.	mead Past: Arab:	001 : 00 002 : 00 087 : 00		12:00:00		
	and the second	108 Acr'.	Contraction of the second	1 - 1011				

The said Lands were in the yeare 1640 held as the Inheritance of George Turner, Irish Papist.

Bounded on the south with Ballinesraduffe, on the west with ffunshoge on the north with Ballishancarrigh on the east with Kilpatrick

The soyle with improvmt will yeild Wheate, Rye, Barley & Oates

Robert Maisterson Ir' Papist	Ballimorrogh	ffourescore Acres	Arab & Past	}79:00	10:00:00
	Balliduffe and the mill of Balleshancarrigh	ffiítie & two Acres	mead. wood Past. – Arab	01:00 03:00 10:00	08 : 00 : 00
		132 Acr'.	Alab	39:00	

The said Landes were in the yeare 1640 held as the Inheritance of Robert Maisterson Irish Papist

Ballimorrogh bounded on the south with ffunshoge West with Glanrany, on the north with Cloune & on the east with Ballishancarrige, Balliduffe & Bounded on the south with Ballihughreagh, west with Ballishancarrige on the north with Balliedmond, & on the east with Ballyvally.

The soyle with improvmt will yeild Wheate, Barley & Oates

PARISH OF MYLENAGH

KILNEMANAGH PARISH

Proprietors names	Denominacon of lands			Contraction of the local sector of the local s	unprofitable lands	value in 1640
Owen Morchoe Ir'. Papist	Ballishancarrige	threescore Acres	Past Arab:	06 : 00 54 : 00		05:00:00
		ofo Acr'.		1		

The said Landes were in the yeare 1640 held as the Inheritance of Owen Morchoe Irish Papist

Bounded on the south with Ballihughreagh, on the west with Balilmorrogh, on the north with Cloune & on the east with the Lands of Mill

The soile with improvmt will yeild Wheat, Barley, Rye & Oates

The number of Acres conteyned in this Parish are eight hundred & seaventeen	whereof	Arab. & Pasture wood Meadow	799 011 007	In all 817	
---	---------	-----------------------------------	-------------------	------------	--

Mylenagh Parish

THE DISCRIPCON OF ITS MEETS AND BOUNDES.

The said Parish beginneth at a place called Turlognedrysagart & thence westward along against the River of Blackwater till it come to the ffoord called Aghvolelun where it parteth with Ballivalden parish and goeth thence against that Brooke which meereth betwixt it and Castle-Ellish parish to the little Brooke runing from Boleboy then westwards that Brooke & the dry lands directly from the walls of Boleboy to the Well called Toberindiry and along the water runing thence till it crosseth northwards in a valley under the foote of Slevegorigh & on the northside of the said Hill it runneth along the Road to a place called Crossmorrigh, thence north along a By-way to a valley whence springeth water thence along that water till it riseth out of it eastward in a valley called Glannegrybiggy & straight from that valley to flaighowenreigh which is in the hight of the Hill called Skreige

thence southward through the hill to the Moore called Barnemonyfingy and thence along the Brooke that runeth from that moore to the foord of Garryglass thence still along the Brooke on the Northside of the wood of Garrybran, thence southward against a lesse Brooke till it meeteth a ditch on the east side of that Brooke then by that ditch eastwards to MoneRedmond & athwart

that Moore to a ditch of ffurze that leadeth into thee towne of kinmore thence athwart a turff moor northwards of a By way untill it come on the northside of Begerin into the bogg of Garran, then southwards that Bogg to the Lands of Balliduff thence southwards along a sinck by a ditch till it come to a By way on the Northside of Ballinehaske thence till it goeth apart of the way southwards till it come to a ditch that leadeth unto Turlognedrysagart where it began.

		MI	LENAGH PARI	SH		
	Proprietors names & Qualificacons	ye Denominačon of each pcell of Lands	ye number of Acres by estimacon	ye Quality of quantity of pfitable Land	unpfitable	ye value in the yeare 1640
A Dated	Tolmand Compath	Oulortt	Six hundred	Mead: oor:		[£]
A Ruind Castle	Edmond Synnott Ir'. Papist	Monevollin Boleboy Keile & Garriduffe	& threescore Acres	wood ooi : Past'. o30 Arab'. 628	00	50 : 00 : 00
			660 : Acr'.			1

The said Lands were in the yeare 1640 held as the Inheritance of Edmond Synnott Irish papist

Bounded on the south with Bolibregagh & Boleboy on the West with Ballimory & Galnnegarcke, on the north with Ballincassy & on ye east with Ballihery & Ballitarsny

The soile wth improvent will yeild Rye and Oates.

John Fugan Ir'. Papist	Kilgowne	one hundred & nine Acres.	Mead: wood Past'. Arab.	003:00 003:00 006:00 097:00	13:00:00
		109 Acr		097.00	a but pue

The said Lands were in the yeare 1640 held as the Inheritance of John ffugan Irish Papist

Bounded on the south with Lolagh & Ballitarsny, on the West with ye said Ballitarsny on the north with Killnemanagh & Raheeneskea & on the east with Garrybran.

The soile wth improvmt will yeild Wheate, Rye Barley & Oates.

MYLENAGH PARISH (33)							
Proprietors names	and a hold a second a		Profitable lands		unpfitable Lands	Value in 1640	
Teige Morchoe Ir'. Papist	Toberlomny Tanknuck Muingeneboe Lolagh & Garribran	Three hundred threescore & ffive Acres	Mead wood Past Arab:	002 : 00 060 : 00 040 : 00 263 : 00		36 : 10 : 00	
nte en plengté alla temati construite) Referet s' filt en p el aplication desert	Krimoe	ffourescore Acres	Past'. Arab:	006 : 00 074 : 00		10:00:00	

The said Lands were in the yeare 1640 held as the Inheritance of Teige Morchoe Irish Papist

The five first menconed are bounded on the south wth Garran, Ballingowne, & part of Ballitarsny on the West wth part of Ballitarsny & Kilgowne, on the north wtf Raheneskea and Ballinegrisagh, & on the east wth Ballihoboge Ballaghskagh & Garran Morchoe Kilmore bounded on the south with Beggerin, and Garran, west with Ballaghskagh, North with Ballihoboge and on the east with Killmolonoge

The soile wth improvm twill yeild Wheate, Rye, Barly & Oates.

	Brein Morchoe Ir'. Papist Balliduff	eight Acres.	Mead' 001 : 00 Past', 002 : 00 Arab': 005 : 00	en suit anis eile anis lier anis eren is a seile anes	00:00:00
--	--	--------------	--	--	----------

The said Lands were in the yeare 1640 held as the Inheritance of Brein Morchoe, Irish Papist.

Bounded on the south wth Ballinehaske, west wth Garrans, north with Garran Morchoe, east with Ballivalden The soile wth improvent will yeild Wheate, Rie, Barley & Oates.

(4)b		MYLENAGH 1	PARISH	an the help	(34)	
Proprietors names	Denominación of lands	number profitable of Acres lands		unpfitable lands	Value in 1640	
Lord Mountnorris Protestant	Ballaghskagh	ffortie & foure Acres	Mead' oor : 00 Past: 002 : 00 Arab': 041 : 00		[£] 04 : 08 : 00	
tra diri se în me în c	Garrans & pte of Killnow	two hundred ffuorescore & two Acres.	Mead' 001 : 00 Past 004 : 00 Arab'. 277 : 00	d Erre Alteria atri kan in 100 Januaren	28:04:00	

PARISH OF KILLYLIE

Ballitarsny & part of Ballingow	two hundred ffourescore & nine Acres.	Past' Arab'	020 : 00 269 : 00	28 : 18 : 00
	615 Acr'.			

The said Lands were in the years 1640 held as the Inheritance of the Lord Mountnorris Protestant

Ballaghskagh bounded on the south with Garran, on the West wth Garrybran on the north wth the same, & on the east with Ballihoboge & Krimore, Garrans, &c. Bounded on the south wth Killnow and Ballivodacke on the west with Ballingown & Tankunck on the north with Toberlommy & Garran Morchoe, on the east wth Balliduffe, Ballintarsny, &c. bounded on the south wth Ballingowne on the west with Bolebregagh & Keile on the north with Killnemannagh and Kilgowne, on the east wth Lolagh and Mongneboe.

The soile wth improvmt will yeild Wheate, Rye, Barley & Oate

Aeneas Kensly Ir'. Papist	Garran Morcho	one hundred and eight Acres.	Mead wood Past Arab':	001 : 00 001 : 00 010 : 00 096 : 00	12:00:00
		108 Acr'.			11.5 1.000

The said Landes were in the yeare 1640 held as the Inheritance of Aeneas Kensly, Irish Papist. Bounded on the south wth Balliduffe & the Garrans west wth Toberlomny and Moyneboe north with Ballaghskagh and Krimore, and on the east with Balliadame.

The soyle win improvenit win yend			1		0.00	
The number of Acres conteyned in this)	Arab & past	1870]			
Parish are one thowsand nine hundred	> whereof	Mead	0010 }	In all 1945.		
fortie and ffive)	wood	0065	-	1.15	2

Killylie Parish

THE DISCRIPTION OF ITS MEETS AND BOUNDES.

water is run into it by the Brooke of Ballineclase, Brooke to a little Brooke at Ballinegore, from and thence westward against that Brooke to the thence eastward that Brooke against, betwixt ffoord of Ballineclase, thence still westwards the Brooke to a floord called Aghchildermine thence northwards by a ditch to the hight of Knockbane, thence still northward by a ditch and athwart the Road to Crosdaroe, thence north- to the same Brooke that runneth into it from ward a path to a ffoord called Aghinvonicheile and thence westward the River untill it meeteth the

The said Parish beginneth where the Black Brooke of Askyfarnagh thence northward that the Ruined Howses of Ballinegore to an old kill and straight eastwards thence to a ffoord called Aghboy thence along that Brooke to the floord called Aghnegragh thence along the Blackwater Ballineclase where it begann. i storing

		KILLYLIE	PARISH	1		
Proprietors names & Qualificacons	ye Denomination of each pcell of land	ye number of Acres by Estimacon	Quan	alitie & atitie of ble land	The unpfitable Land	value in the year 1640
ffrancis Talbott Protestant	Ballinemony & Knockanm ^e shorige	one hundred ffortie and eight acres.	mead' past. Arab.	003:00 007:00 138:00	41 - in	[£] 14:16:00

53

(35)

e 1	Ballinegore	one hundred Acres	Arab: Past' Mead' wood	095:00 003:00 001:00 001:00	10:00:00
		248 Acr'.	- wood	001.00	

The said Landes were in the yeare 1640 held as the Inheritance of firancis Talbott, Protestant

Bounded on the south with Killylie, on the West with Castle Ellish on the North wth Courtclogh & Ballinelode on the east with Monenarrige & Ballinglogh

KILLYLIE PARISH

(36)

The soyle wth improvemt will yeild Wheate, Rye, Barley & Oates.

						(30)
Proprietors names			Profitable lands		unpfitable lands	value in 1640
Robert Dixon Protestant	Ballinvally Ballinekae Ballinkeiloge & Monykeile	ffoure hundred hundred & ffortie Acres 440 Acr'.	Mead' Past Arab'	004 : 00 004 : 00 432 : 00		52 : 10 : 00

The said Landes were in the yeare 1640 held as the Inheritance of Robert Dixon Protestant

Bounded on the south wth Ballineclase, on the West wth the Lands of Rodonagh north with the Landes of Ballinemony, and on the east wth Balliconiger.

The soyle wth improvmt will yeild Wheate, Rye, Barley & Oates.

Arthur Synnott Ir'. Papist	Killylie & one Croshue	one hundred twenty and ffive Acres	Mead Past Arab'	002:00 006:00 117:00	20:00:00
1 1 1 - 1 - 1	And Standard	125 Acr'.		-	The ALL PROPERTY AND

The said Landes were in the yeare 1640 held as the Inheritance of Arthur Synnott Irish Papist

Bounded on the south with the Land of Gannesounagh West with Askyfarnagh on the north wth Ballinegore & Ballinemony & on the east with Knockanmchshorige

The soyle wth improvemt will yeild Wheate, Rye, Barley & Oates.

George Cheevers	Part of	thirtie &	Mead'	001:00	05:00:00
Ir'. Papist	Ballinclase	ffive Acres	Arab	034:00	
		035 Acr'.			14 mg

The said Landes were in the yeare 1640 held as the Inheritance of George Cheevers Irish Papist

Bounded on the south with Ballivollow Land, on the West with Ballinae, north with the Inch, & on the east with Balliconiger

the some with improvemit will yend wheat	te, nye, bai	riey & Oates	
The number of Acres conteyned in this Parish are eight hundred fortie & eight	whereof	Arab. & Pasture Mead wood ¹	In all 848.

¹ There would appear to have been one acre only under wood.

PARISH OF CASTLE-ELLISH

Castle-Ellish Parish

THE DISCRIPCON OF ITS MEETS AND BOUNDES.

Aghinvollinkame thence along the Brooke to the to the floord of Garrymore, thence against the lands of Ballinroan & so to the Road that leadeth Brooke to a little Brooke that runneth from to Wexford and thence eastward the Road to Rodonagh, thence southward along a By-way to Glanvallingarry, thence to Manshearinneagh and by a ditch meering wth the Parish of Ballivollow and thence northwards to Knockbane meering wth the parish of Killilv and turneth by a ditch betwixt Knockbane & Knockmounce thence in the hight of the Hill doth it turne northwards to the Road of Crosdaroe thence along a By-way to a ffoord called Aghinvonicheile. thence westward to the Brooke of Askyfarnagh, thence northwards that Brooke to ve little Brooke of Ballinegore, and eastwards the Brooke betwixt the Ruined Houses of Ballinegore and thence floord called Aghivallygh thence southward a straight eastwards through pasture moore to a Brooke through a bogg to Aghfaddy thence still ffoord called Aghboy, then along that Brooke till along the Brooke to Aghinvollinkame where it it meereth a greater Brooke and then against that began.

The said Parish beginneth at a floord called Brooke along to the Mill of Bolibreagagh thence Boleboy and westward against that Brooke to the Towne of Boleboy, thence westwards straight to a Well called Toberindiry, then along the Brooke betwixt two hills called Slevegran & Slevegorish to the floord called Ballaghgeene, thence it turneth eastward a little spring water till it meets a ditch and southward a By-way by that ditch to a Crosse, thence southwards in a valley to a sinck then along the Spring that runneth out of that sinck to a little Brooke and westwards that Brooke on the northside of Toberkillin and thence southwards along a sinck to a floord called Aghmore and along the Brooke runing thence to a

	C/	ASTLE : ELLISH P.	ARISH			(38)
Proprietors names & Qualificacons	ye Denominacion of each pcell of lands	ye number of Acres by estimacon	Quan	alitie and titie of ble lands	The unpfitable lands	ye value in the yeare 1640
Brein Morchoe Ir'. Papist	Kildarrant Garrymore Courtclogh	Three hundred ffortie & six Acres.	Mead wood Past', Arab'.	003 : 00 010 ::00 006 : 00 327 : 00		[£] 38:00:00
wth Keile, & on the The soile wth in William Satchiverell Protestant	Balliknockan Boleboy Slevegran & Castle : Ellish	ffoure hun. and thirty Acres.	y & Oates Mead wood Past'. Arab:	002:00 001:00 004:00 423:00		40 : 00 : 00
	were in the yeare 16.	430 Acr'. 40 held as the Inh 1 y on the West with				
& on the east with		neate, Rye, Barley	& Oates.			

with improvemt will yelld wheate, Rye, Barley

BARONY OF BALLAGHKEEN

Proprietors names	Denominačon of Land:	number of Acres		fitable ands	unpfitable Lands	Value in 1640
	and the second					[£]
no di ili nu su	Garrynuske	three hundred	Mead'	001:00		Distance in the second
and the second second	Garryrichard	& threescore	Past'	010:00		41:00:00
Edmond Synnott Ir' Papist	Balliroe	Acres.	Arab'	349:00		
	Uskibeg	One hundred twenty & six Acres	Arab'	126 : 00		06:00:00
	Bolebregagh	one hundred	Mead	00:100		
		twenty & six	Past'	006:00		10:00:00
	111-	Acres	Arab	119:00		
10	1	612 Acr'.	1945 - C.			

CASTLE-ELLISH PARISH

The said Landes were in the years 1640 held as the Inheritance of Edmond Synnott Irish Papist

The three first are bounded on the south wth Ballinrae, on the West wth Bolibane on the north with Askifarnagh, & on the east wth Garryvadden And wth improvmt will yeild Wheate, Rye, Barley & Oates. Uskibeg bounded on the South with Castle Ellish, on the West wth Slevegran, on the North wth Boleboy & on the east with Courtclogh, Bolibragagh, bounded on the south wth Kildarrant on the Wesr wth Garrymore on the north with Garriduffe and on the east with Garryvaden.

The soile wth improvmt will yeild Rie, & Oates.

Arthur Synnott Ir'. Papist	Garryvaden & Ballinrae	Two hundred ffourescore & twelve Acres.	Past Arab:	010 : 00 282 : 00		33:00:00
and the second		292 Acr.'			1	1 1

The said Lands were in the yeare 1640 held as the Inheritance of Arthur Synnott Irish Papist.

Ballinrae bounded on the south with Ballinroan west with Bolifarnoge north with Ballinee & on the east with Barnerodony Garryvaden bounded on the south with Knockbane west with Ballinerae, north with Croshue & on the east with Monykeile

The soile wth improvemt will yeild Wheate, Rye, Barley & Oates

CASTLE-ELLISH PARISH (40)Proprietors Denominacon number Profitable unpfitable Value in names of Lands . of Acres Lands Lands 1640 Ballinelode Three hundred Mead' 004:00 threescore & Lord Mountnorris Past' 030 ::0 Sr. 36:14:00 Protestant seaven Acres 333:00 Garryaden Arab' 367 Acr'.

The said Lands were in the yeare 1640 held as the Inheritance of the Lord Mountnorris, Protestant. Bounded on the south wth Ballinemony west with Ballingore & Kildarrant on the north with Ballibreggagh & Ballitarsny, & on the east with Ballingowne.

The soile with improvemt will yeild Wheate, Rye, Barley & Oates.

ffrancis Talbott	Askisillagh	two hundred	Mead'	004:00	
Protestant	Askifarnagh Balliroe & Boliroe	thirty and three acres	Past'. Arab	011:00 218:00	20:00:00
	Donitoo	233 : Acr'.			

The said Landes were in the yeare 1640 held as the Inheritance of firancis Talbott Protestant

Bounded on the south with Garrynisk on the West with Ballinemony on ye North with Castle-Ellish & Courtclogh & on the east with Ballinegore.

The soile wth improvmt will yeild Rye, & oates & some Wheate & Barley.

are two thowsand ffoure hundred and tenn	whereof	Arab & Pasture Meadow wood		In all 2410.	
--	---------	----------------------------------	--	--------------	--

(39)

Ballyvollowe Parish

THE DISCRIPCON OF ITS MEETS AND BOUNDES.

The said Parish beginneth at Glanvallystein joyning with the Ocean, and westwards from that Glan to Skaghinneane, so still westwards in a valley to a ffishing lough called Dowlogh and athwart the Logh to Clashnecarne thence westward to Knockskagh thence northwest along a By-way to Barintobir thence northwards by a ditch to the Road betwixt Wexford and Knocklaghsly, then northward along the Road to the Moore of Rodonagh thence east along a By way to Glanvallyngarry, thence eastwards in a valley to Aghcheildeirnine then along that Brooke to ye floord of Ballineclassy and from that foord along the Brooke till it cometh into the Blackwater then along the Black:water into the Ocean thence southward along the Strand unto Glanvallystein where it began.

-		BA	LLYVOLLOWE			TT. and
	Proprietors names & Qualificacons	Denominacon of Lands	number of Acres	Profitable Land	unpfitable Land	Value in 1640
A Ruin'd stone house	George Cheevers Ir'. Papist	Ballivollowe & the Black Connigers Ballina & pte of Ballineclassy	six hundred and ffive Acres.	Mead' 003 : 00 Past. 070 : 00 Arab: 532 : 00		[£] 75:12:6
* 1	L-L-THE HALL	11-1-1-14/1-1	605 Acr'.	and the second		hand the owner

The said Landes were in the years 1640 held as the Inheritance of George Cheevers Irish Papist.

Bounded on the east wth the sea, on the south with Kilmechowe, on the West wth Bolimore & on the north with Knockbane.

The soyle will yeild Wheate, Rye, Barley & Oates.

Proprietors names	Denominacon of lands	number of Acres	profitable lands	unpfitable lands	value in 1640
	Barnerodony	100 m	e. et	-bo chine)	
rthur Synnott Ir'. Papist	& the third part of ye Coniger	one hundred Acres	Past'. 050:00 Arab': 050:00		04:00:0
		100 Acr'.			11. 11. 11. 11. 11. 11. 11. 11. 11. 11.

The said Landes were in the year 1640 held as the Inheritance of Arthur Synnott Irish Papist

Bounded on the east with the sea, on the south with Killimachowe West with Balimore, & on the North with Knockbane.

 The number of Acres conteyned in this Parish are seven hundred & five
 whereof Arab. & Past. 702 In all 705.

 Mead
 003 In all 705.

(41)

Part of Margaretts Parish

THE DISCRIPCON OF ITS MEETS AND BOUNDES.

The boundes of as much of the said Parish as lyeth in this Barony begin at Barnestacky on the east from thence by the sea to the lands of Ballebore on the northside thence on the West bounded with the Black Conygers and on the south with Killmechow to the Ocean where it began.

Proprietors names	Denomina [°] on of Land	number of Acres		fitable and	unpfitable land	Value in 1640
George Cheevers Ir'. Papist	Ballinesker	threescore Acres	Past Arab	04 : 00 56 : 00		07:10:00
		o6o acr'				

Part of Kilcormock Parish

(43)

THE DESCRIPCON OF ITS MEETS AND BOUNDES.

The said Parish beginneth at a floord called Aghboy and thence northward a little Brooke to a great Moore, and thence northeast that Moore to the Road leading from Wexford to flearnes and athwart the Road along a By way to Barmonynecallydy thence along the Moore eastward to Aghnegully & thence along that Brooke till it cometh into ye Blackwater, thence against that River to the Tocher & Bridge of Aghmore thence still against that Brooke to the Tocher of Keminroan, thence along a moore & a Brooke southeast till it meets another Brooke runing into it then westward against that Brooke to Balliherry thence west to the Road & northwards the Road a little way till it meetes a by-way & thence westward into the hight of the Hill called Skreg to ffaighownreagh & downe the discent of the Hill northwest to a valley called Glannegrybiggy & along that valley till it come into a Brooke, then southwards that Brooke & a Road to Crossmorrish thence westwards a Road to Barvondermott then northwest a Brooke that runeth thence into the Black:water & so a little westward the said Black:water to Aghboy where it began.

		PART U	F KILCORMOCE	PARISH		
	Proprietors names & Qualificacons	the Denominacion of each pcell of lands	ye number of Acres by Estimacon	ye Qualitie & Quantities of pfitable lands	the unpfitable lands	Value in 1640
A Ruin'd stone house	Richard Elward Ir. Papist	Cloundae Grange Kilconibe Mullanreagh Owlortt & Garryduffe	six hundred threescore & & fifteene Acres	Mead 002:00 Past 060:00 Arab: 613:00		[£] 90 : 00 : 00
	in more		675 Acr'.			

The said Landes were in the yeare 1640 held as the Inheritance of Richard Elward Irish Papist Bounded on the south wth Ballcassy Owlorttvoicke & Tankunicke, on the west wth Ballinvotibeg north with Mongeir Ballinow & Balliyunagon on ye east with Knockeskagh, Garrybritt & part of Ballincassy The soyle wth improvemt will yeild Wheate, Rye, Barley & Oates.

PARISH OF KILCORMOCK

PART OF KILCORMOCK PARISH

			and the second sec			(11)
Proprietors names	Denominačon of lands	L		of profitable lands		Value in 1640
Henry Kennay Protestant	Monevolling & Glannegarck	two hundred ffiftie & eight Acres	Past Arab:	020 : 00 238 : 00		15:00:00
		258 : Acr'.				

The said Landes were in the years 1640 held as the Inheritance of Henry Kennay Protestant

Bounded on the south wth Boleboy on ye West wth Balivory & Derry on the north wth Tankunick & Owlorttvoicke & on the east wth Ballincassy & Monevolling in Milenagh The soile wth improvmt will yeild Rye & Oates.

George Turner Ir'. Papist	Tanknuicke & Owlortvoick	two hundred & twentie Acres	Past Arab:	020:00 200:00	17:00:0
	N N	220 Acr'.			Purk

The said Lands were in the year 1640 held as the Inheritance of George Turner Irish Papist

Bounded on the south with Monevolling & Glannegarck on the West wth Derry on the north with Cloundae & on the east wth Ballincassy.

The soile with improvemt will yeild Rye & Oates

Sr William Walsingham Cooke Protestant	Ballincassy	five hundred Acres	Past: Arab	020 : 00 480 : 00	40:12:09
TOUSIAN		500	1.1		

The said Landes were in the yeare 1640 held as the Inheritance of Sr Walsingham Cooke Protestant. Bounded on the south wth the Hill Skreige, on the West wth Monevolling & Owlorttvoick on the north wth Cloundae

& Garrybritt and on ye east with Kilcormack Glanrany and Rahenduffe

The soile wth improvemt will yeild Rye & Oates & some Wheate & Barley.

PART OF KILCORMOCK PARISH						(45)	
Proprietors names	Denominación of lands	number of Acres	E	fitable ands	unpfitable Lands	Value in 1640	
William Plunkett Protestant	Kilcormock	Two hundred ffortie and six acres.	Past'. Arab:	010 : 00 236 : 00		[£] 24:12: 3	
	A	246 : Acr'		Q		-	

The said Landes were in the yeare 1640 held as the Inheritance of William Plunkett Protestant

Bounded on the south wth Glanrany & part of Ballincassy west with Ballincassy north with Garrybritt & on the east wth Darranagh

The soile wth improvemt will yeild Wheate, Rye, Barley & Oates.

Eany Morchoe Ir. Papist	Glanrany	one hundred ffourescore & ten Acres.	Mead Past: Arab:	001:00 006:00 183:00	20:00:00
		190 Acr'.			

The said Landes were in the yeare 1640 held as the Inheritance of Eany Morchoe Irish Paplst.

Bounded on the south with Rahenduffe West wth Ballincassy north wth Garranagh & on the east wth Cloune : Morchoe.

The soyle wth improvemt will yeild Rye & Oates.

John Doran Irish Papist	Rahenduffe	one hundred & threescore Acres.	Past.' Arab:	006:00 154:00	15:00:00
		160 Acr'.	1	-	and the strength of

The said Landes were in the yeare 1640 held as the Inheritance of John Doran Irish Papist

Bounded on the south with Knockskemoling on the West wth Ballincassy north wth Glanrany & on the east with Ballimorrogh.

The soyle with improvemt will yeild Rye and Oates.

(11)

BARONY OF BALLAGHKEEN

PART OF KILCORMOCK PARISH

Proprietors	Denominación	number	1000	fitable	unpfitable	Vallue in
names	of lands	of Acres		ands	Lands	1640
ord Mountnorris Protestant	Darranagh	Two hundred threescore and tenn Acres.	Past Arab:	040 : 0 0 230 : 00		18 : 10 : 00

The said Landes were in the yeare 1640 held as the Inheritance of Lord Mountnorris Protestant

Bounded on the south wth Glanrany, on the West wth Kilcormock on the north with Rahendarrige & on the east wth Clounemorchoe

The soile with improvent will yeld Rye	e & Oates	and the second	
The number of Acres conteyned in this Pari		Arab: &	2516]
are two thowsand flive hundred as	nd > whereof	> Past	f In all 2519
nynteene)	Mead	0003

Skreine Parish

THE DISCRIPCON OF ITS MEETS AND BOUNDES.

The said Parish beginneth at a Logh called Dowlogh & out of it at a dry:pitt called Clashnecarn thence westward in a valley to a path way northward of Loghnebeist thence along that way westwards to Barintobir And from Barintobir southwards along a little Brooke to Cross Artt thence westward by a ditch & along a little Brooke to the floord of Ballihowe thence up against the River northwards to the floord of Bolimore thence still against the River to the Brooke of Boliteige which brooke meeres betwixt it and the Land of Garrylogh thence westward ye Brooke to the Head Watercourse & then northwards the Brooke to a floord called Aghinvollinchime thence eastward against a little Brooke to the High Road thence northward the Road to Askynebowne thence eastward in a valley to Roaninvaniggy thence southward to Rahinleigh soe southwards to the hight of Allinnore & thence to Dowlogh where it began.

						(4/)
	Proprietors names & Qualificacons	ye Denominačon of each pcell of lands	number of Acres of Estimacon	ye Qualitie & Quantitie of pfitable land	ye unprofitable Lands	ye value in the yeare 1640
A Castle	Arthur Synnott Ir Papist	Bolimore Ballilenine Ballinroan & the third part of Coniger	Two hundred threescore and five Acres	Wood 012:00 Mead 003:00 Past'. 008:00 Arab: 242:00	10-11-11-11-11-11-11-11-11-11-11-11-11-1	[£] 45:00:00
(Address)	1.500 (1977) 	Balliheige Sranekeepale Knockeskrine	one hundred ffiftie & nine Acres 424 Acr'.	Underwood 04 : 00 Past 005 : 00 Arab: 150 : 00		21:04:00

SKREINE PARISH

The said Landes were in the yeare 1640 held as the Inheritance of Arthur Synnott Irish Papist Bounded on the south with Ballihowe on the West wth Garrylugh on the north wth Ballifarnoge & Ballinrae & on the east with the lands of Kilmachowe

The soile wth improvemt will yeild Wheate, Rye, Barley	& Oates		
The number of Acres conteyned in this	Arab & Pasture	405	
Parish are floure hundred twenty & whereof foure.	Meadow	016 } In all 424.	
Ioure.	Meadow	003	

(46)

(17)

Nicholas Parish

THE DISCRIPCON OF ITS MEETS AND BOUNDES.

The said Parish beginneth at the floord of Garryhoboge and from thence southward along the Brooke to the head water course which runeth to the Mills of Garrylough then out of the head water course it runneth along a Brooke till it come into the River that runneth from the Mills & thence along that River to the floord of Ballihowe and thence along the River unto a Brooke which runneth from Aghcargin then against that Brooke to the same floord called Aghcargin, thence westward agst that Brooke till it goeth

Northwards against another Brooke to a ffoord called Aghsallagh and thence betwixt the Bogge called Askycheillelin and the Dry-land called Coulenaghsallagh and thence athwart the West part of that Bogg to the high Road northward of ye Rath of Killelin, thence northward that Road a mile to a sinck that is a little distant of the Road eastward thence it goeth along a Brooke still eastward to the floord of Garryhoboge where it began.

1 1 10 - 20 T

	Proprietors names & Qualificacons	ye Denomination of each pcell of land	ye number of Acres by Estimacon	Qua	alitie and antitie of able land	The unpfitable land	ye value in the yeare 1640
Two Ruin'd Mills one stone	Thomas Codd Ir'. Papist	Garrylugh Killelinroth and their appurteñncs	Three hundred fourescore & eleaven Acres.	wood Mead Past Arab	050:00 005:00 015:00 321:00	t halle touch	60 : 00 : 00
house	1	LANDER	391 : Acr'.		antaria	- G -	in market

The saud Lands were in the years 1640 held as the Inheritance of Thomas Codd Irish Papist

Bounded on the east with the Lands of Balliteige & Bolimore, south with Ballihowe & Kilroryly, west with the lands of Garryvarron & on the north with the lands of Ballilucas & Tomkeile.

James Eustace Ir'. Papist	Garryhoboge Torqeile & Tomflugh	two hundred twentie & nine Acres	Past Arab	006 : 00 223 : 00	[£] 25 : 00 : 00
in trapits	and have a set				n and sea store

The said Lands were in the yeare 1640 held as the Inheritance of James Eustace Irish Papist

Bounded within the meets last above menoned there being a little Brooke & moore leading westward who meeres btewixt Garrylugh &c & ye lands of Garryhoboge &c. the lands of Garrylugh standing southward of ye said Brooke & Moore



(48)

Killiske Parish

THE DISCRIPCON OF ITS MEETS AND BOUNDES.

The said Parish beginneth at the floord of Ballaghgeen, & thence eastward in a valley to Glanesellige thence southward along a By-way .o the Road then along the Road westward to a sinck in a valley & along that sinck and the Brooke that runeth out of it, till it come within fortie yards to a Well called Toberkilline which standeth eastward in the Parish of Castle Ellish & thence along a sinck in a Moore southward to a floord called Aghmore and along the Brooke that runneth thence to a floord called AghIvalligh thence southward against another Brooke in a Bogg to a foord called Aghfadigh thence still southward a Brooke and a Bogg to a ffoord called Aghinvollinchime where it parteth wth Castle-Ellish parish and meeteth Skreine parish which is south of that foord thence westward the Brooke along to the ffoord of Garryhoboge thence it goeth westward the same Brooke along to the Road that is westward of Ballilucas thence northward the Road to Ardrein thence still along the Road to ye valley of Glannefunshoge, & then along the Brooke that runneth thence into the River of Sooe leaving Taghnekilly eastward & Mullanebrine westward thence eastward the River Sooe along to ye ffoord-of Ballaghgeen where it began

KILLISKE PARISH

Proprietors names & Qualificacons	ye Denomin a con of each pcell of land	ye number of Acres by Estimacon	Quar	nalitie & ntitie of ble land	The unpfitable land	ye value in the yeare 1640
Mathew Synnott Ir'. Papist	Tanrahin Clynemicktiry Ballinemonybeg	Three hundred and tenn Acres.	Mead Past Arab:	002 : 00 030 : 00 278 : 00		[£] 29 : 00 : 00
	-	310 Acr'.				

The said Lands were in the years 1640 held as the Inheritance of Matthew Synnott Irish Papist

Bounded on the south with Knockneney, west with the Bogg Itagh North with Ballaghgeen, & on the east with Ballicknockan.

The soyle with improvemt will yield Rye & Oates.

KILLISKE PARISH

Proprietors name	Denominačon of land	number of Acres.		fitable and	unpfitable Land	value in 1640
Fhomas Codd Ir', Papist	Part of Ballinemony Knockneney Curckalagh Monrea	three hundr'd threescore & twelve Acres.	Past Arab:	050 : 00 322 : 00		39:00:0
		372 Acr'.				

(49)

(50)

PARISH OF KILLISKE

The said Lands were in the yeare 1640 held as the Inheritance of Thomas Codd Irish Papist

Bounded on the south wth Ballibeg & Bolyban, west wth Killiske north with Ballinmonybeg & on the east wth Ballinemonymore.

The soile with improvemt will yeild Rye & Oates

John ffagan Ir'. Papist	Boleban & Ballintagart	Two hundred & seaven Acres.	Past Arab:	010 : 00 197 : 00	and the second	18:00:00
	01 (Course 7, 10)	207 Acr'.			in the second	and whether

The said Lands were in the yeare 1640 held as the Inheritance of John ffagan Irish Papist

Bounded on the south with Ballinra & Bolefarnoge, west wth Ballibeg North with Curckalagh & on the east with Garryniske & Balliroe.

The soile wth improvemt will yeild Rye & Oates.

Henry Kennay	Bolefarnoge	Three hundred	Past.	008:00	and the second second
Protestant	& the two Ballibeggs	Acres	Arab:	292:00	25:00:00
		300 Acr'.			

The said Lands were in the yeare 1640 held as the Inheritance of Henry Kennay Protestant

Bounded on the south wth Boliheige and Garrylugh, west wth Ballilucas, North wth Curckalagh & on the east with Ballinrae.

The soile wth improvemt will yeild Rye & Oates & some Wheate & Barley.

KILLISKE PARISH

Proprietors	Denominacon number Profitable		unpfitable	value in		
names	of lands of Acres land		Land	1640		
Lord Mount Norris Protestant	Ballilucas & Killiske	ffive hundred ffiftie & six Acres. 556 Acr'.	Mead wood Arab:	004:00 052:00 500:00	and drawn a	[£] 32 : 00 : 00

The said Lands were in the year 1640 held as the Inheritnace of the Lord Mountnorris Protestant

Bounded on the south wth Garryhoboge & Torqueile, west wth Ballidrine north wth Tanrahin, & on the east with the Ballibeggs.

The soile with improvemt will yeild Wheate, Rye, Barley & Oates.

The number of Acres conteyned in this) Arab. & pasture		
Parish are one thowsand seven hundred > whereof	>wood	0052 }	In all 1745.
forty and flive.	J Meadow	0006	and the second se

(51)

BARONY OF BALLAGHKEEN

Kilmologe Parish

THE DISCRIPCON OF ITS MEETS AND BOUNDES

The said Parish beginneth at Aghfarny. And from thence against ye same Brooke to a Moore & athwart the Moore westward to a ditch, then by that ditch westward to Mullemangoure where there is a great stone and from thence by a ditch to the high Road leading to Aghneloghfin in the River of Sooe. thence to Aghgare (the Castle of Rahale being in Ballineslany parish standing westward of that floord) thence northward against the River Sooe in the Bogg of Ittagh till it meets the Brooke that runneth from Aghmolloge & southward against that Brooke to Ballinefunshoge, thence to the high Road at Glannitlowe, thence southward along the Road to Ardrim, thence still southward the Road to Crosmorrogh thence along the Road till it cometh athwart the west part of a Bogg and betwixt the arrable Land called Coulinaghsalligh till it cometh to the floord called Aghsallagh, and thence westward the Brooke to Aghfarny where it began.

		KILMOLOGE	PARISH			(52)	
Proprietors names & Qualificacons	ye Denominačon of each pcell of land	ye number of Acres by Estimacon	ye Qualitie & Quantitie of pfitable land		The unpfitable Land	ye value in the yeare 1640	
The Earle of Kildare Protestant	Garryvaron	five hundred Acres.	Mead Past Arab:	002 : 00 020 : 00 478 : 00	ч.,.	[£] 24 : 00 : 00	
		500 Acr'.					

The said Lands were in the yeare 1640 held as the Inheritance of the Earle of Kildare Protestant

Bounded on the south with Kilcorryly West with the River of Sooe North with Ballisillagh & Ballidrine & on the east with Killelin

The soile with improvemt will yeild Wheate, Rye, Barley & Oates.

James Stafford Ir'. Papist	Killmologe	one hundred & threescore Acres	Mead Past Arab:	003:00 020:00 137:00	20:00:00
	and the second s	160 Acr'.	1	and a second	1 mart

The said lands were in the yeare 1640 held as the Inheritance of James Stafford Irish Papist Bounded on the south with Ballisillagh west wth Coulnemaine, north with Ballivoran & on the east wth the same The Land with improvemt will yeld Wheate, Rye, Barley & Oates.

Lord Mountnorris	Ballidrine being part of Ballilucas	One hundred & threescore Acres	Past Arab:	007:00 153:00	08 : 00 : 00
2, 31 IV, (20 80%) 400	distant of States and States and	160 Acr'.	-	· · · · · · · · · · · · · · · · · · ·	The second second

The said Lands were in the yeare 1640 held as the Inheritance of the Lord Mountnorris Protestant

Bounded on the south wth Torqueile, west with Pouladarrige, North with Bolinmergidan, and on the east wth Arduin.

The soile wth improvemt will yeild Rye & Oates.

PARISH OF BALLINESLANY

Proprietors names	Denominačon of Land	number of Acres	profitable Land	unpfitable Land	Value in 1640
Henry Kennay Protestant	Ballinkeile Ballivoron	Three hundred Acres	Mead 005:00 Wood 005:00 Past 030:00 Arab 260:00		[£] 28 : 00 : 00
	Bolinemergidan	threescore Acres	Mead 003:00 und'wood 02:00 Past 015:00		07:00:00
		360 Acr.	Arab: 040:00		

The said Landes were in the year 1640 held as the Inheritance of Henry Kennay Protestant.

The Lands of the first two are bounded on the south wth Kilmologe West with the River of Sooe, North with the same, & on the east with Ballikelly Ballinemergiden bounded on the south with Ballidrine, West with Talbott Bolinemergidan, north wth the River Sooe & on the east with Ballina The soile wth improvemt will yeild Wheate, Rye, Barley & Oates.

ffrancis Talbot Protestant	Ballina	Two hunered & seaven Acres	Mead Past Arab:	004:00 015:00 288:00	25:00:00
	Ballikelly Pouldarrige Ballisillagh Bolinemergidan	Three hundred threescore and two Acres.	Mead underwood Past Arab.	004 : 00 005 : 00 060: :00 293 : 00	35:00:00
		569 Acr'.			

The said Lands were in the yeare 1640 held as the Inheritance of firancis Talbott Protestant

Ballina bounded on the south with Ballilucas West with Bolynemergidan North wth Killiske, & on the east with the same. The foure last bounded on the south with Garryvaron, West wth Ballivoren, north with ye Bogg of Ittagh, & on the east with Kennayes Bolinemergidan.

Parish are one thowsand seaven > whereof M	Arab & pasture Ieadow	1716 0021 0012 In all 1749	
--	--------------------------	----------------------------------	--

Part of Ballineslany Parish

(54)

THE DISCRIPCON OF ITS MEETS AND BOUNDS.

lyeth in this Barony begin in the River Sooe, thence eastward along the sinck to Aghhoberneswhere the Brooke meereth betwixt Rahale & kinny, thence eastward athwart the Bogg of Toberfeoge, thence westward that Brooke & a Ittagh into the River Sooe thence southward little Sinck to Knockinimirsin thence to Aghyary- the Sooe along to the same Brooke where it began. varny & so along a Brooke to Aghnebedivny¹

E

The boundes of as much of the said Parish as thence northwards to the Sinck of Ballibrack

A Ruind stone- house	Proprietors names & Qualificacons	ye Denominacon of each pcell of land	ye number of Acres by Estimacon	ye Quali Quantiti pfitable	ie of	The unpfitable land	the value in the yeare 1640
	James Stafford Ir'. Papist	Rahale Coulenemayne Oyle	Seaven hun: dred and one Acres.	Wood of Past: of	008:00 020:00 060:00		[£] 83 : 10 : 0
			701 Acr'.	Arab:	613:00		

¹There is a correction here which leaves room for speculation. It appears that this place-name was first written Aghnebedinny and that later the letter between the i and final n was subjected to a correction. It now reads Aghnebedivny with a downstroke obliquely through the right arm of the v which may be either the cancelling of the remaining part of the original letter (probably n) or, less likely, the cancelling of the substituted letter.

BARONY OF BALLAGHKEEN

The said Lands were in the yeare 1640 held as the Inheritance of James Stafford Irish Papist

Bounded on the south with Tobenefenoge, west wth Ballinroan & ffurcketreagh north with Ballibrack & part of Ittagh & on the east wth Kilmologe in ye River of Sooe.

The soyle wth improvemt will yeild Wheate, Rye, Barley & Oates.

James Morchoe Ir'. Papist	Ballinroan	one hundred ffourescore & ffoure Acres.	Past Arab:	006:00 178:00	20 : 16 : 00
		184 Acr'.			

The said Lands were in the yeare 1640 held as the Inheritance of James Morchoe Irish Papist

Bounded on the south wth Monmore, West with Ballineslany North wth Oyle & on the east with Rahale and Coulnemayne

The soile with improvemt will yeild Wheate, Rye, Barley & Oates.

The number of Acres conteyned in t Parish are eight hundred flouresce & five.		Arab & pasture Mead Wood	$\left.\begin{array}{c} 857\\ 008\\ 020\end{array}\right\}$ In all 885	
---	--	--------------------------------	--	--

Edermine Parish

THE DISCRIPCON OF ITS MEETS AND BOUNDES.

The said Parish beginneth where the Brooke of Glannenorish cometh into the River Slan and thence northward the Slan to the Brooke called Srughneheily then eastward against that Brooke till it meets ye Road to Barnedermott, and eastward that Road to the same Barne thence south the Road to Tanehegin, thence still along the Road to a ditch then southeast by that ditch to a Brooke meering betwixt Balliroe and Balliranell soe along that Brooke into the River Sooe, and along that River south east a mile thence athwart the Bogg of Ittagh, westward to Aghhoberneskenny thence westward along a sinck to the ffeild called ffurckettreagh and Southward of the East side of ffurckethreagh to Aghneboduny, thence along a Moore called Monecloghmullin to Glannenorish, and soe along that Glanne to the Slan where it began.

Proprietors names & Qualificacons	ye Denominačon of each pcell of Land	ye number of Acres by Estimacon	ye Qualitie & Quantitie of pfitable land	ung	the pfitable land	ye value in 1640
James Morchoe Ir'. Papist	Mullanegore	ffortie & two Acres	Past o	042:00		04:04:0
		042 : Acr'.				

EDERMYNE PARISH

The said Lands were in the yeare 1640 held as the Inheritance of James Morchoe, Irish Papist.

Bounded on the south with Balliredmond, West wth ye Slan, north with Ballisillagh & on the east with ffurckettregh.

The soile with improvemt will yeild Wheate, Rye, Barley & Oates.

(55)

PARISH OF EDERMINE

Proprietors names	Denominačon of lands	number of Acres.		fitable ands	unpfitable lands	value in 1640
ames Stafford Ir'. Papist	ffurckettreagh Ballisillagh Ballibrack Coulenaboy	Two hundred thirtie & nyne Acres.	Mead wood Past. Arab:	003:00 002:00 015:00 219:00		21:00:00
		239 Acr'.		_	A COLUMN TRANSFORMED	

EDERMINE PARISH

The said Lands were in the yeare 1640 held as the Inheritance of James Stafford Irish papist.

Bounded on the south with the land of Oyle & Mullanegore West with ye River Slan North with Ballihemus & Tomlan & on the east with the River Sooe.

The soile wth improvemt will yeild Wheate, Rye, Barley & Oates.

Alexander Morchoe	Ballihemus	threescore Acres	Past Arab:	05:00 55:00	07:10:00
Ir'. Papist	Coulcunckbeg	ffiftie Acres	Mead Past Arab.	02:00 03:00	05:00:00
		IIO Acr'.	map.	45:00	

The said Lands were in the yeare 1640 held as the Inheritnace of Alexander Morchoe Irish Papist

Ballihemus is bounded on the south with Ballisillagh, west with the River Slan north with Tomlan & on the ast with the said Tomlan & Ballisallagh, Coulcunckbeg bounded on the south with Coulenaboy west with Tomlan, North with Coulcuniskmore, & on the east with the Bogg of Ittagh.

The soile with improvemt will yeild Wheate, Rye, Barley & Oates.

EDERMINE PARISH

Proprietors Denominačon number of profitable unpfitable value in of lands land names Acres land 1640 [£] ffive hundred Tomlan Mead. 010:00 Henry Kennay Edermine ffiftie & boow 020:00 Balliveaky six Acres Past 015:00 61:00:00 Protestant Coulcunckmore Arab. 511:00 556 Acr'.

The said Lands were in the yeare 1640 held as the Inheritance of Henry Kennay Protestant

Bounded on the south wth Ballihemus & Coulocunckbeg west with the River Slan, north wth Glanteige & Balliroe & on the east wth Bogg of Ittagh.

The syole with improvemt will yeild Wheate, Rye, Barley & Oates.

William Browne Ir'. Papist	Glanteige	Three hundred thirtie and eight Acres.	Past Arab:	038 : 00 300 : 00	28 : 00 : 00
		338 Acr'.	In the second		

The said Lands were in the yeare 1640 held as the Inheritance of William Browne, Irish Papist

Bounded on the south with Balliroe & Edermine, West with the Slan north with Browneswood & on the east with Knockerakeile & Balliranell

The soile wth improvemt will yeild Wheate, Rye, Barley & Oates

67

(56)

(57)

BARONY OF BALLAGHKEEN

Richard Synnott Ir.' Papist	Balliroe	one hundred thirtie & six Acres,	Past Arab:	010 : 00 126 : 00	 20:00:0
		136 Acr'.			
Bounded on the The soile with in	were in the years i south wth Ballinvea nprovemt will yeild es conteyned in thi	cke west wth Eden Wheate, Rye, Barl	mine, North wi	ith Glanteig	ith Ballirane

Ballyhuskart Parish

THE DISCRIPCON OF ITS MEETS AND BOUNDES.

The said Parish beginneth at the River Sooe in the Bogg of Ittagh and thence against a little Brooke meering betwixt Balliranell & Balliroe (the said Balliroe being in the Parish of Edermine, and standing eastward of that Brooke) thence along against that Brooke to Baraskintober and thence northwestward by a ditch to the Road that leadeth from Wexford to Enniscorthy, and thence along the Road to Tinehegin (being part of the parish of Edermine) and thence along the Road to Barndermott thence it turneth eastward along a By way to a ditch and by that ditch to an old kill, thence by another ditch to Poulcoursie, thence along the Road to Aghnecally meering with Crefocke (being part of Templeshanan Parish which standeth westward of that Brooke, thence eastward along that Brooke to a lesse Brooke that runneth on the north west side of the wood of Couledayne & eastward that Brooke to Mondowngavle and thence along the Bogg to the new ditch, and by that ditch to another wood of Couledayne then on the north side of that wood it runneth along a little Brooke into the Black:water at

Aghinemode thence southward the Black:water to the Mill of Couledayne, thence along against the River to the Bridge of Kilpierse, thence still against that River to a little Brooke, & northward that Brooke which meereth betwixt the Lands of Ballinvotybeg & Kilpierse (which is pte of Templeshanan Parish & standeth Westward of the Brooke) and along that Brooke to Barmoytitagart, thence to a By way and by a ditch to the Land of Corbally and thence through a sinck to the Road that leadeth to the Land of Ballinortagh (which is part of the Barony of Scarwalsh) thence along the Road eastward to Barnineilart thence by a ditch eastward to the Brooke of Kilconibbe & along that Brooke to Aghboy (a ffoord so called in the Blackwater) thence along the Blackwater to the Bridge of Boliroe thence southward against a Brooke to Barmondermott & thence under the foot of Slevegorigh on the east side of it, it commeth into the Brooke runing betwixt two hills to Ballaghgeen, & then westward along that water called Sooe in the Bogg of Ittagh to the Brooke of Balliroe, where it began.

(58)

		BALLYHUSKA	BALLYHUSKART PARISH				
Proprietors names & Qualificacon	ye Denominacon of each pcell of Land	ye number of Acres by Estimacon	ye Qualitie & Quantitie of pfitable Land	The unpfitable Land	ye value in the yeare 1640		
Henry Kennay		one hundred	Mead 001:00		[£]		
Protestant Oliver Morchoe Ir'. Papist	Balliranell	twentie & six acres.	wood 010:00 Past. 016:00 - Arab. 000:00		06 : 06 : 00		
II, rapist		126 Acr'.	- Alab. 099.00				

The said Lands were in the yeare 1640 held as the Inheritance of Henry Kennay & Oliver Morchoe (being equally divided betwixt them) ye said Kennay being a Protestant & Morchoe an Irish Papist

Bounded on the south with the Bogg of Ittagh, west with Balliroe & on the north & east with Ballimedonnoghine. The soile with improvemt will yield Rye & Oates.

PARISH OF BALLYHUSKART

Edmond Morchoe Ir'. Papist	Ballim¢donnoghfine	one hundred threescore & eleaven Acres.	Mead wood Past Arab	001:00 032:00]. 138:00	17:00:0
	the third pte of Owlortleighbeg	thirty Acres	Past Arab:	010:00 020:00	00:15:00
		IOI Acr'. [So]			

The said Lands were in the yeare 1640 held as the Inheritance of Edmond Morchoe, Irish Papist Ballimcdonnoghfine bounded on the south with Ittagh on the West with Ballinranell north with Tanknocke and on the east with Ballinsra The said third part of Owlortleighbeg is bounded on the south with Clounmore west with the same, north with Kilcotty & on the east with ye other two parts

The soile wth improvemt will yeild Rye & Oates & part of it Wheate & Barley

	1	BALLYHUSKA	BALLYHUSKART PARISH				
Proprietors names	Denomiacon of Lands	number of Acres.		fitable and	unpfitable Land	Value in 1640	
ffrancis Talbott Protestant	Ballinesra	Two hundred threescore & tenn Acres.	Mead wood Arab:	002 : 00 040 : 00 228 : 00		[£] 27 : 00 : 00	
	A Down	270 Acr'.		1 - 1			

The said Lands were in the yeare 1640 held as the Inheritance of firances Talbott Protestant

Bounded on the south with Ballim donnoghine, on the West with the same North with Kilcotty & on the east with Clounmore

The soile wth improvemt will yeild Wheate, Rye, Barley & Oates

Redmond Roche Patrick Maisterson John Synnott Ir'. Papists.	Clounmore	three hundred Acres	Wood Mead Arab:	040 : 00 002 : 00 258 : 00	34 : 00 : 0
II. Fapisis.	and the strength of	300 Acr'.	A THE DOT OF	a far at the later	and the second second

The said Lands were in the yeare 1640 held as the Inheritance of Redmond Roche, Patrick Maisterson, & John Synnott, Irish Papists whereof Redmond Roche had one hundred & threescore Acres, Patrick Maisterson flourescore & John Synnott threescore.

Bounded on the south with the Ittagh, on the West with Ballinesra North with Killcotty & on the east with Owlortleigh.

Part of the soile with improvemt will yeild Wheate, and Barley the other part Rye and Oates.

BALLYHUSKART PARISH

(61)

Proprietors names	Denomiačon of Land	number of Acres		fitable and	unpfitable Land	value in 1640
Bran Morchoe Ir'. Papist	Owlortleigh & Ballinemodagh	three hundred threescore & eight Acres	Mead wood Arab:	002 : 00 100 : 00 266 : 00		35 : 00 : 00
		368	and and			

The said Lands were in the yeare 1640 held as the Inheritance of Bran Morchoe, Irish Papist

Bounded on the south with Ittagh west wth Clownmore North wth Garintrolan and on the east with Kilbride Part of the soile wth improvemt will yeild Wheate, & Barley, the other Rye & Oates

BARONY OF BALLAGHKEEN

Redmond Roche	Kilbride	one hundred & twenty acres	Past Arab:	020:00 100:00	15:00:00
Ir'. Papist	Ballincorsybeg	one hundred & twenty acres.	Arab:	120:00	12:00:00
	1	240 : Acr'.		1000	

The said Lands were in the yeare 1640 held as the Inheritance of Redmond Roche Irish Papist

Kilbride bounded on the south with Ittagh west with Ballinemodagh north with Mondaniell & on the east with Ballimory, Ballincorsybeg bounded on the south & west with Ballincorsymore, on the north with Couldine, and on the east with the same. Part of the soile with improvemt will yeild Wheate and Barley the other part Rye and Oates.

Brein Doran Ir'. Papist	Ballimorry	one hundred ffourescore & thirteen Acres	Wood Arab:	100:00 093:00	19:00:00
	1	193 : Acr'.		11	

The said Lands were in the yeare 1640 held as the Inheritance of Brein Doran Irish Papist

Bounded on the south with Tanrahin, west with Kilbride North wth Derry & on the east with Boleboy whereof the hill called Slevegorigh is part

The soile with improvemt will yeild Rye and Oates.

BALLYHUSKART PARISH

(62)

Proprietors names	Denomiacon of land	number of Acres	Profitable Land		unpfitable Land	value in 1640
James Connor & Jasper Connor Ir. Papists	Mondonill & Garrymule	one hundred ffourescore & thirteen Acres	Past Arab:	004 : 00 189 : 00		[£] 20 : 00 : 00

The said Lands were in the yeare 1640 held as the Inheritance of James Connor & Jasper Connor Irish Papists Bounded on the south wth Kilbride, on the west wth Skihanduffe on ye north with Ballinvoty, & on the east with Derry.

The soile with improvemt will yeild Rye and Oates.

Edward Synnott Ir'. Papist	Derry Ballinmotybeg	Two hundred ffiftie & two Acres. one hundred & threescore Acres	Arab: Arab:	252 : 00 160 : 00		10:12:00 12:00:00
		412 Acr'.			1000	

The said Lands were in the yeare 1640 held as the Inheritance of Edward Synnott Irish Papist Bounded on the south with Ballimorry west wth Mondonill & Garrymule north with Ballinshimonagh & on the east wth Cloundae & Tainknuick.

The soile wth improvemt will yeild Rye and Oates.

Teige Morchoe Ir'. Papist	Ballinmotymore	threescore & tenn Acres.	Mead Past Arab	001:00 009:00 060:00	07 : 00 : 00
------------------------------	----------------	-----------------------------	----------------------	----------------------------	--------------

The said Lands were in the yeare 1640 held as the Inheritance of Teige Morchoe Irish Papist Bounded on the south wth Garrymule, west wth Garintrolan North with Cloundae, & on the east with Taninknuicke The soile with improvemt will yeild Wheate, Rye & Oates.

PARISH OF BALLYHUSKART

BALLYHUSKART PARISH

Proprietors names	Denominačon of land	number profitable of Acres Land				value in 1640
David Synnott	Annaghfin	Thirtie Acres.	Arab:	30 : 00		03:00:0
Ir'. Papist.		030 ; Acr'.	-			

The said Lands were in the yeare 1640 held as the Inheritance of David Synnott Irish Papist Bounded on the south with Kilpierse, west wth Corbally north with Ballimortagh & on the east with Ballimotybeg The soyle with improvent will yeild Rye and Oates

Henry Kennay Protestant Edmond Doran Ir'. Papist	Garrintrolan	one hundred & threescore Acres	Arab:	160 ; 00		o6:00:0
II. rapist		160. Acr'.		ALK OF	1	

The said Lands were in the year 1640 held as the Inheritance of Henry Kennay and Edmond Doran (being equallie divided betwixt them) the said Kennay being a protestant & Morchoe' an Irish Papist

Bounded on the south with Ballinemodagh West with Kilcotty north with the Black water & on the east wth Ballinmottymore

The soile wth improvemt will yeild Rie and Oates

A Ruind Castle and Mill	John Synnott Ir. Papist	Couledine & Kilcotty	ffive hundred ffortie and ffoure Acres.	Mead 002:00 wood & 042:0 Shrub ∫ Arab: 500:00	60:00:00
			544 Acr'.		

The said Lands were in the yeare 1640 held as the Inheritance of John Synnott Irish Papist

Bounded on the south with Owlortleigh, West wth Ballincursymore, North with Tomnefunshoge & on the east wth Kilpierse & Garrytrolan.

The soile with improvemt will yeild Wheate, Rye, Barley & Oates

BALLYHUSKART PARISH							
Proprietors names	Denomiačon of Land	number of Acres	Profitable Land		unpfitable Land	value in 1640	
Robert Wallop Esq.	Ballincoursymore	Two hundred Acres.	Past Arab.	010 : 00 190 : 00		[£] 20:00:0	
Protestant	-	200. Acr'.					

The said Lands were in the yeare 1640 held as the Inheritance of Robert Wallop Esq. Protestant Bounded on the south wth Tanknock, west wth Crefoge north with Dromgoule & on the east with Couledyne. The soile with improvemt will yeild Wheate, Rye, Barley & Oates.

William Browne Ir'. Papist	Knocknerakeile	threescore Acres	Arab:	60 : 00	06:00:0
II. rapist		060 Acr'.			1.05

The said Lands were in the yeare 1640 held as the Inheritance of William Browne Irish Papist

Bounded on the south with Ballime donnaghfine West with the Lands of Brownewood, north with Ballincursymore, & on ye east with Ballincorsybeg

The soile with improvemt will yeild Rye & Oates

The number of Acres conteyned in this Parish are Three Thowsand three hundred threescore & seaven	whereof	Arab: & Past Mead woods	2992 0011 0364	In all 3367
---	---------	-------------------------------	----------------------	-------------

(63)

Part of Templeshanan Parish

THE DISCRIPCON OF ITS MEETS AND BOUNDES.

The Boundes of as much of the said Parish as lveth in this Barony begin in the River Slan where a little Brooke runneth into it southward of Browneswood thence northward the Slan to Eniscorthy & from thence to the Blackwater then up against the said Blackwater to a Brooke that runneth from Aghcrahin, thence along against that Brooke to Aghcarhin, thence along a moore called Monengale to the edge of the wood of

Couldine, thence on the west side of that wood to the Brooke, and along the Brooke westward to Aghnegally, thence along the way southward to Poulecursy, thence by a little ditch to an old kill eastward thence by a ditch to Barnedermott thence westward a way till it come to a little Stream, thence along that Stream which meereth betwixt Browneswood & Edermine till it come into the River Slan, where it began.

PART OF TEMPLESHANNAN PARISH Proprietors ve Denominacon ye Qualitie & The value in ye number names & of each pcell of Acres by Quantitie of unpfitable the yeare Qualificacons of land Estimacon pfitable Land Land [£] A ruind Willm Browne ffive hundred Brownswood wood 200 : 00 Castle Ir'. Papist & Acres. Arab. 300 : 00 50:00:00 Crefoge 500 Acr'.

The said Lands were in the yeare 1640 held as the Inheritance of William Browne Irish Papist Bounded on the south with Edermine, west with the Slan, north with Dromgoule, & on the east with Ballincursy The soile with improvemt will yeild Wheate, Barley & Oates.

PART OF TEMPLE : SHANAN PARISH

Denomiacon Proprietors number profitable unpfitable value in names of Lands of Acres Land Land 1640 Two Sir Gerard Threescore Mead 012:00 10:00:00 Lowther Acres ruind Motibeg Arab 048:00 Mills Protestant 060 Acr'.

The said Lands were in the years 1640 held as the Inheritance of Sr Gerard Lowther Protestant Bounded on the south wth Browneswood, west with the Slan, north with Kilgoby, & on the east wiht Dromgoule The soile with improvemt will yeild Wheate, Rye, Barley & oates

Robert Wallop Esq. Protestant	Templeshanan Killiloge Dromgoule Clounhasten	nine hundred Acres.	Mead wood Arab:	005 : 00 030 : 00 865 : 00	80:00:0
		900 Acr'.	-		

The said Lands were in the yeare 1640 held as the Inheritance of Robert Wallop Esgr Protestant

Bounded on the south with Ballincursy & Crefoge, West & north with the River of Slan, & on the east with the Lands of Tomnefunshoge

The soile with improvemt will yeild Wheate, Rie, Barley & Oates

(65)

(66)

PARISH OF TEMPLESHANNAN

Edmond Doran Ir'. Papist	Kilpierse	Three hundred & thirtie Acres.	Mead wood Arab	001 : 00 029 : 00 300 : 00	36:00:0
and the Same	a la Sur adama	330 Acr'.	18	and the state of the	The Party of the

The said Lands were in the year 1640 held as the Inheritance of Edmond Doran Irish Papist Bounded on the south with the Blackwater West with the same & Corbally north with Ballineshimonagh & on the

east with Ballinmotybeg The soile with improvemt will yeild Rye and Oates

The number of Acres conteyned in this Parish are one thowsand seaven hundred flourescore & ten	& pasture 1513 0018 0259 In all 1790.	
--	--	--

GENERALL ASSTRACT. OF THE LARDS STLONGING TO SALLER PROTECTATION IN THE PROTECTATION OF THE PROTECTATION O

JOHNSOF.

	altain es to strain at servic	And Street of St	Joseff (to family the	

A GENERAL ABSTRACT OF THE LANDS BELONGING TO IRISH PAPISTS IN YE SEVERALL PARISHES IN BALLAGHGEEN BARONY, DISTINGUISHING YE QUALITIES THEREOF.

The Parishes names		number of Acres Arab: & past.	Meadow	Wood	Moore	the whole numbr of Acres in each Parish pfitable	unpfitable land	Page
Ardmaine		1461	006	IIO	065	1642		IO
Killenagh		0330		083	027	0440		14
Kiltriske			-	-	0.1/-	1 1 1== 170.		-
Donnoghmore		0346	5 m	-	- 10	0346		17
Kilmockrish		0416	006	004		426		20
Killancouly		0568	004	004	-	576	1. 1. 1. 1. 1. 1. 1. 1. 1. 1. 1. 1. 1. 1	23
Ballivalden		0239	002	-	-	241		26
Monemoling		1103	005	002		IIIO	-	27
Kilnemanagh		0506	004	007	-	0517		31
Mylenagh		1257	008	065	-	1330	-	34
Killylie		0157	003		-	0160		36
Castle Ellish		1358	009	013	-	1380	-	40
Ballivollowe		0702	003		-	0705		42
Margaretts		0060				0060		42
Kilcormock		1242	003			1245	-	46
Skreine		0405	003	016	-	424	-	47
Nicholas		0565	005	050	-	620		48
Killiske		0887	002			0889	-	51
Kilmologe		0157	003	-	-	0160		53
Ballineslany		0857	008	020		0885		54
Edermine		0858	005	002	-	0865	-	57
Ballyhuskart		24261	0081	319	-	2754		64
Templeshanan	• •	0600	001	229		0830		66
The whole		16500 : 1	088:1	924	092	17605		1

(70)

(69) 1

A GENERALL ABSTRACT OF THE LANDS BELONGING TO ENLISH PROTESTANTS IN YE SEV'ALL PARISHES IN BALLAGHGEEN BARONY, DISTINGUISHING YE QUALITIE THEREOF.

The Parishes names	number of Acres Arab: and past:	Meadow	Wood	Moore	ye whole numbr of Acres in each part	unprofitable	Page
Kiltennell	 1770	070	230	080	2150	100	7
Killenagh	 1309	000	090	050	1449	000	14
Kiltriske	 0040	000	017	000	0057	000	14
Donoghmore	 1808	000	000	000	1808	000	17
Kilmockrish	 1200	070	000	000	1270	000	20
Killancouly	 1443	015	OIO	000	1468	000	23
Ballyvalden	 1703	008	000	000	1711	000	26
Kilnemanagh	 0293	003	004	000	0300	000	31
Mylenagh	 0613	002	000	000	0615	000	34
Killylie	 0679	008	100	000	0688	000	36
Castle Ellish	 1019	010	001	000	1030	000	40
Kilcormock	 1274	000	000	000	1274	000	46
Killiske	 0800	004	052	000	0856	000	51
Kilmologe	 1559	018	012	000	1589	000	53
Edermine	 0526	010	020	000	0556	000	57
Ballyhuskart	 05651	002.1	045	000	0613	000	64
Templeshanan	 0913	017	030	000	0960	000	66
The whole	 17514:1	237:1	512	130	18394	100	

1 Pages 67 and 68 Blank in Text.

INDEX

AN INDEX OF THE NAMES OF IRISH PAPISTS.

А.	Page	K.	R.
B. Maylor Browne William Browne	$ \begin{array}{c} & 23 \\ & 57 \\ & 64 \end{array} $	Edmond M ^e James Kenshalagh 9 Edward M ^e James Kenshalagh 12 Anthony Kavanogh 27 Aeneas Kenshalagh 34	Owen McCahir Redmond9Oliver McGerrott Redmond9John Redmond10Alexander Redmond13Charles Redmond13Art McQuine Redmond14
с.	65	М.	Redmond Roche $\begin{cases} 60 \\ 61 \\ [Page] 7 \end{cases}$
Michaell Connor Nicholas Connor	22	Bryan Morchoe $\begin{cases} 33\\ 38 \end{cases}$	S.
George Cheevers		Teige Morchoe $ \begin{cases} 19\\ 33\\ 62 \end{cases}$	David Synnott $\dots 63$ Edward Synnott $\dots 62$
Thomas Codd	{ 38 48 50	James Morchoe James Morchoe	James Stafford Peirce Synnott 8
James Connor Jasper Connor	62	Thirlagh Morchoe 20 Hugh & Edmd Morchoe 25	Melzer Synnott 17 Richard Synnott 28
		Robert Maisterson $\begin{cases} 27\\ 30\\ 30 \end{cases}$	Edmond Synnott $\begin{cases} 3^2\\ 33\\ 2 \end{cases}$
D. John Doran	45	Owen Maisterson	Arthur Synnott $\begin{cases} 36\\ 39\\ 41 \end{cases}$
Bryan Doran Edmond Doran	{ 61 { 63 66	Alexander Morchoe 56 Edmond Morchoe 59	Mathew Synnott 49
F.	[66	Oliver Morchoe 59 Patrick Masterson 60	John Synnott { 63 T.
[Fugan, John	32]	Brann Morchoe 61	George Turner { 30 44

AN INDEX OF THE TOWNES NAMES BELONGING TO IRISH PAPISTS

A			Page				Page	e			0.750	Р	age
				Ballibran			19	10	Ballineclassy			21	41
Askingarran			IO	Ballisraduffe			23		Barnerodony				42
Argurtine			13	Ballinebarny			23		Ballinesker				42
Annaghfine			63	Balliedmond			27		Ballimore				47
				Ballineslany			27		Ballilenine				47
		10. 27.1		Ballinvacky			28	1000	Ballinroan				47
Е	3.			and the second second			Page]	73	Balliheige				47
Ballinetra		÷	8	Ballinvally	•••	-	29		Ballinemonybeg			5.	04 07
Ballidane			8	Balliduffe			30		Ballinemony				50
Ballingielosk		1	8				33	100	Ballintaggart				50
Ballinekilly			8	Ballihughreagh			30		Ballinroan				54
Ballinegrane			8	Ballimorrogh			30		Ballysillagh				56
Ballibreacon			8				5 30		Ballybrack				56
Boliany	-		9	Ballishancarrigh			1 31		Ballihemus				56
Balliloskey			9	Boleboy			32		Balliranell	1			59
Ballinecurry		- 11	9	Ballineclase		11 m. 1	36		Balliroe				57
Ballinvangan			IO	Ballinemony			- 0		Ballim cdonoghfin	1			59
Balliwalterbeg		The Real Property lies	12	Balliroe			0.0		Ballincursybeg		2025		61
Bolinehorny			13	Bolibregagh				1	Ballinemodagh				61
Ballimorrogh			14	Ballinragh		P- JISC		376.7	Ballimorry				61
Ballinvony		100	17	Ballivollow			2.2		Ballinmotibeg		19.	2	62
Balliclinhew				Ballina					Ballinmotimor				62
Balliadine		199	19	Blackconigers					Browneswood				65
				Ballina									-

75

INDEX

C.				a palate as			Page	STIML MA			Page
Caranvredy			07	Garrylogh			48	Muingeneboe			33
Coulnegullin			13	Garryhoboge			48	Molanreagh			43
Coulroe			22	Garrintrolan			63	Monreagh			50
Court			27				-5	Molangory			55
Caranmore			29					Mondonill			62
Croshue			36	K.							
Courtlogh			38					0.			
Cloundae			43	Knockneny	1.0		50				
Clynemicktiry			49	Killily			36	Owlortt			32
Courclalagh			50	Kilmologe			52	Owlort			43
Coulnemaine			54	Killanyduffe			17	Owlortvoick			44
Coulnaboy			56	Kilbrid			61	Oyle			54
Coolcunckbeg			56	Kilmolony			10				Page] 74
Clounmore	* *		60	Knockdullin			23	Owlortleaghbeg			59
Couledine	* *	••	63	Kilpierse			66	Owlortleagh			64
Crefoge	• •		65	Knockshemoling			23	o mor trought			04
cretoge	• •		05	Killeagh	5		43 25				
				Kilcotty		•••		R.			
D.				Kilcorky & Ton	··	••	63	IX.			
D.				Knockrahin	igady	**	27	Rahin			**
D			2.5			• •	64	Rahinlosky	* *		13
Dundrum			20	Keilnecircky			29			** -	27
Derry	* *		62	Killuserky			29	Rahinderrige			27
				Keile		1.4.4	32	Rahale	* +		54
				Kilgowne			32	1			
F.				Knockneskrine			47				
				Karrimore	••		33	S.			
ffunshoge			23	Killelinroth			48				
ffurcketreagh			56	Kildoran	++	**	38	Sranekeepale			47
				Kilconibe	Dee .		43				
G.								T.			
Glanridery			8	L.				Tobersculibin			23
Glanbarran			IO	1 1				Toberlony	* *		33
Garrindaniell			27	Logneglogh			27	Tinknock		ا	33
Garryduffe		5	32	Loughlagh			33		100)	44
	1.1.1	2	43	a and a provide the second				Torkeile			48
Garrybran			33					Tomflough		49	[?48]
Garrymorchoe			34					Tinrahin			49
Garrymore			38	M.							
Garryniske			39								
Garrybaden			39	Monyfarny			IO	U.			
Grange		0007	43	Monenarrige			25				
Glanrany			45	Monevollin			32	Uskibegg			39

AN INDEX OF THE NAMES OF ENGLISH PROTESTANTS &c.

А.	Page	К.	and the second s	Р.	
Arthur Asyle	15. 16	Henry Kennay	·· 29, 44, 50, 53,	William Plunkett	45
С.	E. ud.		57, 59, 63	S.	
Sr Walsingham Cooke	II, I2, I4, I7,	L. Sr Gerard Lowther	66	William Satchcheverell T.	38
Edward Chichester	{ 5 6	M.		Francis Talbott	26, 35,
D.	10	Lord Mountnorris	18, 22, 23, 25,	w.	40, 53, 60
Robert Dixon	36		34, 40, 46, 51, 52	Robert Walloppe	$\begin{cases} 64 \\ 66 \end{cases}$

INDEX

AN INDEX OF THE TOWNES BELONGING TO ENGLISH PROTESTANTS &c.

			Page				Page	chial di anap			
А.				Ballinloe			18	Killenagh			II
Askisillagh			40	Ballihobog			18			IP	age 76
Askifarnagh			40	Ballinegan			22	Killmihill			16
			7-	Ballilocklorcan			22	Kilmockrish			18
				Balliawoy			22	Kilcankully			22
B.			-	Ballim csymonfi	ne		22	Kilnesmuttan			22
				Ballirahin			23	Killnesilloge			25
Ballincrosmore			64	Balliconiger			25	0		(25
TT 111 1			57	Ballivodran			25	Killnow		1	34
Ballislilagh			53	Ballivadock			25	Kilmacody			25
Ballikelly			53	Ballindubride			25	Kilpatrick			29
Ballina			53	Ballydrissach			25	Knockanme sh			35
Boliboy			38				-5	Killmorock			45
Ballilody			40					Killiske			51
Ballirea	1		40		3.			Killeloge			66
Bolirae			40								
Ballineclassy			44	Crannelea			5	L			
Bolefarnoge			50	Courttowne			6		-		
Ballibeg			50	Clonevan			16	Lvtter			18
Ballilucas			51	Coolockmore			II				
Ballideine			52	Coolockbeg			II				
Ballinkelleg		1.1	53	Cahoire			16	M			
Ballirandle			59	Coulockboy			17				
Ballivoran			53	Castle Morcho		1.100.1	18	Mone Alexand	r		6
			53	Castle Ellish			28	Mongancohir			II
Bolinemerigdan		1	53	Coolknockmore			57	Moneleagh			16
Ballinesra			59	Clounhastin			66	Monymore			23
Ballingowne			34			4.4		Monkill			36
Ballinegory			35					Monvollin			44
Ballinvally			36	D				Motybegg			66
Ballinkeiloge			36					5 00			
Ballimckae			36	Darranagh			46	Ē			
Ballinekeloge			36	Drumgole			66	Prospect			б
Balliknockan			38	0				Parkneshooke			.14
Ballintarsny			34					Parkemore			16
Ballilosky			34	E				Poldarisk			53
Ballinegrisa			29								and a second
Ballinehowns	· ·		29	Edermine			57	R			
Ballinglogh			26								
Ballingowne			25					Rahingurrins			6
Ballivalden		**	25	G				Rahens			11
Ballinehask		5	05	Children and the							
		2	22	Glanvally			5	S			
Ballincarick			5	Garrynow	122		12				
Ballinemony	1.5	6	, 16, 22,	Gery			16	Scoole			16
-			35	Glascarrck			16	Selurniagh	••		16
Ballicamclony			6	Garrymule			25	Slevegran			38
Ballicale			6	Garrons			34				
Beanock	10		6	Glangarick			44	T			
Ballinscartan			6	Garryvaron		**	52	-		*	-
Balliduffe			II	Garryaden			40	Tomsillagh			6
Balliwalter	**		, 16	Garrintrolan			63	Tonduffe	••		II
Balligarett	**		15					Toerduffe			12
Ballibrenig			16					Tingurry	**		17
Ballincavan			16	K				Taninvony	••		18
Ballinowlort	++		16					Tankerry		• •.	18
Ballingaine	**		17	Kildermott			5	Tannedan			18
Ballinury			18	Kilbride			6	Tantesgeen		• •	23
			18	Knockduffe			6	Tomlan			57
Balliheige Ballinegaron			18	Knockwillin.			6	Templeshanan			66

77

AN INDEX OF CASTLES, MILLS, WEARES, CHURCHES, ABBYES AND STONEHOUSES on the severall townes & lands formerly belonging to Irish Papists, & such of ye said Castles &c as are not tenantable are marked with ye letter R.

Townes Names	-	Castles	Mills	Weares	Churches	Stonehouses	Page
Browneswoods		or R	00	00	00	00	65
Balliduffe		00	or R	00	00	00	29
Ballineclassy		00	00	00	00	OI R	41
Bolimore		OI	00	00	00	00	47
Couledine		OI R	OI R	00	00	00	63
Cloundae		00	00	00	00	or R	43
Coranvredy		00	00	00	00	or R	07
Garrylugh		00	02 R	00	00	OI R	48
Kilcorky		00	OI R	00	00	00	27
Owlort		OI R	00	00	00	00	32
Rahale		00	00	00	00	OI R	54

AN INDEX OF CASTLES, MILLS, WEARES, CHURCHES, & STONE HOUSES, on ye severall Townes, & Lands formerly belonging to English Protestants And such of the same as are not tenntable are marked with ye lre (R) for a Ruine.

Townes Nan	nes			- Admin		_	- La
Ballivadack		OI R	00	00	00	00	25
Ballinemony		00	00	00	00	OI R	6
Ballimony	·	00	00 .	00	00	OI R	35
Knockwillin		00	OI	00	00	00	6.
Kilbrid		OI	00	00	00	00	6
Motybeg		00	02 R	00	00	00	66
Prospect	· · · ·	00	00	00	00	01	6
Tomduffe	14.4	OI R	00	00	00		II

WEXFORD, JANUARY 29TH 1654.

I doe attest the aforemenconed survey to be according to the neerest estimate in each perticuler that could be obteyned by us from the Jurye and other ye best informacon and observacon which we had or could procure The same being carefully examined And is returned By me.

Ed. Readinge.

A true copy. M. J. McENERY, 3rd June, 1908.

WEXFORD

The Barony of SHILMALEER*

The name of the severall Parishes and parts of Parishes Conteyned therein

TAMON¹

Part of BALLINGLEY²

HORETOWN

BALLYLOLAN³

KILGARVAN

BALLYMITTIE

CLONGEENE

ENCH

Part of ADAMSTOWNE

KILBRIDE

GUSTUFFE (Alias Ballyshealan)⁵

Part of JOHNS⁶

ARDCANRUSH CHAPPEL CARAN⁷ Part of CLONMORE⁸ KILLURING CARRIGGE KILPATRICK ARDCROMAN⁹ Part of BALLYNESLANY¹⁰ TAKILLEN ARDKEAVAN ARDCOLLOM MARGARETTS¹⁰

SKREINE 10

¹ The modern parish of Taghmon is located in the baronies of Shelmaliere West and Bargy. ² Quaere "part" parish; the whole of the modern parish of Ballingly is returned within the barony of Shelmaliere West. ² Cf., modern Ballylannan parish. ⁴ Cf., present parish of Newbawn. ⁵ Cf., repsent parish of Coolstuff. ⁶ Quaere present parish of Ballyhoge. ⁷ Cf., present parish of Killurin. ⁸ Remainder of parish in barony of Bantry. ⁹ Cf., present parish of Ardtramon. ¹⁰ Remainder of parish in barony of Ballaghkeen.

* Now represented by the baronies of Shelmaliere East and West.

WEXFORD

The barony of anti-MALLER

The name of the severall Parishes and parts of Parishes Contequed therein

ARDCANARISER

EHAPPEL CARAN

Thread SECONDO I Delay Transfer to English Pretwonels, and said of WOLENGH are not

Manual State

un instruction

GUONOLENE

ENCH

BIR OF ADAMSTOWNE

KILBRIDE

Same Hannenn

Part of JOHNS*

MARGARETTS"

SKREIME

¹ The modern parish of Taginane is located in the horonics of Elisimations West and Dargy. ¹Games' "part 'quinter the whole of the modern parish of Ballergy's strategical within the barray of Statematers' West. * Of, modern Ballynder, * Of, present parish of Westman, 'Of, require parish of Dollarsh * Games present parish, of Hullynder, 'Of, present parish of Statematers' in having of Handry, * Of, resent parish, of Applynames. * Hemataker of parish in territy of Ballyndraws.

" Within presidented by the Introduct of Schemations East and West,

The Discription of the Barony of Shilmaleire

With its Meets and Boundes thereof.

The said Barony lyeth Northwest from the Castle of Wexford (on both sides of the Slane) the neerest part of it distant two miles and a halfe Begining at the White Stone of Barneboro and so westward to Ballyhooe two miles thence eastward to Kilcorlagh one mile and a halfe thence westward to Castlesooe and so to Redmonds towne joyning to the Slane foure miles and a halfe still meering wth the Barony of Ballaghgeen Thence by the Slane Northward to Killgibbon Crosse the water two miles thence westward to Kill Irrea one mile, thence southwest to Tingroue one mile, thence south to Reddenagh one mile, and from thence southward to Coolteen three miles thence north to Tomcoole halfe a mile thence northwest to Ballyvoron and soe westward to Harristowne one mile, from thence southwest unto Brownes Castle another mile, thence northwest to Dungeare and soe to Kilgarvan one mile & a halfe, thence Northwest to Cancrosse one mile, thence north to Baresillogee one mile thence westward to the floord of Marny and soe to Ballyshanan two miles, thence westward to Carrige Birne and soe through Carrig Birne to Carriggdigue¹ one mile and a halfe still meering with the Barony of Bantry thence south to Brownestowne and soe to Kilbreny one mile and a halfe thence westward to Inchepheirish adjoyning to ye River called Owneduffe halfe a mile soe south east by the said River to Ballilonnan three miles meering wth ye Barony of Sheelbirne thence eastward unto Pullinstake & soe to the ffoord of Tullaykennay two miles and a halfe thence to Coolrahin and soe eastward to Aghfadd , Weares, Mills & Churches on the Townes & Lands two miles, thence south east to Aghnegan Castle belonging to English Protestants. from thence to the Castle of Dirre two miles

meering wth the Barony of Bargie thence northeast through ye mountaine of ffort to Collestowne foure miles thence eastward to Colledge & soe to Esmonds Collcotts one mile & a halfe thence northeast meering with the Comons of Wexford to the Brooke of Carrcurr one mile, thence southeast through the water of the great Island one Leage, soe to the Island Brest and thence to ye Barr of Wexford one Leage meering with the Barony of ffort thence by the sea:side to the White Stone of Barnebore North east three miles.

The severall Indices to the ensueing Survey are sett downe at the end of this Booke as followeth (vizt):

In the 57th page of this Booke is set downe a Generall Abstract of the number of Acres in each parish, with their severall Qualities belonging to Irish Papists.

In the 58th page is the Generall Abstract of the number of Acres in each Parish wth their severall Qualities belonging to English Protestants.

In the 59th page and pte of the 60th is an Alphabeticall Index of each Irish Papists Name and in the 60th & 61st are the names of the Lands & Towns belonging to the said Irish Papists.

In the 62^a page is also an Index of the English Protestant Proprietors names Together with the Lands & Townes belonging to them.

In the 63^d page is an Index of the Castles, Weares, Mills, Churches on ye Townes & Landes formerly belonging to Irish Papists.

In the 63^d page is an Index of the Castles,

¹The penultimate letter in text may read n or u.

BARONY OF SHELMALIERE

Tamon Parish

THE DISCRIPCION OF ITS MEETS AND BOUNDES.

The said Parish lyeth flive miles west from the Castle of Wexford the Boundes whereof Beginn at the Ditch meering with Bantry on Knocktoodor of the Land of Dongeare and soe by a ditch leading to the Pill southeast halfe a mile thence eastward by the said River to a Highway meering betweene Ballykenegan and Harristowne halfe a mile thence to the Cassaghduffe and through the Moore meering with Tomcoole eastward to the Pill one mile Thence eastward by the Pill to Aghnegrah, from thence southward by a Brooke meering with Cusduffe to the Highway leading from Tamon to Wexford halfe a mile thence southward through the Bogg leading to the lower end of Blaseknock meering wth Bargie one mile thence North to the Cawsye of Ballynegallagh, thence southward through the Moore to the floord of Ashestowne and through a Redd moore to the ditch meering betweene Aghermon & Bargie westward leading to the Streame of Tullakennay one mile and three Quarters thence northwest through a Moore to the Ditch on the southside of Knockenemressin meering betwixt the land of Ardenegh and Knockcortan and by that ditch westward to the Streame of Slevey one mile and a Quarter thence through a moore northwest to the River of Pill one mile meering with Ballymittie Parish thence norward along the Pill to Aghnecorry neere the Bridge of Dongeare three miles meering with the Parish of Horetowne thence to the ditch of Knocktudor mearing wth the Parish of Kilgarvan and Bantry (where the meere began) one mile

I

2

TA		

Proprieto ^{rs} names & Qualificacons	ye Denominacon of each pcell of Land	ye number of Acres by Estimacoñ	ye Qualitie and Quantitie of pfitable land	The unpfitable Land	ye value in the yeare 1640
Robert Roche Ir. Papist	Dongeare & Malmontry I Plowland and $\frac{1}{2}$ of a plowland	one hundred & ffourescore Acres.	Moore & Pasture } 030:00 Arable 130:00 Wood 020:00		[£] 20:00:00
		180 : Acr.			20:00:00

The said Lands of Dongeare & Malmontry were in the yeare 1640 held as the Inheritance of Robert Roche Irish Papist.

Bounded on the south wth Tamon on the West wth Ballyloskran & Kilgarvan on the North wth Heystowne & Ballybrickett on the east wth Brownes Castle

The Land with improvemt will yeild Rye and Oates.

A smale Pile of stone out	David Synnott Ir. Papist	Brownes Castle I plo: land & 1/2 of plo: l:	one hundred & ffourescore Acres	Arab. Past wood	120 : 00 040 : 00 020 : 00	1975 - 1972 - 1974 1977 - 1977	09:00:00
of repaire.	to have a later		180 : Acr.			-	09:00:00

The said Lands of Brownes Castle were in the yeare 1640 held as the Inheritance of David Synnott Irish Papist Bounded on the north wth the Streame or River of Pill, on the east wth the fforest and Tamon & on the West wth Malmontry

The Land wth improvemt will yeild Rye and Oates

Will ^m Esmond Ir. Papist	Ballykenegan 1/2 of a plo: land	Threescore Acres	Past Arab.	020 : 00 040 : 00	04:	00:00
		060 : Acr.			04 ;	00:00

PARISH OF TAMON

The said Lands of Ballykenegan were in the years 1640 held as ye Inheritance of William Esmond Irish Papist in free & Comon Soccage.

Bounded on the east wth Ouldbooly on the south wth Black ditch on the west wth Harristowne & on the north with Ballyvoron

The Land with improvemt will yeild Wheate Rye & Oates.

			TAMON			3
	Proprietors . names.	Denominacon of Land	ye number of Acres.	ye profitable Land.	unpfitable Land.	value in 1640.
A Castle & Baune & hath a	-	Slevey I plow land	one hundred & ffourescore Acres	Arab: 120:00 Past 060:00		[£] 15:00:00
weare on a little River neere it out of	Alexander Rossiter Ir Papist	Rahin 1 plo: Land	One hundred & ffourescore Acres.	Arab: 120 : 00 Past: 060 : 00		15:00:00
repaire		Newtowne I plo: Land	One hundred & ffourescore Acres.	Arab: 120:00 Past 060:00		20:00:00
-		-	540 Acr.			50:00:00

John Quony Ir. Papist	Aghermon I plo: Land	Two hundred Acres	Moore 666 : 00 & past 6 Arab. 140 : 00	20:00:00
	1	200 Acr	- Alab. 140.00	20:00:00

The said lands of Aghermon were in the yeare 1640 held as the Inheritance of John Quony Irish Papist. Bounded on the east with Rochestowne in Bargie on the south wth Tullakennay and Ballinknock, on the west with Hilltowne & Knockcortan and on the north with great Ardenegh and Coolrahin The Land wth improvemt will yeild Wheate, Barley and Oates.

A faire Castle	Nichās Bryan	Tamon Seaven Plo: Lands	eight hundred and ffortie Acres.	Meadow 010:00 Moore 160:00 Arab: 670:00	100:00:0
	Robert Roche	1	840 : Acr		100:00:0

The said Towne was formerly a Markett towne Incorporate and hath in the midst of it a faire & strong stone Castle indifferent well in repair A usuall Through 'fare on the Road twixt Wexford & Waterford as also twixt Wexford and Rosse.

TAMON

The said Lands of Tamon were in the yeare 1640 held as the Inheritance of Nicholas Mayler of Duncormick as Cheife Lord and next to him Will^m Hore of Harperstowne had an interest together with severall others all Irish Papist. Bounded with Ballintortan & Aghfaed on the East with Ballynegallagh & Coolcoll on the south with Trassistowne and Mallmontry on the West and with Brownes Castle and the florrest on the North.

Most of the Land wth improvemt will yeild Wheate, Barley, Rie, Pease & Oates

BARONY OF SHELMALIREE

	Proprietors names.	Denominačon of land	ye number of Acres	profitable Land	unpfitable Land	Value in 1640.
Ruind Castle	W ^m Hore Ir' Papist	Trassestowne three Plo: L:	three hundred & threescore Acres	Past & moore } 060:00 Arab 300:00		[£] 40:00:0
			360 : Acr'.			40:00:0

The said Lands of Trassestowne were in the yeare 1640 held as ye Inheritance of William Hore Irish Papist Bounded on the east with the Land of Tamon & Coolcoll, on the south wth the Land of little Ardenegh, on the West wth the Streame or River of Pill & on the Northwest wth the Pill and Mallmontry. The Land wth improvemt will yeild Wheate, Barley & Oates.

A Smale Castle in Repaire & a faire	Ir. Papists	Ardenegh 1 Plo: land & $\frac{1}{2}$ a Plo: L:	Three hundred Acres	Moore & Past } 060 : 00 Arab: 240 : 00	30 : 00 : 00
Thatchd house.			300 : Acr'.		30:00:00

The said Lands of Ardenegh were in the yeare 1640 held as ye Inheritance of William Hore or Alson Hore Irish Papists

Bounded on the east wth the Land of Collrahin, on the south wth the Land of Aghermon and Knocktortan on the West wth Slevey & little Ardenegh and on the North wth little Ardenegh

The Land wth improvemt will yeild Wheate, Barley and Oates.

TAMON

	and the second second		<u>.</u>		
Proprietors names	Denominačon of land	Numbr of Acres	profitable Land	unpfitable Land	value in 1640
Will ^m Sutton	Blackditch		Past 010 : 00		[£]
Ir Papist of Ballykerroge	3 of a Plo: L.	ffortie Acres.	Arab: 030:00		01:00:0
of Danykerroge		40 Acr'.			0:00:10

The said Lands of Blackditch were in the yeare 1640 held as ye Inheritance of William Sutton Irish Papist. Bounded on the east with Old Booley on the south with the Pill on the West with Harristowne & on the North with Ballykenegan

The said Land with improvemt will yeild Rye and Oates.

Christofer ffurlong & Edmond Hire Ir'. Papists	Ould Booly I Plo:land	one hundred & twentie Acres.	Past Arab	020:00 100:00	12:00:0
		120 Acr'.			12:00:0

The said Lands of Old Booley were in the yeare 1640 held as the Inheritance of Christopher flurlong & Edmond Hire Bounded on the east & south with the Pill on the West wth Harristowne and Tomcoole on the North. The Land with improvemt will yeild Wheate, Barley & Oates

Richard ffitz : Henry Ir'. Papist	fforest $\frac{1}{2}$ a Plo: L:	ffourescore Acres	Past Arab:	020 : 00 060 : 00	6:00:0
		080 : Acr'.			6:00:0

The said Lands of the florrest were in the years 1640 held as the Inheritance of Richard flitzHenry Irish Papist held as is alleadged in Capite no evidences to be gotten

Bounded on the east with the Streame or River of Pill, and the Land of Ballintortan south with Tamon, West with Brownescastle and North with the Pill.

The soyle with improvemt will yeild Rye & Oates

TAMON					
Proprieters names	Denominaõon of Land	Number of Acres	profitable Land	unpfitable Land	Value in 1640
Nichäs Meyler Robert Devereaux	Meylers Coolcoll	Three score Acres.	Past. 010:00 Arab 050:00		[£] 03:00:0
Ir'. Papists		060 : Acr'.			03:00:0

The said Lands of Meylers Coolcoll were in the yeare 1640 held as the Inheritance of Nicholas Meylers or Robert Devereaux Irish Papists

Now Claymed by Colon¹¹ Nicholas Devereaux Protestant Bounded on the east wth Ballynegallagh on the south with Devereux his Coolcoll and on the northwest wth the Land of Trassestowne & Tamon To this belongs Comon of Pasture on Tamon Lands.

Entered in ye Booke of Bishopps Land	Coolcoll	Three score Acres	Past 05:00 Arab 55:00	03:00:0
Nicholas Devereux Protestant	great Coolcoll	one hundred & fiftie Acres	Past & moore 30:00 Arab. 120:00	15:00:0
Entred in ye Booke of Bishopps Lands	Little Ardenegh one Plo: land	Two hundred Acres	$ \begin{array}{c} \text{moore &} \\ \text{Past} \\ \text{Arab.} \\ \text{160:00} \end{array} $	18:00:0
	and a $\frac{1}{2}$	150 : Acr'. [So]	Arab. 100:00	36:00:0

The said Lands of Coolcoll were in the yeare 1640 held as the estate of Nicholas Devereaux, but whither in ffee or by lease wee cannot certaynly learne upon further Inquiry Great Coolcoll is found to be ye Inheritance ye other two pcells in Lease Bounded on the east wth Ballynegallegh on the southwest wth great Coolcoll and on the north wth Meylers Coolcoll Great Coolcoll Bounded on the east wth Ballynegallegh on the south with Coolrahin on the west wth little Ardenegh and Trassestowne and on the north wth Devereaux his Coolcoll Little Ardenegh bounded on ye east wth Coolrahin and Coolcoll on the south wth great Ardenegh on the west with Slevey and Rahin & on the north with Trassestowne The aforesaid Lands wth improvemt will yeild Wheate, Barley & Oates.

		TAMON				7
Proprietors Denominación names of Land		number of Acres	Profitable Land		unpfitable Land	Value in 1640
Arthur Chevers Ir. Papist	Coolrahin one Plo: L:	one hundred & twentie Acres	Mead Moore Arab:	001 : 00 030 : 00 089 : 00		[£] 09:00:0
		120 Acr'.		- INT		09:00:0

The said lands of Coolrahin were in the yeare 1640 held as the Inheritance of Arthur Cheverse Irish Papist Bounded on the east wth Ballynegallegh & Rochestowne on the south wth Aghermon Land on the west with great Ardenegh & on the North wth great Coolcoll.

The Land wth improvemt will yeild Wheate, Barley and Oates

The number of Acres in this Parish are three thowsand Two hundred & thirty } where of	$ \begin{array}{c c} Mead & & & \\ \hline Moore & & \\ f & Wood & oo40 \\ Arab: & 2404 \\ Past & o585 \end{array} $ In the wh	nole 3230.
---	---	------------

BARONY OF SHELMALIERE

Ballinglie Parish

THE DISCRIPCON OF ITS MEETS AND BOUNDES.

The said Parish beginneth at Pulleene entering into the Pill of Rosgarland and soe to the Pill northward to Staffords back one mile thence eastward to the Brooke of Ballymitty meering with the Parish of Tamon and Ballymitty one mile thence southwards to Aghegerranbricke halfe a mile thence southward to Kilderry Crosse halfe a myle meering with the Parish of Ballymittie by a little Brooke thence southwest to the Pulleene meering with the Barony of Bargie by a ditch

8

BALLINGLIE					
1					
	number	Profitable			

Proprieto ^{rs} names	Denominačon of land	number of Acres	Profitable Land	unpfitable Land	Value in 1640
Entr'd in the Booke : of Bishops Land. Nichas Deveraux Protestant	Ballinglie & Colgrenan	Two hundred & ffortie	Marsh & }000 : 00 & Past Arab 180 : 00		30:00:00
Protestant	Colgrenan	240 : Acr'.		-	30:00:00

The said Lands of Ballinglie and Coolgrenan were in the yeare 1640 held as the Inheritance of Nicholas Devereaux Protestant Bounded westward with the River of Pill on the south wth Kilkenan &

BALLINGLIE

and Sheastowne, on the north with the Land of Arnestowne, and on the east with Ballymittie and Hilltowne The Land wth the ordinary improvemt will yeild Wheate, Barley, Rye & Oates.

Proprietors Names	Denominacon of land	number of Acres	profitable land	unpfitable land	value in 1640
Marcus Chevers Ir. Papist	Arnestowne	one hundred thirtie & ffive Acres	Moore & Past Arab. 90:00		[£] 20:00:0
		135 : Acr'.			20:00:0

The said lands of Arnestowne were in the yeare 1640 held as ye Inheritance of Marcus Cheevers Irish Papist Bounded on the east with Ballymittie and Marshastowne¹ on the south with the Land of Ballymittie and Kilderry

on the West with the River of Pill and on the North with the Land of Coolceese

The Land win improvent win yeld whea	are, barrey a Ua	ites	
The number of Acres in this Parish are one	whereof	(Arab 090)	To see which were doned
hundred thirtie & ffive		{ Moore &] }	In ye whole 135 Acr. ²
		& Past [045]	

Horetowne Parish

THE DISCRIPCON OF ITS MEETS AND BOUNDES.

The said Parish beginneth at the Water called Corriggdaowne on the River of Pill and soe along the River of Phowkes mill by Phowkesmill & to Aghnetrey one mile & a halfe thence along the said Streame or River Northeast to Aghneglogh halfe a mile, thence along the Highway easterly to the Rath of Ballygort thence by a smale Brooke to the ffoord called Aghvaddybigg a Quarter of a mile thence along the River of Pill to Aghnegrie southerly a quarter of a mile thence along the said River of Pill to Corigg two miles.

¹The second *a* in this name is underlined in text and "So" written in the margin. ³Obviously omits 240 acres entered in Book of Bishop's Land.

	Proprieto ^{rs} names	Denominacon of land	number of Acres	Profitable Land	unpfitable land	Value in 1640
A faire						[£]
Castle but some- thing		Great Horetowne	ffoure hundred Acres.	Arab: 300:00 Moore 660:00 & Past 8 Wood 040:00		28:00:0
out of Repaire Iwo Mills	James ffurlong	Harsmeade & Rahinduffe	One hundred & threescore Acres	Arab 120:00 mead 005:00 Past 035:00		40 : 00 : 0
	Ir'. Papist	Shannoyle	one hundred & twentie Acres.	Arab: 080:00 Past 039:00 mead 001:00		20:00:0
		Cullestowne	Two hundred Acres ¹	Arab 020:00 Past 070:00 Wood 010:00		20:00:0
			880 'Acr'	wood 010,00		108:00:0

HORETOWNE PARISH

All the said Lands of Great Horetowne Harsmead and Rahinduffe Shannoyle and Cullestowne were in the yeare 1640 held as the Inheritance of James flurlong Irish Papist. Bounded on the east wth Ballinloskrane & little Horetowne, on the south and west wth Phowkesriver & on the

Bounded on the east wth Ballinloskrane & little Horetowne, on the south and west wth Phowkesriver & on the North wth Camrosse & Athsaggard

The Land with improvemt will yeild Wheate, Barley & Oates.

An old Ruin'd	John ffurlong Ir.' Papist	Ballinloskran	Two hundred & ffortie Acres	Arab Past	210:00	40:00:0
Castle		-	240 acr'.			40:00:0

The said Lands of Ballinloskran were in the yeare 1640 held as the Inheritance of John ffurlong Irish Papist. Bounded on the east with the River of Pill, south with little Horetowne, West with great Horetowne and Cullenstowne, and on the north with Shannoyle

The Land with improvemt will yeild Wheate, Rie, Barley & Oates.

HORETOWNE

Proprietors Names	Denominacon of land	number of Acres	Profitable land	unpfitable land	value in 1640
ffrancis Talbott Protestant	Little Horetowne	Threescore Acres	Arab 40:00 Moore 20:00		[£] 11:00:0
		060 Acr.'			11:00:0

The said lands of little Horetowne were in the yeare 1640 held as the Inheritance of ffrancis Talbott Protestant. Bounded on the east with the River of Pill, southwest with the Pill & Harsmead west with great Horetowne & north with Ballinloskran.

The Land wth improvemt will yeild Wheate, Barley & Oates.

The number of Acres in this Parish are one thousand one hundred and floure score	$ \begin{array}{c} { \left\{ \begin{array}{ll} { Arable} & 870 \\ { Past} & 254 \\ { Wood} & 050 \\ { mead} & 006 \end{array} \right\} } \end{array} $	In all 1180 Acr'.
--	--	-------------------

'It will be observed that the acreages in the adjoining column amount to only 100 acres.

9

BARONY OF SHELMALIERE

Kilgarvan Parish

THE DISCRIPCON OF ITS MEETS AND BOUNDES.

The said Parish beginneth at Aghnegrie a Quarter of a mile distant from the Church of Kilgarvan eastwards from Aghnegrie to Bunaskegiranduffe south along the Brooke a quarter of a mile, thence by the Brooke Westerly to Balligort a quarter of a mile, thence northeast to Aghneglogh halfe a mile thence by the Brooke eastward to Aghnetrey halfe a mile, thence to ye Mill of Ballyshanan northerly along the River one mile thence by ye Brookeside northeast to the floord of Glannowre one mile, thence along the Highway easterly to Baresillogee one mile, thence to the Black stakes easterly a quart^{*} of a mile, and thence easterly along the Moore to Lemstone halfe a mile thence along the Brooke southerly to Aghnegrie two miles meering with Bantry from the Mill of Ballyshañan

KILGARVAN

Proprieto ^{rs} Names	Denominacon of land	number of Acres	Profitable land		unpfitable land	value in 1640
Richard Whittie Kilgarv Ir': Papist	Kilgarvan	one hundred & twentie Acres	Arab. Past.	110:00 010:00		20:00:0
		120. Acr'.				20:00:0

The said lands of Kilgarvan were in the yeare 1640 held as ye Inheritance of Richard Whittie Irish Papist Bounded on the east with Dongeare southwest with Ballinloskran and Shannville & on the north with Camrosse

& Heystowne

The Land will yeild wth improvemt Wheate, Barley & Oates.

Proprietors names	Denominacon of Land	number of Acres	Profitable Land		unpfitable land	value in 1640
Robert Haye	Rasillagh	one hund'd & twentie Acres	Arab. Past	110:00 010:00		[£] 22:00:0
Ir. Papist Athsaggard	Athsaggard	one hundred & twentie Acres	Arab: Past	080 : 00 040 : 00		20:00:0
		240 Acr.				42:00:0

The said Lands of Rasillagh and Athsaggard were in the yeare 1640 held as the Inheritance of Robert Haye Irish Papist

Bounded on the east wth Shannoile south with Collenstowne, west wth the River of Phewkesmill & Ballyshanan & north with Glannowre

The Land wth improvemt will yeild Rye and Wheate.

James ffurlong Ir. Papist	Glannowre & Ballyvirgin Camrosse & Rathcoile	one hundred & twentie Acres two hundred & ffortie Acres	Arab: Past Arab: Past	080:00 040:00 140:00 100:00	10:00:0
		360 Acr.	1	and a state	39:00:0

The said lands of Glannowre & Ballyvirgin Camrosse, & Rathcoile were in the yeare 1640 held as the Inheritance of James flurlong Irish Papist

Bounded on the east wth Heystowne & Baremony, on the south wth Kilgarvan Shannoile & Rathsillagh on the west wth Rathsillagh and Adamstowne on the north with Donowny

The Land with improvent will yelld the	ordinary Gran	nes.	
The number of Acres in this Parish are	whereof	Arab:	520 In all 720 Acres.
seaven hundred & Twenty acres	ſ	Past	200 5

Ballymittie Parish

THE DISCRIPCON OF ITS MEETS AND BOUNDES.

The said Parish beginneth at the floord called Aghbunechlea and thence eastward to the Moore of Slevey one mile thence southeast to the Curregh of Aghermon one mile still meering with the Parish of Tamon by a sinck and Moore thence south by a Streame to the floord of Tullakennay halfe a mile thence westward to the Crosse of Kilderry (through a Moore) one mile mereing with Bargie, thence northeast to Aghgirranbrick by a sinck and so to the Mill of Ballymittie halfe a mile, thence northward to Colfers Crosse by the Highway and soe westward by a ditch to Staffords back one mile meering with the Parish of Ballinglie, and thence northwards by the River of Pill to the floord of Aghbunechlea halfe a mile

-	Proprietors names	Denominacon of land	number of Acres	Profitable land	unpfitable land	value in 1640
A faire Castle in good		Hilltowne	one hundred & flourescore Acres	Arab: 120:00 Moore & Past } 055:00		[£] 16:00:0
repaire A ruind mill	William Esmond Ir'. Papist	Ballymittie	one hundred & ffourescore & ten Acres	mead 005:00 Arab: 120:00 Moore 064:00 & Past		16:00:0
		Ballinknock	one hundred & ffourescore Acres	Arab: 130:00 Moore & Past $\left. \right\}_{050:00}$	9	10:00:0
			550 acr.			42:00:0

BALLYMITTIE

The said Lands of Hill towne Ballymittie & Ballinknock were in the yeare 1640 held as the Inheritance of William Esmond Irish Papist

Bounded on the east wth the Land of Aghermon and Tullakennay on the south wth the Land of Harristowne, on the West with Ballinglie and on the North with Knocktortan

The Land with improvemt will yeild Wheate, Barley, and Oates.

BALLYMITTIE						
Proprietors names	Denominacon of land	number of Acres	Profitable land	unpfitable land	value in 1640	
Pierce ffitz:Henry	Knocktortan	one hundred	Arab: 120:00		[£]	
Ir.' Papist		ffourescore & ten Acres	Moore & Past } 069:00 Mead: 001:00		18:00:0	
		190. Acr'.			18:00:00	

The said Lands of Knocktortan were in the yeare 1640 held as the Inheritance of Pierce fitz : Henry Irish Papist Bounded on ye east wth great Ardenegh, on the south wth Ballymittie on the west wth Arnestowne & Coolcleeffe & on the north wth little & great Ardenegh.

The Land	wth improvemt	will yeild Wheate	, Barley & Oates.
----------	---------------	-------------------	-------------------

Walter Gilbert & Margaret Lamport	Marshallstowne	one hundred & & ffourescore Acres	Arab. 120:00 mead 010:00 Moore \$050:00	15:00:0
		180 Acr'		15:00:0

BARONY OF SHELMALIERE

The said Lands of Marshallstowne were in the years 1640 held as the Inheritance of Walter Gilbert & Margarett Lamport

Bounded on the east wth Knocktortan & Slevey on the south wth Coolcleefe on the West with the Pill & on the north with Newtowne

The Land wth improvemt will yeild Wheate, Barley and Oates.

It having a Conveniency to have mending brought (by a little Streame) from ye Sea Shore.

Walter ffurlong Ir'. Papist	Coolcleefe	one hundred & ffourescore Acres	Arab: 120:00 Marsh & Past Mead 005:00	14:00:0
		180 Acr'.		14: 00:0

The said Lands of Coolcleefe were in the years 1640 held as the Inheritance of Walter flurlong Irish Papist Bounded on the east with Knocktortan, southward wth Arnestowne, West with ye Pill and on the North with Marshallstowne

The Land with improvemt will yeild Wheate, Barley & Oates. A conveniency by the Pill to have mending from ye Sea.

The number of Acres in ye said Parish are one Thousand one hundred Acres	whereof	Arab: Past Mead	$73^{\circ}_{343}_{027}$	In all 1100 Acres
--	---------	-----------------------	--------------------------	-------------------

Ballylolan Parish

BALLYLOLAN

THE DISCRIPCON OF ITS MEETS AND BOUNDES.

The said Parish beginneth at Bryansmead upon the River of Owenduffe and soe by the said River northward to the Brooke of Ballinvacus halfe a mile, thence northward through Monekeele to the highway leading eastward to Cloonmaslahlie halfe a mile, thence easterly through a Moore Pipers Parke and soe northerly to Pollneslentagh, thence easterly to a place called the Broad Island, surrounded with Phowkesriver one mile thence southerly along the River of Ballylonan foure miles thence along the River northwest to Bryansmead halfe a mile

4	Proprieto ^{rs} names	Denominación of Land	number of Acres	Profitable Land	unpfitable Land	value in 1640
A Castle & Baune in good repaire		Rosgarland	Three hundred Acres ¹	Arab: 190:00 Mead: & Past } 080:00		[£] 30:00:0
	Marcus Synnott Ir'. Papist	Ballyduffe	One hundred threescore & ten acres.	Arab: 140:00 Moore & Past } 030:00		20:00:0
		Ballylonan	Three hundred Acres	Arab: 240:00 Marsh & Past \$ 060:00	-	40:00:0
		Rospoile	one hundred and fiftie Acres.	Arab: 120 : 00 Moore & Past \$ 020 : 00 Mead 005 : 00		20:00:0
	1.		920 Acr.	Wood 005:00		110:00:0

¹ In adjoining column 217 acres only are set out.

90

PARISH OF CLONGEENE

All the above menconed Lands were in the yeare 1640 held as the Inheritance of Marcus Synnott Irish Papist Bounded on the east with the Pill, on the south wth the River of Owenduffe, on the West with Clonegeen, & on the North with Longraige.

The Land with improvemt will yeild Wheate, Barley & Oates There is neere it a large River called Clomyne which is navigable for Boats and affords some benefitt of ffishing to the Proprietors of Rosgarland & Rospoile

The number of Acres in this Parish are nine hundred & twenty	whereof	Arab: Past Wood Mead	$ \begin{array}{c} 690 \\ 190 \\ 035 \\ 005 \end{array} $	In all 920 Acres.	
--	---------	-------------------------------	---	-------------------	--

Clongeene Parish

THE DISCRIPCON OF ITS MEETS AND BOUNDES.

The said Parish beginneth at the Broad Island (surrounded by the Phowkesriver westward to Polouslentagh and soe southerly to Pipers Park thence to Clighminlashee westward leading to Barnymonykeely a mile & a quarter thence southward to Ballinvacus halfe a mile thence by a Brooke leading southwest to the River Owneduffe at Bryansmead, halfe a mile thence by the River northerly to a Brooke this side Mullinderry one mile soe by the Brooke northeast to the Land of Bryanstowne a quarter of a mile thence northerly by a sinck and moore to the Land of Newbawne one mile & a halfe thence eastward to Corrighdacholy one mile, thence southeast by a Brooke to Coolninagh halfe a mile, thence southerly by Phowkesriver to the Broad Island one mile.

-							
	Proprieto ^{rs} names	Denominacon of land	number of Acres.		fitable and	unpfitable Land	value in 1640
	Marcus Synnott Irish Papist	Clongeene	ffoure hundred Acres	Arað Past. Mead	317:00 080:00 003:00		[£] 40:00:00
		Loghnigier	ffoure hundred Acres	Arað Past. Mead	300 : 00 095 : 00 005 : 00		50:00:00
A Castle indiff- erent in		Newcastle	Three hundred Acres	Arab Past. Mead	200 : 00 095 : 00 005 : 00		40:00:00
Repaire			1100 Acr.'				130:00:00

The above menčoned Lands were in the yeare 1640 held as the Inheritance of Marcus Synnott Irish Papist Bounded on the east with a River called flowkesriver, on the South with Ballylunan on the West with Owenduffe, and on the North with Newbawne.

 		CLONGEENE			16
Proprieto ^{rs} names	Denominacon of Lands	number of Acres	Profitable Land	unpfitable Land	value in 1640
James Downes Ir'. Papist	Garryrichard	one hundred ffourescore & ten Acres	Arab: 100:00 Past: 080:00 Mead: 010:00	1	30:00:00
		190 : Acr'.	-		30:00:00

CLONGEENE

The said Lands of Garryrichard were in the yeare 1640 held as the Inheritance of James Downes. Bounded on the east wth flowkesriver, on the south wth Landgraige on the west wth Newcastle, on the North with Ballyclumocke.

James Downes & John Roche Ir. Papists	Ballynumony	one hundred ffourescore & ten Acres.	Arab : Past	100:00 090:00	15:00:00
1		190 . Acr'.			 15:00:00

The said lands of Ballynimony were in the yeare 1640 held as the Inheritance of James Downes & John Roche Irish Papists

Bounded on the east wth Newcastle, on the south with Bryanstowne on the West with Coolboy, & on the North with Newbawne.

A Castle in Repaire	James Bryan Ir. Papist	Langraige	Two hundred Acres	Arab 180:00 Past. 020:00	30:00:00
Repaire		1	200 Acr'.		30:00:00

The said Lands of Langraige were in the yeare 1640 held as the Inheritance of James Bryan Irish Papist Bounded on the east wth Phowkesriver on the south wth Clongeene on the West with Bryanstowne & on the north with Garryrichard.

CLONGEENE

Proprietors Denominačon number Profitable unpfitable value in of land of Acres names land land 1640 [£] A Castle in Nicholas Roche Bryanstowne Two hundred Arab: 137:00 indifferent Ir. Papist Acres Past. 060:00 40:00:00 repaire Mead 003:00 200 Acr'. 40:00:00

The said Lands of Bryanstowne were in the yeare 1640 held as the Inheritance of Nicholas Roche Irish Papist Bounded on the east with Clongeene & Longraige, on the south with Clongeene and Loghnigier, on the West with Ceale & Mullinderry on the North with Ballynimony and Cooleboy.

Marcus Syñnott Ir'. Papist	Kilbrenye	ffoure hundred Acres	Arab 300 : 00 Past. 096 : 00 Mead 002 : 00 Wood 002 : 00	45:00:00
		400 Acr'.	1000 002.00	45:00:00

The said Lands of Kilbreny were in the yeare 1640 held as the Inheritance of Marcus Synnott Irish Papist Bounded on the east with Newbawne, on the south wth Ceale & Coolboy, on the West wth the River of Owenduffe, on the North wth Rathnigeeragh.

All the said Parish wth improvemt will yeild Wheate, Barley Rie & Oates.

The number of Acres in the said Parish are two	whereof	Arab	1634	In all 2280.
thowsand two hundred & fourescore		Mead	0028	an an corre
		Wood	0002	

PARISH OF INCH

Ench Parish

THE DISCRIPCON OF ITS MEETS AND BOUNDES.

The said Parish beginneth at the Brooke adioyning to the Mill of Mullinderry, northward to the Land of Bryanstowne halfe a mile thence northwest to the Moore of Ballynimony and soe to Clighnimaderry one mile and a halfe meering with the Parish of Clongeene by a sincke and Moore, thence westward to the River Owenduffe meering with Kilbreny by a sinck & Brooke one mile thence southeast to the foresaid Brooke neere Mullinderry meering with Shilbirne by the River Owenduffe one mile.

	Proprieto ^{rs} names	Denominačon of land	number of Acres	Profitable Land	unpfitable land	value in 1640
A faire Slate house	Edmond Hore Ir. Papist	Mullinderry	one hundred & twentie Acres	Arab: 100 : 00 Past. 020 : 00		[£] 20:00:00
			120 : Acr'.	-		20:00:00

ENCH

The said Lands of Mullinderry were in the yeare 1640 held as the Inheritance of Edmond Hore Irish Papist.

Bounded on the east wth Bryanstowne, on the south wth Loghnigier on the West with the River Owenduffe, on the north with the Land of keile.

The land wth improvemt will yeild Wheate, Barley & Oates

Thomas Collin Ir.' Papist	Keale	one hundred & twentie Acres.	Arab: 100 : 00 Past. 020 : 00	20:00:00
		120. Acr'.		20:00:00

The said Lands of Keale were in the yeare 1640 held as the Inheritance of Thomas Collin Irish Papist

Bounded on the east with Bryanstowne and Coolboy, south wth Mullinderry West with the River Owenduffe and on the north with Kilbreny.

The Lands with improvemt will yeild Wheat, Barley & Oates.

Nicholas Hore Ir.' Papist	Coolboy	ffourescore Acres	Arab: 40:00 Past. 40:00	15:00:00
	and the second second	o80 : Acr'.		15:00.00

The said Lands of Coolboy were in the yeare 1640 held as the Inheritance of Nicholas Hore Irish Papist

Bounded on the east with Ballynimony, south with Bryanstowne, on the West with Keale, & on the North with Kilbreny & Newbawne.

The Land with improvement will yelld the	Comon Graine			
The number of Acres in the said Parish are	1	Arab.	240]	
Three hundred and Twenty Acres	} whereof	Past,	080 }	In all 320 Acr'.

Part of Adamstowne Parish

THE DISCRIPCON OF ITS MEETS AND BOUNDES.

lyeth in this Barony Begin at ffary northward by called Aghanuskyanigg halfe a mile thence through flowkesriver to Aghintigh one mile & soe north- Monekeale southeast to a place called Clighniward by the said River to a ffoord called Aghfittis-more thence west through Carrigbirne to Carrig-deggan meering with Beantry two miles, thence halfe a mile thence eastward by a Brooke to north sideling with Currighnealligh to the River Corrindacholigh halfe a mile Thence southeast to of Owenduffe halfe a mile meeting with Beantry ye River of Fary halfe a mile

The Boundes of so much of the said Parish as thence southeast by a little Brooke to the floord

			ADAMSTOWNE			
	Proprieto ^{rs} names	Denominačon of Land	number of Acres	Profitable Land	unpfitable Land	value in 1640
A ruind Castle & a good slate house wth	Willm Browne of Malrankan Ir'. Papist	The Manno ^r of Newbawne	eight hundred & ffortie Acres.	Arab: 600 ; 00 Past. 160 ; 00 Wood. 075; 00 Mead. 005 ; 00		[£] 80 : 00 : 00
sev ^r all other houses of office	-		840. Act'.			80:00:00

Job Ward Ptestant is reputed to have a morgage of £800 on ye said Lands

The said Lands of the Mannor of Newbawne were in the years 1640 held as the Inheritance of William Browne. Bounded on the east wth Ballyclomack, on the south wth Newcastle on ye West wth Kilbreny and on the North with Raheveran.

James ffurlong or Jane Turno ^r Ir'. Papists.	Ballyclomock	ffoure hundred Acres.	Arab: Past. Mead Wood	300:00 095:00 002:00 003:00	80 : 00 : 00
		400 Acr'.	wood	003.00	. 80:00:00

The said Lands of Ballyclomock were in the yeare 1640 held as the Inheritance of James ffurlong or Jane Turnor Irish Papists.

Bounded on the east wth Phowkesriver, on the south wth Newcastle, on the West wth Newbawne on the North wth Scolboige & Ballishenan.

The Lands wth improvement will yeild Wheate, Barley & Oates

ADAMSTOWNE

	Proprieto ^{rs} names	Denominačon of Lands	number of Acres	1	fitable and	unpfitable Land	value in 1640
A Castle in good repaire		Ballyshenan	one hundred & twentie Acres.	Arað: Past:	090 ; 00 030 : 00		20 ; 00 : 00
repaire	Robert Devereaux Ir. Papist	Scoolboige	One hundred & ffourescore Acres	Arað: Past. Wood	140:00 037:00 003:00		20:00:00
ar VI	() =() \$x (() = 1))	Rahiverran	one hundred Acres.	Arað. Past.	070 : 00 030 : 00	17	10:00:00
	. A or	De al Cal	400 Acr.	1-0	a		50:00:00

19

PARISH OF KILBRIDE

The said Lands of the prmenconed Townes were in the years 1640 held as the Inheritance of Robert Deveraux Irish Papist

Now Claymed by Colonell Nicholas Deveraux Protestant

Bounded on the east wth Rathsillagh, on the south wth Ballyclomock & Newbawne on the West with Currighneirligh & on the North wth Curteile & Rahinnyglonigh

The Land win improvent will yelld wheate, barley d	e Oates.		
The number of Acres in this Parish are one whereof Thowsand six hundred & florty	Arab. Past. Wood Mead.	1200 0352 0081	In all 1640 Acres.

Kilbride Parish

THE DISCRIPCON OF ITS MEETS AND BOUNDES.

The said Parish beginneth at Tobbertlea neere the Mountaine of ffort & soe by a ditch to the Highway between both the Cooles northerly to Aghnegnarkan one mile, thence by the Pill northeast to the end of Redmoore and by a ditch to knockroe northeast thence by a sinck to the Brooke between Bregurtine and Bollgaureagh halfe a mile, from that eastward by the Brooke to the Land of Bolgerstowne one mile thence by a ditch meering wth the Land of Ballinglogh and to Glanbodder southerly and thence by a little Brooke to ve floord of Ardcanrush easterly one mile and thence through the valley to a little floord between Ballygowmon and Davidstowne one mlie thence by a sinck & a little Bogg southeast to the mountaine of ffort and soe southwest by the Mountaine to Tobbertlea two miles.

		AILBRI	DE			21
Proprieto ^{rs} names & Qualificacon	ye Denomiacon of each pcell of Land	ye number of Acres by Estimation	Quar	alitie & ntitie of able land	The unpfitable Land	ye value in the yeare 1640
Rich: Wadding Ir'. Papist	Harristowne	one hundred & twentie Acres	Arab: Past.	100:00 020:00		[£] 20:00:00
		120, Acr'.	-			20:00:00

TTT DDTDT

The said Lands of Harristowne were in the yeare 1640 held as the Inheritance of Richard Wadding Irish Papist. Bounded on the east wth the Land of Tomcoole on the south wth the Land of Ballykenegan, West with Brickettstowne, & on ye north wth the Lands of Bantry

The Land with improvemt will yeild Rye & Oates.

Willm Esmond Ir'. Papist	Moorontowne	ffourescore Acres.	Arað: 060 : 00 Past: 020 : 00	e na ser	04:00:00
		080. Acr'.	Part I	The second secon	4:00:00

The said lands of Moorontowne were in the year 1640 held as the Inheritance of William Esmond Irish Papist Bounded on the east wth Davidstowne, on the south wth the Lands of Harristowne on the West with the Land of Bantry and soe likewise northerly.

The Land with improvemt will yeild Rye & Smale Oates.

Marcus ffurlong Ir'. Papist	Bregurtine	one hundred & ffourescore Acres	Arab: Mead: Past:	140:00 002:00 038:00	12:00:00
	Kealoges	Threescore Acres	Arab. Past: Wood	020:00 005:00 035:00	05:00:00
		240 : Acr'.			17:00:00

The said Lands of Bregurtine & Kealoges were in the yeare 1640 held as the Inheritance of Marcus ffurlong Irish Papist

Bregurtine bounded on the south with the Land of Crandonell on the West wth Davidstowne & Growtowne North wth Bolganreagh & on the west with the Land of Bolgerstowne. Kealoges bounded on the east with ye land of Ardcanrush south with Davidstowne West with Ballyneglogh & Ballyheyne & on the North with Pollhore and Bolgerstowne

The Land wth improvemt will yeild Wheat, Barley & Oates

KILBRIDE

Proprietor ⁷⁸ names	Denominačon of Land	number of Acres		fitable and	unpfitable Land	value in 1640
Mathew Haye Ir'. Papist	Davidstowne	one hundred & twentie Acres	Arab: Mead Past:	100:00 003:00 017:00		[£] 12:00:00
		120 Acr'.	_			12:00:00

The said Lands of Davidstowne were in the yeare 1640 held as the Inheritance of Mathew Haye Irish Papist Bounded on the east with the land of Ballygowmon on the south with the Mountaine on the west with Ballyheyne & on ye North with the Land of kealoges

The Land wth improvemt will yeild Wheat, Barley & Oates.

Edmond Hyre Ir'. Papist	Crandonell	ffourescore & tenn Acres	Arað Past.	80:00 10:00	12:00:00
		090. Acr'.			12:00:00

The said Lands of Crandonell were in the yeare 1640 held as the Inheritance of Edmond Hyre Irish Papist Bounded on the east wth Homestowne, on the south wth the Land of Ballywidder and Growtowne, on the West wth Ballywidder, on the north wth kilbride & Bregurine. The Land wth imprevent will solid Whese Barley & Octoo

The Land wth improvemt will yeild Wheat, Barley & Oates

Marcus Cheevers Ir'. Papist	Ballywidder Homestowne	ffourescore & ten Acres	Arað: Past	85:00 05:00	05:00:00
	Homestowne	Three hundred Acres	Arab: Past.	240: 00 060 : 00	40:00:00
	1 2	390. Acr'.			45:00:00

The said Lands of Ballywidder & Homestowne were in the yeare 1640 held as the Inheritance of Marcus Cheevers Irish Papist

Ballywidder bounded on the east wth Crandonell south wth ye Land of Cooleighterregh on the West wth Growtowne & on the North wth Coolteene Homestowne bounded on the east wth Ballyheyne & Crandonell Land on the south on the West with Bregurtine & on the North with Ballyvalloge

The Land with improvemt will yeild Wheat, Barley Rye & Oates

KILBRIDE

Proprieto ^{rs} names	Denominačon of Land	number of Acres		table ind	unpfitable Land	value in 1640
John Wadding Ir'. Papist	Ballyheyne	one hundred & ffourescore Acres	Arab: Past	120:00 060:0		09:00:00
		180. Acr'.				

The said Lands of Ballyheyne were in the yeare 1640 held as the Inheritance of John Wadding Irish Papist Bounded on the east wth Davidstowne land on the south wth Rowstowne on the West with Crandonell, & on the North with Ballynegloigh

The Land wth improvemt will yeild Wheat, Rie & Oates,

22

PARISH OF CUSTUFFE

Marcus ffurlong Ir'. Papist	Rowstowne	ffourescore Acres	Arað: Past.	40 : 00 40 : 00	05:00:00
		080 : Acr'.			

The said Lands of Rowstowne were in the yeare 1640 held as the Inheritance of Marcus flurlong Irish Papist Bounded on ye east with Davidstowne, on the south wth ye mountaine on the West with the Coole & on the North with Ballyheyne.

The Land with improvemt will yeild the ordinary Graines.

Willm Sutton Ir'. Papist	Great Coole	one hundred & ffourescore Acres	Arað: Past	120:00 060:00	10:00:00
	1	180 Acr'.		e.	

The said Lands of great Coole were in the yeare 1640 held as the Inheritance of William Sutton Irish Papist Bounded northeast wth Rowstowne land on the south with Ballintlea, and on the West with the Lower Coole The Land wth improvemt will yeld Rye & Oates

The number of Acres in this Parish are one Thowsand floure hundred & eightie	$\Big\}^{whereof}$	Arab. Past. Wood Mead	0035 0005	In all 1480 Acr'.	
	} whereof	Past. Wood	0335	In all 1480 Acr'.	

Custuffe Parish

THE DISCRIPCON OF ITS MEETS AND BOUNDES

The said Parish beginneth at Skeeter Parke lying on ye Mountaine of ffort and so southwest by a smale Brooke to a floord between Cloristowne and Dirr halfe a mile, thence through a soft moore easterly to the Wood of Ballyshelan and soe to the Brooke between Aghnegan & Waddingstowne one mile, thence northwest through the Moore to the Black ditch between Harperstowne and Herveystowne, & so to the Black foord meering wth the Land of Newtowne, and thence through a great Bogg easterly to the Brooke meering with

G

Blasknocke of Tamon one mile & a halfe All meering with Bargie thence Northeast by the said Brooke and through a little Moore and betwixt the Land of Ballyntortan & Tamon to Aghnegragh one mile & a halfe and thence easterly by the Pill to Aghbride and see to Aghnegnackan one mile & a halfe, thence southerly to the Highway between both Cooles, & so by a ditch to Tobbertlea one mile, thence southerly through the Mountaine to Skeeter Parke two miles.

C		CODI	OFFE			
Proprieto ^{rs} names	Denominacon of Land	number of Acres		fitable	un p fitable Land	value in 1640
James Stafford Ir'. Papist	Little Coole	one hundred & ffourescore Acres.	Arab. Past.	120:00 060:00		[£] 16:00:00
		180 Acr'.				16:00:00

OTTODITED

The said Lands of Little Coole were in the years 1640 held as the Inheritance of James Stafford Irish Papist. Bounded on the east with great Coole southwest with Ballintlea and on the North with Growtowne. The Land wth improvemt will yeild Rye and Oates.

C	п	S	d l	п	ъ	R	ъ
~	~	5	*	v	-	*	-

25

Proprieto ^{rs} names	Denominacon of Land	number of Acres		fitable and	unpfitable Land	value in 1640
Willm Synnott Ir'. Papist	Ballintlea	one hundred & ffourescore Acres.	Árað Past.	120 : 00 060 : 00		08 : 00 : 00
		180 : Acr.		of Street Work		08:00:00

The said lands of Ballintlea were in the yeare 1640 held as the Inheritance of William Synnott Irish Papist. Bounded on the east with the Mountaine, on ye south wth Ballyshelan and Youngstowne, West with Garrydryne & Shigginshaggard & on ye north wth ye land of Growtowne The Land with improvent will yeild Rie & Oates

 Richard Meyler Ir'. Papist
 The Dirr
 one hundred & twentie Acres
 Arab: Past.
 100:00
 10:00:00

 I20: Acr'.
 I20: Acr'.
 I0:00:00
 I0:00:00

The said lands of the Dirre were in the yeare 1640 held as the Inheritance of Richard Meyler Irish Papist Bounded on the east with the Skeeter Parke on the south with ye Land of Cleristowne, West with Blackmoore & on the North with Ballyshelan

Walter Hore Ir'. Papist	Youngstowne	one hundred & ffourescore Acres	Arað: 170 : 00 Past. 010 : 00	
		180 Acr'.	Tanks and a second	15:00:00

The said Lands of Youngstowne were in the yeare 1640 held as the Inheritance of Walter Hore Irish Papist Bounded on the east wth Ballyshelan, on the south wth Aghnegan, on ye west wth Harperstowne & on the North with Herveystowne

The Land wth improvmt will yeild the ordinary Graynes.

and the second	and the second		CUSTUFFE	AL LOUIS CONTRACTOR	and an an an an	26
in the second	Proprieto ^{rs} names	Denominacon of Land	Number of Acres	Profitable Land	unpfitable Land	value in 1640
A Slate house out of repaire	Phillip Hore Ir.' Papist		Three hundred & threescore Acres	Arab: 180:00 Past. 160:00 Wood. 020:00		[£] 30:00:00
A mill hereon		Harveystowne	Three hundred & threescore Acres.	Arab 300 : 00 Past. 060 : 00		16:00:00
	1	un (aun	720 Acr'.	1 0		46:00:0

The said Lands of Ballyshelan and Harveystowne were in the yeare 1640 held as the Inheritance of Phillip Hore Irish Papist.

Ballyshelan bounded on the east with the mountaine on the south with Waddingstowne and Blackmoore, on ye Weswith the Land of Aghnegan & Youngstowne & on the North with Ballintlea, Harveystowne bounded on the east with Ballyshelan on the south with Harperstowne, on the West with Aghfadd & on the North with Shigginshaggard.

PARISH OF CUSTUFFE

A ruin'd Castle	Willm Hore Ir'. Papist	Aghnegan	ffourescore Acres.	Arab: 65:00 Mead 03:00 Past 12:00	[£] 06:00:00
			080 . Acr'.		06:00:00

The said Lands of Aghnegan were in the yeare 1640 held as ye Inheritance of William Hore Irish Papist

Bounded on the east wth Ballyshelan land, south wth Waddingstowne on the West wth Harperstowne & northwest with Youngstowne

The Land wth improvemt will yeild Rie & Oates.

Willm Sutton of Ballykeroge Ir'. Papist	Aghfadd	Three hundred & threescore Acres.	Arab: Mead. Past. Wood	280:00 005:00 060:00 015:00	20:00:00
		360 Acr'.			20:00:00

The said Lands of Aghfadd were in the yeare 1640 held as ye Inheritance of William Sutton Irish Papist Bounded on the east wth Harveystowne, on the south wth Newtowne, on ye West wth the Land of Tamon & on

the North with Ballintortan

The Land with improvemt will yeild Rye and Oates.

CUSTUFFE

Denominaĉon Profitable unpfitable Proprietors. number value in names of Land of Acres Land Land 1640 A Ruin'd Phillip Shiggen Three hundred Arab: 255:00 Shiggenshaggard Castle Ir'. Papist Acres. Mead. 005:00 20:00:00 Past. 040:00 300 : Acr'. 20:00:00

The said Lands of Shiggenshaggard were in the yeare 1640 held as the Inheritance of Phillip Shiggen Irish Papist Bounded on the east with Garrydryne, on the south wth the Land of Harveystowne & northwest with Aghfadd and ffurlongstowne.

The Land with improvemt will yeild Rie and Oates.

John Browne Ir'. Papist	Ballintortan	Threescore Acres	5:00 5:00	03:00:00
• - 0 = - T() 3	tal managemental	060 : Acr'.	 and the paper in t	03:00:00

The said Lands of Ballintortan were in the yeare 1640 held as the Inheritance of John Browne Irish Papist Bounded on the east with ffurlongstowne, on the south wth Aghfadd, on the West with Tamon, and on the North wth the River of and Cleeduffe

The Land wth improvemt will yeild Rie and Oates.

99

Robert Roche Ir'. Papist	ffurlongstowne	One hundred & flourescore Acres.	Arað: Meað Past	155:00 003:00 022:00	12:00:00
	-	180. Acr'.			12:00:00

The said Lands of flurlongstowne were in the years 1640 held as the Inheritance of Robert Roche Irish Papist Reputed part of the Mannor of kayre als Clough.

Bounded on the east wth Growtowne on ye south wth the Land of Aghfadd on ye West wth Ballintortan & on the north with Ballinveller & Cleeduffe.

The Land with improvmt will yeild Rye and Oates.

CUSTUFFE

28

Proprietors names.	Denominacon of Land	number of Acres.	Profitable Land	unpfitable Land	Value in 1640
 Johu Wadding Ir'. Papist	Ballinviller	Threescore Acres	Arab: 040:00 Past. 020:00		[£] 04 : 00 : 00
		060. Acr'.			04:00:00

The said Lands of Ballinviller were in the yeare 1640 held as the Inheritance of John Wadding Irish Papist Reputed pte of ye Mannor of kayre als Clough.

Bounded on the east with Growtowne on the southwest with flurlongstowne and on the north with Ould Booly. The Land wth improvemt will yeild the ordinary Graynes.

A faire Castle in good	Marcus Cheevers Ir'. Papist	Growtowne	ffive hundred & ffortie Acres	Arað: Meað Past.	460:00 010:00 070:00	60 : 00 : 00
repaire		10 mm	540. Acr'.			60:00:00

The said Lands of Growtowne were in the yeare 1640 held as the Inheritance of Marcus Cheevers Irish Papist.

Bounded on the east with Coole & Balliwidder lands & southwest with the land of ffurlongstowne & Ballyviller & on the north with the Land of Davidstowne

The Land wth improvemt will yeild Wheat, Barley & Oates

Edmond Hyre Ir'. Papist	Garrydryne	Threescore Acres Acres.	Arab: Past:	050:00 010:00	03:00:00
	1 1 1 1 1 1 1 1 1 1 1 1 1 1 1 1 1 1 1	060 : Acr'.			03:00:00

The said Lands of Garrydryne were in the yeare 1640 held as the Inheritance of Edmond Hyre Irish Papist.

Bounded on the east wth Ballintlea on the south with the Land of Harveystowne on the West wth Shiggenshaggard & on the north wth ye Land of Growtowne

The Land wth Improvmt will yeild Rie & Oates

The number of Acres conteyned in this Parish are Three Thowsand & Twentie }	Arab: J Past Wood Mead.		In all 3020 Acres	
--	----------------------------------	--	-------------------	--

Part of Johns Parish

THE DISCRIPCON OF ITS MEETS AND BOUNDES.

The Boundes of so much of the said Parish as lyeth in this Barony Begin at the River of Slany west from Dipps and so northwest by the Pill of Rednagh to Tingrowe one mile thence northerly to Askyangirr & soe by a little Brooke meering with Bantry to Aghvahise halfe a mile thence by the Brooke easterly to the River of Slany halfe a mile, thence southerly along the River of Slany to the Pill of Rednagh a mile & Quarter.

29		JOHN				
Proprietors names	Denominacon of Land	number of Acres			unpfitable Land	value in 1640
Dudly Colclough Ir'. Papist	Ballykeoge	ffoure hundred & ffortie Acres	Arab: Past wood.	300 : 00 020 : 00 120 : 00		[£] 100 : 00 : 00
		440. Acr'.				100:00:00

A conveniency of salmon fishing on ye River Slaney

The said Lands of Ballykeoge were in the yeare 1640 held as ye Inheritance of Dudly Colclough Irish Papist Bounded on the east with the River of Slany on the south wth Shanconelegh and Tinekilly, on the West with the Land of kereaght and on the North with the Land of Mackmayne

The Land wth improvmt will yeild all usuall Graine growing in this Countrey. Arab: 300]

The number of Acres in this Parish are }	whereof	Past Wood.	020 }	In all 440 Acres.
--	---------	---------------	-------	-------------------

Ardcanrush Parish

THE DISCRIPCON OF ITS MEETS AND BOUNDS.

The said Parish beginneth at the Pill of Ardcanrush its entry into the River of Slany & soe southward by the said Pill to Beallaghnegigh one mile, thence by a ruin'd ditch to a Brooke leading to Monemanteigh one mile, thence by a little Brooke to Aghnelarecrony westward a quarter of a mile All meering with the parish of Kilbride thence to the iveyts of Bollganreigh northward and soe eastward to the Curragh of Clonshane halfe a mile meering with Bantry by a ruin'd ditch thence eastward to the Slany halfe a mile meering with Chappelcaran, thence by the Slany southward to the Pill of Ardcanrush one mile.

			ARDCANRUSH			
	Proprieto ^{rs} names & Qualificacons	ye Denominacon of each pcell of Land	ye number of Acres by Estimacon	ye Qualitie and Quantitie of pfitable Land	The unprofitable Land	ye value in the yeare 1640
A Castle & a Weare	Christopher	Poll hore	one hundred & ffourescore Acres	Arab: 171:00 Mead. 004:00 Past. 005:00		27:00:00
	Hore Ir'. Papist	Bollgerstowne	Threescore Acres	Arab: 057:00 Mead 003:00	-	12:00:00
		Killmore	one hundred & ffourescore Acres	Arab: 170:00 Mead 005:00 Past. 005:00	-	25:00:00
			420 . Acr'.			64:00:0

A TO TO AL A ST TO ST A TO

The said Lands of Poll hore Bolgerstowne & Killmore were in the yeare 1640 held as the Inheritance of Christopher Hore Irish Papist

Bounded on the east with the Ryver of Släny on ye south with Ardcanrush and Kealoges, on the West with Ballyneglogh & Homestowne & on ye north with Carrigmenan

The land wth improvemt will yeild all usuall graine growing in this Countrey.

29

ARDCANRUSH

Proprieto ^{rs} names	Denominacon of Land	number of Acres		fitable and	unpfitable Land	value in ye yeare 1640
	I State and the second	no 10 g and a a	a section of the sect			[£]
John ffurlong Ir'. Papist	Ballyvalloge	one hundred Acres.	Arað: Mead. Wood.	080:00 002:00 018:00		11:00:00
		100 . Acr'.	- 1000.	010.00		11:00:00

The said Lands of Ballyvalloge were in the yeare 1640 held as ye Inheritance of John ffurlong Irish Papist

Bounded on the east wth Keilmore land, on the south with the land of Homestowne and Bolgerstowne, on the west wth Davidstowne & Bolgaureagh & on the north with Bollybane.

The Land wth improvmt will yeild the usuall Graines.

Willm Rosceter Ir. Papist	Ballyneglogh	ffourescore Acres	Arab: Mead. Past.	70:00 02:00 08:00	08:00:00
		080 . Acr.	I ast.	00.00	08:00:00

The said Lands of Ballyneglogh were in the yeare 1640 held as the Inheritance of William Rosceter Irish Papist

Bounded on the cast with Poll hore, on the south wth the Land of Ballygowmon and Ballyheyne, on the West wth Bolgerstowne & on ye north wth the land of keilmore

to the start of the sector of the side of the

The Land wth improvemt will yeild the usuall Graynes.

ye Lord of Ormond or Roger Cantwell	Ardcanrush	Threescore Acres.	Arab: 40:00 Marsh & 20:00 Past }	08:00:00
		060 Acr'.		08:00:00

The Lands of the said Ardcanrush were in the yeare 1640 held as ye Inheritance of the Lord of Ormond or Roger Cantwell

Bounded on the southeast with the River of Slany and Newtowne, on the West with kealoges and on the north with Poll hore.

The Land wth improvemt will yeild the usuall Graine

The number of Acres in this Parish are six wh	ereof \int_{Me}^{Ar}	t. 03	8 In all 660 Acres	
and the second sec	W	od or	8	and the second

Chappel Caran Parish

THE DESCRIPCON OF ITS MEETS AND BOUNDES.

OTTADDET CADAN

The said Parish beginneth at the River of Slany, and soe westward by Pillinlynelagh to the West of Currighmoneslyane half a mile, meering with Ardcanrush parish by the said Pill, thence to the Brooke of Ballyvillyne northeast halfe a mile, meering with Bartry¹ by a Ruined ditch, thence to the Slany eastward halfe a mile meering with kilvring by the said Brooke, thence by the Slany southward to Pillinlynelagh one mile

			CHAPPEL CARA	LIN			
	Proprietors names & Qualificacons	ye Denominacon of each pcell of land	ye number of Acres by Estimacon	Quan	alitie & atitie of ble land	The unpfitable Land	ye value in the yearc 1640
A large runated stone building	Robt Devereaux Ir'. Papist	Carrigmenan	one hundred & twentie Acres	Arab: Mead. Past. Wood	90:00 02:00 08:00 20:00	i - with	[£] 16:00:00
with benefitt of land		Ballybane	one hundred & ffõurescore Acres.	Arab: Mead Past.	164 : 00 006 : 00 010 : 00		30:00:00
		1	300 . Acr'.				46:00:00

The said Lands of Carrigmenan and Ballybane were in the yeare 1640 held as the Inheritance of Robert Deveraux Irish Papist

Now claymed by Nicholas Deveraux Protestant

Bounded on the east wth the River of Slany, on the south wth Killmore and Bolgerstowne, on the West with the Land of Bolgaureagh & on the north with the Land of kilvring

The Land with improvmt will yeild the usuall Graine

In this Parish is conteyned Three whereof		008	In all 300 : Acr.
---	--	-----	-------------------

Part of Clonmore Parish

THE DISCRIPCON OF ITS MEETS AND BOUNDES

The Boundes of so much of the said Parish as lyeth in this Barony begin at the Pill of Collaghronane at the River of Slany and soe along the said Pill north east to the Upper end of the Wood of Parke meering with Bantry one mile thence southeast by Askenisquirdane to a ditch meering with the Land of Clonmore and thence southerly meering by heapes of stones untill it come to the Brooke meering with Garrinestakolee and Mackmayne one mile, thence along the Brooke southeast to the River of Slany one mile, thence northerly through the River of Slany to the Pill of Callaghronane one mile

			CLONMORE			the second second
	Proprieto ^{rs} names & Qualificacons	Denominacon of each pcell of Land	ye number of Acres by Estimacon	ye Qualitie & Quantitie of pfitable Land	The unpfitable Land	ye value in the yeare 1640
A faire Castle & a Weare	Thomas ffitzHarris Ir.' Papist	Mackmayne Kilgibbon & Keil Irrea	ffõure hundred & twentie Acres	Arab: 280:00 Moore 005:00 Past 115:00 Wood 020:00		100 ; 00 ; 00
			420 : Acr'.			100:00:00

¹ This denomination underlined in text and So written in the margin. Quaere Bantry.

CLONMORE

The said lands of Mackmayne, Kilgibbon & Keil Irrea, were in the yeare 1640 held as the Inheritance of Thomas ffitz Harris Irish Papist

Bounded on the east with the River of Slany on the south with the Land of Ballykeoge on the West with the land of Clonmore, on the north with the Lands of Eddermyne

The Land with improvemt will yeild the usuall Graine.

The number of Acres in this Parish are floure } whereof hundred & twenty	Arab. 280 f Moore 005 Pasture 115 (Wood 020)	es.
--	--	-----

Killuring Parish

THE DISCRIPCON OF ITS MEETS AND BOUNDES

and so by the said Pill northwest to the Mill of southerly to Aghballevilline and so by the Brooke Kerreaught a mile & a halfe thence southerly easterly to the River of Slany one mile & a halfe to Cassaghduffe by the Brooke and soe southerly and thence along the River of Slany northerly by a sinck of Water to Ellinbrownescrosse one to the aforesaid Pill of Redenegh halfe a mile. mile, thence southwest by a sinck and ditch to

The said parish beginneth at the Pill of Redenagh Aghmonea neere halfe a mile, thence by a Brooke

34

		AILLUA	INU			
Proprietors names & Qualificacions	ye Denominacon of each pcell of Land	ye number of Acres by Estimacon	& Q	ualitie uantitie ble Land	The unpfitable	ye value in the yeare 1640
Robert Hay Ir'. Papist	Cornewall	Threescore Acres.	Arab: Past.	50 : 00 10 : 00		[£] 12:00:00
		060 : Acr'.				12:00:00

TTTTTTTTTT

The said Lands of Cornewall were in the yeare 1640 held as the Inheritance of Robert Hay Irish Papist.

Bounded on the east wth the River of Slany, on the south with the Land of Killyring on the West wth Coreleckan & on ye North wth Redenegh.

The Land with improvemt will yeild the usuall Graine

	•	35				
Proprieto ^{rs} names	Denominačon of Land	number of Acres		fitable and	unpfitable Land	Value in 1640
Ir'. Papist	Shanconlegh & Tinekillee	one hundred & ffourescore Acres	Arab: Past. Wood	060:00 010:00 110:00		12:00:00
		180 : Acr'.				12:00:00

The said Lands of Shanconlegh and Tinekillee were in the years 1640 held as the Inheritance of Robert Hay Irish Papist

Bounded on the east wth Ballykeoge, on the south wth the Land of Coreleckan and northwest with the Land of Kereaght.

The Land with improvmt will yeild the usuall Grayne.

Phillip Deveraux Ir'. Papist	Rednegh	Threescore Acres	Arað: Past. Wood	030:00 020:00 010:00	08:00:00
	1	060 : Acr'.			08:00:00

The said Lands of Rednegh were in the year 1640 held as ye Inheritance of Phillip Deveraux Irish Papist Bounded on the east with the River of Slany, on the south with the Land of Cornewall, on the west with Coreleckan & on the north with Shanconlegh

The Lands with improvemt will yeild the usuall Grayne.

PARISH OF CARRIGGE

Rowland Scurlock Ir. Papist	Killuring	one hundred & threescore Acres	Arað: Past.	130:00 030:00	16:00:00
		160 : Acr'.	_		-

The said Lands of Killuring were in the yeare 1640 held as ye Inheritance of Rowland Scurlock Irish Papist Bounded on the east wth the River of Slany, on the south with the Land of Bollybane, West with the Land of Lamestowne and on the north with the Land of Coreleckan. The conveniency of ye River Slaney. The Land wth improvemt will yeild the usuall Graine.

The number of Acres in this Parish are floure \ whereof H	Arab: 270 Past 070 Wood 120	> In all 460 : Acres
---	---	----------------------

Carrigge Parish

THE DISCRIPCON OF ITS MEETS AND BOUNDES.

The said Parish beginneth at the Rver of Slany neere Wexford and so leades southwest by the Brooke called Arnockstreame, to the meare between both Colcotts one mile, thence southwest by a ditch leading to the Highway meering between Edmonds Colcotts & Clonarde, and so by ye highway untill it come to the floord on the Streame of Newbawne halfe a mile thence northerly by the said Streame to Aghachurry a quarter of a mile thence southwest by another Smale Brooke to the floord of Collestowne neere Newbawne a quarter of a mile, thence Westerly meering with the Mountaine by the said Brooke to Aghacurry and Northwest to ye blacke Slappes a mile, from thence leades a ditch meering wth the Mountaine northerly to Barne Capple, thence by the Highway to Carriggloske and northerly to Carriggmore one mile, thence northwest through the Moore to the Brooke meering betwixt Davidstowne and Ballygrowmon a quarter of a mile, thence northerly by the Brooke to the River of Slany one mile, thence southeast by the River of Slany to the enterance therein of Arnockstreame where the meere began one mile & a halfe.

Proprietors names & Qualificacons	ye Denominaõon of each pcell of Land	ye number of Acres by Estimacon	ye Qualitie & Quantitie of pfitable Land		The unpfitable Land	ye value in the yeare 1640
Philipp Roche Ir'. Papist	Newtowne & Ballindeynis	one hundred & ffourescore Acres	Arað: Meað Past. Wood	130 : 00 002 : 00 038 : 00 010 : 00		38:00:00
	Collestowne	Threescore Acres	Arað: Past	030:00		03:00:00
		240. Acr'.				41:00:00

CARRIGGE

CARRIGGE

37

The said last menconed Lands of Newtowne, Ballindeynis and Collestowne were in the yeare 1640 held as the Inheritance of Phillip Roche Irish Papist

	Proprietors names	Denominación of Land	number of Acres	Profitable Land	unpfitable Land	value in 1640
Ruin'd Castle	Robert Roche & John Wadding	Barnetowne	Two hundred & tenn Acres	Arab: 180:00 Mead 005:00 Past. 025:00		32:00:0
1979	Ir'. Papists		210 : Acr'.			32:00:0

The said Lands of Barnetowne were in the years 1640 held as the Inheritance of Robert Roche & John Wadding rish Papists

Bounded on the east wth Newtowne, southwest wth the Mountaine and on the North with Ballygowmon. The Land wth improvemt will yeild the usuall Graine.

James Rotchfort Ir'. Papist	Pollneslentagh Pryorstowne	Threescore Acres one hundred & twentie Acres.	Arab: Past Arab: Past.	020:00 040:00 040:00 080:00	01:00:0
	1.		I	80 : Acr'.	11:00:0

The said Lands of Pollneslentagh & Pryorstowne were in the years 1640 held as the Inheritance of James Rotchfort Irish Papist.

Pollneslentagh bounded on the east wth Ballyndeynes, southwest wth the Mountaine, & on the north with Barnetowne. And with improvemt will yeild Rie & Oates. Pryorstowne bounded on the east wth Ballindeynes and Colledge on the south wth Collestowne, on the West with the Mountaine, and on the north with Newtowne. The soile is Barren and unfitt for Tillage.

CARRIGGE

number Profitable unpfitable Proprietors Denominacon value in of Land of Acres Land Land names 1640 [2.] Colledge Threescore Arab 050:00 05:00:0 Robert Roche Acres Past. 010:00 Ballygowmon Threescore Acres Arab: 040:00 05:00:0 Ir. Papist Past 020:00 ffifteene Acres Arab: 010:00 ffarrtomry 03:00:0 Past. 005:00 Bolansland ffifteene Acres Arab. OI:00:0 015:00 150 : Acr'. 14:00:0

The said Lands of Colledge, Balligowmon, ffarrtomry, & Bolandsland, were in the yeare 1640 held as the Inheritance f Robert Roche Irish Papist

Colledge bounded southeast with the Land of Newbawne & Colcotte, on the West with the Land of Collestowne, & on the North wth Ballyndeynes, Ballygowmon bounded on the east with the land of Collintreagh, on the south the Mountaine on the West wth Ballyneglogh, on the North wth Davidstowne Both wth improvemt will yeild Rie & Oates Farrtomry bounded on the northeast with Ballyboggon, southwest wth Colcotts & Ballyboggan Bolandsland bounded on the east with the Strame of Stronveele, southwest with Newtowne, & on the north with the Slany and Newtowne Both the last with improvemt will yeild Some Corne.

PARISH OF CARRIGGE

	Colcotts	one hundred &	Arab:	060:00		[£]
Paule Turnor Ir. Papist	0000113	twentie Acres	Past.	060:00		07:00:00
		120 : Acr'.		and some state		07:00:00
Bounded on the & Ballindeynes & o	is of Colcotts were is east wth the Comons in the north wth the I mprovemt will yeild s	of Wexford, on the sc. and of Ballyboggan.				
		CARRIGG	E			39
Proprietors names	Denominacon of Land	number of Acres		fitable and	unpfitable Land	value in 1640
Marcus Esmond Ir'. Papist	Esmonds Colcotts	one hundred & twentie Acres	Arab: Past.	80:00 40:00		05:00:00
	and the second	120 Acr'.		and the lot		05:00:00
Bounded on the bawne, & on the No	of Esmonds Colcotts we east wth the Comons orth wth Turners Colcomprovemt will yeild s	of Wexford ,on the S				
Richard Dake Ir'. Papist	Cullentregh	Threescore Acres	Arab: Mead Past Wood	50:00 01:00 05:00 04:00		12:00:00
		060 Acr'.	wood	04.00		12:00:00
The said Lands	of Cullentregh were i	n the yeare 1640 held	l as the Inh	eritance of I	lichard Dake Ir	ish Papist
Bounded on the North with Ardcan The Land wth i	e east wth the River of rish mprovemt will yeild V	f Slany, on ye south w Vheat, Barley & Oate Threescore	s.	57:00	st with Barneto	wne, & on th
Bounded on the North with Ardcan The Land wth i	e east wth the River of rish	f Slany, on ye south w Vheat, Barley & Oate	s.		st with Barneto	wne, & on th
Bounded on the North with Ardcan The Land wth i William Synnott	e east wth the River of rish mprovemt will yeild V The Parke	f Slany, on ye south w Vheat, Barley & Oate Threescore Acres one hundred &	Arab: Arab: Past Arab:	57:00 03:00 160:00	st with Barneto	wne, & on th
Bounded on the North with Ardcan The Land wth i William Synnott Ir'. Papist	e east wth the River of rish mprovemt will yeild V The Parke	f Slany, on ye south w Vheat, Barley & Oate Threescore Acres one hundred &	s. Arað: Past Arað: Meað	57:00 03:00 160:00 002:00	st with Barneto	wne, & on th
Bounded on the North with Ardcan The Land wth i William Synnott Ir'. Papist The said Lands Irish Papist. Bounded on the with the River of Sl	e east wth the River of rish mprovemt will yeild V The Parke Ballyboggan of ye Parke & Bally southeast wth the Riv	f Slany, on ye south w Wheat, Barley & Oate Threescore Acres one hundred & ffourescore Acres 240. Acr'. boggan were in the y wer Wexford Liberties	s. Arab: Past Arab: Mead Past. eare 1640 h	57:00 03:00 160:00 002:00 018:00	theritance of W	wne, & on th 20:00:00 16:00:00 36:00:00 illiam Synnot
Bounded on the North with Ardcan The Land wth i William Synnott Ir'. Papist The said Lands Irish Papist. Bounded on the with the River of Sl	e east wth the River of rish mprovemt will yeild V The Parke Ballyboggan of ye Parke & Bally southeast wth the Riv any.	f Slany, on ye south w Wheat, Barley & Oate Threescore Acres one hundred & ffourescore Acres 240. Acr'. boggan were in the y wer Wexford Liberties	s. Arab: Past Arab: Meað Past. Past. eare 1640 h & Colcotts	57:00 03:00 160:00 002:00 018:00	theritance of W	wne, & on th 20:00:00 16:00:00 36:00:00 illiam Synnot
Bounded on the North with Ardcan The Land wth i William Synnott Ir'. Papist The said Lands Irish Papist. Bounded on the with the River of Sl	e east wth the River of rish mprovemt will yeild V The Parke Ballyboggan of ye Parke & Bally southeast wth the Riv any.	f Slany, on ye south w Wheat, Barley & Oate Threescore Acres one hundred & ffourescore Acres 240, Acr'. boggan were in the y wer Wexford Liberties the usuall Grayne.	Arab: Past Arab: Mead Past. eare 1640 h & Colcotts	57:00 03:00 160:00 002:00 018:00	theritance of W	wne, & on th 20:00:00 16:00:00 36:00:00 illiam Synnot & on ye nort!
Bounded on the North with Ardcan The Land wth i William Synnott Ir'. Papist The said Lands Irish Papist. Bounded on the with the River of SI The Land with Proprietors	e east wth the River of rish mprovemt will yeild V The Parke Ballyboggan of ye Parke & Bally southeast wth the Riv any. improvemt will yeild Denominacon	f Slany, on ye south w Wheat, Barley & Oate Threescore Acres one hundred & ffourescore Acres 240. Acr'. boggan were in the y ver Wexford Liberties the usuall Grayne. CARRIGO number	Arab: Past Arab: Mead Past. eare 1640 h & Colcotts	57:00 03:00 160:00 002:00 018:00 eld as the In on the West	theritance of W with Newtowne, unpfitable	wne, & on th 20:00:00 16:00:00 36:00:00 illiam Synnot & on ye north 40 value in

The said Lands of Waddingsland were in the yeare 1640 held as the Inheritance of John Wadding Irish Papist Bounded on the east wth Colcotts on the south with Clonarde, on ye West with Newbawne, & on the North with Colledge

The Land with improvemt will yeild the usuall Graine

The number of Acres in this Parish are thirteene hundred forty & one	Arab: whereof Past. Mead. Wood	933 384 010 014	In all 1341.	
--	---	--------------------------	--------------	--

HERE FOLLOWETH THE DISCRIPCON OF THAT PART OF YE BARONY OF SHILMALIERE WHICH LYETH ON THE NORTH SIDE OF THE SLANE COMONLY REPUTED THE THIRD PART OF THE BARONY AFORSAID

Kilpatrick Parish

THE DISCRIPCON OF ITS MEETS AND BOUNDES.

The said Parish beginneth at Glanmorregh & so northerly by ye River of Slany to the Pill of Poldarrigge and thence eastward to Aghmaddekeame halfe a mile thence northeast by a sinck to knockadam halfe a mile And thence eastward on the east side of knockadam to a ditch meering to the Highway leading to Carrigge And from the end of that highway southeast by a sinck of to Aghgaddie one mile & a halfe thence southeast to the street of Garrywilliam, & thence eastward to Rahinquonock halfe a mile, thence southeast the Highway to the ffoord of Galbally halfe a mile, thence easterly by the Streame to Aghevaddy & southerly to Moneclorane and easterly to Caranenemirriggemyne to the River of Slany one mile, And thence southeast by the River of Slany to the sinck between Killeene and Carrigge one mile, thence northeast to Aghenecassaghduffe and by the sinck to Glannemeely & so northeast to the River of Slany where it began.

Proprieto ^{rs} names and Qualificacons	ye Denominacon of each pcell of Land	Ye number of Acres by estimacon	ye Qualitie & Quantitie of pfitable Land		The unpfitable Land	Ye value in the yeare 1640
	Killpatrick	Three hundred	Mead	004:00		[£]
		Acres	Past Arab Wood	006 :00 250 : 00 040 : 00		50:00:00
	Killeene	ffourescore Acres	Past Arab	020 : 00 060 : 00		15:00:00
Walter Roche Ir Papist	Kereaght	One hundred & twentie Acres	Past Arab	040 : 00 080 : 00		20:00:00
	Garrywilliam	One hundred & twentie Acres	Past Arab	020:00 100:00		20:00:00
	Garryclery	One hundred & twentie Acres	Past Arab	030 : 00 090 : 00		20:00:00
	Ballynecarrigg	One hundred & twentie Acres	Past Arab Wood	010:00 100:00 010:00		20:00:00
	Keyle	five hundred Acres	Past Arab	140 : 00 360 : 00		40:00:00
	The Moyetie of Galbally	Thirtie Acres	Past Arab	010:00 020:00		04:00:00
	100	1390 : Acr		-		189:00:00

KILPATRICK

PARISH OF ARDCROMAN

The said Landes of all the Townes above menconed were in the years 1640 held as the Inheritance of Walter Roche Irish Papist

Bounded on the east wth Ballynelecky, Crory & Elphocan on the south wth ye River of Slany and the land of Ballymacshoneene on the west wth the land of Newcastle & Newtowne & on the north wth the land of Ballyneslany & Monemore

The Land wth improvemt will yeild Wheat Rye Barley & Oates

The said Premisses have the benefitt of Fishing on ye River of Slany.

The number of Acres in this Parish are Thirteene hundred & nynetie	}	whereof	Arab Past Wood Mead	1060 0276 0050 0004	In all 1390.
---	---	---------	------------------------------	------------------------------	--------------

Ardcroman Parish

THE DISCRIPCON OF ITS MEETS AND BOUNDES.

The said Parish beginneth at Illanegappull and so along the River of Sooe. Northerly to the Brooke of Tobbernefenogee two miles, thence by the Brooke to Ballinrowane halfe a mile westward, thence southerly to Aghgarryvarny and by the way to the floord of Rahinduffe halfe a mile, and thence by the Brooke to Aghgaddy halfe a mile southerly thence through the Street of Garrywilliam to

Ballyregan

Crory & the

Mill

Ballyleckie

Proprieto

Qualificac

Edward

Maisterson

Ir'. Papist

A Castle in

indiffferent Repaire names

Rahingnonock and by the highway to the foord of Galbally halfe a mile, thence easterly by the Streame to Aghvaddy, and thence south to Moneclorane and easterly to Caranenemirriggemyne at the River of Slany one mile and thence easterly by the River of Slany to the Pills : end at Illanegappull one mile.

rs	ye Denominačon	ye number	Quar	alitie &	The
s &	of each pcell	of Acres by		atitie of	unpfitable
ons	of Land	Estimacon		le Land	Land
	Ardcroman	one hundred & ffiftie Acres.	Meađ Past Arab	003:00	

one hundred

Two hundred

one hundred &

twentie Acres

590 . Acr'.

Acres

& twentie Acres

ARDCORMAN [ARDCROMAN]

Past.

Arab:

Past.

Arab:

Past.

Arab:

020:00

100:00

040:00

160:00

010:00

110:00

	0	ARDCRO	MAN			4
Proprieto ^{rs} names	Denominačon of Land	number of Acres		fitable	unpfitable Land	value in 1640
Edward Maisterson Ir'. Papist	The moytie of Galbally	Thirtie Acres	Arað:	030 : 00		04:00:0
it . Tapist	Eilephockan	Threescore Acre	Mead Past. Arað	001 : 00 004 : 00 055 : 00		15:00:0
	Illanegappull	Twentie Acres	Past.	020 : 00		03:00:0
		IIO: Acr'.				22:00:0

109

42

ye value in

the yeare

1640

20:00:0

12:00:0

22:00:0

12:00:0

[£]

The above said Lands together with the last within menconed were in ye yeare 1640 held as the Inheritance of Edward Maisterson Irish Papist.

Bounded on the east wth the River of Sooe, on the southwest with the River of Slany & Kilpatrick Land on the West wth the Land of Garrywilliam and Garryclery, & on the North wth the Land of Tobbernefenoge, & the River of Sooe.

All which premisses have the Conveniency of fishing

The soile with improvemt will yeild Wheat, Barly Rie & Oates

Walter Roche Ir'. Papist	Tobbernefenoge	One hundred & twentie Acres	Past. Arab:	020:00 100:00	10:00:0
	Monemore	Two hundred Acres	Meađ Past. - Arab:	006 : 00 044 : 00	20:00:0
		320 : Acr'.	- Alab:	150:00	30:00:0

The said Lands were in the yeare 1640 held as the Inheritance of Walter Roche Irish Papist

Bounded on the east with the River of Sooe, on the south wth Crory and Garryclery, on the West wth Ballinecarrigge and Ballyneslany, and on the North with Rahale and the River of Sooe.

The soile wth improvemt will yeild Wheat, Rye, Barly & Oates

The number of Acres in this Parish are } whereof one Thowsand & Twentie Acres }	$ \begin{cases} \text{Arab:} & 843\\ \text{Past.} & 167\\ \text{Mead} & 010 \end{cases} $ In all 1020.
---	--

Part of Ballyneslany Parish

44

THE DISCRIPCON OF ITS MEETS AND BOUNDS.

The Boundes of so much of the said Parish as lyeth in this Barony Begin at the Pill of Poldarrigg, and so northeast along the River of Slany to Glaneanorish one mile, thence along a streame easterly to Aghnegry and so by the same streame to Moneneclomullinge & thence southeast by a double ditch to Askeile Imorchoe one mile, thence southward by a little streame and soe along that streame eastward to Aghenebodunny a qrter of a mile, and thence southward the highway leading to the Land of Garryclery and thence southward the ditch mearing betwixt Ballyneslany & Garryclery untill it come to knock Adam halfe a mile & thence southward along a little sinck & ditch untill it come to the sinck betwixt Poldarrig & Ballynecarrigg halfe a mile and thence southeast along that sinck untill it come into the streame neere Aghevaddecheyme halfe a mile, & so along that streame westward to the Pill of Poldarrigg aforesaid entering the said River of Slany.

Proprietors names & Qualificačons	ye Denominačon of each pcell of Land	Ye number of acres by Estimacon	& Qu	Qualitie antitie of ble Land	The unpfitable Land	Ye value in the yeare 1640
Phillip Deveraux Ir'. Papist	Ballyneslany	Three hundred Acres	Past Arab,	100 : 00 200 : 00		[£] 40:00:00
	Polldarrigge	ffourescore Acres	Mead Past Arab Wood	001 : 00 014 : 00 060 : 00 005 : 00		12:00:00
	Redmondstowne	one hundred & ffortie Acres	Past Arab	040:00		18:00:00
d1 == 111		520 Acr.	in the	1		70:00:00

BALLYNESLANY

The said lands were in the yeare 1640 held as the Inheritance of Phillip Deveraux Irish Papist Bounded on the east with Ballinrotane on the south with Keilmacthomas on the north wth Ballisillagh & on the West with the River of Slany.

The soile with improvemt will yeild Wheat, Rye, Barley & Oates.

The number of Acres in this Parish are flive hundred and twentie	} whereof	Arab Past Wood Mead	360 154 In all 520 005 001	
---	-----------	------------------------------	-------------------------------------	--

Takillen Parish

THE DISCRIPCON OF ITS MEETS AND BOUNDES.

The said Parish beginneth at the fferry of Carrigg & so along the River of Slany northeast to Glanmorregh three miles, thence through Glanmorregh & Glanmylee & by a sinck through Rovanmore easterly to Cassaghduffe two miles, thence along the highway southeast to the Land meering betwixt Newcastle & kilpatrick Parish & thence easterly through the Moore to the sinck between Ballymacshoneen & Killeen and southeast by a sinck to the River of Slany one mile & a halfe thence westerly to the fferry of Carrigge a quarter of a mile Castle Sooe and Ballyboggan being part of this Parish lye without the boundes abovesaid, and are meered as followeth (vizt) from the River of Slany along the River of Sooe northwest to Aghnecloghfinee Two miles & a halfe, thence eastward along the highway to ffirkeadm^e neile one mile, thence northeast to Clashgannce & thence easterly to the floord of Castle bridge one mile, thence southeast along the Pill entering the River of Sooe at a place called Pillnemrack.

	Proprietors names and Qualificacons	ye Denominačon of each pcell of Land	ye number of Acres by Estimacon	Quan	alitie & titie of ole land	The unpfitable Land	ye value in the yeare 1640
A large Castle com- manding	Phillip Deveraux Ir'. Papist	Dipps	one hundred & ffourescore Acres	Meað Marsh Arað: Wood	co4:00 040:00 135:00 001:00		40:00:0
the Slane		Newtowne	one hundred & thirtie Acres	Meað Past Arab: Wood	001:00 007:00 120:00 002:00		18:00:0
		Balleddikeene	one hundred & thirtie Acres	Past. Arab: Wood	003:00 126:00 001:00	11	18:00:0
-		Castlesooe	one hundred & twentie Acres	Mead Moore Arab: Wood	001:00 005:00 010:00 100:00 005:00		15:00:C
	1		560 : Acr'.				91:00:0

TAKILLEN

The said Premisses have the Advantage of Fishing.

TAKILLEN

All the said Lands of the last foure menčoned Townes were in the yeare 1640 held as the Inheritance of Phillip Deveraux Irish Papist

The three first bounded on the east wth keilm^e Thomas Roe on the south wth ye Land of Newcastle, on the West with the River of Slany, & on the north with the land of keile aforesaid, Castlesooe bounded on the east wth the Land of Ballyboggan southwest with the River of Sooe, & on the North wth the Land of Lackandarrogh

The soile with improvemt will yeild Wheat Rie, Barley & Oates

Proprietors names	Denominacon of land	number; of Acres	Profitable land	unpfitable land	value in 1640
Alexand ^r Roche of Assaly Ir.' Papist	Takillen and Ballinecrossie	Two hundred Acres.	Moore 030	: 00 : 00 : 00	[£] 30:00:0
		200 Acr'.	-		

The said Lands were in the yeare 1640 held as the Inheritance of Alexander Roche Irish Papist

Bounded on the east wth the Land of Newcastle, on the south with the Land of Ballyharroghan, on the West wth the River of Slany on the North wth ye land of keile & Newtowne, A conveniency of fishing on Slane.

The soile wth improvmt will yeild Wheat, Rye, Barley & Oates.

A Slate House	Walter Roche	Ballytarfan	one hundred & twentie Acres	Mead 001 ; 00 Past. 019 : 00 Arab: 100 ; 00	20:0:0
A hansome Castle in	of Clonlogh Ir'. Papist	Newcastle	Three hundred Acres	Меаф ото:оо Мооте одо:оо Агађ: 200:00	40:0:0
indiff- erent Repaire		Killowen	one hundred & ffortie Acres	Marsh & Past Arab: 120 : 00	20:0:0
		Ballyboggan The ferry and passage of	ffoure hundred Acres	Meađ 005 : 00 Marsh & Past } 095 : 00	40:0:0
-	. Sec.	Carrigge	960 Acr.	Arab. 300:00	20:0:0

The said Lands were in the yeare 1640 held as the Inheritance of Walter Roche Irish Papist. The Lands of the three first are bounded on the West with the River of Slany

TAKILLEN

Bounded on the east wth the Land of kilpatrick on the south wth ye Land of Ballymacshoneen, and on the north with the Land of keile & Takillen

47

Ballyboggan within menconed bounded on the east with kilcorlagh southwest with the River of Sooe, & on the North with the Land of Garryvarron

The Land wth improvemt will yeild Wheat, Barley & Oates.

Proprietors names	Denominacon of Land	number of Acres	Profitable Land	unpfitable Land	value in 1640
John Roche or Edmond Hyre	Ballymacshoneen	ffourescore Acres		:00	[£] 12:00:0
Ir'. Papists		080 : Acr'.			

The said Lands of Ballymacshoneen were in the yeare 1640 held as the Inheritance of John Roche or Edmond Hyre Irish Papists.

Bounded on the southwest with the River of Slany, on the north with the Land of Newcastle, & on the east with the land of killeenobane.

The land wth improvmt will yeild Wheat, Barley & Oates.

The number of Acres in this Parish are eighteen hundred	whereof	Arab: Past. Wood Meađ ¹ Moore ¹	1307 0144 0009	In all 1800,
---	---------	---	----------------------	--------------

¹The area under "Meadow" would appear to have been 30 acres and "Moore" 130 acres; this leaves 120 acres to be accounted for to make up the total specified.

Ardkeavan Parish

THE DISCRIPCON OF ITS MEETS AND BOUNDES.

The said Parish beginneth at the ffery:banck of Wexford in the south & soe by the River to the Land of Crostowne, thence westward to the Land of Knatton and Ballentroman, till it come to the ffoord of Castle:bridge, & thence northwest up the highway to Glasganne, then turning west in a highway about a quarter of a mile, meering wth Ballebagan, then through a knott of ffūrz to Castlesooe West then turning through a Moore north to the land of Garryvarron, thence northwest to the ffoord of Haghfarne, then by a smale brooke northeast meering wth Garryvarron & Garrylough. & by that Brooke east to the land of Ballyhow, then along a Smale river Running south between the Land of Galvally & Ballymarten, thence westward through a smale Moore betwixt Poulreagonglas & Ballymarten, thence by a Smale Brooke that ruñeth south betwixt Ballywishe & Poulreagonglas into the ffoord of Castlebridge, then south from Castle bridge in the highway to Ballycarran meering with Ballentroman wth a ditch, then from that ditch south through a little wood meering with Ballycarran to a little bridge called the Toghcher from thence east to the Pill that runs betwixt Ardkeavan & Kilmesten to the sea, then from that Pill by the sea side about a mile south to the fferrybanck of Wexford

						46
	Proprieto ^{rs} names & Qualificacons	ye Denominačon of each pcell of land	ye number of Acres by Estimacon	ye Qualitie and Quantitie of pfitable Land	The unpfitable Land	ye value in the yeare 1640
A faire house		Ballyntroman	one hundred & twentie Acres	Wood 020 : 00 Marsh 020 : 00 Arab: 080 : 00		[£] 30:00:0
	Sr Thomas Esmond Papist	Ballywish	Threescore Acres	Arab: 050:00 Moore 010:00		15:00:0
A mill Ruin'd		Ballymartin	ffourescore Acres	Moore & Wood \$ 020 : 00 Arab: 060 : 00		25:00:0
	This made choice of for General Monke	Rath & knattan	one hundred & twentie Acres.	Arab: 110 : 00 Marsh 010 : 00		25:00:0
		Crosstowne	9ne hundred & fourescore Acres	Arab 180:00		50:00:0
		Ardkeavan	one hundred & twentie Acres.	Arab: 115:00 Marsh 005:00		30:00:0
	2	ye Great Island	one hundred & twentie Acres	Arab: 110:00 Marsh 010:00		30:00:0
	1.00	The Green at the fferry banck	one Acre	Gardens, &c		04:00:0
		All and the second second	801 : Acr.			

ARDKEAVAN

The abovesaid Lands were in the yeare 1640 held as the Inheritance of Sr Thomas Esmond Papist

The abovesaid lands are bounded with the same Meets as is in the discripcon before exprest (the great Island excepted which is incompassed with the sea).

Proprietors names	Denominačon of Land	number Profitable of Acres Land		and a second sec		value in 1640
Sr Arthur Loftus	Carranegam	Threescore Acres	Arað: Marsh	55:00 05:00	Son of a	15:00:0
	ye Thirtie Acres of ye fferry banck	Thirtie Acres	Arað:	30 : 00		10:00:0
	and the second second	090 : Acr'.		1		Transfer sals

ARDKEAVAN

Entered in the Booke of Bishopps Land

The said Lands were in the yeare 1640 held as the Inheritance of Sr Arthur Loftus

Carrangain bounded on the northside wth the Pill of Kilmesten, on the south wth a lane betwixt it & Arkeavan The thirty Acres are bounded wth ye sea on the southeast, wth Crosstowne by a little Brooke on the northwest wth Ardkeavan on the north in a ditch, on the south wth the Green at the fferry banck.

Ničhas Turnor Ir'. Papist	Ballinowlort	Seaven Acres	Arab: 07:00	0: 10 : 0
	1		and the second second	

The said Lands were in the yeare 1640 held as the Inheritance of Nicholas Turnor Irish Papist Bounded with the Lands of Ardkeavan and lyes in Three severall Parcells.

Edward Maisterson Ir'. Papist	Kilcorralaugh	Two hundred & ffortie Acres	wood }	30:00	35:00:0
		240 : Acr'.	Arab:	210:00	- Contraction of the

The said Lands were in the years 1640 held as the Inheritance of Edward Maisterson Irish Papist Bounded on the south with Ballymarten in a ditch & on the east with Ballyhow in a Streame.

ARDKEAVAN

50

Proprietors names	Denominacon of Land	number of Acres	Profitable Land	ynpfitable Land	value in 1640
John Deveraux Ir', Papist	The little Island of Begeren	Seaven Acres	Arab: 07 : 00		[£] 05:00:0
		007 : Acr'.			1

The said Lands were in the yeare 1640 held as the Inheritance of John Deveraux Irish Papist. Bounded round with the sea &c.

The number of Acres in this Parish are one whereof Woo Thowsand fliftie & flive Moor Mars	e 030	(55.
---	-------	---	-----

PARISH OF ARDCOLLOM

Ardcollom Parish

THE DISCRIPCON OF ITS MEETS AND BOUNDES.

The said Parish beginneth at the Pill of Ardkeavan which goeth up to the Toghcher and lyeth West ioyning with the Land of Ballintroman, thence northwest to the Pill of Castle bridge meering with Ballywish & Ballymarten on the north, thence through a little Moore east to a River, wch River lyeth northwest & meereth betwixt Gallyvally & Ballymarten, then by a little Brooke betwixt Gallvally and Ballihow eastward, thence turneth northward through a Moore till it come to the Land of Kilmecoe in the Parish of St Margaretts meering with a little Streame eastward a quarter of a mile then meeres with a ditch betwixt Kimecoe and Ballinecoole, Ballinesra about a quarter of a mile, and thence to a Lough called the Dellerough, then from that Lough to a Brooke that runneth southeast to the sea, and so south by the side of the sea unto the Pill of Ardkeavan

Proprietors names & Qualificacons	ye Denominačon of each pcell of Land	Ye number of Acres by Estimacon	Ye Qualitie and Quantitie of pfitable Land	The unpfitable Land	Ye value in the yeare 1640
Sr Thomas Esmond Papist	Ballinesra	one hundred & ffiftie Acres	und ^r wood 010:00 moore & 005:00 Marsh		50:00:0
		150 . Acr'	- Arab 135:00		

ARDCOLLOM

51

Proprietors names	Denominacon of Land	number of Acres	Profitable Land		unpfitable Land	value in 1640
Sr Thomas Esmond	Gallvally	ffõurescore & tenn Acres	Marsh Arað:	010:00 080:00		[£] 30:00:0
Papist	Johnstowne	one hundred & twentie Acres	Moore Arab:	005:00 115:00		25:00:0
-series 1	Carrantoghcher	Two Acres	Marsh Arab:	00:100 00:100		00:05:0
Second States		212 : Acr'.		1	in the last	

The abovesaid Lands together with the last within menconed were in the yeare 1640 held as the Inheritance of Sr Thomas Esmond Papist

Bounded as is wthin before specified in the discripcon of the Parish

ffrancis Talbott Eng: Protestant	Ballycoule	Threescore Acres	Arab:	60 : 00	10:00:0
		060 . Acr'.			

The said Lands were in the yeare 1640 held as the Inheritance of ffrancis Talbott Eng: Protestant

Bounded on the southwest with Ballinesra, on the North with a ditch & Kilmecow; on the east with a Brooke and Corroughtow

Proprieto ^{rs} names	Denominacon of Land	number of Acres	Profitable Land		unpfitable Land	value in 1640
Nicholas Turnor	Garriggibbon	Threescore Acres	Arað:	60:00		10:00:0
Ir'. Papist	Ballyla	Threescore Acres	Arað:	60:00		08:00:0
	Kilmesten	Threescore Acres	Wood Marsh Arab:	02 : 00 08 : 00 50 : 00		08:00:0
		180 , Acr'.	intab.	30.00		Contra States

ARDCOLLOM

The said Lands were in the yeare 1640 held as the Inheritance of Nicholas Turnor Irish Papist

Garriggibbon Bounded on the east with the sea, with Ballinesra on the north through a little Moore & on the south with a ditch betwixt it & Ballilahouck. Ballila bounded with the sea on the east, with a Pill on the south up to Ardcollom on the north with a ditch betwixt it & Johnstowne & so eastward & with a ditch unto the sea, Kilmesten bounded on the east with the sea, on the south with a Pill, on the West with Carrantoghcher and Ballicarran in a Ditch, & on the North with Ardcollom in a little sinck to the Pill betwixt it & Ballila

			-	Contraction of the second	
Hugh Rochfort	Ballinebanock	Threescore Acres	Arab:	60:00	07:00:0
Ir'. Papist		060 : Acr'.			
~	-		1	1	

The said Lands were in the yeare 1640 held as the Inheritance of Hugh Rochfort Irish Papist

Ballinebanock being in three parts, one Parcell conteyning florty Acres is meered with a ditch betwixt it & Johnstowne & next Garriggibbon on the Northeast with a ditch. A second pcell lyeth at the sea banck of Begeren on the east wth Johnstowne southwest, & north with a ditch, The third and last pcell lyeth with in the Land of Johnstowne and is meered round with a ditch.

ARDCOLLOM

Denominacon Number Profitable unpfitable Proprietors value in names of Land of Acres Land Land 1640 [£] Castle Bridge one hundred Wood 005:00 Sr Arthur ffourescore & & the two Marsh 020:00 30:00:0 Loftus Poulreagans seaven acres. Arab: 162:00 Ballycarran Threescore Acres Arab: 060:00 10:00:0 Ardcollom Threescore Acres Arab: 060:00 10:00:0 307 . Acr'.

Entered in the Booke of B.pps Lands

The said Lands were in the yeare 1640 held as the Inheritance of Sir Arthur Loftus

Bounded on the West with Ballintroman, on the east with Ballila and Kilmesten on the North with the Lands of Ballymarten, and on the south with Carrangan

The number of Acres in this Parish are nine hundred sixty nine ¹	} whereof		012 }	In all 662 Acres.
---	-----------	--	-------	-------------------

¹So in margin.

53

Margaretts Parish

THE DISCRIPCON OF ITS MEETS AND BOUNDES.

The said Parish beginneth at the Sea east to the Barr of Wexford and from thence to the little Island called the Brest, soe down to the Land of Corroughtow meering on the West with Ballinecoule, thence to Kilmecow meering with the Brooke northwest to the Lough called the Dellerough thence by a ditch West to a Brooke that meeres with Ballinesra & Ballihow and Ballilimon, thence northwest to a highway that leades east to a Lough called Loughne, from thence by a sinck

called Askeneane, that goes northeast to Doulough, then from the Dowlaugh by a sinck that meeres with Ballysaloo to a highway that leads south betwixt it & Ballynesker till it come to Bernebarr, thence by a sinck that runs east the meere between Corroughtwo & Ballynesker, thence through a Bogg by a little sinck to the Ocean sea unto a place called Bearnestake, from thence to the Barr of Wexford.

	ALC: NO	MARGARE'	TTS		and the second	.5-		
Proprietors names & Qualificacons	ye Denominačon of each pcell of Land	ye number of Acres by Estimacon Ye Qualitie & Quantitie of pfitable land		each pcell of Acres by Quantiti		titie of	The unpfitable Land	ye value in the yeare 1640
Sr Thomas Esmond Papist	Killmecow	Three hundred & threescore Acres	Arab: Bogg	300 : 00 006 : 00	unpf. 54:00	[£] 50:00:0		
		360 : Acr.'						

The said Lands were in the yeare 1640 held as the Inheritance of Sr Thomas Esmond Papist.

Bounded on the north wth Ballyvolloge, thence along the highway to Bearnesbory, thence eastward through a Bogg, then it turns west by a little sinck unto the highway that goeth to the floord of Ballycoule, thence by a Streame that runns betwixt Ballinesra and the said Lands of Kilmecow

Adam Waller Protestant	Corroughtow	Three hundred & threescore Acres	Burrow Bogg. Arab:	} 20:00 020:00 316:00	50:00:0
1		360 : Acr'.	undwood	004:00	

The said Lands were in the years 1640 held as the Inheritance of Adam Waller. Bounded on the north wth kilmecow in a sinck up to a highway soe west by a little sinck into the Brooke of Ballinecoule going south to the sea.

The number of Acres in this Parish are seaven hundred & twenty whereof $\begin{cases} unpfitt 54 \\ Arab: 616 \\ Past. 046 \\ Wood 004 \end{cases}$ In all 720 : Acr.

Part of Skreine Parish

THE DISCRIPCON OF ITS MEETS AND BOUNDES.

The Boundes of so much of the said Parish as lyeth in this Barony Begin Meered on the West with Ballymore, on the South with a Streame

Proprietors names & Qualificacons	ye Denominačon of each pcell of Land	ye number of Acres by Estimačon	Qua	nalitie & ntitie of able Land	The unpfitable Land	Ye value in the yeare 1640
Sr Thomas Esmond Papist	Ballihow	one hundred & twentie Acres	Arab: Bogg	00:010 00:00		25:00:0
		120 : Acr'.	-			

the names of the Parishes		Number of Acres Arab: & Past.	Meadow	Wood.	Moore	the whole number of Acres in each Parish	unpfitable	Page
Tamon		2839	0201	040		3080		OI
Ballinglie		0135	_			0135		07.
Horetowne		1064	0006	050		II20	And the state of	08
Kilgarvan		0720	_			0720		IO
Ballymittie		1073	0027	-	-	1100		12
Ballylolan		0880	0005	035	internet in	0920		14
Clongeene		2250	0028	002	-	2280		15
Ench		0320		- 0.1		0320		18
Adamstowne		1552	0007	081		1640		19
Kilbride		1440	0005	035	-	1480		20
Custuffe		2959	0026	. 035		3020		24
Johns		0320		120		0440		29
Ardcanrush		0626	0016	018		0660	-	30
Chappelcaran		0272	0008	020		0300		32
Clonmore		0400	-	020		0420	-	33
Kilvringe		0340		120		0460	-	34
Carrigge		1317	0010	014	-	1341		36
Kilpatrick		1336	0004	050		1390		40
Ardcroman		IOIO	0010	-		1020		42
Ballyneslany		0514	0001	005		0520		44
Takillen		1631	0030	009	130	1800		45
Ardkeavan		0930	-	050	075	1055		48
Ardcollom		0561	-	012	029	0602	-	50
Margaretts		0306		-		0306	54	53
Skreine	•••	0120	-	-		0120		54
The whole		24915	0384	0716	0234	26249	54	

A GENERALL ABSTRACT OF THE LANDS BELONGING TO IRISH PAPISTS IN THE SEVERALL PARL HES IN SHEELMALEIRE BARONY DISTINGUISHING YE QUALITIE THEREOF.

A GENERALL ABSTRACT OF THE LANDS BELONGING TO ENGLISH PROTESTANTS, IN THE SEVERALL PARISHES IN SHEELMALEIRE BARRONY, DISTINGUISHING YE QUALITY THEREOF.

The names of the Parishes.		Number of Acres Arab: & Past.	Meadow	Wood	Moore.	The whole number of Acres in each Parish.	-	Page.
Tamon		0150	_	in Link	_	0150	-	OI
Horetowne		0060				0060	-	08
Margaretts		0356		004	-	0360		53
Ardcollom	••	0060	-	-		0060	-	51
The whole		0626		004	_	0630	_	-

1 Page 56 blank in text.

571

INDEX

AN INDEX OF THE NAMES OF IRISH PAPISTS.

А.	Page		Page	R.	Page
		Marcus ffurlong	521		[02
B.			23	and the second second	03
		Thomas ffitz Harris	33	Robert Roche	27
Nicholas Bryan	03				37
James Bryan	16	G.		Alexander Rosceter	138
William Browne John Browne	19	Walter Gilbert	[cr]		03
John Browne	27	walter Gilbert	[13]	John Roche	{ 16 47
С.		H.		Nicholas Roche	17
			[03	William Rosceter	31
Arthur Cheevers	07	William Hore	4 04	Phillip Roche	36
	(08		26	James Rotchfort	37
Marcus Cheevers	22	Alson Hore	04		[4I
	28		05	Walter Roche	43
Thomas Collin Dudley Colclough	18	Edmond Hyre	22	Alexander Roche	146
Dudley Colclough	29		47	Alexander Roche	40
D.			\11 11	a la seconda de la se	
	606	Robert Haye	34	S.	
Robert Deveraux	20	Edmond Hore	18		
	32	Nicholas Hore	18	David Synnott	02
James Downes	16	Mathew Haye	22		[03
THUR D	35	Walter Hore	25	William Sutton	{ 05
Phillip Deveraux	44	Phillip Hore Christopher Hore	26		23
Richard Dake	39	Christopher Hore	30	Marcus Synnott	14
John Deveraux	50	I.		marous symoot	17
John Doiteann II				James Stafford	24
E.		K.		William Synnott	525
	1	6 C C C C C C C C C C C C C C C C C C C			39
William Esmond	502	L.	and the second second	William Sutton	26
Manage Francish	112	Monuments Torrest		Phillip Siggen	27
Marcus Esmond	39	Margarett Lamport	13	Rowland Scurlocke	35
	48	М.		Т.	
Sr Thomas Esmond	51				
	54	Nicholas Meyler	36	Jane Turnor	19
	55		£42	Paule Turnor	38
	Call of the second	Edward Maisterson	3 43	Nicholas Turnor	\$49
F.			(49		152
Christopher ffurlong		N.	Country 19	ffrancis Talbott	51
Richard ffitz: Henry	·· 05 ·· 05	0.		W.	
rucharu muz. nomy	109	0.			
James ffurlong	11	P.	and the second se	Richard Whittie	10
	19		[Page] 60	Richard Wadding	21
John ffurlong	509				(23
	231	Q.	1		28
Pierce ffitz: Henry	13	The O	The state is	John Wadding) 37
Walter ffurlong	13	John Quony	03		40

119

INDEX

AN INDEX OF THE LANDS BELONGING TO IRISH PROPRIETORS.

			-					
			Page	7. 11. 1. 17		Page	70 III 1 1	Pa
А.			_				Ballinbanock	52
						14	Ballyhow	55
Aghermon			03			16		
Ardenagh			04	Bryanstowne		17	1	
Arnestowne			08	Ballyc'omock .		. 19	С,	
Athsaggard			II	Ballyshanan .		20	and the second se	
Aghnegan			26	Ballyboggan .		39	Coolrahin	07
Aghfadd			26	Dellense en en la ser			Cullestowne	09
Ardcanrush			31	Dellerer and			Camrosse	II
Ardcroman			42	Dellalashia			Coolcleefe	13
Ardcavan			48	D-llour aslaura			Clongeen	15
TIL (IOG V CII			40	Dalladalagan			Coolboy	18
				D-11		10	Crandonell	
				Dallastantan			Contempore	
17								32
В.							Cornewall	34
				Ballymeshoneen			Collestowne	36
Browne Castle			02				Colledge	38
			02				Colcotts	38
Black ditch			05			. 48	Cullentrogh	39
Ballinloskran			09	Ballynowlort .		49	Crory	42
Ballyvirgin			II	Begeren .		. 50	Castlesooe	45
Ballymittie			12	Ballinesra			Crostowne	48
Ballinknock			12	Ballylagh			Carrantoghcher	15
		TATTOT	TO WE		The state of the s	and the second second		
	AN	INDI	SA OF	THE TOWNS BEI	ONGLING	TO IRI	SH PAPISTS &c.	
	D.		Page	I.		Page	P.	Page
Dungeare.			02	Illandgappull		12	Pollhore	20
				T-1	•• ••	10		30
The Dirr	**		25	T. T. and the second			Pollneslentaghe	37
Davidstowne		••	22	Johnstowne	•• •	• 51	Pryerstown	37
Dipps			45	K.			Parke	39
				Kilgarvan		. 10	Poll darrigge	44
E,				1 Wassistantan		. 13	D	
Esmondscollcott	-e		39	Trillheomen			R.	
Eilphockan						518	Rahin	03
Enphockan			43	Keile		· {4I	Rasillagh	II
				Kealoges			Rathwile	., II
F.				TZ:11mt area	•• •		Rosgarland	14
fforcest			05	TT 12	••. •	-	Rospoile	14
ffurlongstowne			27				Rahiverran	20
ffaratomry			38			00	Rowestowne	23
fferrycarigg			46				Rednegh	35
	••		48			· 41	Redmondstowne	44
fferrybanck		15	40	Killeene		. 41	Rath & Knattan	48
				L.			Attende to Attende book	40
G.				Loughnigere		. 15	S.	
Great Horestow	me		09		•••••••	- 6	Classes	02
Glannowre	inc		II	TUIL C. 1.	•• •	-		03
			16	Little Coole	•• •	. 24	Shannoile	09
Garry Richard				M. 1			Scoolebegge	20
Great Coole			23	Malmonter		. 02	Sigginshaggard	27
Growtowne		•••	28	Meylers Coolcoll		-6	Shanconlegh	35
Garrydryne		••	28	Marilia Jamma		-0		
Garrywilliam			41 .	Moorontowne		. 21	T.	
Garryclery			41	35			Tamon	03
country anony			∫4I	3.Contraction	•• •		Trassestowne	04
			143	Monemore		• 43	Tinkillee	35
Galbally			51	N.			Tobernefenogee	43
Galbally						503	Takillen	. 6
Galbally Galvally		**						40
Galbally	::		52	Newtowne				
Galbally Galvally Garrygibbon						36		
Galbally Galvally				37		} ³⁶ 15	w.	
Galbally Galvally Garrygibbon			52	Newcastle		$\left\{ \begin{array}{c} 36\\ 15\\ 46 \end{array} \right\}$		40
Galbally Galvally Garrygibbon H. Haresmead	••	•••	52 09	Newcastle			W. Waddingsland	
Galbally Galvally Garrygibbon H.			52	Newcastle		$\left\{ \begin{array}{c} 36\\ 15\\ 46 \end{array} \right\}$	w.	

INDEX

AN INDEX OF ENGLISH PROPRIETORS NAMES

A.	Page	A State of the second s	Page	Page
D.		T.		W.
Nicholas Deveraux	{ 6 7	Francis Talbott	{ 10 51	Adam Waller 54

AN INDEX OF LANDS BELONGING TO ENGLISH PROPRIETORS

	А.	Page	с.	Page	Harris and And	
			Corroughtow	54	hes and ba	
	В.	1	G.		L.	
Ballycoole		51	Great Coolcoll	06	Little Horetowne	10

When when you have and showing W

I doe attent the elementational buryly to be accerdings to the portrait formate in each particular that a child be obtained by the level from the form the other the best information and observation with seven being out the form consider a significant or and the rest.

the set a

L / Magnery

ATTAL MACHINE MILE

AN INDEX OF CASTLES, WEARES, MILLS, CHURCHES, BRIDGES, SLATEHOUSES on the severall Townes and Landes formerly belonging to Irish Papists, such of the said Castles, Mills, &c., as are not in Repaire, are with ye lie R: for Ruine.

The Parishes names		Castles.	Mills.	Weares	Churches.	Bridges.	Slatehouses	Page
A.				A Contraction				
Ardcroman		OI	00	00	00	00	00	42 .
Aghnegan		OI : R	00	00	00	00	00	26
Ardenagh		OI	00	00	00	00	00	04
B.				000000				-4
Ballymittie		00	OI.R	00	00	00	00	12
Ballinloskran		or.R	00	00	00	00	00	09
Brownes Castle		00	00	00	00	00	OIR.	02
Bryanstowne		IO	00	00	00	00	00	17
Ballyshaneen		OI	00	orR.	00	00	00	20
Ballysilane		00	00	00	00	00	OIR	26
Ballykeoge		orR.	00	OI	00	00	00	29
Barnetowne		oIR.	00	00	00	00	00	37
Ballytarfan		00	00	00	00	00	IO	46
Ballintrom		00	00	00	00	00	OI	48
Ballymartin		00	orR.	00	00	00	00	48
C.								
Carriggmenan		OI.	OI	00	00	00	00	32
D.					-			
Dipps		OI.	00	00	00	00	00	45
G. reat Horetowne		01.	00	00	00	00	00	00
rowtowne				oIR		00		09 28
H.		OI.	00	OIK	00	00	00	20
Haresmeade		00.	02	00	00	00	00	09
lilltowne		OI.	00	00	00	00	00	12
Iarveystowne		00.	OI	00	00	00	00	26
L.							-	
angraige		OI.	00	00	00	00	00	16
M.								
fullenderry		OI.	00	00	00	00	00	18
facmayne		OI.	00	00	00	00	00	33
N.								55
lewcastle		01.	00	00	00	00	00	15
lewbawne		orR.	00	00	00	00		
Tewcastle	•••	OI.	00	00	00	00	10	19 46
		01.	00	00	00	00	00	40
P.								
olehore		OI.	00	OI	00	00	00	30
R.								
losgarland		OI.	00	00	00	00	00	14
S.								
levey		OI.	00	IO	00	00	00	03
T.							00	-3
Trasestowne		OIR.	00	00	00	00		
amon			00	00	00	00	00	04
amon	••1	01.	00 1	00	00	00	00	03

WEXFORD JANUARY 29th 1654.

I doe attest the aforemenconed Survey to be accordinge to the nearest Estimate in each particular that could be obtayned by us both from the Jury and other the best Informacon and observacon wch wee had or could procure The same beinge carefully examined and Returned by me

Ed: Bradinge

A true copy

M. J. McENERY

17th January, 1910.

WEXFORD

The Barony of BARGY

The Names of the Severall Parishes and part of Parishes contayned therein.

COUNTY OF WEXFORD

TOMHAGGER KILTURKE KILMOORE KILMANON BALYCOÑICK KILKERAN [KILCAVAN] AMBROSETOWN

BALLYNAGHALLAGH ³

DUNCORMICKE BALIMAGER ¹ BANNO S³ IMOCK ² CARRIGGE ² MALRANKAN KILCOWAN

¹ Cf., modern parish of Killag.

² Cf., modern parish of Bannow.

³ Cf., modern parish of Taghmon.

WEXPORD

The Barony of BARGY

he Names of the Severall Parishes and part of

OUNTY OF WEXFORD

AHOALIAHOAHYLIAGHA

I dre actual the alternormanical forwary only side

A low set

The Generall Description of the Barrony of Bargy

with its Meetes and bounds as also ethe nature of the Soyle.

The said Barrony lyeth south five miles distant from Wexford and takes itts begining at Damtowne foord, thence leadeth eastward betwixt ye landes of ye said Damtowne, and ye lands off Ballilubernagh from ve aforesaid foord the barrony is divided wth a ditch betweene the parish of Maglasse and Tomhager untill it cometh to a place eastward of ye said foord called Greenestone betwixt the lands of ye Greate Brigde of Bargie wth a Castle and Hall in the parrish of Tomhager in Bargy Barronye and the lands of little brigde of Bargie in the Parish of Ballemore & barrony of Fort and from Greenrocke or stone aforesaid is devided southward with a Brooke betwixt the lands of Tomhager and the lands of Ballegollick and Lingistowne with a Castle in the Parish of Shartman and Barrony of Forte untill itt comes to Loghsule near Lingistowne aforesaid and thence south throu ye said Logh untill it extendeth to a place called Windysheard at the maine Ocean deviding the Sandy burrow of Tacumshan and the Burrow of ye Parish of tomhager in Bargie and from Windy Sheard aforesaid runeth westward for three miles untill it cometh to a point or Rock of Headland called the ForLone Crossfernock bounded by ye sea wth a Sandie Ground untill it cometh to Coghill or the beacon of Ballihaly and from thence bounded wth a clay ground ontill the head land aforesaid, & thence runeth from ye said point Westward unto a Harborrow called Mablen-haven distant foure miles from the said pointe, bounded wth a Sandy burrow called the Great Cuninger of Balleteig betwixt the maine Ocean and a Logh called the brode water where the sea constantly ebbeth & floweth, and from ye said Harborrow or Creeke of Mablen Haven the boundes of ve said Barrony leadeth westward

foure miles untill it cometh to a place called the

Corporation of Banoo or Bunnoo Haven where likewise the sea ebbeth and floweth being likewise wth a high ground betwixt the maine Ocean and the peare of Banoo in Bargie aforesaid and from thence leadeth three miles Northward untill it cometh to a place called the Ferrs of Clonivne devided with a great river or flowing Logh of salt water betwixt the said peere of Banoo and the Castle villege and lands of Tinterne and ye Mannor thereof in the Barrony of Shilburne untill it cometh to the Corporation and Village of Clonivne in the said Barony of Shilburne from the said towne or Corporation of Clonivne in ye Barrony of Shilbirne by ye said River comonly called ye Pill leading Northward and deviding betweene the lands of Rosgarland in Sheelemalere and the Lands of Colebrooke in the peere of Kilkevan in Bargie till it come to a small brooke or issue of Water leading out of ye said Pill eastward a mile dividing betweene the lands of Ballyingly and Colegreenan als the Rock of Ballyingly in Sheelmaleer and the lands of Colebrooke aforesaid in the Peere of Kilkevan & barrony of Bargie, untill it cometh to ye place comonly called the Brigde or Togher of Colebrooke and from thence by a ditch leading eastward halfe a mile betwixt the lands of Colegreenan alias the Rock of Ballyingly aforesaid and the lands of the Tree of Killkevan till it come to a brooke or small issue of water betwixt the land of the Tree aforesaid and ye land of Kilderry from thence by the said brooke or issue leading westward betweene the Lands of Colegreenan aforesaid and the lands of Kilderry aforesaid till it cometh to a ditch leading Northward a quarter of a mile out of the said brooke betweene the lands of Ballyingly and Kilderry aforesaid till it cometh to a foord comonly called Aghneare from thence by a highway leading Southward a quarter of a mile betweene the Lands of Ballymittee in the Barrony of Sheelmaleer and Kilderry in the said Barrony of Bargy till it cometh to a crosse comonly called the Crosse of Kilderry from thence by another highway leading eastward halfe A mile betweene ye said lands of Kilderry and the tree of Kilkevan in the said Barrony of Bargye and Ballymittee and Hiltowne in Sheelmaleer till it come to a ditch leading eastward betweene the Lands of Harristowne in Bargy and Hiltowne aforesaid in Sheelmaleere till it come to a sinke or Bottome betweene the Lands of Harristowne aforesaid and Balliknock in Sheelmaleere from thence by a high way leading eastward betweene the lands of Knockbeny in Bargy and Ballyknock in Sheelmaleere a quarter of a mile till it come to a foord called Tullakena from thence by a brooke leading Northward halfe a Mile betweene ye lands of Tullakena aforesaid and Ballyknock till it come to the land of Aghermon in Sheelmaleere from thence by the said by-brooke leading eastward between the lands of Tullakena aforesaid and the lands of Aghermon till it cometh to a place called the Headweare, betweene the said lands from thence by a ditch leading a quarter of a mile eastward betweene the lands of Tullakena aforesaid in Bargy and Aghermon in Sheelmalere till it come to the great Moore or Turbarry commonly called the Great Moore or Turbarry of Tullakena and directly thorow that Moore eastward till it come to the lands of Rochstowne in the Parish of Ballingallagh in Bargy, from thence betweene the lands of Rochstowne & the said Moore Northward halfe a Mile till it come to the north end of the said Moore from thence by a sinck or bottome leading northward betweene ye lands of Rochstowne aforesaid and the lands of Aghermon till it come to a foord comonly called the foord of Ashestowne from thence by a bottome or sinke leading northward halfe a mile betweene the lands of Colerahin and Collcoll in Sheelmaleere and the lands of Ballingallagh in Bargy till it come to the Tougher or Caose comonly called the Tougher or Caose of

Ballynegallagh from the northend by halfe a mile by a Butte and a ditch leading southward betweene the lands of Ballynegallagh aforesaid and Ballasknock in Sheelmaleere, till it come to a foord betweene the lands of Ballasknock aforesaid and the lands of Newtowne in Bargy, from thence by the said brooke leading eastward 4

betweene the lands of Ballasknock aforesaid and Newtowne aforesaid till it come to another small brooke or spring leading out of the former brooke southward for a quarter of a mile, betwixt the said lands of Newtowne in Bargy and Aghfad in Sheelmaleere till it come to Aghduffe or Blackford of Harperstowne and from Aghduffe or blackford aforesaid betweene the lands of Harperstowne in the peere of Kilkevan in Bargy and the lands of Aghfad in the Parish of Taghmon in the Barrony of Sheelmaleere and from thence leadeth to the foord of Aghnigan eastward one mile betwixt the landes of Sheelmaleere and the lands of ye barrony of Bargy; and thence leadeth Eastward win a ditch deviding betwixt the said landes in Bargy and the barrony of Sheelmaleere, untill a place called Skeater Parke joyninge & at ye west foote of ye mountaine of forte, and from thence runneth eastward for two miles betweene the landes of Ganestowne in the Parish of Kilkevan and the land of Gurthemeknock in the parish of Kildonan in the Barrony of fort untill it cometh to a place called Millontowne Slapp, and from thence southward unto a place called Wolfsfoord betweene ye landes of Malrankon wth a Castle Hale and Bawne in Bargy, and the landes of Woodtowne in ye parish of Maglasse in the Barrony of Fort, and from the said Wolfefoord is devided wth a foord or small brooke betweene the said woodtowne and the landes of Maglasse in ye Barrony of fort and the lands of Malrankon aforesaid untill it runeth into a small brooke or streame leadinge from Damtown aforesaid mentioned in the begining of this Description.

In the 54, 55, 56, 57, 58, 59, 60 & 61 pages of this Booke are contained the severall matters comprehended therein.

PARISH OF TOMHAGER

Parish of Tomhager

THE DESCRIPTION OF THE MEETES AND BOUNDES.

The said parish lyeth six miles from Wexford due south and is comonly reputed part of the peere of Kilturck itts boundes begineth at Damtowne foord and thence leadeth southwest by a streame and littleditch deviding betweene the land of Cussinstowne in the Parish of Tomhager and the lands of Corneltowne and the land of Graineisk in the Parish of Maglasse & Barrony of fort untill it cometh to a place comonly called Greenestowne betweene the Lande of Great Brigde Bargy in ye said Parish in Bargy, and the lande of Little brigde Bargy in the Parish of Ballymoore and barrony of Fort and from Greenstowne aforesaid leadeth and devideth itselfe from the Parish of Shartmon in the Barronye of fort untill it enter into Loghsale near Lingistowne Castle which lyeth betwixt the said Barrony of fort and the said Parish of Tomhager the boundes thereof being thorow the said Logh untill it cometh to a place called Windysheard, wch devideth the Sandy Borrough of Tacumshan in the Barrony of ffort from the borrough of Tomhager in Bargy, and Northeast unto Damtowne aforesaide

thence westward for one mile untill it cometh to a place called Devorox, his Key bounded with a Sandy Borrough betwixt the maine Ocean and part of the said Loghsale And the boundes and extinct of ye said Parish leadeth from the aforesaid Key in a dry Trench deviding the March of Ballehaly in Kilturke parish and the lands of I'land in Tomhager Parish and thence through the Logh Westward, and by North bounded wth a ditch betwixt the Lande of Greenstowne in Tomhager Parrish and Hoarstowne and the Lande of Polrane and Gallasks in Kilturke Parish untill it come to Gurthenmolens Bush standing on a high roade leading to Balleseskin from Wexford and from Molens Bush aforesaid leadeth northwest devided wth a ditch betwixt the landes of Cussinstowne in the Parish of Tomhager and the land of east Tullabards in the Parrish of Kilturke untill it cometh to Cussinstowne Meadow bounded wth Rocks in the Middle thereof untill it come to a high roade leadinge from ye Gripe of the Lake

Proprietors names and qualificacons	The Denomination of each parcell of land	The numb ^r of Acres by estimation	The quality and quantity of profitable land	The unprofitable land	Leasies & Mortgages interest	The value of the yeare 1640
of Ballimagir I pl la	Cussinstowne 1 pl land & 20 Acres	One hundred & forty Ac	mead 03:00 moore 03:00 Arra 134:00		Tapel 1	[£] 07 : 00
man rapise	Two More- towns I pl land & $\frac{1}{2}$ & 40 Ac	Two hundred & twenty Ac	mead oo: oo more 30:00 Arra 190:00	- 15		08 : 00

TOMUACED DADONY DADIOUT

The said lands were in the yeare 1640 held as the Inheritance of Nicholas Devorox of Ballimagir Irish Papist

Bounded on the north wth the landes of Corneltowne and the brooke leadinge to Danystowne foord in the Barrony of Fort and parish of Maglass

On the east with ye lands of Brigde Bargy Castle in Bargy Barronny & Tomhagger Parish

On the south win the lands of Gallagh in Kilturk Parrish

On ye west with the lands of East Tullabards in Kilturk

Poore barren heathy land.

A fair	Wm. Rossiter of Brigde	Brigde Bargy Castle &	foure score Ac	Arra mead	75:00 02:00	243	10:00
Castle	Bargy Irish	Wind Mill ¹ / ₂ pl land & 20 Ac		moore	03:00	and the	
	Pprietor & Papist	Tiladavan 45 Ac	forty five Acres	Arra Sandy	40 : 00 05 : 00	1 5 7 12	08 : 00
		Part of the Iland of Ballagh 12 Ac & $\frac{1}{2}$	Twelve Acres & halfe	Агга	12:0 <u>1</u>	and the last	02 : 10
	and the states		137 Ac 1		The state	weather the	20:10

The said Lands of Brigd Bargy were in the yeare 1640 held from the King as the inheritance of ye sd W^m Rossiter paying yearely thereout one shill Cheefe rent and the Lands of Tiladavan and Ballagh in common Soccrage

The said brigde of Bargy is bounded on the north east with the landes of Whitty & Randlestowne and litle brigde of Bargy. On the south west with the Land of Tomhager & Moorstowne, Tilladavan bounded on ye North east with ye lands of Mountpill & Loghsale and on ye southwest with the said Logh & Gentstowne, Ballagh bounded on the northeast wth the landes of Tilladavan & Loghsale. On the southwest with the Landes of Ballyhaly in Kilturk Parrish.

TOMHAGER

.0	Proprietors names and quallifications	The Denomination of each parcell of land	The number of Acres by estimation	and q of pro	quality uantity ofitable nd	Unprofitable land	Leasies & Mortagïes Intereste	Value in ye yeare 1640
A large ruinous stone-		Tomhager ‡ pl & 7 Ac:	Thirty seaven Acr.	Arr Mead Moore	33:00 02:00 02:00			04 : 10
work	William Rossiter of Tomhaher Irish Papist	Little Tilladan ‡ pl land & 15 Acres.	forty and 5 Acr	Ar Sandy	40 : 00 05 : 00		anti	07 : 00
	This Puplic	Little Towne 1 pl land	Thirty Acr	Arr mead	29:00 01:00	1	-	03 : 00
		Little Crosscoile 15 Acr.	fifteene Acr.	Arr Mead	14:00 01	1.1.1.1.1.1		02:10
7-1-2-9			127:00	- Carton		Proximity and	And Address of Street of	17:00

The above mentioned Landes were in the yeare 1640 held from the King as the Inheritance of Mr. Rossiter an Irish Papist.

The said Tomhager is bounded on the north east with the landes of Brigd Bargy Castle and Balligollick and on the south west with the lands of Hoarstowne and Moore of Moorestowne

Little Tilleidavan is bounded on the north east with the lands of Mountpill and Logh Sule and on the south west with Logh and Landes of Gentestowne

Littletowne is bounded on the north east with the lands of Tomhager on the south west with ye landes of Grage Robbin & Moortownes

Little Crosscoile is bounded on ye north east with the lands of Tomhager & Lingestowne on the southwest with Great Crosscoile and Hoarstowne.

7

PARISH OF TOMHAGER

Nicholas Whitty Irish Papist	Gentestowne	forty & five Acr. Twelve Ar. Two Ac. & $\frac{1}{2}$	Arr Mead Sandy Moore Arr mead Arr	38:00 01:00 05:00 01:00 11:00 01:00 02:02	06 : 00 02 : 10 00 : 06
		59 : 1			 08:16

The said lands were in the yeare 1640 held as the Inheritance of Nicholas Whitty Irish Papist paying two pence halfe penny cheife rente unto Will^m Rossiter of Tomhager. Gentestowne is bounded on the north east wth the landes of Hoarstowne and on the southwest with the lands of Balligerry and poulrane, And the twelve acres bounded and in the village of Tomhager above mentioned

TOMHAGER

The qualitie & Denomination Unprofitable Leasies and Value Proprietors Number of Land Mortagies of lands Acres by quantity of Anno names & quallifications estimacon profitable Land Intereste 1640 Richard Wadding Tomhager Three score & 68:00 Arr Tenn Acr Mead Irish Papist 1 pl. & 10 Acr. OI : 00 10:00 Moore OI : 00 70:00 10:00

The said lands were held in the yeare 1640 as the inheritance of Richard Wadding Irish Papist paying eight pence cheefe rent unto the Bishopp of Fearnes

Lying in the vill of Tomhager

Bounded as ye vill of Tomhager aforesayd.

John Browne Irish Papist	Grage Robbin $\frac{1}{2}$ pl land	Three score Acres	Arr Mead	59:00 01:00	 06 : 00
	-	60 : 00			06:00

The said lands were in the yeare 1640 held as the Inheritance of John Browne Irish Papist paying nine pence chiefe rent unto the heires of Hoare of Polhoare Irish Papist

Grage Robbin is bounded on the north east with the lands of Littletowne Tomhager. On the southwest with the lands of Polrane & Moorestownes.

John Cheevers Irish Papist	Hoarstowne $\frac{1}{2}$ pl. & 20 Ac.	foure score Acres	Arr Mead	79:00 01:00	06 : 00
		80 : 00			06 : 00

The said lands were in the yeare 1640 held as the Inheritance of John Cheevers Irish Papist paying eighteene pence chiefe rent unto the heires of Polhoare.

Hoarstowne is bounded on the north east with the lands of Crosscaile & Tomhager on the south west with the landes of Pludd & Polrane.

I

John Devorox Irish Papist	Busherstowne great Crosscaile Plud Bocher part of Ballagh Iland & Gentestown	five and forty five and forty Tenn Acr fifteene Ac Forty & five	in all Arr 137:00 Mead 007:00 Sandy 015:00 Moore 001:00	I0:00 08:00 02:00 03:00 06:00
		160 : 00		29:10

The above mentioned lands were in the yeare 1640 held as the inheritance of John Devourax Irish Papist.

Great Crosscaile Busherstowne Pludd Bocher & Gentestowne are bounded on the Northeast with ye Lands of Little Crosscaile Hoarstowne & Loghsale On ye south west with the lands of Tilladavan & Whitties Gentestowne Ballagh Iland is bounded as before mentioned in this Parrish

ATT 062 This Parrish doth containe in all one thousand & fifty Mead e Acres. in all 1054 021 foure Acres. 041 Sandy 030

Parish of Kilturke

THE DESCRIPTION OF ITTS MEETES AND BOUNDES.

The said Parrish lyeth about seaven miles distant from Wexford and is comonly called part of ye peere of Kilturke which begineth at a place called Devoreux his key ioyning to the Ocean and thence leading westward by the sea untill it cometh to a place called the Standard Gripe; betwixt the lands of Ballehally in the parish of Kilturke and the lands of Bastardstowne in the Parish of Kilmoore, and the said bounds leadeth from ye said gripe westward devided with a great ditch, betweene the said lands of Ballehaly & Bastardstowne aforesaid and devided by a high- itselfe east And by south betwixt the Parrish of way betweene the said peere of Kilmoore and ye Tomhager and the parrish of Kilturke untill it said parrish of Kilturke untill itt cometh to a come to Devouroux his key aforesaid.

place called the Rath of Ragow, wch standeth on a high hill, in ye parrish of Kilturke and the said parrish is bounded from Ragow-Rath westward untill itt come to a little spring water iovned to a place called St Owens Chapell on ye lands of the Hill and from thence bounded with a ditch North east betweene the lands of Balleboght in the peere of Killmoore and the landes of Tillabards in ye parrish of Kilturke untill it cometh to a place called the gripe of Lake, Joyning to ye late in the Parrish Malrankan and so leadeth & devideth

Proprietors names and quallifications	The Denomination of each parcell of land	The number of acres by Estimation	The quality & quantity of profitable land	The unprofitable land	Leasies and Mortagies interests	The value in ye yeare 1640
John Cheevers of Maystowne Esqr. Irish Papist	Ballehally 3 pl.	foure hundred & twelve Acres	Arr 400:00 mead 010:00 moore 002:00			[£] 100 : 00
misu rapist	Balleoskle Hill I pl. &ł & 10 Ac	One hundred foure score & tenn Acr. 602 ; 00	Arr 188:00 mead 001:00 moore 001:00			010 : 00

The said landes were in the yeare 1640 held as the inheritance of John Cheevers an Irish Papist.

Ballehaly & Balleoskle Hill are bounded on the north east wth the land of Swoghan & maine ocean on the southwest wth the lands of Bastardstowne Sarchill and Lavaught.

PARISH OF KILTURKE

KILTURKE

Proprietors names and quallifications	Denominaccon of each parcell of land	Number of Acres by estimacon	The quality & quantity of profitable land	Unprofitable Land	Leasies and Mortagies Interests	Value Anno 1640
Oliver Keating Irish Papist	Clongaddy ½ pl land	Three Score Acres	Arr 58:00 mead 02:00			10 : 00
	in the state	60 00	The parents of 1	A STREET	Con Long and	10:00

The said lands were in the years 1640 held as the inheritance of Oliver Keating Irish Papist paying eighteene pence chief rent unto the Heires of Ballehaly.

Clonegaddy is bounded on the north east with the lands of Bastardstowne on ye south west with ye lands of Ricchard stowne and Ballegrangane

	Two Tillabards I pl & 1/3	eight score Acres	Arr 160:00	12:00
	provide the second	160:00		state many will pay

The said lands were in the years 1640 held as the Inheritance of Will^m Keating held from the Mannor of Malrandan by Knight Servise

Bounded on the north east with the lands of east Tillabards and Gallagh on the south west with the Ballyboght and Hill

Will ^m Hoare	East Tillabards	Three score	Ar 76:00	06 : 00
Irish Papist	1 pl & 18 Ac	& eighteene	mead 02:00	
		Ac 78;00		06 : 00

The said Lands were in the yeare 1640 held as the inheritance of William Hoare Irish Papist held from ye Manor Malrankan

East Tillabards is bounded on ye north east on the landes of Cussinstowne and Mooretowne, on the southwest with ye lands of Lake and Keatinges Tillabards.

C	Gallaght pl. ‡ [Sic] & 7 Ac	foure score seaventeene Ac.	Arr mead moore	95:00 01:00 01:00		06 : 00
George Cheevers Esqr.	Swoghan ‡ pl	foure score &	Ar	88:00		
Irish Papist	& of Ac.	10 Acres	mead	02:00		14:00
		1	moore	01:00	1.00	
	Polrane ½ pl. & 23 Ac	foure score & three Ac	Arr	83:00	1 - Pale	07 : 00
	Ballickerry ‡ pl. & 27 Ac	One hundred & & twenty Ac	Arr moore Mead	117:00 001:00 02:00		20:00
		390 : 00				47:00

The said landes were in the yeare 1640 held as the inheritance of George Cheevers Irish Papist.

The said lands are bounded on the North east with the lands of Hoarstowne Mooretowne & Gentestowne on ye south west with the lands of Ballyhaly & Balleseskin

In this parrish is cont Twelve hundred ninety & one Acres

whereof	Arrable Meadow Moore	1205 0020 in all is (1291) 0006	

131

IO

Parrish of Killmoore

THE DESCRIPTION OF ITTS MEETES AND BOUNDES

The said parrish lyeth about eight miles due south from Wexford and is comonly called the Pill of Killmore which begineth itts bounds at a place called Standard Gripe being the right meare betweene the land of Ballyhaly in the parrish of Kilturke and ye lands of Bastardstowne in the Parish of Killmoore And from the said Gripe runneth westward two miles distant to a place called Furlong or point of Crossfarnack neare the Castle of Balleteige, bounded on ye said gripe with a clay ground on the Ocean, unto the point aforesaid, and from the meetes of the said peere runeth from the said point westward, unto a creeke or harbarrow called Mablen Haven bounded from the Ocean with a sandy Burrow called the great Cunniger of Ballyteige And from the said Creeke or Harborrow the said peere is meeted and bounded with the said Logh of Mablen haven, comonly called the broad water untill it runneth six miles to the eastward, to a place called the Iland, in Balle Crosse in the said Peere and thence is meeted over ye pill and by the howse of old Sheepehowse in the Parrish of Malrankan untill

it comes to Mountross in the lands of Malrankan to the northward of the said Iland, And from Mountrosse aforesaid is bounded with a ditch untill it cometh to the Mount of Old Hall neare Salt meadow in the parrish of Malrankan and from the south end of the said meadow the said peere runneth eastward devided with a little brooke from the Parrish of Malrankan untill it come to the land of Tillabards in the parrish of Kilturke And the meetes of the said Peere leadeth from the head of the said brooke southward untill it cometh to Knocknoran in Killmoore Peere and from the highway to the northward of Knocknoran The meetes thereof runneth eastward to the Crosse of Hill in ve parrish of Kilturke and from the said Crosse of Hill aforesaid, the bounds of Killmoore runeth directly south, southeast, into the high way betwixt the lands of Hill Balleosk and Ballehally in Killturke Parrish, and the lands of Lavaugh Sarcehill and Bastardstowne in the peere of Killmoore untill itt cometh to Standard Gripe in the begining of the description

KILLMOORE

Proprietors names & qualifications	Denomination of each parcell of land	Number of Ac: by estimation	The quality & quantity of profitable land	Unprofitable land	Leasies and Mortagiges Interests	Value Anno 1640
Oliver Keating Irish Papist I pl land	Bastardstowne I pl land	One hundred & twenty Acres	Arr 115:00 Mead 003:00 Moore 002:00		-	21 : 00
		Ac 120:00	Moore oo2:00			

The said lands were in the¹ 1640 held as the inheritance of Oliver Keating Irish Papist paying twenty shillngs rent unto the Bishopp of Fearnes

Bastardstowne is bounded on the north east with the lands of Ballehaly & the maine Ocean, on the south west with the lands of Clonaddy and Turnors Balligrane

Paul Turnor Irish Papist	Balligrangan $\frac{1}{2}$ pl land	Three score Acres	Arr Mead	59:00 01:00		20 : 00
		A 60:00				
			1		have a second	

The said lands were in the yeare 1640 held as the inheritance of Paul Turnor Irish Papist paying three shill p ann unto the heires of Baldenstowne

Ballegrangan is bounded on the north east with the lands of Bastardstowne and maine Ocean On the southwest with the Cheevers Balligrangane

¹The word yeare is struck out in text.

12

4 T

PARISH OF KILLMOORE

Thomas Roch	Grangane	Three score	Arr:	59:00	20 ; 00
Irish Papist	1 pl. land	Acres	Mead	01:00	
	-	A 60:00			

The said lands were in the yeare 1640 held as the inheritance of Thomas Roch Irish Papist paying five shill p ann unto the Heires of Ballihaly

Grangane is bounded on the north east wth Cheevers Balligrangane and the Ocean On the southwest wth the lands of Memistowne and the lands of Balleteige

Thomas Cheevers Irish Papist	Ballegrangane	Three Score Acres	Arr Moore	59:00 01:00	20 : 00
		A 60 : 00			

The said lands were in the yeare 1640 held as the Inheritance of Thomas Cheevers Irish Papist paying five shill p ann unto the heires of Ballehaly.

Balligrangane is bounded on the north east with the lands of Clongaddy and Turnors Balligrangane On the southwest with the landes of Roches Grangane and Grange. KILLMOORE

			LINCOLLE			
Proprietors names & qualifications Denominations of lands tle Ballyteige & I pl. & 1/2 & Io Ac.	Denominations of lands	Numbers of Acres by Estimation		Unprofitable land	Leasies and Mortagies interests	Value Anno 1640
	One hundred foure score & ten Ac.				60 : 00	
Richard Whitty	Crossfarnack one pl land	Six score Acres	Arr 007:00 sandy 113:00			10 : 00
of Bally Teige Esq ^r . Irish Papist	Upper Nemistown ½ pl land	Three score Acres			-	20 : 00
	Lower Nemistown ½ pl land	Three score Acres	Arr 059:00 Mead 001:00			20 : 00
(A) (A)	Newtowne ½ pl land	Three score Acres	Arr 060:00			20 : 00
-		A 490 : 00				13:001
	names & qualifications Richard Whitty of Bally Teige Esq ^r .	names & qualificationsof landsqualificationsBallyteige & I pl. & 1/2 & 2 & to Ac.Richard Whitty of Bally Teige Esqr. Irish PapistCrossfarnack one pl land Upper Nemistown 1/2 pl land Lower Nemistown 1/2 pl land Newtowne	Proprietors names & qualificationsDenominations of landsNumbers of Acres by EstimationRichard Whitty of Bally Teige Esqr. Irish PapistBallyteige & 1 o Ac.One hundred foure score & ten Ac.Richard Whitty of Bally Teige Esqr. Irish PapistCrossfarnack one pl land 1 pl landOne hundred foure score & ten Ac.Richard Whitty of Bally Teige Esqr. Irish PapistDenominations of landsOne hundred foure score & ten Ac.Richard Whitty of Bally Teige Esqr. Irish PapistUpper landSix score AcresNemistown 1 pl landThree score AcresNewtowne 1 pl landThree score AcresNewtowne 1 pl landThree score Acres	Proprietors names & qualificationsDenominations of landsNumbers of Acres by EstimationThe quality and quantity of profitable landRichard Whitty of Bally Teige Esqr. Irish PapistBallyteige & t pl. & $\frac{1}{2}$ & t o Ac.One hundred foure score & ten Ac.Arr 188 : oo mead oo2 : oo mead oo2 : ooRichard Whitty of Bally Teige Esqr. Irish PapistCrossfarnack one pl landOne hundred foure score & ten Ac.Arr 007 : oo sandy 113 : ooRichard Whitty of Bally Teige Esqr. Irish PapistUpper hemistown $\frac{1}{2}$ pl landThree score AcresArr 059 : oo Mead oo1 : ooNewtowne $\frac{1}{2}$ pl landThree score AcresArr 059 : oo AcresArr 059 : oo Mead oo1 : oo	Proprietors names & qualificationsDenominations of landsNumbers of Acres by EstimationThe quality and quantity of profitable landUnprofitable landRichard Whitty of Bally Teige Esqr. Irish PapistBallyteige & to Ac.One hundred foure score & ten Ac.Arr mead188 : oo meadUnprofitable landRichard Whitty of Bally Teige Esqr. Irish PapistBallyteige & to Ac.One hundred foure score & ten Ac.Arr mead188 : oo meadOne hundred foure score & Arr AcresRichard Whitty of Bally Teige Esqr. Irish PapistDeper hemistown $\frac{1}{2}$ pl landOne hundred foure score AcresArr Arr oo7 : oo sandy II3 : ooRichard Whitty of Bally Teige Esqr. I pl landDifference AcresArr Acresoo7 : oo sandy II3 : ooNemistown $\frac{1}{2}$ pl landThree score AcresArr MeadooI : oo MeadNewtowne $\frac{1}{2}$ pl landThree score AcresArr MeadooI : ooNewtowne $\frac{1}{2}$ pl landThree score AcresArr MeadooI : oo	Proprietors names & qualificationsDenominations of landsNumbers of Acres by EstimationThe quality and quantity of profitable landUnprofitable landLeasies and Mortagies interestsRichard Whitty of Bally Teige Esqr. Irish PapistBallyteige & t pl. & $\frac{1}{2}$ & t pl. andOne hundred four score & ten Ac.Arr mead188 : 00 mead 002 : 00Image: constant of the score mead 002 : 00Image: constant of the score mead 002 : 00Richard Whitty of Bally Teige Esqr. Irish PapistUpper t pl landSix score AcresArr t 059 : 00 Mead 001 : 00Image: constant of the score Mead 001 : 00Image: constant of the score Mead 001 : 00Image: constant of the score Mead 001 : 00Newtowne $\frac{1}{2}$ pl landThree score AcresArr Mead 001 : 00059 : 00 Mead 001 : 00Image: constant of the score Mead 001 : 00

The said lands were in the yeare 1640 held as the inheritance of Richard Whitty Irish Papist

Balleteige and the rest of the above mentioned lands are on the north east bounded with the lands Grange Ballegrange and the maine Ocean on the southwest with the Harrborrow of Mablen Haven

Coll Jno Devorox Irish Papist	purt ² of Raccardstowne 1/2 pl land	forty Acr.	Arr	40 : 00	05 : 00
Richard Stafford Irish Papist	Part of Raccards- towne 1 pl land	forty Acres	Arr	40	05:00
		Ac 80:00			

Halfe the said Vill of Raccardstowne was in the yeare 1640 held as the Inheritance of Coll John Devorox. The other halfe was the Inheritance of Richard Stafford, both Irish Papsits.

Raccardstowne is bounded on the north east with the lands of Ballehaly and Bastardstowne On the southwest wth the lands of Turnors Ballegrangane and Savis Hill.

> ¹ So in margin. ² So in margin

133

T 2

--- to ...

Proprietors names and qualifications Denomination each parce of land		Number of Ac: by EstimationThe quality and quantity of profitable land		Unprofitable land	Leasies and Mortagies interests	Value Anno 1640	
	Grange I pl. land	Sixscore Acres	Arr mead	119:00 001:00			20 : 00
CT. Courses	Ballecrosse I pl. and $\frac{1}{3}$	Eight score Acres	Arr	160 : 00			16 : 00
Sr Saesar Colclough English	Balleboght one pl. & 20 Acr.	foure score Acres	Arr	080 : 00			06:00
Protestant	Pullentowne	forty Acr.	Arr	040 : 00			03:00
	Castletowne $\frac{1}{2}$ pl. land	Three score Acres	Arr Mead	059 : 00 001 : 00			05:00
		A 460 : 00					50 : 00

KILLMOORE

The said landes were in the years 1640 held as the inheritance of S^r Caesar Colclough Barronet English Protestant Grange is bounded on the north east with the lands and brooke of Sarris Hill and Roches Grangane on the southwest with the lands of Newtowne and Logh or water of Mablen Haven

The rest of the above mentioned lands are bounded on the north east with the Lands Brigdetowne and old Hall and on the south west with the lands of Ballyharty and Logh of Broadwater

	Balleharty 1 pl. & 20 Acr	Seaven score Acres	Arr mead	139:00 001:00	[2]0 : 00
Pattrick Fitz Nicholl Irish Papist	Knocknoran $\frac{1}{2}$ pl land	Threescore Acres	Arr	обо : оо	06 : 00
	Ballebourne	Thirty Acres	Arr	030:00	05:00
	‡ plo land	A 230:00	-		31:00

The said lands were in the yeare 1640 held as the inheritance of Pattrick ffitz Nicholl Irish Papist

Knocknoran and Balleharty are bounded on the northeast with the lands of Pullentowne BalleCrosse & Lavaught. On the southwest with the Lands of Clongaddy and the maine Ocean.

Ballebourne is bounded on the northeast, with ye lands of Grange and Newtowne on ye southwest with the lands of Clongaddy and Turnors Ballegrangane.

KILLMOORE

			THE STORE			
Proprietors names and qualifications	Denominacon of Lands	Number of Acres by estimacon	Profitable land	Unprofitable land	Leasies interests	The value Anno 1640
George Chevers Irish Papist Balleseskin one pl land		Sixscore Acres	Arr 110:00 mead 005:00 moore 005:00			10:00
		A 120:00				

The said lands were in the yeare 1640 held as the inheritance of George Chevers Irish Papist.

The said Balleseskin is bounded on the north east with the lands of Gallagh and Swoghan On the southwest with the lands of Tillabards and Hill.

14

PARISH OF KILMANAN

	Lavaght one pl land	Six Score Acres	Arr mead	119:00 001:00	15:00
Will ^m Browne of Malrankan Irish Papist	Part of Sarris Hill & pl. & 10 A.	One hundred Acres	Arr	100:00	15 : 00
mish rapist	Part of Saris Hill 20 Acres	Twenty Acres	Arr	020:00	03 : 00
		240 : 00			33:00

The said landes were in the yeare 1640 held as the Inderitance of William Browne Irish Papist.

Bounded on the northeast with the lands of Balleosk-Hill & Bastardstowne on the southwest with the landes of Balleharty and a spring of Water issuing from the Broadwater

In this parish is contained one thousand nine hundred and twenty acres	whereof	Arr mead moore sandy	1781 19 07 113	1920	
		Sanuy	1130		

Parish of Kilmanan

THE DESCRIPTION OF ITTS MEETES AND BOUNDES.

The said Parrish lyeth about five miles south west from Wexford and is comonly reputed part of the peere of Kilmanan the meetes whereof begineth at St Brides well upon the land of Baldenstowne, in the Parrish of Kilcovan and thence is divided northward by a streame from the Parish of Malrankan untill it come to Crocks Acre, and from thence a ditch leading betwixt the land of Ballecuppock and the land of Sledagh and thence a ditch wen runneth eastward from the said streame untill it comes to the land of Fardistowne in the Barrony of Forte. Then the said ditch leadeth northward.

Betweene the Land of Sladagh in Kilmanan and the land of Fardestowne in the Parrish of Kildovan untill it cometh to the high way leading to Wexford, from Bargie thence it is bounded with a little ditch leading through the way betwixt the land of Ganestowne and the land of Fardestowne aforesaid untill itt come to a little streame in a moore descending from the Mountaine of Forte, wch streame or brooke is the bound betwixt the land of Gurthenmenock in the parrish of Kildovan and Ganestowne in the parish of Kilmanan untill itt come to Millontowne Slapp, Then by a little ditch goeing westward betweene the aforesaid Mountaine and the land of Ganestowne aforesaid untill it cometh to the streame of the Cuniger of Ganestowne and thence by the said towne untill it cometh to a place called the Mountaine Gate and from thence by a little ditch untill itt cometh

to a streame leading to a place called the crossways And from thence a little pathway leading to the highway over Skeeter Parke wch leadeth from Wexford and in that highway untill itt come to ye land of Dirr, then there is certaine stones untill itt come to a Truffe Pitt, and from thence a sinke leadinge to a great Hoarstone in the Moore betweene the land of Dirr in the Parrish of Colstuffe and Barrony of Sheelemaleere and Kilmanan in the Barrony of Bargy and the sinke leadeth from the said stone unto the Ditch of Roughparke wch is the meare untill itt cometh to a streame that cometh from a place called the Carragh of Dirr, wch is the meare betweene the land of Clearestowne, in the Parish of Kilmanan and the land of Dirre aforesaid, And thence a ditch leadinge thorow the said Curragh untill it cometh to a great ditch betweene the land of Trakestowne in Sheelmalier and the black-Moore in the Parrish of Kilmanan And thence from a ditch in Black-Moore untill it cometh to a ditch leading betweene Knockanard and Talls Parks untill it cometh to the streame of Waddingtowne And soe to certaine Gray Rocks in the end of a great Moore And soe by the west syde of the said Moore untill itt come to the streame of Crosse by the land of Clearestowne, and the Land of Crosse unto the foord of Crosse, and soe by Norrestowne in Kilmanan Parish and the lands of the parrish of Kilcowan, untill it cometh to St Brides well aforesaid.

16

Proprietors names and qualifications	Denomination of each parcell of land	Number of Acres by estimaccon	The quality and quantity of Profitable land	Unprofitable land	Leasies & mortagies interests	Value Anno 1640
	Great Gurthins 1 pl land	Six score Acres	Arr 116:00 mead 003:00 moore 001:00			20 : 00
	Killmennan I pl land	Six score Acres	Arr 113:00 Moore 007:00		-	16 : 00
esper Prendergast Irish Papist	Collesallagh I pl land	Six score Acres	Arr 080:00 Moore 040:00			
	Woodtowne I pl land	Six score Acres	Arr 111:00 Wood 003:00 mead 003:00 moore 003:00			
	Little Gurthens one pl land	Six Score Acres	Arr 118:00 mead 001:00 moore 001:00			
		A 600:00				36:00

KILMANAN

The said lands were in the yeare 1640 held as the Inheritance of Jesper Prendergast Irish Papist.

All the above mentioned lands are bounded on the north east wth the lands of Newcastle Hoarestowne and the Mountaine of Forte on the south west wth the lands of Poulmannagh and Heavenstowne and Dirr.

Richard Whitty Irish Papist	Glanbolge 1/2 pl land	Three score Acres	Arr mead Shrubb	56:00 01:00 03:00	04:00:0
--------------------------------	--------------------------	----------------------	-----------------------	-------------------------	---------

The said lands were in the yeare 1640 held as the Inheritance of Richard Whitty the younger Irish Papist

All the said Glanbolge is bounded on the North east with the lands of Havenstowne & Poulmannagh On the south west with the landes of Norrestowne and Clearestowne

John Devorox Irish Papist	Sledagh two pl lands	Two hundred & forty Acr	Arr mead moore	235:00 003:00 002:00		12:00
	and the second	A 240:00	1000			parters, das

The said lands were in the yeare 1640 held as the inheritance of John Devorox of Dipch Irish Papist.

Sledagh is bounded on the north east with the lands of Gurthemmock and great Gardens on the southwest with the lands Ballycuppock and Newcastle.

Proprietors names	Denomination of lands	Numb ^r of Ac. by estimaccon		table nd	unprofitable land	Leasies and Mortagies Interests	Value Anno 1640
	Clearestowne 4 pl lands	foure hundred foure score Acr.	Arr mead moore	399 : 00 001 : 00 080 : 00			24 : 00
ohn Devorox Irish Papist	Blackmoore	One hundred Acres Six score & one acres	Arr moore Arr mead shrub moore	092:00 008:00 115:00 001:00 002:00 003:00			05 : 00 07 : 00
	Polmannagh one pl land	Six score Acres	Arr moore	119:00 001:00			05 : 00
		A 821:00					41:00

KILMANAN

The said lands were in the yeare 1640 held as the Inheritance of John Devorox Irish Papist.

Bounded on the North East with the lands of Dirr and Bridewell on the south west with the lands of Collcally Gragskurr & Balleconnick

Richard Jennings Engle Protestant	Ganestowne I pl. L. & 15 Ac.	One hundred & thirty five Ac.	Arr 120:00 Moore 015:00	Mortgaged to Jo: Whitty for 150li 20th part there- of beeing yet due to ye heires of Jennings.	10 : OC
		A 135:00		or jennings.	

The said lands were in the yeare 1640 held as the inheritance of Richard Jennings English Protestant

The said lands is bounded on the northeast with the lands of Sledagh and Mountaine of Forte On the south west with New Castle and Kilmanan

Castle	Astle Richard Jenning Engl Protest.	Newcastle one pl and 10 Acres	One hundred & thirty Acres	Arr 115:00 mead 003:00 Shrubb 003:00 Moore 000:00	627 C.	16:00
	No. of Cold Street, St		A 130:00	moore boy. oo		

The said lands were in the yeare 1640 held as the Inheritance of Richard Jennings English Protestant.

Newcastle is bounded on the North east wth ye lands of Ganestowne and Sledagh On the south west wth the lands of Johnstowne and Woodtowne

In this parrish is contained one thousand seaven hundred forty & slx acres. Meadow 0016

Whereoff

Arable Moore wood Shrubbs

Parish of Balleconnick

THE DESCRIPTION OF ITTS MEETES AND BOUNDES.

The said Parrish lyeth about five Miles from Wexford south west and is comonly reputed part of ye peere of Kilmanan the meetes and bounds wherof takes their beginning from a ditch leading from Blackmore in ye parish of Kilmanan, untill itt cometh to ye streame of Aghnegan, in the Barrony of Sheelemalier wch is the meare untill itt cometh to Waddingstowne in the now parish of Balle-And thence a ditch wth some water connick continually runing thorow itt, wch is ye meare betweene Waddingtowne and Aghnegan, and between the said Waddingtowne and Balliconnick parish and Harperstowne in Kilkeban Peere wch ditch leadeth to Little Curragh, and soe to a sinke of water in a little moore between Little Newtowne in the Peere of Kilkevan and Waddingtowne in the parrish of Balliconnick which sinke leadeth betweene Rochestowne and Waddingtowne and from thence a little ditch that leadeth betweene the land of Mooretowne in the peere of Kilkevan and the said Waddingtowne and soe betweene the land of Philpenstowne in the parrish of Balleconnick and Colboy in the Peere of Duncormock and from thence a sinke yt devideth betweene the said Colboy & Edwardstowne in the Parrish of Balleconnick and thence a ditch leading through a Moore betwixt Levetstowne and Duncormocke Peere, and Edwardstowne aforesaid, and soe bounded wth the said ditch untill itt cometh to the land of Skarr in ye parish of Duncormock and from that Ditch another small ditch leadeth betweene the land of Skarr aforesaid and Edwardstowne in the Parrish of Balleconnick Parish, untill itt come to the streame of St Tannans, wch is the bound betweene the Peere of Duncormock and the parrish of Balleconnick untill itt cometh to a place called Cartford, and thence below yt foord a ditch wch is the Meare betweene the land of Collycally in the parish of Kilcowan, and the land of Crosse in the parrish of Balleconnick, wch leadeth between both lands untill itt cometh to the streame of Crosse, and soe beateth to the Northward betweene the lands of Clearestowne, and the lands of Crosse in Balliconnick in the parish of Balliconnick untill itt cometh to the lands of Black Moore aforesaid.

	and see	-						
	Proprietors names and qualifications	Denomination of each parcell of land	Number of Acres by estimation	quar	uality & atity of tle land	The unprofitable land	Leasies and Mortagies interests	The Value Anno 1640
Castle		Balleconnick 2 pl. lands	Two hundred & forty Acr.	Arr Mead Moore	237:00 001:00 002:00			24 : 00
		Cross two pl. lands	Two hundred & forty Acr.	Arr mead moore	237 : 00 001 : 00 002 : 00			18:00
	Robert Busher Irish Papist	St Tannans 1 pl. land	One hundred & twenty Acr.	Arr mead moore	118:00 001:00 001:00			12:00
		Edwardstowne 2 pl. land	Two hundred & forty Acres	Arr mead moore	234 : 00 001 : 00 005 : 00		Mortgaged to Richard Jennings	15 ; 00
		Philpenstowne ³ / ₄ pl. & 10 Acr.	One hundred Acres	Arr moore	099 : 00 001 : 00		English Protestant.	
		TO ACT.	A 940 : 00			-		69 : 00
		TO ACL.	A 940 : 00			-		

BALLECONICK

The said lands were in the years 1640 held as the Inheritance of Robert Busher Irish Papist.

Balleconnick and the rest of the above mentioned lands are bounded on the north east with the lands of Aghnegan and Norrestowne on the south east with the lands of Skarr and Levettstowne

19

PARISH OF KILKEVAN

Will ^m Hoare Irish Papist	Waddingtowne I pl land	One hundred & twenty acr.	115:00 005:00	10:00
		A 120:00		

The said lands were in the yeare 1640 held as the Inheritance of Will^m Hoare Irish Papist.

Waddingtowne is bounded on the northeast with the lands of Harperstowne and Black Moore, on the southwest with the lands of Balliconnick & Mooretowne.

This Parrish containeth one thousand & sixty Acres whereof is Arrable 1040 Meadow 0004 Moore 0016

Parish of Kilkevan

THE DESCRIPTION OF ITTS MEETES AND BOUNDES.

The said Parish lyeth eight miles from Wexford the boundes whereof begineth at a small brooke westward from the said parish and falling into a river comonly called the Pill opposite to the towne or Corporation of Clomyne in the barrony of Shilbirne and by the said Pill leading northward betweene the land of Rosgarland in Sheelemaleir and Colbrook in the said Parrish till itt cometh to the Pullin leading southward from the said pill betweene the land of Ballyingly in Sheelmalier and Cole Brooke aforesaid, till it come to the brigde or Tougher of Colebrooke, And from thence by a ditch leading northward betweene the Land of the tree of Kilkevan and Collegrenan in Sheelemalier till the same come to a spring or issue of water leading westward betwixt the lands of Kilderry and Collegrenan aforesaid till the same come to a ditch leading northward betweene the lands of Ballyingly aforesaid and Killderry aforesaid, till itt come to a foord comonly called Aghneare, And from thence by a high way leading southward betweene the lands of Ballymitty in Sheelmalier and Kilderry aforesaid till itt cometh to the Crosse of Kilderry aforesaid, From thence by another highway leading eastward betweene the lands of Hilltowne in Sheemaleer and Kilderry aforesaid till itt cometh to a ditch leading eastward from the said high way betweene the lands of Hilltowne aforesaid and Harristowne in the said parrish till itt come to a spring of Water leading southward betweene the lands of Knockbeine in the parish of Ambrosetowne and Harristowne in the said parish of Kilkevan till itt come to a place

comonly called the Wash from thence by a brooke leading southward betweene the lands of Maxbooly and Quincherry in ye said Parish of Kilkevan, till itt come to a ditch leading southward betwixt the lands of Gublistowne and Ballyfrory, and the land of Busherstowne, Grange and Coleshill southward along to the head of Moore from thence by a ditch leading betweene the land of Coleshill aforesaid southward, and the lands of Ballyaghtin in the said parish of Kilkevan northward, w^{e h} ends in a valley betweene the said lands of Coleshill & Ballyaghtin, w^{eh} extends to a ditch leading from thence betweene the Lands of Ballyaghtin aforesaid eastward & Deanes castle westward.

22 Which ends in a Moore or Turbarry between the lands of Ballyaghtin aforesaid in the parrish of Kilkevan and Gratestowne in the Parrish of Bannooe, and from thence by a lake to the high way wch high way leadeth from thence westward betweene the land of the Mill of Kilkevan and the Land of Gratestowne, leading to a cross highway from thence by another highway leading westward betweene the land of Cheistowne and Grantestowne, till itt come to Joan Hayes Acre from thence by a ditch leading west ward, betweene the lands of Cheistowne and Gratestowne till itt come to the greate moore from thence by an issue or spring of water, deviding betweene the lands of Barristowne and Maudlinstowne leading westward till itt dischargeth itt selfe into a river comonly called the Pill and there itt ends.

		APPENDER & LTT				
Proprietors names and qualifications	Denomination of each parcell of land	Numb [‡] of Acres by estimation	quant	ality and tity of ble land	Unprofitable land	The value Anno 1640
Marcus Synnott Irish Papist	Maudlintowne one pl land	One hundred & twenty Acres A 120 : 00	Arr Pasture	100:00 020:00		10:00

KILKEVAN

The said landes were in the yeare 1640 held as the Inheritance of Marcus Synnott Irish Papist.

The said Maudlintowne is bounded on the north east wth Sheistowne and Burristowne On the southwest with the River of Pill and land of Colebrooke.

139

Robert Hay Irish Papist	Sheistowne one pl land	One hundred & twenty acr.	Arr pasture	110:00 010:00	10:00
		A 120:00			Party of the local division of the local div

The said lands were in the yeare 1640 held as the Inheritance of Robert Hay Irish Papist late of the Hill Castle in the Barrony of Foorth

Sheistowne is bounded on the north east wth the Mill of Kilkevan and lands of Colebrooke, on the south west wth the lands of Grantestowne and Maudlintowne.

KILKEVAN

Profitable Proprietors Denomination Number of Unprofitable The Value names and of Acres by land land Anno qualifications lands estimacon 1640 Edward FitzHarris Whitties Hill Three score Arr 60:00 03:00 1 pl land Acres Barronet Irish Papist A 60 - 00

The said landes were in the yeare 1640 held as the inheritance of S* Edward Fitz-Harris Irish Papist. Whitties hill is bounded on the north east with Kilkevan lands on the south west with the lands of Ballyaghtin and Grantestowne

	Kilkevan r pl land	One hundred & twenty Ac.	Arr Moore Shrub	108 : 00 004 : 00 008 : 00	15:00
	Harristowne I pl. land & $\frac{1}{2}$	One hundred & foure score Ac.	Ara	180:00	15:00
	Quinehery 1 pl land	One hundred & twenty Acr.	Arr	120:00	10:00
	Grage I pl land	One hundred & twenty Acr.	Arr	120:00	07:00
	Ballyaghtin I pl land & $\frac{1}{2}$	One hundred & foure score Ac.	Arr Pasture	120:00 060:00	10 ; 00
Thomas ffitzHarris Irish Papist	Colebrooke I pl. land	One hundred & twenty Acr.	Arr Pasture	115:00 005:00	10:00
	Busherstowne I pl land & 20 Acr.	One hundred & forty Acr.	Arr Past.	100 : 00 040 : 00	10:00
	Tree of Kilkevan 1/2 pl land	Three score Acres	Arr Past.	040:00 020:00	05:00
	Mill of Kilkevan $\frac{1}{2}$ pl land	Three score Acres	Arr Past	040:00 020:00	05:00
	Kilderry $\frac{1}{2}$ pl land	Three score Acres	Arr	060:00	05:00
		A 1160:00	1		and the second second

0004

This parish containeth in all one thousand four hundred Acres

Pasture Moore

Shrub.

in all 1400 Acres 0175 (0008

140

24

The aforesaid mentioned lands of Kilkevan Harristowne &c were in the yeare 1640 held as the inheritance of Thomas Fittz Harriss Irish' Papist.

The said lands were bounded on the north east with the lands of Knockbeine and Hilltowne. On the southwest by the River of Pill and lands of Ballygowyn

Parish of Ambrostowne

THE DESCRIPTION OF ITS MEETES AND BOUNDS.

The said parrish lyeth eight miles from Wexford and takes itt beginning at ye foord comonly called the foord of Ragass from thence by a brooke leading westward deviding the lands of Fanestowne in the parish of Duncormock southward And the land of Ambrostowne aforesaid Northward till itt come to a ditch leading from that brooke southward betweene the lands of Fainestowne and Gublistowne along till itt comes to the land called Busherstowne in the Parish of Kilkevan, from thence by a ditch leading eastward to the said brooke under the Rath of Goblistowne from thence by the said brooke leading Northward deviding betweene the lands of Maxbooly and Quinchery allong till itt cometh to a place called the Wash, from thence by a small issue or spring leading northward betweene the lands of Harristowne in the Parish of Kilkevan westward and the lands of Knockbeine eastward till itt come to the land of Balleknock in Sheelemalier from thence by a highway leading eastward deviding betwixt the lands of Knockbein and Ballyknock aforesaid till it enter into the foord of Tullakena from thence by a brooke leading northward betwixt the lands

of Tullakena and the lands of Ballyknock till itt come to the land of Aghermon, till itt cometh to a place called the headweare, from thence by a ditch leading eastward betweene the lands of Agherman aforesaid & Tulkena till itt enter into a greate Moore or Turbarry comonly called the Moore of Tullakena and through that More directly till itt come to the parrish of Rochtowne 25

in the Parish of Ballynegallagh Meareing with the Moore from thence southward by the syde of that Moore untill itt come to the land of Little Mooretowne from thence by an issue or spring leading eastward between the land of Rochtowne and Little Moortowne till itt come to a brooke mearinge with the Comon Knock, leading from thence southward betweene the Lande of Wood Graige and Skurrlocks Bush till itt come to a ditch leading out of that brooke eastwards towards the towne of Skurrlocks Bush, from thence itt leadeth westward till itt entereth into the aforesaid brooke, which brooke leadeth southward, betweene the land of Bellyrowe and Ambrostowne till itt entereth into the said foord of Ragass and there itt ends

	AMBROSETO	WNE			_
Denomination of each parcell of land	Number of Acres by estimation	quan	tity of	Unprofitable land	Value Anno 1640
Maxbooly one pl. land	One hundred & Twenty ac	Arr Past	100:00 020:00		05 : 00
	of each parcell of land Maxbooly	Denomination of each parcell of land Number of Acres by estimation Maxbooly One hundred &	of each parcell of land by estimation quan profita Maxbooly one pl. land One hundred & Twenty ac Arr Past	Denomination of each parcell of landNumber of Acres by estimationThe quality & quantity of profitable landMaxbooly one pl. landOne hundred & Twenty acArr Past100 : 00 Past	Denomination of each parcell of landNumber of Acres by estimationThe quality & quantity of profitable landUnprofitable landMaxbooly one pl. landOne hundred & Twenty acArr Past100:00 Past00 00

The said lands were held in the yeare 1640 as the Inheritance of James Furlong Irish Papist Maxbooly is bounded on the North east wth the lands of Hilsirath and Knockbein. On the south west wth the lands

of Gublinstowne and Quincherry

Nicholas Devorox	Knockbeine	One hundred	Arr	80:00	07:00
Irish Papist	I pl land	& twenty ac	Past	40:00	
mish rapist	Hollman Hill 1 pl.	forty acres	Arra	40:00	03 : 00

AMBROSTOWNE

The said lands were in the yeare 1640 held as the Inheritance of Nicholas Devorox Irish Papist.

Knockbein is bounded on the North East with west Graige and on the southwest with Maxbooly and Harristowne Holman Hill is bounded on the north east with the land of Wood graige On the south west with Ambrostowne and HalsiRath

	Proprietors names & qualifications	Denomination of lands	Number of Acr by estimacon		itable nds	Unprofitable lands	Value Anno 1640
Castle	Walter Nevill Irish Papist	Tullakena I pll & 1/2	One hundred & foure score A	Arr Moore Shrub.	120 : 00 058 : 00 002 : 00		10:00
			Ac 180:00	Colored an dole			

The said lands were in the yeare 1640 held as the inheritance of Walter Nevill Irish Papist. Tullakena is bounded on the north east with the lands of Aghermon and Mooretowne On the south west with the

lands of Knockbein and Ballyknock

Francis Kenay	Mooretowne	One hundred	Arr	100 : 00	06 : 00
Irish Protestant	I pl land	& twenty Acr	Past	020 : 00	
		A 120:00			Internet in

The said landes were in the yeare 1640 held as the inheritance of Francis Kenay Irish Protestant Mooretowne is bounded on the northeast with a great moore Tullakena and the lands of Little Moortowne on the south west with the lands of Graige and Tullakena.

Walter Hoare Irish Papist	Little Moore towne ½ pl.L.	Three score Acres	Arr Moore Past.	030:00 015:00 015:00	03 : 00
		Ac 60:00	A dot.	019.00	and the second

The said landes were in the yeare 1640 held as the inheritance of Walter Hoare Irish Papist.

Little Mooretowne is bounded with the northeast with the landes of Hightowne and Rochtowne, On the southwest with the lands of Moortowne and Coolboy AMDDOGMOUNE

	AMDIOSIOWAL						
Proprietors names and qualification	Denomination of lands	Number of Acres by estimacon	Profitable lands		Unprofitable lands	Value Anno 1640	
William Hoare Irish Papist	Welshgraige	Three score Acres	Arr	060 : 00		04 : 00	
		Ac 60:00					

The said lands were in the years 1640 held as the inheritance of Will^m Hoare Irish Papist. Welshgraige is bounded on the north east with the landes of Scurlocks bush and on the south west with ye lands Woodgraige and Halsirath

Nich Devorox Irish Papist	Woodgraige I pl land	One hundred & twenty Acres	Arr	120:00	07:00
		A 120:00	-	- 14	and the second

The said lands were in the yeare 1640 held as the inheritance of Nicholas Devorox late of the same Irish Papist. Woodgraige is bounded on the north east wth the lands of Scurlocksbush and Welshgraige on the south west with Harristowne and Halsirath

26

PARISH OF BALLINEGALLA

S ^r Edward Fitz Harris Irish Papist	Ambrostowne Halsirath & Gublistowne in all 3 plL	Three hundred & three score Acres	Arr Moore	300 : 00 060 : 00	09 : 00
	4	A 360 : 00	-		
Ambrostowne	s were in the yeare 16. Halsirath and Gubliste thwest with Fainstown	wne are bounded on y e & Busherstowne	ye north eas		
This parrish o	ontaineth in all one tho	Arrable usand) Moore	950 133 i	n all : 1180 Ac.	

Parish of Ballinegalla

THE DESCRIPTION OF ITTS MEETES AND BOUNDES

The said parrish lyeth about seaven miles from Wexford The Meetes and bounds whereof take there beginning at a ditch comonly called the Black Ditch entring upon the great moore or Turbary of Tullakenae betweene the landes of Rochstowne and Little Mooretowne from thence by the syde of the said Moore next unto the towne of Rochtowne Leading Northward to the Northend of the said moore untill itt come to a small sinke leading Northward from the said Moore till it enter into the ffoord comonly called the ffoord of Askistowne from thence by a sinke or valley leading northward betweene the lands of Colerahin and Colecoll in Sheelmalier and Ballynegallagh in the Parrish of ye same, till itt come to the Tougher or Caose comonly called the Tougher or Caose of Ballinegallagh, And from the North end of the said Tougher by a low ditch and short butte leading southward betweene the lands of Ballasknock in Sheelmalier and Balligallagh till itt enter into a brooke betweene the lands of

Newtowne and Ballas-knock, Leading eastward betweene the said lands by a sinke or issue of water leading southward betweene the land; of Aghffadd in Sheelmalier and the lands of Newtowne till itt cometh to a ffoord comonly called the Blackfoord of Harperstowne from thence by a brooke leading eastward betwixt the lands of Harvistowne and Harperstowne, till itt come to a sinke or Bottome betweene the lands of Youngstowne and Harperstowne, leading southward till itt come to a ditch betweene the lands of Waddingstowne in the parrish of Balliconnick and Harperstowne aforesaid, leading westward till itt cometh to a place called the lake betweene Waddinstowne and Rochstowne, And from thence to a spring or issue of water leading southward betweene the lands of Rochstowne and Waddingstowne aforesaid till itt come to a black ditch aforementioned betweene the lands of Little Moore and Rochstowne, leading westward till itt end in the said above mentioned ditch

Proprietors Names and qualifications	Denominacon of each parcell of land	Number of Acres by estimacon	quar	uality & ntity of ble land	Unprofitable land	Value Anno 1640.
William Hoare Esq ^r Irish Papist	Harperstowne & Johnockstowne one pl land	One hundred and twenty Acres	Arr Mead Shrub. Pastu	085:00 005:00 020:00 010:00		20 : 00
		120 - 00 -	1 4004	010.00		

BALLINEGALLA

The said lands were in the years 1640 held as the inheritnace of Will^m Hoare Irish Papist.

Harperstowne and Johnnockstowne aforesaid are bounded on the North east with the lands of Youngstowne and Aghfadd. On the southwest wth the lands of Taghmon and Aghermon.

143

28

William Sutton Irish Papist		One hundred & twenty Acr	Arr Past	100:00 020:00	06 : 00
		A 120:00			
The said lands w	vere in the yeare 164	o held as the inheritan	ice of Willm	Sutton Irish Papist.	the couthwest with
The said lands w Newtowne is bou lands of Waddingsto	unded on the north	east wth the lands of	ice of Willm Harpersto	Sutton Irish Papist. wne and Aghfadd On	the southwest wth
Newtowne is bou	unded on the north	east wth the lands of	Arr Mead	Sutton Irish Papist, wne and Aghfadd On 200:00	the southwest wth

One hundred and

A 360 - 00

twenty acr

The said lands were in the yeare 1640 held as the inheritance of Nicholas Loftus English Protestant held by [? him] from the Crowne.

Arr

mead

past

100:00

002:00

018:00

all обоо Ас

05:00

30

Rochstowne and Ballingallagh are bounded on the north east with the lands of Newtowne and Tamon. On the southwest with the lands of Mooretowne and Aghermon

This Parrish containeth in all six hundred	Arrable Meadow	485	
Acres	Pasture	085	in
2000.00	Shrubb	020	

Ballinegallagh

I pl land

Parish of Duncormock

THE DESCRIPTION OF ITTS MEETES AND BOUNDS

The said parrish lyeth about eight miles distant from the Castle of Wexford and takes itts begining at Colfore hole upon the brooke of Kilkeuan to the south side of Rathangane, from thence directly halfeway the Redd Moore in the parish of Ballimagir to the Ditch of a moore comonly called McCally & followeth the same ditch to the pill betweene the land of Rathangan and Gibbeerpattrick westerly and same pill to the saltmill southward to the Black stone and soe to the water of Mablen Haven westward untill itt cometh to a brooke comonly called Arnockstreame to the Great Meadow, from thence northward to a valley betwixt the Hill of Ballary and the lands of Logh in the Parrish of Bannoo atwart the highway leading from Duncormock to the fferry of Clomyne and in a valley betwixt the lands of Ballyfrory in the parrish of Bannoo Northward and ffainestowne untill itt come to a ditch leading eastward mearing betwixt the said ffainstowne and Gubblistowne in the parrish of Ambrostowne along to the streame of Ambrostowne from thence along the said streame southeast to the floord of Ragas from thence by another streame leading northward betwixt the lands of Belgrowe and Ambrosetowne itt come to a bottome called the lake of Leystone till itt come to a ditch leading out of the said brooke from thence by a ditch leading southward along eastward betweene the land of Woodgraige and to Colfers Hall and there itt ends.

Scurlocksbush, from thence by a ditch wheeling westward from the said towne of Scurlocksbush till itt enter into the said brooke neare the towne of Woodgraige, from thence by the said brooke leading northward between the lands of Coolboy and Mooretowne, untill itt come to a ditch leading northward betweene the lands of Little Mooretowne and Hightowne untill itt come to the lands of Waddingstowne in the parrish of Balleconnick, from thence by a ditch leading eastward untill itt come to the land of Phillpenstowne, from thence by a bottome leading southward betweene Coolboy and Edwardstowne, and soe along the same valley southward to a highway and floord leading from Skarr to Tullakena, from thence by a ditch leading northward betweene the land of Skarr and Edwardstowne to the headweare of Skarrmill from thence by a brooke leading southward till itt come to Cartsfoord, from thence the highway westerly to a ditch that goeth southward, betweene the lands of Knockstowne and the lands of Rushesstowne untill itt come to a valley leading southward betweene the lands of Robbinstowne and the lands of Muchtowne in the parrish of Kilcowan, untill

Proprietors names and qualifications	Denomination of each parcell of land	Number of Acres by estimacon	by quality of		Unprofitable land	Value Anno 1640.
Gilberpattrick one pl. land	One hundred & twenty Acr:	Arr Mead Past.	109 : 00 005 : 00 006 : 00		20 : 00	
	Gibberwill one pl. la & 1/4	One hundred & fifty Acr.	Arr mead	149:00 001:00	77	20:00
licho Devorox Esq ^r	Neighery one pl. land	One hundred & twenty Acr.	Arr	120:00		12 : 00
Irish Papist	Redmonds Land Tenn Acres	Tenn Acres	Arr	010:00		02 : 00
	ffainstowne ½ pl.L. 20 Acr.	Fourscore Acres	Arr Past	074:00 006:00		10:00
	Part of Dor- cormock 40 Ac	fforty Acres	Arr	040:00		04 : 00
		Ac 520 - 00 -				

DUNCORMOCK

The said lands were in the yeare 1640 held as the inheritance of Coll Devourox Irish Papist

Gibberpatatrick, Gibberwill and Neghery are bounded on the North east with the lands of Graigsallagh and the Redd moore on the southwest with the lands of Salt mill and Duncormock, Redmonds land is bounded on the north east with the lands of Salt mill and Duncormock, On the south west with the lands of Leckan and the Cunniborough of Balliteige. Fainstowne is bounded on the northeast with the lands of Ambrostowne & Busherstown On the southwest wth the lands of Johnstowne and Ballifrory.

			DUNCORMOCK	1		 32
Castle	Nicholas Bryan Irish Papist	Skarr one pl land & a halfe	One hundred and fourscore Acres A 180 : 00	Arr mead wood	173:00 003:00 004:00	40 : 00

The said lands were in the yeare 1640 held as the Inheritance of Nicholas Bryan Irish Papist Skkarr is bounded on the north east with the lands of Coolcale and Edwardstowne. On the southwest with the lands of Knocktowne and Graigsallagh

Proprietors names and qualifications	Denomination of each parcell of land	Number of Acres by estimacon	and qu	quality antity of ble land	Unprofitable land	Value Anno 1640.
	Hill one pl. L & ‡ pt.	One hundred & fifty Acr.	Arr Mead Past Wood	140:00 002:00 006:00 002:00		40 : 00
	Part of Dun Cormock forty Acres	Forty Acres	Arr	040:00		04:00
Nicholas Meyler Irish Papist	Robbinstowne I pl.L & 3 pt	One hundred & three score Acres	Arr mead moore	145:00 005:00 010:00		20:00

-	Rathangan Two pl. L.	Twoo hundred & forty Acr:	Arr mead Past	215:00 005:00 020:00	[£] 22:00
	Coolboy one pl: land	One hundred & twenty Acr.	Arr: moore past.	090:00 010:00 020:00	15:00
	Part of Scurlocksbush 1/8 pl. land	Twentye Acres	Arr	020 : 00	01 : 00
		A 730 - 00 -		1, 0, 0, 0	

The said lands were held as the inheritance of Nicholas Meyler Irish Papist in the yeare 1640

The lands of Hill and Duncormock are bounded on the north east with the lands of Gibberwill Bealgrowe on the southwest with Redmonds lands, And the land of Johnstowne and Robbinstowne is bounded on the north east wth the lands of Muchstowne and Russellstowne. On the southwest with Rathangane and Graigsallagh, Rathangan is bounded on the north east wth Pembrockstowne and Robbinstowne on the southwest with Gilbeerpatrick and Haslowe.

DUNCORMOCK

33

Coolboy is bounded on the northeast with Edwardtowne and Hightowne on the southwest wth Levettstowne and Mooretowne

Scurlocksbush is bounded on the northeast wth the lands of Skarr and Levetstowne On the southwest wth Rochstowne and Woodgraige

Proprietors names and qualifications	Denomination of each parcell of land	Numbers of Accres by estimaccon		itable nd	Unprofitable land	Value Anno 1640
	Part of Duncormock 춫 pl land	Fourscore & Tenn Acres	Arr	090 : 00		09 : 00
ohn Cheevers	Scurlockstown g pl land	Twenty Acr.	Arr Moore past	014:00 001:00 005:00		01 : 10
Esq ^r Irish Papist	Halsloue ३ pl land	Fourscore & tenn Acres	Arr mead past	082:00 002:00 006:00		04 : 00
	Leackanee 1 pl land & 20 Acres	One hundred & tenn Acres	Arr Mead past	106 : 00 001 : 00 003 : 00		20:00
		A 310 - 00		-		

The said lands were in the yeare 1640 held as the inheritance of John Cheevers Irish Papist

The lands of Duncormock and Scurlocksbush are bounded as before mentioned Halsloue is bounded on the north east wth the lands of Rathangane and Graigsallagh on the south west wth the lands of Gibberpatrick and Negherry. Leackane is bounded on the north east wth the lands of Rath and Redmonstowne

Tho Callen	Moyety of Graigsallagh ‡ pl land	Thirty Acres	Arr mead past	025:00 001:00 004:00	00 : 00
Irish Papist	Moyety of Johns- towne I pl land & twenty Acres	One hundred & forty Acres	Arr moore Past	131:00 006:00 003:00	25 : 00
		A 170 - 00 -			

DUNCORMOCK

The said lands were in the yeare 1640 held as the inheritance of Thomas Cullin Irish Papist Johnstowne is bounded on the North east with the lands of Duncormock and ffainstowne On the southwest with the lands of Rath and Collcoll Scurlocksbush is bounded as aforesaid

Proprietors names and qualifications	Denominations of each parcell of land	Number of Acres by estimation	quan	ality and atity of table land	Unprofitable land	Value Anno 1640
Tho: Roch	Part of Scurlocksbush $\frac{1}{2}$ pl. land	Three score Acres	Arr Moor past	047 : 00 003 : 00 010 : 00		04 : 10
Irish Papist	Rochstowne r pl land	One hundred & twenty Acr.	Arr Moore Mead Past	108:00 004:00 002:00 006:00	1.4	09 : 00
		A 180-00	1 450	000.00	125	

The said lands were in the yeare 1640 held as the Inheritance of Thomas Roch Irish Papist. Rochstowne is bounded on the north east with the lands of Graigsallagh and Scurlocksbush. On the Southwest with the lands of Bealgrowe and Ambrostowne Scurlocksbush is bounded as before mentioned

Philipp Hoare Irish Papist	Moyety of Graigsallagh ‡ pl land	Thirty Acres	Arr mead past	025:00 001:00 004:00	00 : 10
		A 30:00	-		

The said lands were in the yeare 1640 held as the inheritance of Phillipp Hoare Irish Papist Graigsallagh is bounded as is expressed in the last foregoing page.

DUNCORMOCK	
------------	--

					and the second s	
Proprietors names and qualifications	Denomination of lands	Number of Acres by estimacon	quan	ality and tity of ble land	Unprofitable land	Value Anno 1640
Nich. Whitty Irish Papist	Bealgrowe two pl lands	Two hundred & forty Acres	Arr Moore Mead Past	225:00 004:00 003:00 008:00		32:00
	10-00	A 240:00				

Bealgrowe was in the yeare 1640 held as the inheritance of Nicholas Whitty Irish Papist Beallgrowe is bounded on the Northwest wth the lands of Rochstowne and Neghery. On the southwest with the lands of Duncormock and Ambrostowne

Nicho Synnot	Rathe halfe	Three score	Arr	54:00	
Irish Papist	pl land	Acres	past	06:00	16:00
		A 60:00			Contraction of the

The said lands were in the years 1640 held as the inheritance of Nicholas Synnot Irish Papist.

Rath is bounded on the northeast with the land of Duncormock and Redmondsland. On the southwest with the lands of Johnstowne and Logh.

34

John Barry Irish Papist	Part of Johnstowne 1 pl land	Forty Acres	Arr past	38:00 02:00	07:00
	seaven Acres	seaven Acr	Arr	07:00	00 : 10
		A 47:00	-		

The said lands were in the yeare 1640 held as the inheritance of John Barry Irish Papist Johnstowne is bounded as in the foregoing page and seaven Acres bounded.

		DUNCORM	OCK		36
Proprietors - names and qualifications	Denomination of lands	Number of Acres by estimacon	The Profitable Land	The unprofitable land	Value Anno 1640
Nicho Devorox Irish Papist	Leavetestown One pl land	One hundred & twenty Acres	Arr 95:00 Moore 08:00 mead 001:00 pasture 016:00		10:00
		A 120:00			

The said Landes were in the yeare 1640 held as the inheritance of Nicholas Devorox Irish Papist. Levetstowne is bounded on the north east wth the lands of Edwardstowne and Coolboy. On the south west wth Scurlocksbush and Littell Mooretowne

William Hoare	Hightowne	Fourscore	Arr	75:00	00 : 00
Irish Papist	I pl L & 20 Ac.	Acres	Mead	05:00	
	1	A 80-00			

The said lands were in the years 1640 held as the inheritance of William Hoare Irish Papist. Hightowne is bounded on the North east with the lands of Phillpenstowne and Waddingstowne On the south west with Cool boy & Little Mooretowne

John Patrick Irish Papist	Knocktown One pl land	One hundred & twenty acr.	Arr mead Past	116:00 001:00 003:00	09:00
		A 120-00	Iast	005.00	

Knocktowne was in the yeare 1640 held as the inheritance of John Patrick Irish Papist. Knocktowne is bounded on the north east with the lands of Scarr and Russellstowne. On the south west with Robbinstowne and Graigsallagh

Arthur Cheevers	pte of Johns '	One hundred	Arr	95:00	17:00
Irish Papist	towne ³ / ₄ & 10 Ac.	Acres	Past	05:00	
		A 100:00			1 1

The said lands were in the yeare 1640 held as the inheritance of Arthur Cheevers Irish Papist. The said Johnstowne is bounded as before mentioned in the said parrish.

The said parrish containeth in all Two thousand eight hundred four score and seaven acres	Arrable Pasture Mead Moore Wood	2658 0139 0038 0046 0006	in all 2887	
---	---	--------------------------------------	-------------	--

1So in text.

Parish of Ballimagire

THE DESCRIPTION OF ITTS MEETES AND BOUNDS.

the Castle of Wexford And is comonly reputed part of the peere of Dun-Cormock the bounds whereof beginneth at a hole comonly called Colfers Hole betweene the lands of Ballymagir and Rathangan in the Parish of Duncormock, from thence by a ditch leading westward betweene the lands of Ballimagir and Rathangan aforesaid till itt come to the highway leading from Wexford to Ballimagir and along that highway to a valley called Garragh leading North [] betweene the said lands from thence to a ditch leading westward to the South from thence by the said water till itt come to syde of Rathangane from thence directly halfe way the Redd Moore in the said Parrish of Balli- leading Northward till comes to Colfers Hole and magir to ye ditch of a field comonly called McCalley there itt ends. and following the same to a pill betwixt the land

The said parrish lyeth about nine miles from of Rathangan and Gibberpattrick westerly and the same pill to the salt mill southward and to the Blackstone betwixt the lands of Duncormock and Ballimagir and soe into the water of Mable Haven, leading eastward from thence by the said water of Mablen Haven water leading eastward till itt come to the point of Tan from thence by the said water eastward till itt come to Bagans hole And from thence by the said water easterly till itt come to Ringsnoock from thence by the water leading northward till itt come to Fitz-Nicholls Docke Nevills Docke, from thence by the said water

BALLIMAGIR PARISH

	Proprietors names and qualifications	Denomination of lands	Number of Acr: by estimation		profitable and	The unprofitable land	Value Anno 1640
A faire castle and large	Nicho Devorox	Killags one pl land	One hundred & twenty Acr.	Arr Moore Past	080 : 00 030 : 00 010 : 00		30 : 00
bawne w th severall Houses of Office	Esq. Irish Papist	Ballimagir Two pl. lands	Two hundred & forty Acr.	Arr mead past.	178:00 002:00 060:00		70 : 00
		Two Rewes One pl land	One hundred & twenty acr.	Arr. Past.	080 : 00 040 : 00	1 0	40:00
			A 488 : 00 [Sic]				

BALLIMIGIR PARISH

38

Nicholas Devorox Irish Papist	Pembrockestown one pl. land Redmoore $\frac{1}{2}$ pl land	One hundred & twenty Acres Three score Acr.	Arr past Arr past	110:00 010:00 058:00 002:00	16:00
		A 180:00			

The said lands were in the yeare 1640 held as the inheritance of Nicholas Devorox Irish Papist. Killage Ballimagir Two Rewes Pembrockstowne and the Redd Moore are bounded on the North wth Gibberpatrick on the east south and west wth the Broad Water

The said parrish containeth in all six hundred and three score Acres

Arrable Pasture Moore Meadow

in all o660 Ac

030 002

506

149

Parish of Banno

THE DESCRIPTION OF ITTS MEETES AND BOUNDS

the Castle of Wexford and takes itts begining westward from the Barr of Bannoo by the syde of the River of Banno untill itt come to the Raile of Kiltrae and from the said Rale northward through a bottome called Queen's-Moore, from thence to Knockie Leape, from thence by a ditch to the Rath of Coules southward from the said Rath by a little streame northward of Cullinsmill

The said parish lyeth about twelve miles from untill itt extends to the foord of Gainsland, eastward from the said foord leading by a ditch betweene the lands of Cullinstowne and Cooleseskin untill itt extend to a Moore called Cooleseskin Moore and from thence into the Ocean from wen place itt is meared on the south syde by the maine sea untill itt extends to the barr of Banno and there itt ends.

39

	Proprietors names and their qualifications	Denominacon of each parcell of land	Number of Acres by estimacon	and qu	quality antity of able land	Unprofitable land	Value Anno 1640
	Tho Cullin Irish Papist	Cullinsland ³ p. L. & 10 Acr.	One hundred Acres	Arr	100:00		[£] 10:00
	The same Cullin	Seaven Acres & a halfe	Seaven Acr & a halfe	Arr	007:02		00:16
	Lawrence Cullin Irish Papist	Black Hall ¹ / ₂ pL. & 2 Acr.	Three score & two Acres	Arr	062 : 00		06 : 00
	James Hood Irish Papist	House of Well $\frac{1}{2}$ p L & one acre	Three score & one Acres	Arr Mead Wood	050:00 004:00 007:00		06 : 00
	Jesper Duffe Irish Papist	Duffsland ½ pl land	Three score Acres	Arr mead	057:00		06 : 00
	Marcus ffurlong Irish Papist	Furlongs Land	Forty and seaven Acres	Arr past	044 : 00 003 : 00		05:00
	John Browne Irish Papist	Splatchesgreen ‡ pl land	Thirty Acres	Arr Past	027:00 003:00		03:00
	Patrick Cullon Irish Papist	Philips Brown Land 20 & 8 Acr.	Twenty & eight acr.	Arr Past	026 : 00 002 : 00		02:00
	Arthur Cheevers Irish Papist	Verney Ley 4 pl land	Thirty Acres	Arr	030 : 00		02 : 10
	W ^m Browne Esq ^r Irish Papist	Browns Land	Twenty Acres	Arr Past	018:00		02 : 00
small astle	Nicho Loftus Esq ^r Engl Protestant	Banno Castle & one Acre	One Acre	Arr	001:00		00 : 10
	Nicholas Hood Irish Papist	Hagarde t pl land	Twenty Acres	Arr	020:00		02 : 00
		-	Ac 466 - 02				

PARISH OF BANNO

150

PARISH OF BANNO

Proprietors names and qualiftiõns	Denomination of each parcell of lande	Numbers of Acres by estimacon	qua	uality and ntity of able land	Unprofitable land	Value Anno 1640
ames ffurlong Irish Papist	FurLong Land	fourescore & ten Acres	Arr Past	087:00 003:00		09 ; 00
Rich Cullin Irish Papist	Cullins Newe Towne 1 pl L.	Three score Acres	Arr	060 : 00		06 : 00
Nicholas ¹ Irish Papist	Howlins Land $\frac{1}{3}$ p. L. Land	fifteene Acres	Arr	015:00		01:00
Barnaby Whitwall Irish Papist	Whitewalls Lands 🛔 pl. L.	Fifteen Acres	Arr	015:00		01 : 10
James Hood Irish Papist	part of Splatsches. Green Nine A	Nine Acres	Arr	009 : 00		00 : 18
Nicho. White Irish Papist	Whites Land	Fifteene Acres	Arr	015:00		01 : 10
Will ^m Farroll Irish Papist	Farrollsland foure Acres	Foure Acres	Arr	004:00		00 : 08
Jo: Prendergrast Ir: Papist	Prendergasts Land 7 Ac & $\frac{1}{2}$	seaven Acr & a halfe	Arr	007:02		00:15
Nicholas Devorox Esq ^r Ir: papist	Devorox his land Three Acres	Three Acres	Arr	003 : 00	-15	00 : 06
	mail is shown with	Acr 218 012				
	The Comons of Banno Corporation	One hundred & twenty Ac ^r .				
		A 120 00		1	N In Frank	

PARISH OF BANNO.

PARISH OF BANNO.

41

The aforesaid severall proprietors doe hold there lands from John Cheevers of Maistowne in the County of Meath Esq^r Irish Papist beeing chiefe Lord of the ffee by Burgage Tenure.

Banno Corporation is bounded on the north with the towne and lands of Kiltrue, on the east wth the lands of Graige On the south with the Maine Ocean On the west with the Island of Banno

	Proprietors names and qualliffications	Denomination of each parcell of land	Numbers of Acres by estimacon	The quality and quantity of profitable land		Value Anno 1640
Castle	Tho Cullin Irish Papist	Cullinstown one pl L & 1	One hundred & foure score Ac	Arr 150:0 mead 010:0 past 010:0	00	30 : 00
	10000		A 180:00:	shrubb 010:	00	

The said lands were in the years 1640 held as the Inheritance of Thomas Cullin Irish Papist

Cullinstowne is bounded on the north east wth the lands of Balligan and S^t Imocks. On the south west wth the sea and the lands of Ballimadder

1 Quaere, Devereux.

Arthur Cheevers Irish Papist	Grainge Graig & Ballimadder 3 pl L. ‡ & 10 Acres	ffoure hundr: & three score Acres	Arr mead past	400 : 00 004 : 00 056 : 00	60 : 00
---------------------------------	---	---	---------------------	----------------------------------	---------

The said lands were in the yeare 1640 held as the inheritance of Arthur Cheevers Irish Papist.

Grainge Graige & Ballimadder are bounded on the north east wth the land of Carrigg and Cullinstowne. On the southwest wth the sea and Newtowne of Banno

James Devorox	Kiltrue one	One hundred	Arr	100:00	08 : 00
Irish Papist	pl. land	& twenty acr.	Past	020:00	

The said lands were in the yeare 1640 held as the inheritance of James Devorox Irish Papist. Kiltrue is bounded on the north east wth the, lands of Deanes Castle and Barristowne On the south west with the lands of Newtowne.

The said Parrish conttaineth in all one Thousand five hundred & sixty five Acres	Arr Meado Pasture Wood	1308 0021 } in all 1565 0219 0017 }	
--	---------------------------------	--	--

Parish of St Imoge.

THE DESCRIPTION OF ITTS MEETES AND BOUNDS

The said parish lyeth about nine miles from the Castle of Wexford and is commonly reputed part of the peere of Banno being bounded on the west by a bottome comonly called Broad Lakes, extending from the lands of Balliaghtin in Kilkevan Parrish to the foord of Ganisland under Cullinstowne, And from thence by a long ditch betwixt the lands of Cullinstowne and Coolseskin, untill itt come to the Moore of Culseskin, and soe to the maine sea westward of the Barr of Logh on the south itts meared wth the river or Harborough of Mablen-Haven, extending from the Barr thereof to the creeke of Streame Arnott. On the east following the said Creeke to Meglers Meadows, from thence by a long ditch under Bullary part of the

lands of Leakan in Duncormock parish. The said Ditch leading unto the sinke of Ballary untill itt extend into the lands of ffenors meareing with the lands of Leackan, from thence in a Bottome meareing with the lands of ffainstowne in Durmock peere. On the north meareing with the lands of Ballyaghtin in Kilkevan parish westward meareing wth the lands of Colishill. The said parish of S^t Imocks from the said Colishill meareing by a long ditch untill itt meare northward wth the land of Graige in Kilkevan Parrish And from the said Graige leading by a long ditch betwixt the lands of Busherstowne and Ballifrory, And from thence by a high way leading to the lands of ffainstowne in the Parrish of Duncormocke

42

43

	Arr	106:00		
d One hundred & twenty Acr	Mead Past Shrub	001:00 009:00 004:00		15:00
nd One hundred & twenty Acr.	Arr Past.	110:00 010:00		10:00
		A twenty Acr. Past.	A twenty Acr. Past. 010:00	A twenty Acr. Past. 010:00

St IMOGE PARISH

PARISH OF St. IMOGE

The said lands were in the yeare 1640 held as the inheritance of Nicholas Devorox of Ballimagir Irish Papist

The said lands are bounded on the north east with the lands of Ballifrory and the Rath of Duncormock On the south west w^{th} the lands of Cooleseskin and Balligon

Nicho Synnot	Littlegraige $\frac{1}{2}$ pl. land	Three score Acres	Arr past	057:00 003:00	05 : 00
Ir: Papist	Loghtowne 1 pl. L & $\frac{1}{2}$	One hundred & four score Ac	Arr past	160:00 020:00	40 : 00
		A 240-00			

The said lands were in the yeare 1640 held as the inheritance of Nicholas Synnot Irish Papist.

The said lands are bounded on the north east w^{th} the lands of Ballifrory and the Rath of Duncormock On the south west with the sea and the Lands of Coolseskin.

Rich Whitty	Coolseskin	One hundred	Arr	112:00	20:00
Irish Papist	I pl land	& twenry Acr.	Past	008:00	
		A 120:00			

The said lands were in the yeare 1640 held as the inheritance of Nicholas Whitty Irish Papist.

Coolseskin is bounded on the north east with the Logh and the lands of Coll Holl On the southwest with the Sea and the lands of Cullinstowne

		St IMOGE PAR	ISH	and a second		4
Proprietors names and qualifications	Denomination of each parcell of land	Number of Acres by estimation	qua	uality and ntity of able land	Unprofitable land	Value Anno 1640.
Arthur Cheevers Iri- papist	Ballifrory I pl. L. & $\frac{1}{2}$	One hundred & foure score Acr.	Arr Past	165:00 015:00	1	17:00
		A 180-00-				

The said lands were in the yeare 1640 held as the inheritance of Arthur Cheevers Irish Papist.

Ballifrory is bounded on the north east with the lands of fainstowne and Busherstowne. On the south wth the lands of Little Graige and Coolishill

John Keating	Coolishill	One hundred	Arr :	112:00	12:00
Irish Papist	I pl land	& twenty acres	past :	008:00	
		A 120-00-	-		

The said lands were in the yeare 1640 held as the inheritance of Nicholas Keating Irish Papist

Bounded on the north east with the lands of Ballifrory and Kilkevan On the south west with the lands of S^t Imocks and Deanes Castle.

This Parish containeth in all Nine hundred Acres

Arrable	
Pasture	
Meadow	
Shrubb	

in all ogoo Acr:

822

Parish of Carrigh

THE DESCRIPTION OF ITTS MEETES AND BOUNDES

The said parish lyeth southwest nine miles from the Castle of Wexford and is commonly reputed part of the peere of Banno which takes itts begining westward from the Myne Pitts of Barristowne through Queensmoore betwixt the wood of Carrigg and the towne of Graige, and from thence to the Coules. On the south meared from the said Couls by a streame leading to the floord of Gains Land, And on the eastward meared by the said ffoord of Gainsland, by a Moore called the broade Lakes, untill itt extends to Knocks Ditch ioyning to the lands of Ballyaghtin in Kilkevan Parish. Northward from the said Knocks Ditch leading in the high way to the Cross of Sheistowne, from thence by Joan Hayes Acre from thence to the broad Moore betwixt the lands of Maudlintowne parrish, And from thence to the foresaide Mine Pitts.

45

	Proprietors names and qualifications	Denomination of each parcell of land	Number of Acres by estimation	quan	ality & tity of ble land	Unprofitable land	Value Anno 1640
Castle	John Barry Irish Papist	Barristowne 1 pl L & ‡ Ac.	Two hundred & ten acres	Arr Past Shrub.	180 : 00 028 : 00 002 : 00		40 : 00
		Grantestowne	fifteene acres	Arr	015 : 00		03 : 00
			A 225-00				

PARISH OF CARRIG

The said lands were in the yeare 1640 held as the inheritance of John Barry Irish Papist

Barristowne is bounded on the northeast wth the lands of Deane Castle and Maudlintowne, On the southwest with the land of Kiltrae and Clomyne

Grantestowne is bounded on the north east wth the lands of Ballyaghtin and Sheistowne On the south west wth the lands of Deanes Castle and Barristowne

Haimond Cheevers Irish Papist	Deanes Castle I pl land & ‡	Two hundred & tenn Acres	Arr Past	180 : 00 030 : 00	40:00
insu i apist		A 210 - 00 -	P		

The said landes were in the yeare 1640 held as the inheritance of Haimond Cheevers Irish Papist.

Deans Castle is bounded on the north east with the lands of Balliaghtin and Grantistowne on the southwest wth the lands of Kiltrae & Carrigg.

James Devorox Irish Papist	Carrigge one pl. land.	One hundred & twenty Acr:	Arr Past Shrub.	104 : 00 008 : 00 008 : 00	05 : 00
		A 120 - 00 -			

The said lands were in the yeare 1640 held as the Inheritance of James Devorox Irish Papist

Carrigg is bounded on the north east wth the lands of Balligow and Deans Castle on the southwest with the lands of Grainge and Kiltrae

This parish containeth in all five hundred fyfty }	$ \begin{array}{c} \text{Arr} & 479 \\ \text{Pasture} & \text{o66} \\ \text{Shrubb} & \text{o10} \end{array} \right\} \text{ in all 5} $	55 Ac.

Parish of Mallrankan

THE DESCRIPTION OF ITTS MEETES AND BOUNDS

Malrankan is situate from the Castle of Wexford south west six miles and takes itts begining at Woolfsfoord and from thence along iovning to the peere of Maglass unto the ford of the Rath of Ballilubernagh joyning wth the parish of Tomhagger, from the aforesaid Rath along the highway to Keatings Land of Tullabards in the parish of Kilturke and from thence by ColcloghsLand of in the parish of Kilmennan, and soe along to the Balliboght in the peere of Killmoore to the Pill of Land of Sledagh to the north downe to the streame Saltmeadow southward from the said pill, to the that leadeth along to Woolfsfoord aforesaid

The said parrish beeing part of the peere of Mote of Old Hall from thence by ye Land of Castletowne in the Parish of Killmoore unto the Mount Crosse From thence along downe the land of Castletowne to the broadwater and along that water to Keatings Land of Baldenstowne in the parrish of Kilkowan, from thence by the said Keatings land unto the floord of Bridewell, To the west from thence up the streame along to the land of Sledagh

	Proprietors names and qualifications	Denomination of each parcell of land.	Number of Acres by estimation	quan	ality and tity of able land	Unprofitable land	Leasics and Mortagies Interests	Value Anno 1640
A Castle Hall and		Malrankan Two pl lands	Two hundred & forty Acres	Arr Mead Moore Pastu Wood	182:00 006:00 040:00 006:00 006:00			40 :00
large bawne	W ^m Browne Esq ^r Irish Papist	Churchtowne halfe pl land Ballilubernagh	Three score Acres	Arr Moore Arr	010 : 00 050 : 00 098 : 00			03:00
		³ pl & 10 Acr. Lake halfe pl. land	Acres Three score Acres	mead Arr	002 : 00 060 : 00			08:00
Castle		Brigdtowne 1 pl land	Three score Acres	Arr mead Shiubb	057 : 00 002 : 00 001 : 00		Nich - Row Ptest ^{nt} a mortgage of about	09 : 00

PARISH OF MALLRANKAN.

PARISH OF MALLRANKAN.

Proprietors Denomination Number of The quality and Unprofitable Value Land names and of each parcell Acres by quantity Anno profitable land qualifications of land estimation 1640 Old Sheephowse Three score Arr 060:00 07:00 1 pl land Acres Rathvarke Three score Arr 060:00 1 pl land Acres Hagardtowne Foure score Arr 080:00 06:00 bplL& pt. Acres Wm Browne Esur Knockan Sock Ten acres Arr 010:00 02:00 Irish Papist Ten acres Threescore & Mooretowne Arr 069:00 04:00 nine Acres 1 pl & 9 Acres

46

Arpornstowne ³ / ₄ pl. L & 10 Acr.	One hundred Acres.	Arr	100:00	05:00
Johnstowne ½ pl land	Three score Acres	Arr	060 : 00	03:00
	A 439 - 00 -			

Malrankan and the rest of the above recited lands were in the years 1640 held as the Inheritance of Will^m Browne Irish Papist.

The said lands except Johnstowne are bounded on the east with Daintowne, on the south wth Ballicross on the west with Baldenstowne and on the north with Bridewell, Johnstowne is bounded on the north east wth Ballicuppock & Heavenstowne on the southwest with Mooretowne and Bridewell

Castle	David Browne Irish Papist	Ballicuppock one pI L & 4	One hundred & foure score Acres	Arr	180 : 00	06 : 00
	-		A 180 - 00			

PARISH OF MALLRANKAN

48

The said lands were in the years 1640 held as the inheritance of David Browne Irish Papist. Ballicuppock is bounded on the north-east wth the lands of Arpronstowne and Newcastle on the southwest wth the lands of Mooretowne and Johnstowne.

	Proprietors names and qualifications	Denomination of each parcell of land	Number of Acres by Estimation	The quality and quantity of profitable land	Unprofitable land	Value Anno 1640
Castle	Thomas Browne Irish Papist	Rathronane half pl land	Three score Acres	Arr 060		04 : 00

The said lands were in the yeare 1640 held as the inheritance of Thomas Browne Irish Papist paying a red Rose every John Baptists Day to the heires of Malrankan

Rathronan is bounded on the north east with the lands of Churchtowne and Bridewell On the south west with the lands of Old hall and Hagardtowne

Castle	Nicho Devorox Irish Papist	Bridewell $\frac{1}{2}$ pl. land & $\frac{1}{6}$ pte	Four Score Acres	Arr	080 : 00	-	06:00
			A 080 - 00		-		
				1.000			

The said lands were in the yeare 1640 held as the inheritance of Nicholas Devorox Irish Papist. Bridewell is bounded on the northeast with the lands of Moore and Pollmannagh. On the southwest wth the lands of Haggard and Braig Skurr.

Richard Browne	Old Hall Twenty	Twenty three	Arr	22:00	01:15
Irish Papist	Three Acres	Acres	mead	01:00	
		1	1	1	

The said lands were in the yeare 1640 held as the inheritance of Richard Browne Irish Papist Old Hall is bounded on the north east wth Brigdetowne and Rathronan On the southwest wth Castletowne and Rathyarke

This Parish containeth in all one Thousand two hundred and Forty two Acres	Meadow Moore Wood	0011 0090 0007	In all 1302 Ac	
--	-------------------------	----------------------	----------------	--

Parish of Kilkowan

THE DESCRIPTION OF ITTS MEETES AND BOUNDS

The said Parish lyeth southwest seaven Miles from the Castle of Wexford the bounds whereof begin at the Pill runing from Baldenstowne to broadwater and soe along by the broadwater on the hegde to the highway leading to the Skarr in to the Well of Slagg Mead on the east.

the Parrish of Duncormock on the west and from thence in the highway to Cartsfoord downe the streame to Bushers Ditch in the parish of Balliconnick, from thence to the foord of Brownstowne the southsyde to the Pill yt comes to Kilkowan and thence along to the lands of Polmannagh on from thence over the Pill ioyninge wth Meylers the north in the parish of Kilmennan, from thence Land, Rathangan in the Parish of Duncormock downe to the foord of Bridewell, And from thence and soe to the Lake Leyes Land from thence by by Brownesland in the parish of Malrankan along

	Proprietors names and qualifications	Denomination of each parcell of land	Number of Acres by estimačon	quar	ality and ntity of able land	Unprofitable land	Value Anno 1640
Castle		Kilkowan two pl lands	Two hundred & forty Acres	Arr Mead Moore	230 : 00 002 : 00 008 : 00		25 : 00
	Oliver Keatinge Irish Papist	Muchtowne $\frac{1}{2}$ pl. land and $\frac{1}{2}$	Three score & fifteene Acr	Arr Moore Mead Past	067 : 00 001 : 00 002 : 00 005 : 00'		07 : 00
		Rathtowne one pl land	One hundred & twenty acres	Arr mead Past	113:00 002:00 005:00		10 : 00
		2 Russestowne $\frac{1}{2}$ pl Land and $\frac{1}{6}$	Fourscore Acres	Arr moore mead	071:00 003:00 001:00		04 : 00
	101		A 515-00-	past	005:00		

PARISH OF KILKOWAN

PARISH OF KILKOWAN

50

Four score Acres Four score	Arr Moore Past Arr	073:00 002:00 005:00 073:00	05 : 00
Acres	Moore Mead Past.	001:00 001:00 005:00	04:00
	A 240-00-	Past.	Past. 005 : 00

The said lands of Kilkowan Muchtowne Rathtowne Two Russellstowne and the rest of the above mentioned lands were in the yeare 1640 held as the Inheritance of Oliver Keating Irish Papist

The said lands are bounded on the north east with the lands of Baldenstowne and Brownstowne on the southwest wth Rathangan and Knocktowne.

Proprietors names and qualifications	Denomination of each parcell of land.	Number of acres by estimation	quar	ality and atity of able land	Unprofitable land	Value Anno 1640.
Will ^m Brown Irish Papist	Brownstowne 3 pl Land	Forty Acres	Arr Mead Past	037:00 001:00 002:00		02 : 00
		A 40 - 00 -				

The said lands were in the yeare 1640 held as the inheritance of Will^m Browne Irish Papist

Brownstowne is bounded on the north east with the lands of Graigskurr and Polmannagh. On the southwest with Newtowne and Norristowne

PARISH CF KILKOWAN

	Proprietors names and qualifications	Denomination of each parcell of land	Number of Acres by Estimation	The quality and quantity of profitable land	Unprofitable land	Value Anno 1640
Castle	James Keating Irish Papist	Baldenstown one pl L & 1	One hundred & foure score Acres	Arr 172:00 mead 002:00 Past 006:00		15:00
	1	1	A 180 - 00	LO BERNIN P		

The said lands were in the yeare 1640 held as the Inheritance of James Keating Irish Papist.

Baldenstowne is bounded on the north east with the lands of Oldsheepehowse on the southwest with the lands of Graig Skurr Newtowne & Killkowan

 Marcus ffurlong Irish Papist	Yoltowne $\frac{1}{2}$ pl land	Three score Acres	Arr Past	54 : 00 06 : 00	05 : 00
		1		1	1

The said lands were in the yeare 1640 held as the Inheritance of Marcus florlong Irish Papist.

Yoltowne is bounded on the north east with the lands of Kilcowan and broadwater. On the southwest with the broadwater aforesaid.

This parrish containeth in all one thousand & thirty five Acres	Moore	015	in all 1035 Ac:	
	Pasture	044		

The Parishes names	3	Number of Ac. Arr & pasture	Meadow	Wood	Moore	• Sondy	The whole number of Ac in each parish	Page
Fomhagar		0962	0021	0000	0041	0030	1054	08
Kilturke		1265	0020	0000	0006	0000	1291	IO
Killmoore		1323	0017	0000	0007	0113	1460	15
Kilmannan		1554	0013	0008	0146	0000	1721	18
Balleconnick		1040	0004	0000	0016	0000	1060	20
Kilkevan		1388	0000	0008	0004	0000	1460	23
Ambrostowne		0925	0000	0002	0133	0000	1060	27
Ballenegallagh		0215	0005	0020	0000	0000	0240	29
Duncormock		2797	0038	0006	0046	0000	2887	36
Ballimagir		0628	0002	0000	0030	0000	0660	38
Banno		1526	0021	0017	0000	0000	1564	42
t Imogge		0895	0001	0004	0000	0000	0900	44
arrigg		0545	0000	0010	0000	0000	0555	45
Mallrankan		1194	0011	0007	0090	0000	1302	48
Kilcowan		1006	0014	0000	0015	0000	1035	51

A GENERALL ABSTRACT OF THE LANDS BELONGING TO IRISH PAPISTS IN THE SEVERALL

A GENERALL ABSTRACT OF THE LANDS BELONGING TO ENGLISH PROTESTANTS IN THE SEVERALL PARISHES OF BARGY BARRONY DISTINGUISHING THE QUALITIES THEREOF.

The Names of the Parrishes	Acr. Arrable & Pasture	Meadow	Wood	Moore	Sandy	The whole number of Acres	Page
Kilmoore	 0458	0002	0000	0000	0000	0460	15
Kilmannan	 0235	0003	0003	0024	0000	0265	18
Ambrostowne	 0120	0000	0000	0000	0000	0120	27
Ballenegallagh	 0355	0005	0000	0000	0000	0360	29
Banno	 1000	0000	0000	0000	0000	0001	42
The whole	 1169	0010	0003	0024	0000	1206	

¹Pages 52 and 53 blank in text.

541

55

INDEX

AN INDEX OF THE NAMES OF IRISH PROPRIETORS.

56

А.	Page	E.		Page	Ν.		Page
л.		15.					
D		-			Walter Nevill		 26
В.		-					
John Browne	08	F.					
Will ^m Browne	15	The second second second			О.		
Robte Busherr	20	Patrick FitzNicholl		14			
Nicho Bryan	31	Thomas FitzHarris		25			
John Barry	35	James Furlong .		25			
John Browne	39	Sr Edward Fitzhar	ris	27	Р.		
Wm Browne	39	Marcus Furlong .		39			
John Barry	45			40	Jesper Prenderga	st	 17
Will ^m Browne	46			40	John Patrick		 36
Wm Browne	47	Marcus FurLong .		51	John Prendergas		 40
David Browne	47				Jour Levelous See		 1-
Thomas Browne	48						
Richard Browne	48	G.			-		
Will ^m Browne	50				R.		
					K.		
С.					Willm Rossiter		06
John Cheevers	08	H.		1000	Will ^m Rossiter		
F 1		and the second s			Willm Roch		 07
John Cheevers George Cheevers	09	Willm Hoare .		10	Thomas Roch		 12
Thomas Cheevers	10	Will ^m Hoare .		20	Thomas Roch	••	 34
	12	Robert Hay .		22			
T 1 (1)	15			26			
mi 0 11'	33			27			
1.11 (71	33			29	S.		
D + 1 1 0 11	36			34	a desta de la companya de la compa		
101 (7 11)	39			36	Marcus Synnott		 22
1 11 (3)	39	James Hood .		39	Will ^m Sutton		 29
m: 1 1 (0.11)	·· 39 ·· 40			39	Nicholas Synnot		 35
(1) (2 1)		James Hood .		40	Nicholas Synnot	t	 43
Author Channes	41						
Arthur Cheevers	41	NOT YOU DREESSING YOU			A REAL PROPERTY OF		
Haymond Cheevers	44						
Haymond Cheevers	45	I.			T.		
- D.					Paul Turner		 12
Nicholas Devorox	06	T					
John Devorox	08	K.					
John Devorox	I3	Oliver Westing			V.		
John Devorox	17			IO			
John Devorox	18		• • • •	10			
Nicholas Devorox	25			12	and the second		
Nicholas Devorox	31			44	W.		
Nicholas Devorox	36	Oliver Keating .	1 12	49	1000		
Nicholas Devorox	37	Oliver Westing		57	Nicholas Whitty		 07
Nicholas Devorox	38	Tamar Trating		AL.	Richard Waddin	g	 08
Jesper Duffe	39	James Keating .		51	Richard Whitty		 13
Nicholas Devorox	40				Richard Whitty		 17
Nicholas Devorox	43				Nicholas Whitty		 35
James Devorox	41	M.			Barnaby Whitth		 40
					where a second state		
James Devorox Nicholas Devorox	·· 45 48	Nicholas Meyler			Nicholas White		 40

INDEX

AN INDEX OF THE TOWNES AND LANDS FORMERLY BELONGING TO IRISH PROPRIETORS.

1

			Page	D			Page				Daws
А.				D.				K			Page
Ambrostowne			27	Duncormock			31				
Arpronstowne			47	Duncormock		++	32	Knocknoran Kilmennan	**		14
				DunCormock			33	Kilkevan			17
				Duffs Land		**	39	Kilderry		••	23
В.				Devorox Land	••		40	Knockbeine			23 25
Delder of Deser			-6	Deanes Castle	• •	••	45	Knocktowne			36
Bridge of Bargy Ballagh Iland		••	06 06					Killagge			37
Ballagh Iland	•••		07	E				Kiltrae			41
Busherstowne			08	15	ð			Knockansock			47
Ballagh Iland	11		08	Edwa .stowne			20	Kilcowan	·· ·		49
Ballehaly			09								
Balleosk Hill			09								
Ballicleary			IO	F.				L	•		
Bastardstowne			12	Fainstowne			31	Littletowne			07
2 Ballegranganes			12	Fur Longs Land			39	Lavaght			15
Balleteige			13	Furlongs Land			40	Leakane			33
Ballyharty	$+\infty$		14	Farrolls Land			40	Levetstowne			36
Ballebourne		• •	14			[De	-7 -0	Loghtowne			43
Balleseskin	••	1 11	15	G.		LFa	g.] 58	Littlegraige			43
Black Moore Balleconnick	**	• •	18 20	G.				Lake			48
Ballyaghtin		**	23	Gentestowne			07				
Busherstowne			23	Gentestowne			08				
Belgrowe			35	Graig Robbin			08	М			
Ballimagirr			37	Gallaghs			IO	Mooretownes			06
Black Hall			39	Grangane			12	Maudlintowne			22
Brownsland			39	Gurchens Grt			17	Mill of Kilkeva			23
Ballimadder	4.4		41	Gurchens Litt			17	Maxbooly			25
Ballifrory			44	Glain Bolge			17	Mooretowne			26
Barristowne			45	Graige			23	Mooretowne Li	tt		26
Ballelubernagh			46	Gibber-Patrick		• •	31	Malrankan			46
Brigid Towne	**		46	Gibber-Will			31	Mooretowne			47
Ballicuppock Bridewell	**		47	Graigsallagh			33	Muchtowne	• •		49
Brownestowne	**		48 50	Grange Graige	•••		34 41				
Baldenstowne			51	Grantestowne			45	N			
Dardonstowne			3-	2 Graigskurrs			50	14	1		
					1.0		5	Newstownes			13
- C.								Newtowne			13
				H.				Norrestowne			18
Cussinstowne		· · ·	06					Newtowne		'	29
Croscoyle Great	• •		07	Hoarstowne		••	08	Neigherry	* *	• •	31
Crosscoyle Little		1.0	08	Harristowne	**	• •	23	Newtowne			50
Clongaddy Crosfernock	**		10	Holman Hill Harperstowne			25	C			
Coolsallagh	•••		13	Hill		•••	29	U U			
Cleerstowne			17 18	Hals Love	**		32 33	Old Sheepehow	920		47
Crosse			20	Hightowne			35 36	Old Hall			47 48
Coole Brooke		1.0	23	Haggard			39		~ 1		40
Cool Boy			32	Howse of Well			39				
Cullenstowne			39	Holms Land			40	F			
Cullensnewtowne			40	Haggardtowne			47				
Cullinstowne	• •		41					Pludbocher			08
Coll Holl			43					Poulrane			10
Colseskin	20		43	J.				Polmannagh	3.5		18
Colhishill			44	Johnstowne	3.7		33	Philpenstowne			20
Carrigg	++		45	Johnstowne		••	35	Pembrockstown		**	38
Churchtowne Coulcate		• 1	46	Johnstowne St. Imocks	• •	••	36	Phill Brownest Prendergasts I			30
courcare	••	• •	50	Johnstowne			-43 47	Trendergasts 1	and	••	40

L

AN INDEX OF THE TOWNES AND LANDS FORMERLY BELONGING TO IRISH PROPRIETORS

Q.		Page	S.		Page	v.	1		59 Page
Quinchery		. 23	Swoghan Sarishill Sledagh		10 15 17	Verney Ley	••		39
			Scur Locksbush Scur Locksbush Scurr Locksbush Skarr	··· ·· ·· ··	32 33 34 31	w.			
R.			Sheistowne Seaven Acres Seaven Acres Splatchesgreene	··· ·· ·· ··	35 39				17 20 23
Raccardstowne Redmondsland Robbinstowne Rathangan	•• •	. 13 . 31 . 32	Splatchesgreene T.		40	Wealchsgraige Woodgraige Whitewalls Land Whites Land	••• ••• ••	••• ••• •••	27 27 40
Rochstowne Rathe 2 Rewes		· 32 · 34 · 35 · 37	Tilladavan Tomhagger Tilladavan Litt		07	Willes Land			40
Redmore Rathyark Rathronane Rathtowne		· 38 · 47 · 48 · 49	Tomhagger Tillabards S ^t . Jannans Tree of Kilkevan	··· ·· ·· ··	10 20	, Y.			
Russelstowne		. 49	Tullakena			Yoltowne	••		51

AN INDEX OF THE NAMES OF ENGLISH PROTESTANTS

C	Page		Page		Page
C. S ^r Saesar Colclogh J.	I4	K. ffrancis Kenay	26	L. Nicholas Loftus	39
Richard Jennings	18				

AN INDEX OF THE NAMES [TOWNES AND LANDS] OF ENGLISH AND PROTESTANTS

В.			Page	G.		Page		N.			Page
Ballicrosse Balleboght Banno Castle			14 14 39	Grange Grangestowne	::	 14 18	Newcastle	P.	••		18
Ballenagallagh C.	••		29	M.			Pallentowne	R.	••	•••	14
Castletowne	1.	••	14	Mooretowne		 26	Rochstowne				29

INDEX

					and the second second		6
			Castles	Churches	Mills	Bridges	Page
A.*					and the second second		
A. Ambrostowne		· · .	óo	IO	00	00	27
В.							
Brigde of Bargy			01	00	OI	OI	06
Ballehaly			OI	00	00	00	09
Balleteige			OI	00	OI	00	13
Balleseskin			OI	00 ,	OI	: 00	15
Balleconnick			OI	00	OI	00	20
Ballemagir	**		OI	00	OI	00	37
Barristowne	• •		01	00	02	00 01	45 46
Brigdetowne			OI	00	00	00	40
Ballicuppock Bridwell	••		0I 0I	00	00	00	-48
Baldenstowne		1.1	OI	00	OI	OI	51
Saldenstowne		••	UI.	00	01		5-
С.							
Cullenstowne			oI	00	01	.00	41
D.		1		Probable and a			
<i>D</i> .							
Duncormock			OI	IO	OI	IO	33
Deans Castle	4.4		OI	00	00	00	45
G.							
							10
Gurchens Grt			OI	00	00	00	17
H.							
Harperstowne			01	00	00	00	29
impersiowne			~~				
, K .							
Kilturke			00	OI	00	00	09
Kilmoore			00	IO	00	00	II
Kilmannan			00	00	oī	00	17
Kilkevan			OI	01	OI	00	23
Cillagg			00	OI	00	00	37
Ciltrae		· · · ·	00	00	OI	00	41
Cilcowan	•••	•••	01	01	02	00	49
М.							
Malrankon			OI	IO	00	00	46
R.							
Rathronan			OI	00	00	00	48

AN INDEX OF THE CASTLES CHURCHES MILLS AND BRIDGES FORMERLY BELONGING TO IRISH PROPRIETORS.

INDEX

			Castles	Churches	Mills	Bridges	Page			
S.				-			A			
Sledagh Skarr	•••	•••	oı		01 R 02		17 31			
т.										
Fomhaggar Fullakenae			01	0I 0I	OI		07 26.			

AN INDEX OF THE CASTLES CHURCHES MILLS AND BRIDGES FORMERLY BELONGING TO IRISH PROPRIETORS.

AN INDEX OF THE CASTLES CHURCHES MILLS AND BRIDGES FORMERLY BELONGING TO ENGLISH PROPRIETORS.

	Castles	Churches	Mills	Bridges	Page
В.		-			
Banno	 oı	IO			39
N.					
Newcastle	 OI		1. S.		18

WEXFORD 29 JANNARY 1654

I doe attest the aforementioned survey to bee according to the nearest estimate (in each perticuler) that could bee obtained by me both from the Jury and other the best information and observation which I had or could procure the same beeing carefully examined and is returned by me.

Ed. Bradinge

A true copy

M. J. McENERY,

23rd October, 1909.

WEXFORD 2.

The Barony of SHILBYRNE.

The names of the severall Parishes & part of Parishes Contayned therein

TEM[P]LETOWNE

HOOKE

TETHARD 1 [FETHARD]

TENTERNE

KENEIGH²

AWENDUFFE ³

KILMOKEA

CLAMINE⁴

WHITECHURCH

BALLY BRAZILL

CARNAGH 5

DUNBRODY'

¹So in margin. ²Cf., modern parish of Tintern, ⁵Cf., modern parish of Tellarought. Killesk, and Rathroe.

³ Present parish of Owenduff. ⁴ Present parish ⁶ Cf., modern parishes of St. James and Dunbrody,



The Generall Description of the Barrony of Shillbyrne

With its meets and Bounds as also ethe nature of the Soyle Sc.

The said Barroney lyeth south west from the Castle of Wexford the neerest Part of it Tenn Myles distant which is the Corporation of Clamyne where meets the two Greate Brookes of Awyne-Duffe commonly called Black Water And ffolkes River which River of Black Water divides the Barrony of Shillbyrne and Shilmalire to the foresaid Corporation of Clamyne To which place the sea ebbeth and ffloweth from the Harbours Mouth by an In-lett of water which divides this Barrony And the Barrony of Bargy. The lands of Clamyne takes there extent to the Counv Borrough of Featherd along the Channill and Slymes About two myles south east which Couny Borrough is the mouth of the Harbour-Runnes into the Barrowny betweene the said lands of Clamyne And the aforesaid Conny Borrough an in-lett of water which ffloweth to the Mannor of Tenterne Castle and to the lands of Dungulpe from the Afforesaid Harbours mouth the said Conny Borrough Beeing the lands Bellonging to the Lordshipp of Fetherd takes ther extent due south about a Lardg Myle where ther is a Pill or In-lett of the sea wch fflowes a Myle above the towne of ffetherd one the other side of the said Pill or Inlett, the land takes itts extent halfe a myle further south to a Peece of land Commonly called Bagg and Bunn, on which place or Land The English which Conquered this nation first Landed. Part of the Ruins of the ffortifications then made yett Remaynes, But that ground being of a soft clay soyle it is very much eaten away by the mayne ocean Beating Continually theron, thence further south about two myles and a halfe to the lands of the Slade, wher ther is an indifferent strong castle scituated by the side Called the Castle of the Slade thence further south to the Gallant sea=Marke wrongfully-Called the Tower of Waterford But is indeed the Tower of Rosse Thence the Landes extending About three myles And a halfe north West o the ffamousAnd impregnable ffortt of Dun-Cannon Commaunding and secureing the said Harbours as one of the Master Keyes of this land thence a myle farth r West the Land extends to the Towne and Castle of Ballihacke scituated on the said Harbour where ther is a passage about Nine hundred yards Broad To fferrey over into the Province of Munster this place is also a safe Harbour for Great Shipps to Anchor In secure from All Empetuous Blasts-And Stormes Right over Against this Ballihacke is scittuated one the other side A Considerable ffortt of Great Consequence for secureing that Passage It is called the fortt of Passage from Ballihack the Land takes it extends north north west About a myle to a small Castle And a Weyre and the Harbour side called Skeroirke thence is offered to the view The Place called the Greate Island which is part of this Barrany And is About halfe a League from the Continent and from the said Castle Skeroirk. This is a Place of Consequence Haveing therein a large pile of a strong Castle And also the Butt of another Castle Besides other stone houses. This Iland is Invironed with the waters which ebbs and fflowes Incessantly aboutte itt The extent thereof is a myle and a halfe in length And in breadth three quarters of a myle south and by east At the east Point of the said Iland meets those Three Incomparable sisters commonly called the three famous Rivers of Barrow Neor and Syure, whose lovely Embracements makes the Harboure Deepe and Spatious safe for Navigation which Plentifully Inricheth the severall partes of this nation by Trafficke and Comerce, with shipping Both Forraigne and Dommestticke From the East Point thereof the County of Waterford lyeth due south and south east, one the West about foure myles distant is the scittuation of the Citty of Waterford This Iland hath divers Good Accomodations by sea and by land too large to be heare recited And haveing so farr described it wee returne to the

Inland Meare Skiroirke aforesaid wch takes his extent by a Wood Land Due North to the Mannor hous: of Dunbrody where there is an Inlett of Water ebbing and filowing from the Harbour to the house And farther east a myle into the Continent From the said Inlett or Pill of Dunbrody on the other side The Land of Killmammocke takes its extent west and by west: About a myle and a halfe to a Cosway of about one hundred yards in Length leading due south into ye Aforesaid great Iland from the said Cosway.

The Lands of Ballyverney takes it Extent aboute halfe a myle North West to a peece of Highland commonly called Arding from the said Arding By the Land of Pole-Mallo Killovne and Dunganstowne to the place called Corestone the Meares extends due north two large myles the Harbour all Along Bounding in the said Lands this Pill ffloweth into the Land a short way and meares betweene this barrowney and the Barrony of Bantry from the said Pill the Lands of Dunganstowne extends east halfe a myle To the Land of Old-Court from thence the lands of Old-Court extends due north Aboute a myle and a halfe to Barne Cloygh wher meets the lands of Ballenteskin which extends due east about a myle to a foard called Aghnamoodane from the said foard Aghnamoodane the lands of Ballyworoge extends itselfe a myle north east to the land of Tolleraught the said lands of Tolleraught extends itts selfe farther north east to the Cosway of Coolekirke wch Casway is About one hundred yards in length, from the said Casway the lands of the Nash extends it selfe due east about a myle and a halfe to the water of Awynduffe called Black Water from the harbour hitherto the Barrony of Bantry lyeth north of this From the said Awenduffe Alius Blake water the Lands of Rathnageeragh extends north east about a myle and a quarter along the said River to the foard Comonly called Aghwollevvackessy which foard divides the Barrony of Shillmalgre from this From the said floard the lands of Rathnageeragh aforesaid extends southeast close one ye north side of the High Rock Comonly called C rrig-Duoge About three grters of a mile thence the said lands extends itts selfe due south to ve afore said River of Awindiffe Alias Blacke water by which water due east the lands of Nash aforesaid extends it selfe a quarter of a myle to the lands of Belligarny Thence to the lands of Booley about a myle due east thence to the land of Yeoltowne due east about a myle Thence to the Lands of Taylerstowne About halfe a myle due east thence to the wood of Arklow a guarter of a myle due east alonge And thence to the Corporation of Clamvne The said River of Awenduffe Bounding this Barroney All along one ye north from the Barrony of Shillmalyre.

THE SEVERALL INDEX

to the ensuing Survay are sett downe at the end of this Booke as ffolloweth

In the 28th Page of this Booke is a Generall Abstract of the number of Acres in each Parish with ther severall Qualities wherein also is distinguished how much belongeth to Irish Papists and what to English Protestants

In the 29th and part of the 30th page is an Alphabeticall Index of each Irish Papist name; And one the 30th and part of the 31th is the names of the severall lands and townes Belonging to the said Irish Papists

In the 31th Page is also an Index of the English Protestants Proprietors names.

On the 32th Page an Index of the English Protestants lands and townes Clamed By them

On the 34th Page an Index of Castles, Weares, Mills, Churches one the Towne Lands formerly belonging to Irish Papists.

On the 35th an Index of Castles, Weares, Mills, Churches one the Towne and Lands belonging to English Protestants

PARISH OF TEMPLETOWNE

Parish of Templetowne

THE DESCRIPTION OF ITS MEETES AND BOUNDES.

The said Parish is scituated from the Castel of Wexford fifteene myles south West in which are conteined thes Towneshipps Kilcloggan, Boly Begg Alrush Templetowne, House : Land, Littele Graige Littel Haggard Greate Graige and Lambstowne called Carne ven takeing the name from the Pleasantnesse thereof Beeing one the north east side of the said Parish where it takes his extent About a Large mile south Along Bounded by the Ocean to a Great old ditch fifty yards north of the Chappel of St Berachanus wch meares the lands of this Parish from the Hooke Thence due west it takes its extent to the Harbour of Ross About a myle Bounded al along one the south side with the Lands of the Parish of Hooke From thence Along by the Harbour the lands extends to a small stream about two myles and a halfe due northwest called Ballystraw within a quarter of a myle to the ffort of Duncannon, thence about fifty yards By the said streame north east Thence to the lands of Alrush about a quarter of a myle east whereon ther is a Case: way about sixtie yards In length wch divides this Parish and Land and the Parish of Dunbrody Thence from the same Caseway it takes extent farther east above a quarter of a myle to a Lough called Loghnamonamore thence to the Lands of Kilcloggan southeast about halfe a myle, by which Land ther runns a small Streame which distills it selfe out of the Bogg Comonly called Broad Moore in the Land of Kilcloggan in the said Parish of Temples Towne, and parts of said lands and Clonlard In the parish of Dunbrody Thence the said lands of Kilcloggan takes its extent farther south east halfe a myle to the Land of Haggard Thence from the land of Haggard east to the East: water Pile aboue halfe a myle, at which Pile it ebbs and fflowes from the In:lett of Fetherd Thence from the said Pill it takes its extent halfe a myle due south to the lands of Lambstowne called by the name of Carneeven being an High Cliffe by the Ocean where wee Begun.

	The Proprietors names and Qualifications	Proprietors Denomination num names and of each parcil Act		TheThenumber ofquality andAcres byquantity ofestimationpffitable Land		The Leases & morgages Interests	The value in the yeare 1640
An old Castle	3.5 K.K.	Kilogan 2 pl. land & 1	Three hundred Ac:	Mead 08:00 Arable 145:00 Pasture 147:00			[£] 50 : 00 : 00
	Nich: Loftus Esqr.	Boolybeg I pl land	one hundred & twentie Acres. One hundred	Arable 040:00 Past. Bogg			10:00:00
	Englis Protestnt	Alruish and Ballenrowan 1 pl Land	& twenty Acres.	Mead: 02:00 Arable 60:00 Past. 54:00 Bogg 04:00			12:10:00
An old church		Templetowne 2 pl. land & $\frac{1}{2}$	Three Hundrd Acr.	Mead: 05:00 Arab. 235:00 Past. 60:00			50:00:00

PARISH OF TEMPLETOWNE

An old Castle	Howsland 1 pl. land	One hundred & twenty Ac.	Mead: 02:00 Arab: 118:00	16:16:08
	Littel Graiges $\frac{1}{2}$ pl. land	Threescore Acres.	Mead: 01:00 Arab: 50:00 Past: 09:00	10:00:00
	Littel Hagard I pl. land	one hundred & twenty Ac.	Arab. 80;00 Past.& Moore } 40:00	16:00:00
		1140 Acr.		164 :06 : 08

The Lands weire in ye yeare 1640 held as the Inheritance of the said Nich: Loftus Paying thereout Bounded wth a great old ditch about one hundred yards north of the Chapel Comonly called St Berachan' thence due west to the Harbour of Ross aboute a myle Bounded all the way on the south with lands of the Parish of Hooke thence along by the Harbour to a small stream About two myles and a halfe due north west called Ballystrawe wth in a quarter of a myle to the flortt of Duncannan thence about fifty yards By ye said streame northeast thence due east one quarter of a myle to the Lands of Alruish to a Cas-way about 60 : yards in length wch divides the said Parish Land and the Parish of Dunbrody thence from the said Casway farther east about a quarter of a myle to a lough called Loghnamonamoore thence to the lands of Kilclogan south east about halfe a myle thence by a small streame distilling from a moore called Broadmoore thence the said lands of Kilcloggan extends farthr south east halfe a myle to the land of Haggard and from ye land of Haggard to the salt water Pill East fifty yards thence to the Meare of Lambstowne By the Pill farther east 100 yards thence due south halfe a myle to ye maine ocean all wch is sett downe in ye Generall description Hitherto the said lands are Generally good for wheat Barly Blacke Corne oates & Pasture—

PARISH OF TEMPLESTOWNE

3

	The Proprietors names & qualiffications	The Denomination of each parcell of land	The number of Acres by Estimation	The qualitie and quantity of profitable land	The unprofitable Lands	The Lessees & morgagees Interests	The value in the yeare 1640
A Stone house	James Lewes Irish Papist	Great Graiges 1 pl. land	One hundred and twenty Acres	Mead 002:00 Arab: 100:00 Past: 015:00 Wood: 003:00			20:00:00
		Lambstowne 1 Pl. land.	One hundred and twenty Acres.	Mead: 001:00 Pastu: 019:00 Arab: 100:00			20:00:00
			240 Ac.				040:00:00

The said Lands weire in ye years 1640 held as the Inheritance of ye said James Lewis paying thereout Bounded on the South with the Ocean one the west with the Land of Howseland and Templetowne the north with part of Littel Gearges; on the east with the Pill or Inlett flowing by Fethard from the ocean and with that part of the lands of Featherd lyeing east of Lambstowne unto the Cliffe of Carneven as in the Generall Discription

The Lands will yield wheate Beare Barly oates and Blackcorne and also is good for Pasture

The number of Acres in this Parish are one thousand three hundred and forescore	} whear of		928	In all 1380.
---	------------	--	-----	--------------

PARISH OF HOOKE

Hooke Parish.

THE DESCRIPTION OF ITS MEETS AND BOUNDS.

The said Parish of Hooke lyeth from the Castle of Wexford south West about 18 myles it beeing the farthest land upon that point in the County And hath these Towne shipps following viz. Portergate Galgeestowne Slade the Hall & Churchtowne also a percill of land called Morris land at the farthest part of the land of this Parish is a Gallant seamark wrongfully called the Towre of Waterford But it is the Towre of Rosse; At the farthest part of the said land it takes Entent about 600 yards northwest Thence it extends halfe a myle due north to the Castle Comonly called Redmonds Hall scittuated one the Harboure. From thence the Land takes its extent about a myle farther due north to the Land of Templetowne wch Land meares with this Parish due east about a myle to the Ocean wth which this Parish is Bounded one the south to the said Tower

The Proprietors names and Qualiffications	The Denomination of each parcel of Land	The number of Acres by estimation	The qualitie and quantitie of profitable Lands	The unproffitable Lands	The Lessees & mortgagees Interest	The value in the years 1640
	Porters Gate	Thirty Ac.	Arab. 020:00 Past 010:00			04:00:00
Robert Readmond	Porters Gate	Threescore Acres	Arab: 04:00 [Sic] Past. 20:00			07:10:00
Irish Papist		90 . Acrs	-			11:10:00

HOOKE PARISH

The said Lands were in ye year 1640 ye Inheretance of Allen Redmond deceased paying . . . Bounded one the south wth lands of Galgeese towne one the south west with the lands of the Hall one the West with ye Harbour of Rosse and Waterford one ye northeast with the lands of Howse :land and one ye east with the ocean This land is good for Blacke Corne, Barly and some Weate but verry Barren of Grasse and hard Pasture for Cattel

Tho: Chapman Irish Papist	Galgeestowne 6th pt. pl. land	Twenty Acres	Arable	020:00	04:00:00
Nich: Loftus Esqr. English Protestnt	Galgeestowne 6th pt Pl. Land	Twenty Acres	Arab.	020:00	04:00:00
Michael Laffan Irish Papist	Galgeestowne 6th pt pl. lar 1 and 7.Ac.	Twenty seavan Ac.	Ara: Past.	020:00 007:00	04:00:00
Robert Redmond Irish Papist	Galgeestowne 12th pt pl. land	Tenn Ac.	Arab.	010:00	00:10:00
Michael Keating	Galgeestowne 6th pt pl. land	Twenty Ac.	Arab	020:00	03:00:00
Irish Papist		097 . Ac.			15:10:0

The said Lands are Bounded on ye east from the bay of Killpatrick By the Ocean extending 300 yards due south to the Bay of Whysard; thence father south about 200 yards; thence due west for the space of 400 yards to ye Place called the Tower: wagg thence due north about halfe a myle then east for the space of 300 yards to the Bay of Kilpatrick aforesaid

This land is Indifferent good (wth mending of the sea) for Blackcorne, Barly some wheat and oates very Barren of Pasture

The said Lands were heald in ye yeare 1640 As the Inheritance off . . .

								3	
The Proprietors names & qualifications		The Denomination of each Parcel of Land	The The number of Quallity and Acres by quantity of estimation proffitable		ty and tity of	The unproffitable lands.	The Lesees and mortgagees Interests	The value in ye yeare 1640	
An old Castle	Robert Redmond Irish Papist	Slade 1 pl. land & $\frac{1}{2}$	one hundred & fourescore Acres	Mead: Arab:	001 00 179 00			15 00:00	
An old Castle	THUI T UPICI	The Hall I Pl. land & ½	one hundred & fourescore Acres	Mead: Arab	002 00 178 00			30:00:00	
	The said Redmond	Churchtowne 1 pl. land	one hundred & twenty Ac.	Arab. Past	080 00 040 00			24 00 00	
			480 : Acr'.					69:00 00	

HOOKE PARISH

The said Lands were in the yeare 1640 held as ye Inheretance of Alex. Redmond Paying

The Lands of the Slade are bounded one the south wth ye Ocean; one the West with ye Harbour on ye west and north West, wth ye lands of the Church towne. The lands of Hall & Church towne are bounded by ye mouth of the Harbour due south; West and north West, by the Harbour one the north by the land of Porters Gate and one the east wth the Ocean. Prittie good for Barly Black Corne, oates and some Wheat, Barren Pasture

The number of Acres in this Parish are six hundred sixtie seaven	}	whereof	Arab Past Mead	587 077 003	In all – 667 Acres.	
--	---	---------	----------------------	-------------------	---------------------	--

Fethard Parish

THE DESCRIPTION OF ITS MEETS AND BOUNDS.

The neerest part of the said Parish is scituate from the Castle of Wexford south-west eleaven myles wch is the Conny Borrough of Feathard at ve mouth of the Harbour of Banno being the southeast part of that Parish in wch are Conteined the severall Towneshipps of Grainge, Rath, Connough, Stonehouse, Gurtens, Dundulph, Ballyveroge, Winington, Bally Gerrott, Balleneyrie,1 & the Parsonage, the said Cunny Borrough Land extends due south a myle, to a small Pill or inlett of the sea wch ebbs and floweth halfe a myle above the Towne of ffethard, one the othr side of the same Inlett the land extends halfe a myle farther south to a peece of High Ground Comonly called Bagg and Bunn, Remarkable for the Ruins of the ffortifications of the first English Conquerors of this nation yett remaining there, thence halfe a myle farther south to a high

Cliffe called Carneeven alludeing as it seems to the Pleasantness of the place thence halfe a myle north to the salt water pill, wher one the north side the land of ye Rath extends halfe a myle to ye lands of Connowgh, thence due north a large halfe myle to ye Brooke of Clonlard wch divides this Parrish and the Parishes of Templetowne and Dunbrody meared all along on ye south & south west wth ye Parish of Temple Towne ffrom ve said Brooke the land extends due east a quarter of a myle to another Brooke at a floard comonly called Pull=for a name retained (as is credibly spoken) since the first English Conquerors landed who marching that way cryed Pull-for meaning Pull forward for victory from the said Pull for the Land of Dungulph extends it selfe to the Castle of Dungulpe.

FETHARD PARISH.

Dungulph wch is due north a quarter of a myle Thence further north about a myle to the lands of Ballinegry² wch Land runs north half a myle and thence etxends itselfe due east a myle By a Brooke to a foard called Aghnaslentagh; from ye said foard ye Land of Balyveroge Points due south about a myle to the Land of Ballygarrott thence the said Lands and ye Lands of Gurteens extends due east halfe a myle to the salt water, and so to the fferry of Banno and the Conny Borrough first above said which being about a myle by the Slimes from the firme land to the mouth of the Harbour

6

¹So in margin. ²So in margin.

The Proprietors names & qualifications		The Denomination of each parcell of land	The number of Ac. by estimation	Ac. by Qualitie and Qualitie and Quality of		The unproffitable Lands	The Lessees and mortgagees interresses	The value in ye yeare 1640
A Stone house		Rath I. Pl Land	One hundred & twenty Acres	Mead Arab. Pastu.	001:00 109:00 010:00			16:00:00
	Nich: Loftus Esqr. English Protestant	Connogh 1 Pl. Land	one hundred & twenty Acr.	Mead. Arab. Past.	001:00 080:00 039:00			20:00:00
	1000,000	Grainge 3 Pl. Land	Three hundred & threescore Acr	Mead. Arab. Past. Shrub.	002:00 248:00 090:00 020:00			60:00:00
		Stone House $\frac{1}{2}$ pl. Land	Threescore Acres	Arab. Past.	055:00 005:00			09:00:00
				Acres	660:00			105:00:00

FETHARD PARISH

The said Lands weire in ye yeare 1640 held as the Inheritance of Nich: Loftus Esqr. Paying . . . The said lands of the Rath are bounded on ye East with the lands of Fethard one ye south with Littel Graiges, one ye west with Littel Haggard and one ye north with ye Lands of Connough The lands of Connough are bound one ye east with ye lands of Rath, one ye south west with littel Haggard Land; one the West with the Land of Kilcloggan and on ye north with ye Lands of Balligow in ye Parish of Dunbrody. The Lands of the Grainge are Bounded on the north with ye Pill which devides it and the Lands of Dungulpe one the east with the ocean one ye south with the lands of the Corporation of Feathard and on ye West likewise The lands of Stone house are bounded one the southeast and south with the salt water Pill one the southwest with the Lands of Dungulpe and one the North and North East with ye Land of Gurtens. The said lands are Good for Wheat, Barly Blackcorne oates and indifferent Good for Pasture

James Duffe Irish Papist	. Gurtins I Pl. Lande	one hundred & twenty Acr.	Arab. Past.	100:00 020 00	Mr. Nicho. Loftus hath a mortgees for a f100	16 00:00
		AGI.	120	. Acres		16 00 00

The Lands of Gurtens were in ye yeare 1640 heald as ye Inheritance of ye said James Duffe. The said Land is bounded one ye east with ye salt water Pill one ye West and North West with ye Lands of Dungulpe, one ye north with ye lands of Saultmill in the Parish of Tentearne the said lands Good for Wheate Barly and Oates and Indifferent Good Pasture

FETHARD PARISH

The The The The The The The proprietors denomination number of Quality and unproffitable Lessees & value in of each Parcill Acres by mortgagees 1640 names & quantity of Lands pfitable land qualiffications of Land Estimation Interests Three hundred A Castle Walter Whitty Dungulpe Arab. 255:00 Irish Papist Ballyveroge &c & thirtie Past. 075:00 35 00 00 Winningtowne Acres 2 Pl. land \$ 35 00:00 330 Acr.

The said lands weire in ye yeare 1640 held as ye Inheritance of ye said Walter Whitty. The said lands are bounded on ye south wth ye salt water Pill one the West with the lands of Balligow and Battles : towne in ye Parish of Dunbrody, one the North the lands of Ballyveroge is bounded with ye lands of Ballynegry; the land of Ballyveroge Winnington and dungulpe is bounded one the north east and south east with the lands of Tenterne, and stone house to ye salt water Pill aforesaid. The said Land will yield wheate and oates with much toyle and mending Raw cold Land indifferent Pasture.

Sr Caesar Colclough Baront English Protestant	Bally Garree	Thirtie Acres	Arab: Past.	026:00 004:00	Wast.	
1 10005tuite		30 . Acr.				

The said Lands weire in ye yeare 1640 held as ye Inheritance of ye said Sr Caesar The said lands on ye north and east is bounded wth ye lands of Tenterne, one the south wth ye lands of Gurtens one the West wth ye lands of Dungulpe This Percill will Beare Rye and oates it is rawe Ground moorish Cold Pasture

Nicho: Sutton Irish Papist	Ballenegry I Pl. land	One hundred and twenty Ac.	Arab Past.	110:00 010:00	16:00:00
	7	120 Acr *			16:00:00

The said lands weire in ye yeare 1640 Held as ye Inheritance of Bounded on ve west wth ye land of Shilbeggan in ye Parish of Dunbrody one ye North wth the lands of Baylis:towne in ye Parish of Keneigh one ye east wth ye land of Ballyveroge, one ye south wth the lands of Battailestowne This land will Beare wheat and Barly with Good mending good Pasture for Cowes & horses.

The Proprietors names & Qualifications	The Denomination of each parcill of land	The number of Ac. by estimation	Qua. quan	The lity & tity of le land	The unprofitable Land	The Lessees & mortgagees interest	The value in yeare 1640
Nich: Loftus Esqr. English Protestant	In Feathard	Five hnudred & forty Acre & halfe	Mead. Arab. Past.	010:00 490:00 040:00 ¹ 2			50:00:00
Tho. Redmond Irish Papist	In Feathard	forty Acr.	Mead Arab. Past.	001:00 034:00 005:00			07:10:00
John Laffan Irish Papist	In Feathard	seaven and thirty Acr.	Mead Past. Arab.	001:00 006:0 030:00			07:00:00
James Lewis Irish Papist	In Feathard	six Acr, and a halfe	Mead Arab.	000:02 006:00			00: 00: 10
Rich Keating Irish Papist	In Feathard	Twenty Acr.	Ara. Past.	012:00 008:00			02:10:00
James Sutton Irish Papst	In Feathard	Twenty Acr.	Ara. Past	012:00 008:00			02:10:00
Patr. White Irish Papst	In Feathard	Twenty Ac.	Arab Past.	012:00			02:10:00
			684	Acr. 1			73:00:00

Meadow 0016

Tentern Parish

THE DISCRIPTION OF ITS MEETES AND BOUNDS

The said Parish is scituated tenn myles south west from the Castle of Wexford in which Parish are the Towneshipps of Tenterne, Saltmill, Kerran, Garrycullen, Tallagh, Coromore Ballyhackbegg and St Leonard This Parish is bounded viz Polans wood Part of the lands of Keraine being the northeast point of the lands of the said Parish and neerest to ve said Castle of Wexford, takes its extent south along the said and slime ground a large Myle to ye Brooke of Saltmill this Brooke is an inlett flowing from the Harbour of Banno to ye Mannor Castle of Tenterne wch is about halfe a myle wthin the Continent. From ye said Brooke ye Lands of Saltmill extends further due south Halfe a myle to a small Streame falling into ve salt water deviding this Land And the land of Gurtens in ye Parish of ffeathard, thence salt mill Land extends due west halfe a myle to ye lands of Tenterne. Thence Tenterne Lands extends

A Myle north to the foard Called Aghanslentagh thence ye Lands of Coromore extends due north west to ye foard Called Miltowne foard thence the said Lands extends north East and by East a Large mile to another foard one a brooke wch Runns from the Moors and Boggs Lyeing North, from this foard the Land of St Leonard Extends halfe a mile Due north to a tufft of Bushes where severall wayes from East, West, North, and South meets Comonly Called ye Crosse of Taylors Towne Thence by the Lands of St Leonards a guarter of a Myle to ye foard Called Willy's:ford Dividing this Parish and the Corporation of Clamin. Thence due east by the Lands of Ballyhackbegg and Tallagh about a myle to ye woods Called Polands wood one ye Lands of Kernan first Above mentioned, from whence runn A small Brooke tributeing to ye ocean at the Harbour of Banno afforesaid

	The Proprietors names and qualifications	The Denomination of each parcell of Land	The number of Acres by estimation	The Qualitie and quantitye profitable L	of Lands	The Lessees and mortgagees Interests	The value in yeare 1640
A large castle	Sr Caesar Colclough	Tenterne towne 2. Pl. land ‡	Two hundd threescore & ten Acr.	Arab. 150 Past. 116	2:00 0:00 6:00 2:00		40:00:00
	English Protestant	Keran I. Pl. Land & ½	One hundred & fourescore Acres	Arab. 139 Past. 032	1:00 9:00 2:00 8:00		16:00:00
			450 . Acr'	-			56:00:00

TENTERN PARISH

The Proprietors names and qualifications	The Denomination of each Parcell of Land	The number of Acres by estimation	qualit	he tie and tity of le lands	The unprofitable lands.	The Lessees and mortgagees Interest	The value in ye yeare 1640
	Saltmill 🛔 Pl. land	Ninescore & tenn Acres	Mead. Arab. Past.	001:00 172:00 017:00			18:00:00
	Garyculen 1. Pl. land.	Sixscore Ac.	Ara: Past.	114:00			16:00:00
Sr Caesar Colclough	Corromoore 1 Pl. Land	sixscore Acres.	Arab. Wood	119:00 001:00			16:00:00
English Protesnt	Talagh 🛔 Pl. land	fourescore & ten Acr.	Arab. Past.	050.00 040:00			12:00:00
-	Bally Hackbegg 3 Pl. land	ninescore Acres	Mead. Arab. Past.	001:00 166:00 013:00			8:00:00
	St Leanord I pl. land 1/2	ninescore Acres.	Arab. Past	096:00 084:00			16:00:00
		880 .Acr'. 1				1 1	90:00 00

The number of Acres in this Parish is one thousand three hundred and thirty	} Whereof	Meadow	0308 }	In all 1330 Acr	
--	-----------	--------	--------	-----------------	--

Kenegh Parish

THE DESCRIPTION OF ITS MEETS AND BOUNDS.

The said Parish lyeth south west from ye Castle of Wexford ten myles, and hath the Towneshipps of Keneigh, Ballycullan, Cooleroe, Balerowane, Ballywoollen, Balis-towne, Balliegowe, Boorkes, towne, Taylerstowne, and Tullowstowne, ye neerest on wch one the east to ye said Castle of Wexford is Taylerstowne, the lands whereof extends frome Taylerstowne foard wch is one ye River of Awinduffe south about a quarter of a myle Thence due West to ye lands of Ballenrowan to a foard about a myle wch foard is one a Brooke dividing ye lands of Garrycullen from Ballyrowan, from ye said Brooke and foard ye lands of Keneigh extends due west a large mile to Milltowne foard Thence due east the lands of Milltowne extends a quarter of a myle By a Brooke thence ye said lands extends northwest halfe a myle to ye lands of Balistowne Thence Balistowne lands northwest three quarters of a myle to ye lands of Brookestowne

wch lands also extends northwest halfe a myle to ye Chappel of Drylestowne, wch divids this Parish from Dunbrodie Parish, from ye said Chappel by the lands of Tullowestowne about a myle extends north east to the lands of Ballycullane, at the Place called Casway=Stuck wch is a Casway about 50 yards in ye length divideing this parish from ye Parish of Awindiffe from ye said Casway East North East halfe a myle ve Lands of Ballyculane and Ballyrowane extends to a Lough called Loughmooma signifiing the lake of overthrough this lake takes its name from a feild adjoyneing where a fight and overthrow hath been given) from ye said lake north east to ye River of Blackwater alias Awindiffe halfe a myle thence the lands of Taylors towne due east by ye said River to ye ford of Taylerstowne where wee begun.

¹The figures 880 underlined and "So" written in margin.

IO

The proprietors names & qualifications	The denominacion of each parcel of land	The number of Acres by estimation	The quality and quantity of pfitable Lands	The unprofitable lands	The Lessees and mortgagees Interests	The value in ye yeare 1640
	Keneigh ½ Pl. Land	Threescore Acres	Mead. 001:00 Arab. 030:00 Past & 024:00 Bogg f	Redbogg 05:0		[£] 00:00:00
Sr Caesar Colclough English Protestant.	Ballencullane	Threescore Acres	Arab. 031:00 Past & 024:00 Bogg J	Redbogg 05:0		10:00:00
	Coolroe 1 Pl. Land	One hundred & twenty Ac.	Mead 002:00 Arab. 078:00 Past & 040:00 Bogg }	Redbogg o6.0		20:00:00
-	Ballenrowan 1 Pl. land	One hundred & twenty Ac.	Arab. 081:00 Past & 033:00 Bogg }		2-3	20:00:00
-	$\begin{array}{c} \text{Milltowne} \\ \frac{1}{2} \text{ Pl Land.} \end{array}$	Threescore Acres	Ara. 051:00 Past. 009:00			09:00:00
		420 Acr.				69:00:00

KENEIGH PARISH

The Aforesaid Lands weire in ye yeare 1640 held as ye Inheritance of ye said Sr Caesar Bounded on ye West wth ye lands of Miltowne, one ye north wth ye Lands of Shilbeggan & Ballynegry one ye north Cooleroe, & Ballenculane, wth ye lands of Rathumney one the east Ballenrowan wth Taylers Towne Land one ye south Keineigh Land wth ye Lands of Garrycullen.

Thes Lands will most part yield wheat, oates, Barly wth good mending & indifferent good Pasture.

The Proprietors names & qualifications	The Denomination of each parcill of Land	The number of Acres by estimation	Quali Quan	'he ty and tity of ble Land	The unprofitable Land	The Lessees and mortgagess interest	The Value in ye yeare 1640
Nich: Loftus Esqr English Protestant	Balistonwe 1 Pl. land	One hundred and twenty Acr.	Arab: Past.	100:00 020:00	-	12.15	13:00:00
FIOLESLAIL	Ballygowe 1 Pl. land	Threescore Acres	Arab. Past Wood	050:00 007:00 003:00	R		07:00:00
		180 Acres	mood	005.00	and the second second	1.2.3.	20:00:00

The said Lands weire in ye yeare 1640 held as ye Inheritance of ye said Nich Loftus Bounded on ye West wth ye lands of Shilbegan one ye north wth Tullowestowne & ye Lands of Boorketowne one ye East wth ye Lands of Milltowne & on the south with ye Lands of Ballenery Ballyveroge : yield all sorts of Corne and good for Pasture

Rich: Synnott Irish Papist	Boorkstowne I Pl. land	One hundred & twenty Acr.	Mead. Arab. Past	001:00 100:00 019:00	16:00:00
	N	120 Acres		and the second second	and the state of the local

The said Lands weire in ye yeare 1640 held as ye Inheritance of ye said Synnott

Bounded one ye West with ye Lands of Drilstowne in Dunbrody Parish one ye north with ye lands of Rathumny one ye east with ye Lands of Balgowe, one ye south with ye lands of Shilbegan, good ground for all sorts of Corne, and is also good Pasture.

A small Castle out of Repare.	James Rochfort Irish Papist	Taylerstowne I Pl. Land	one hundred & twenty Acr.	Mead. Arab. Past	001:00 100:00 019:00	18:00:00
riepare.			120 Acres	-	-	

The said Lands weire in ye yeare 1640 held as ye Inheritance of ye said Rochfort bounded one ye east wth ye River of Awinduffe alias Blackwater, one ye south wth ye lands of S^t, Leonard one ye West with ye lands of Ballenrowan, one ye north wth ye lands of Yeoltowne, this will yeald wheat and oates with mending, and is indifferent Good Pasture

Walter Whitty Irish Papist	Threescore Acres	Arab. Past	058:00 002:00	08:00:00
11-1-1	60 Acres			

The said Lands weire in ye yeare 1640 held as ye Inheritance of ye said Whitty Bounded on ye West wth ye lands of Coole, one ye north wth ye lands of Drilstowne & Brookstowne one ye east wth ye lands of Ballygowe, one ye south wth ye lands of Shilbegan this will yeald oates and Rye, and is good Pasture.

The number of Acres in this Parish are nine hundred $\left.\right\}$ where of	Arable Pasture Mead Wood Bogg	679 197 005 003 016	In all 900 Acres.	
---	---	---------------------------------	-------------------	--

Awenduff Parish

THE DESCRIPTION OF ITS MEETES AND BOUNDS

This Parish is from ye Castle of Wexford West, tenn myles and hath ye Tonweshipps of Yeoltowne, Booley, Ballygarvy, Rathnageeragh, Nash, Clonagh, Dunmane, Garryduffe, Rathumny and Ballitarsny; The neerest of wch on ye East, is ye Church of Awinduffe, from thence the Land of Yeoltowne extends about halfe a myle east, thence ye said Lands extends West to ye Lough Called Lough Moma formerly mentioned in ye description of Keineigh Parish; thence ye said lands of Ballynrowane and Ballenculane Extends Northeast to ye Casway Called Casway stuck wch is about 60 yards in Length dividing this Parish from Kenneigh Parish, from thence halfe a myle West ye Lands of Ballinrowane extends to ye Lands of Ballitarsnry thence ye said lands extends farther West halfe a myle to ye lands of Rathumny at ye edg of ye moore Called Redd Moore thence the said lands of Garriduff extends north a mile to a Bogg and Woodland at ye Place called Polecleoran; thence ye said Lands Extends further about threequarters of a mile due north thence ye Lands of Dunmane extends

farther north halfe a myle to ye River called Aghclamane River thence by the said River East a quarter of a mile, thence ye Lands of Nash extends threequarters of a myle to ye Casway Called Casway Coolekisse wch is about a 100 yards in Length dividing this Parish from Bantry from ye said Cashway ye lands of Nash extends farther to ye water of Awinduff alias Blackwater : thence by the Lands of Awinduff Rathnageeragh Land extends Northeast about a myle and a quarter to ye foard called Aghvallyvackasse, wch divids this Barrony from Shilmalire from yt foard ve said Land extends southeast Close one ye North side of the High Rock called Carrigduoge three quarters of a myle, thence the said Lands extends due south to ye aforesaid River of Awenduffe, thence by the said Water due east, ye Lands of Nash aforesaid extends a quarter of a Mile to ye Lands of Ballygarvy wch lands Extends a mile due east also thence the Lands of Booly due east a mile to ye Church of Awinduffe Alias Blackwater where we begun ye Bounds of this Parish.

13

PARISH OF AWENDUFF

AWENDUFF PARISH

		and the second second	Internet he	a second Ch			
Mi to	The Proprietors names & qualifications	The Denomination of each Parcil of land	The number of Acres by Estimation	The Quality and quantity of profitable Land	The unprofitable Land	The Lesees and mortgagees Interest	The Vallue in ye yeare 1640
The second		Yeoltowne 1 Pl. land	Two hundred & forty Acr.	Ar: 209:00 Pas. 031:00	The As		30:00:00
A ruind Castle		Booly 3 Pl. Land	Three & three- score Acr.	Med. 003:00 Ar. 317:00 Pas & }030:00 Moore }	Redmore 10.00		50:00:00
A decayed Castle		Ballygarvy 2 Pl. land	Two hundred & forty Acr.	Med 002:00 Pas 040:00 Ar 198:00			30:00:00
A decayed Castle	Sr Caesar Colclough Engl:	Ranageeragh 2 Pl. land	Two hundred & forty Acr.	Ar. 138:00 Pas. 042:00	Rocke 60 Ac	a El	30 00:00
A decayed Castle	Protestnt	Nash 3 Pl. land	Three hundred & threescore Acr.	Med. oo1:00 Ar. 279:00 Pas & 080:00 Moor	ALC: N	A montes	60:00:00
		Clonagh [§] Pl Land	Fourescore and tenn Acr.	Ar 045:00 Pas. 045:00		- Calledia.	08:00:00
		Dumane 1 Pl. land & ‡	one hundred & fifty Acr.	Med. 002:00 Ara. 078:00 Past & 065:00 Bogg }	Red Moore o5 Ac.	inter and	26:00:00
-		Garryduffe I Pl. land	One hundred & twenty Ac.	Med. 002:00 Ar. 078:00 Past & 040:00 &more }	and The Part		16:00:00
A ruind castle		Rathumny 2 Plo. Land.	Two hundred & forty Acr.	Med. 002:00 Ara. 165:00 Pas. 020:00 Wood 003:00	redmoore 50 Ac.		42:00:00
-		Ballytarsny 1 pl. la:	One hundred & twenty Acr.	Ar. 090:00 Pas & 020:00 bogg }	redmore 10 Ac.	-	
_		and the second	2160 Ac.				292:00:00

The said lands weire in ye years 1640 held as ye Inheritance of Sr Caesar Colclough Barronet. Bounded as in ye foregoing description of the Parish in Generall. The said lands ae indifferent good for all sorts of Graine and Pasture.

. ...

The number of Acres in this Parish are two thousand one hundred and sixty	whearof	Arable Pasture Meadow Wood Bogg Moore	0413	}	In	[all]	2560 Acres ¹	

¹Quaere 2,160 acres,

14

Clamyne Parish

THE DESCRIPTION OF ITS METES AND BOUNDS

wood thence due north a mile to a foard called of Clamine Aforesaid

The Parish of Clamyne lyeth from ye Castle Willis-foard deviding also this Parish and the of Wexford southwest tenn miles, the neerest Parish of Tenterne, thence ye Lands of Arcklow part of ye said Parish Northeast is ye Abby of takes ther extent about 200 yards West thence St. Augustine where ye said Lands takes ther due North about a quarter of a Myle to ye water extent southeast for halfe a myle thence due south of Awinduffe otherwise called Blackewater, thence halfe a myle thence southwest halfe a myle to a due east a large Mile bounded with ye same small Brooke where ye salt water Ebbs and fflows River, dividing ye said Land one ye North east, wch Brooke devides this Parish and ve Parish of from the Parish of Ross=Garland in Shillmalvre Tenterne, Gliding by a wood called Poulands- and so to ye Abby of St. Augustine In the Parish

The Proprietors names & qualifications	The Denomination of each parcil of land	The number of Acres by Estimation	Quali	tity of	The unprofitable Lands	The Lessees and mortgagees Interest	The vallue in ye yeare 1640
Sr Caesar Colclough Eng. Protest ^{nt}	Clamine I Pl. la: & ½	One hundred & fourescore Acres	Ara. Past.	050:00 130:00			06:00:00
Tho: Cullin Irish Papst	Clamine 2 pl. land	Two hundred & forty Acr.	Ara. Past.	189:00 051:00			07:00:00
	Clamine	fifteene Acres	Ara. Past.	002:00 013:00		1	00:10:00
	names & qualifications Sr Caesar Colclough Eng. Protest ^{nt} Tho: Cullin	names & qualificationsof each parcil of landSr Caesar Colclough Eng. ProtestntClamine 1 Pl. la: & $\frac{1}{2}$ Tho: Cullin Irish PapstClamine 2 pl. landClamine ClamineClamine 2 pl. land	names & qualificationsof each parcil of landAcres by EstimationSr Caesar Colclough Eng. ProtestntClamine 1 Pl. la: & 1/2One hundred & fourescore AcresTho: Cullin Irish PapstClamine 2 pl. landTwo hundred & forty Acr.Clamine i fifteene Acres	names & qualificationsof each parcil of landAcres by Estimationquant ProfitalSr Caesar Colclough Eng. Protest ⁿ¹ Clamine 1 Pl. la: & $\frac{1}{2}$ One hundred & fourescore AcresAra. Past.Tho: Cullin Irish PapstClamine 2 pl. landTwo hundred & forty Acr.Ara. Past.Clamine $\frac{1}{8}$ Pl. landTwo hundred & fifteene AcresAra. Past.	names & qualificationsof each parcil of landAcres by Estimationquantity of Profitable LandSr Caesar Colclough Eng. Protest ^{nt} Clamine 1 Pl. la: & $\frac{1}{2}$ One hundred & fourescore AcresAra. Past.050:00 Past.Tho: Cullin Irish PapstClamine 2 pl. landTwo hundred & forty Acr.Ara. Past.189:00 Past.Clamine $\frac{1}{8}$ Pl. landfifteene AcresAra. oo2:00 Past.002:00 Past.	names & qualificationsof each parcil of landAcres by Estimationquantity of Profitable LandLandsSr Caesar Colclough Eng. ProtestntClamine 1 Pl. la: & 1/2One hundred & fourescore AcresAra. Past.050:00 Past.Ara. 130:00Tho: Cullin Irish PapstClamine 2 pl. landTwo hundred & forty Acr.Ara. past.050:00 Past.Ara. 130:00Clamine 1 Pl. landClamine & fifteene AcresTwo hundred Ara. Past.Ara. 051:00	names & qualificationsof each parcil of landAcres by Estimationquantity of Profitable LandLandsmortgagees InterestSr Caesar Colclough Eng. ProtestntClamine 1 Pl. la: & 1/2One hundred & fourescore AcresAra.050:00 Past.T30:00Tho: Cullin Irish PapstClamine 2 pl. landTwo hundred & forty Acr.Ara.189:00 Past.013:00Clamine 1 Pl. landImage: clamine fifteene AcresTwo hundred Ara.Ara.189:00 Past.100

CLAMYNE PARISH

16

The Proprietors names and qualificacons	The Denomination of each parcel of land	The number of Acres by Estimation	The Quality and quantity of profitable land		The unprofitable Lands	The Lessees and mortgagees interest	The value in ye yeare 1640
Wm. Sutton Irish Papist	In Clamyne I pl. Land & $\frac{1}{2}$	one hundred & fourescore Acres	Ara Past	100:00 080:00			06:00:00
Marcus Synnott Papist	In Clamyne 7 Acres.	Seaven Ac.	Past	007:00			00:05:00
James Rochfort Ir Pap st	in Clamyne Eighteen Ac.	Eighteene Acr	Ara Past.	005:00 013:00			03:00:00
Rich. Sutton Rob [‡] Nevill Ir. Paps ^{s‡}		fifteene Acres	Ara. Pas.	006:00			02:00:00

PARISH OF KILMAKEA

	James Barry Ir. Papist	18 Acres	Eighteene Ac.	Ara. Past.	010:00 008:00	01:00:00
	Jn Devereux Ir. Papst	five Acres	five Ac.	Ara. Past.	002:00 003:00	00:05:00
A Decayed Castle	Mathew Rochfort Ir. Papst	Fourth part of a pl, land	Thirty Ac.	Ara. Past.	005:00 025:00	00:01:10
	Nich. Deverex	18 Pl. land	fifteene Ac.	Ara. Past.	004:00 011:00	00:12:00
	Jn Chevers Irish Papist	7 Acres	seaven Ac	Ara. Past.	001:00	00:00:10
	Edw: Siggins Ir. Papists	7 Acres	seaven Act.	Ara. Past.	002:00 005:00	00:10:00
	James Dulan Irish Pap [‡] .	7 Acres	Seaven Ac.	Ara Past	003:00 004:00	00:10:00
	Sr. Caesar Colclough	Arkloe 1 Pl. land	Thirty Ac.	Ara Past.	028:00 002:00	02:10:00
	Jn Sutton Irish Pap st	Arklow ‡ Plow Land	Thirty Ac.	Ara. Past.	028:00 002:00	02:10:00
			369 Ac.		and the second	21:02:00

Eilmaka² Parish [Kilmakea]

THE DESCRIPTION OF ITS METES AND BOUNDES.

Wexford at ye neerest part therof wch is Ballykeorogebegg 13 miles, this Parish hath ve towneships of Great Iland Price Haggard Horses Wood, Ballynemona, Ballyhobber, Ballyne Kilmanoge and Ballykerogebegg the lands whearof extends west a quarter of a myle to ye Lands of Horse Woode wch land extends farther west to ye Land of Kilmanoge halfe a myle thence south west Crossing the slime to ve firme Land of Greate Iland about halfe a myle, thence southwest from ye point of ye Iland about a myle to ye

Kilmakea Parish is scituated from ye Castle of other Point of ye Iland thence being the northwest point about two miles so Crossing the water and slimes about 60 yards to ve Lands of Ballyverney wch Land extends due east a mile to ve land of Price Haggard, wch land extends further east about a myle and a quarter thence south east about a guarter of a myle to ye lands of Ballyhobber thence further south East to the Lands of Ballykerogebegg two miles, at ye Place caled, Ceanpoyle wheare one ye lands of Ballykergebegg wee began ye bounds of this Parish.

			KILMAKEA	PARISH			L
	The Proprietors names and Qualifications	The Denomination of each parcell of Land	The number of Acres by Estimation	The Quality and quantitie of profitable land	The unprofitable Lands	The Lessees & morgagees Interest	The value in ye yeare 1640
A Large Castle	The Ea: of Ormond	Greal Iland 1 pl. land.	One hundred & twenty Ac.	Mead. 002:0 Arab. 118:00			25:00:00

¹The word seaven underlined in text and "So" in margin.

²The letters Eil in this name are underlined in text and "So" written in margin.

181

Wm Sutton Ir. Papist	Great Iland I pl. land	9ne hundred & twenty Acr	002:00 118:00	25:00:00
		240 Acr.'	The second second	50:00:00

Th said lands of Great Iland was in ye year 1640 held as ye Inheritance of ye Earle of Ormond and ye said Wm Sutton Iri. Papist in part between ym.

Bounded about by natures bounds, ye water, as in ye Generall description of ye Barony and is fertil for all sorts of Corne, and Good Pasture for a Competency of all sorts of this Country Cattel.

		KILMAKEA	PARISH				18
The The Denomination names and qualifications of land		The number of Acr by Estimation	Acr by Quality and quantity of		The The Unprofitable Lessees and mortgagees interests		The value in ye yeare 1640
Wm Sutton Ir. Papist	Price haggard 1 pl. land	One hundred twenty Ac.	Mead. Arab. Past.	001 00 110 00 003 00		10	25:00:00
_	Horsewood 1 plo, land.	Threescore Acres	Ara Past.	059 00 001.00	1.0001.0		15:00:00
	Ballynemony 1 pl. la:	one hundrd & twenty Ac	Arab. Med. Past.	115:00 003:00 002:00			20:00:00
13000	Ballyhobber	Threescore Acres	Arab. Bog Wood	058:00 001:00 001:00	-	2:2	04:00:00
		360 Ac.					64:00:00

The Aforesaid Lands weire in ye yeare 1640 heald as ye Inheritance of Wm. Sutton Ir. Papist. Bounded on ye West from ye Casway of ye Great lland to ye place called ye White Stone due north a large myel thence due east halfe a myle to ye Casway of Ballykerogmore, Thence south to ye Pill of Dunbrody a myle thence by ye said Pill southwest halfe a myle thence north west to ye Caseway of Great Iland aforesaid this reputed good for all sorts of Corne and Good Pasture.

KII	MA	KEA	P/	RISH	

Gerrot Sutton Irish Papist	Ballyverny I pl. land	one hundred & twenty Acres.	Arab. Past.	112:00 008:00	20:00:00
and the second second	in a set of the set of the	120 Ac.'		at the Later	20:00:00

The said Land is bounded one ye West with ye harbour of Ross one ye north with ye lands of Palemaloe¹ one ye East wth ye land of Price hagard, one ye south wth ye Land of Kilmanoge and Price haggard.

Edmond Curtes Irish died Anº 1640 Protestant	Kilmanoge ½ pl. land.	Threescore Acres	Mead. Arab. Past.	001:00 057:00 002:00	15:00:00
Fiotestant		60 Acr.	NOT	0	15.00 00

The said Lands weire in ye yeare 1640 held as ye Inheritance of Edmond Curtes bounded one ye East wth ye Land of Horsewood one ye south with ye Pill or in lett from ye Harbour, on ye west with another Pill from ye Harbour on the north with ye lands of Price haggard and Ballynemony Good soil for all kind of Graine and also good Pasture

The number of Acres in ye said Parish are nine hundred & sixty	}	whearof	Arable Pasture Mead Bogg Wood	031	In	all	960	Acres ²	
			1 11 11 1		· · ·	1. 10		1.	

¹This placename is underlined in text and "So" written in the margin.

²This summary should have appeared after the next item the areas of which would appear to have been included in total given here.

PARISH OF WHITECHURCH

The Proprietors names & qualifications	The Denomination of each parcell of land	The number of Ac by estimation	The quality & quantity of profitable land	The unprofitable Land	The Lessees & mortgagees interest	The value in ye yeare 1640
Maler Fitzharis Irish Papist	Ballykerogbegg I pl. la $\frac{1}{2}$	One hundred & fourescore Acres	Mead oo1:00 Arab 164:00 Past 015:00			40.00:00
		180 Acr.				40:00:00

The said Lands weire in ye yeare 1640 held as ye Inheritance of ye said Malor fitz harris

bounded on ye east wth ye lands of Ballykerogmore, one ye south with ye brooke or Pill of Dunbrody, one ye west wth ye lands of horswood, and one ye north wth ye said Ballykerogemore and Ballynemony

This land is good for all sorts of Corne and good Pasture.

Whitechurch Parish

THE DESCRIPTION OF ITS METES AND BOUNDS.

Wexford due west 14 miles & consists of ye Towne-shipps of Dunganstowne, Ballycally, White-church Polemaloe, Killoyne, Ballyworoge, Ould Harbour by the lands of Killoyne and dungans-Court Ballyfernoge and Ballenteskin from ye towne to ye Pill of Correstone being about two foard called Aghnamoodane part of ye lands miles and a halfe, thence ye lands of Dunganstowne of Ballyworoge due east a myle and a halfe to points due east a mile and a halfe to ye lands of ye lands of Ballymarkley, thence west and by Ouldcourte, thence ye said lands due North to ye north to ye lands of Ballyworoge aforesaid a myle, place called Abarnacloke two miles from ye said thence due west halfe a mile to ye lands of Ballen-teskin, thence further west about a myle to ye myle and halfe to ye foard called Aghnamoodane place called Rathfulke one ye Lands of Ballycally, above specifide where we begun ye bounds of this thence due south about a quarter of a myle to ye Parish, ye same being the nearest part one ye east Lands of Ballefernoge thence south and by west to ye aforesaid Castle of Wexford

This Parish is scituated from ye Castle of about a mile and a halfe to Polemalo. Thence

WHITECHURCH PARISH								
The Proprietors names & qualifications	The Denomination of each parcell of Land	The number of Acres by estimation	Quali Quan	The ity and atity of ble land	The unprofitable Land	The Lessees and mortgagees Interest	The value in ye yeare 1640	
-	Dunganstowne 2 pl. land	Two hundred forty two Acres	Mead. Arab. Past.	004:00 210:00 028:00			50:00:00	
	Bally - Cally I pl. land	One hundred & twenty Ac.	Mead Arab.	008:00			25:00:00	

Arthur Keating Ir'. Papist	Whitechurch	Threescore Acr.	Arab.	060:00	15:00:00
	Polemaloe $\frac{1}{2}$ pl. land	Threescore Acres	Arab. Wood	056:00	15:00:00
		482 Acr.			105:00:00

The Above said four parcills weire in ye yeare 1640 held as ye Inheritance of Arthur Keating.

Bounded viz, Dunganstowne land from ye Pill of Coriston due east 3 miles to ye Lands of Bellycally, thence southeast to ye Lands of Palmaloe¹ a mile, thence along ye said Lands to ye Harbour of Ross halfe a myle, thence along by ye said Harbour due north about two myles and a halfe to ye aforesaid Pill of Correstowne. The lands are good for all sorts of Graine with healp and mening² and Indifferent good Pasture.

Wm. Sutton Ir. Papist	Killoyne 1 pl. land Ballyworoge 1 pl. land.	Threscore Acres one hundred & twenty Ac.	Mead. Arab. Arab. Past.	001:00 059:00 116:00 004:00	Wast	10:00:00
		180 Acr'.				10:00:00

The Lands of Killoyne & Ballyworoge were held in ye yeare 1640 as ye Inheritance of Wm. Sutton. The Lands of Killoyne is bounded one ye west with ye harbour, on ye north with Dunganstowne land, on ye east with ye lands of Ballycally, one ye south with ye Lands of Polemaloe, Ballyworoge lands is bounded on ye north with ye Lands of Ballylane, one ye east with ye Lands of Tolleraight south with ye Lands of Aclare, West with ye Lands of Ballentesken ye said lands are good for all sorts of Corne and good Pasture.

			WHITECHURCH	PARISH				21
	The proprietors names & qualifications	The Denomination of each parcill of land	The number of Ac. by estimation	Qual quan	he ity & tity of ole Lands	The unprofitable Lands	The Lessees and mortgagees interests	The value in ye yeare 1640
A Castle	David Sutton Irish Papist	Ould Court I pl. land	one hundred & twenty Ac.	Mead. Arab. Past.	004:00 100:00 012:00	4 Acres		25:00:00
				1 450. 012.00				25:00:00

The said lands weire in ye yeare 1640 held as ye inheritance of ye said David Sutton.

Bounded on ye north west with ye Castle and Lands of Stokestowne one ye north with the Lands of Ballycally Graige in Bantry east with ye lands of Bellentesken, south with ye Lands of Ballycally, and one ye west with ye lands of Dunganstowne.

This Land is Good for most sorts of Graine, and Good firme Pasture.

 Edm. Prendergrast	Ballyfernoge	Threescore Acres	Mead. Arab. Past. Wood	001:00 050:00 008:00 001:00	15:00:00
Ir' Papist	Ballentesken I pl. land	one hundred & twenty Acr'.	Mead Ara. Past.	001:00 100:00 019:00	20:00:00
11		180 Acr'.	1		35:00:00

The Lands of Balifernoge & Ballentesken weire in ye yeare 1640 held as ye Inheritance of Edm. Prendergast. Ballyfernoge is bounded one ye north wth ye lands of Whitechurch east wth ye Lands of Ballybrazell, south wth ye Lands of Ballyhobber West with ye Lands of Price haggard, Ballentesken is bounded one ye north with ye Lands of Ballylane in Bantry. East wth ye Lands of Ballyweroge; south with ye lands of Ballycally; west with ye Lands of Ouldcourt this Land is indifferent good, for all sorts of Corne and good pasture.

The number of Acres in this Parish are nine hundred sixty two	whearof	Past. o Mead. o Wood o	71 In all 962 Acre	s
---	---------	------------------------------	--------------------	---

¹This place-name underlined in text and "So" written in margin. ²Underlined in copy and "So" in margin; *quaere* mending.

Bally Brazel Parish

THE DESCRIPTION OF ITS METES AND BOUNDS.

The said Parish is scituate from Wexford 14 mile due West, and hath therein ye Towneshipps of Ballysopp Ballybrazell & Aclare ye Mille of Aclare being ye neerest part east of ye said Parish, to ye said Castle of Wexford, whence ye Land Extends west and by south a myle and a halfe to ye Land of Ballysopp Thence ye lands of Ballysopp about halfe a myle west. to ye Lands of Ballybrazell wch Lands extends further west a Large mile, to ye Place Called Bokerard thence 22

the said Land extends North and North West, about a mile and a halfe to ye Lands of Ballysopp, wch Lands of Ballysopp extends due east a quarter of a mile to ye Lands of Aclare, thence ye Lands of Aclare extends further due east to ye Mill of Aclare about a mile and a halfe; wheare wee begun and Conclude ye bounds of this Parish.

The proprietors names & qualifications	The Denomination of each percill of land	The number of Ac by Estimation	The Quality & quantity of profitable lands	The unprofitable Lands	The Lessees and mortgagees Interests	The ualue in ye yeare 1640
John Sutton Irish Papist	Ballysopp 1 pl. land	Threescore Acres	Mead. 001:00 Arab. 056:00 Past. 003:00			[£] 15:00:00
		60 Acres				15:00:00

BALLY BRAZEL PARISH

The said lands weire in ye yeare 1640 held as ye Inheritance of John Sutton Ir. Papist.

Bounded one ye East with ye Lands of Aclare one ye south with ye Lands of Ballykeroge more west with ye Lands of Ballybrazell, North with ye Lands of Ballentesken.

This Land will yeild wheat, Rye, oates and Blackecorne is also good firme Ground.

Wm. Sutton Irish Papist	Ballybrazell 1 pl. land	one hundred & twenty Acr.	Mead Arab. Past.	001.00 117:00 002:00	20:00:00
		120 Acr'.		- ALT	20:00:00

The said lands weire in ye yeare 1640 held as ye Inheritance of Wm. Sutton Ir. Papist.

bounded on ye south with ye Lands of Ballykerogemore, one ye West with ye Lands of Ballyhobber, one ye North with ye Lands of Ballyfernoge; one ye east with ye Land of Ballysopp. This Land is of ye Nature a fertility of ye above said Lands of Ballysopp.

The Proprietors names & qualifications	The Denomination of each percil of land	The number of Acr. by estimation	Qual quan	The lity & tity of ole Lands	The unprofitable Lands	The Lessees and mortgagees interest	The value in ye yeare 1640
Wm Sutton Irs. Papst	Aclare I Pl. land.	one hundred & tenty Acrs. ¹	Mead. Arab. Past.	003:00 113:00 004:0	Test -		30:00:00

Aclare lands aforesaid weire in ye yeare 1640 held as ye Inheritance of Wm Sutton

bounded on ye east with ye lands of Tolleraght; one ye south wth ye Lands of Garryduffe and Ballykerogemore, one ye West with ye Lands of Ballysopp, north wth ye Lands of Ballentesken and Ballenworoge. This High firme Land good for wheat, oates & Rye, & good Pasture.

The number of Acres in this Parish are three hundred	<pre>whearof</pre>	Arable Pasture Meadow	 In all 300 Acres.	
	and the second sec			

'Underlined in text and "So" written in the margin.

Carnagh Parish

THE DESCRIPTION OF ITS MEETS AND BOUNDS

within ye Barrony of is scituat from ye Castle of Wexford due west 13 miles, being ye Towneshipps of Ballykerogemore, Aclamaine and Tolleraght, ye neerest part therof east is ye Casway of Coolekirke, one ye Lands of Tolleraght, whence ve Land extends due south a full mile, thence due west about a quarter of a myle to ye Lands of Aclamane, wch Land extends further due west to ve foard of Glasgany a full mile, From ye said foard the Lands of Ballykerogemore extends south and by West two miles to ye place called Monygowe wch Land further extends West to ye

That part of ye Parish of Carnagh wch Lyeth Caseway of Ballykerogemore a mile; Thence ye Lands of Ballykerogemore North and by east two miles to ve Place called Barons Land thence due east ye lands of Aclaman a mile and a quarter to ve Brooke of Aclaman wch bounds on ye north. From ye said brooke due north to ye Land of Tolleraght extends about a mile and a halfe to ve foard Called Aghaley me or Leapford Thence ye said lands extends further north and by east about halfe a mile, thence ye said Lands due east about halfe a mile to ye Caseway of Coolekirke, where Concluds the bounds of this part of the said Parish.

24

CARNAGH PARISH

	The proprietors names & q'alifications.	The Denomination of each percil of land	The number of Acr. by estimation	Qualiquan	he ty and tity of ble Land	The unprofitable Lands	The Lessees and mortgagees Interests	The value in the yeare 1640
A Large Castle Wm Sutton Irish Papist	Ballykerogemore	Threescore Acres.	Mead. Arab. Past.	003:00 047:00 006:00		1	20:00:00	
			60 Acres	Wood.	004:00			20:00:00

The said Lands weire in ye yeare 1640 held as ye Inheritance of William Sutton Ir. Papist

bounded by ye Caseway of ye said towne one ye west from ye Lands of Ballyhobber, one ye north, wth ye Lands of Ballybrazell, on ye east with ye Lands of Garryduffe and on ye south wth ye Lands of Ballykerogebegg, this land will yeild wheat, Barly oates and Blackecorne and indifferent good Pasture.

A Castle not in Good repaire	Mathew foord of Dublin Engl. Protest ^{nt}	Aclamane I pl. land	One hundred & twenty Ac.	Mead Arab. Past. Wood.	003:00 047:00 066:00 004:00	20:00:00
reparre	1101651	Toleraght 2 pl. land	Two hundred & forty Acr.	Mead Arab. Past.	013:00 113:00 113:00	45:00:00
			360	Bog	001:00	65:00:00

The said Lands weire in ye yeare 1640 held as ye Inheritance of ye sd Mathew forard.¹

Bounded from ye Barrony of Bantry by ye Caseway of Coolekirke one ye North east from ye said Casway due south a mile to Villers Parke Thence due West a mile and a halfe to ye place called Barnacorsalagh; thence due north about two miles to a foard called Aghaleyme, from ye said foard north and by East about a mile, then ye Land of Tolleragh wch extends likewise a mile due east to ye Caseway of Coolekirke aforesd This Land is good for all sorts of Corne, and Good Pasture for all sorts of Cattle Particularly Cowes.

The number of Acres in this Parish are foure wherof hundred and twenty	Arable 207 Pasture 185 Meadow 019 > In all Wood 009 Bogg 001	420 Acres
--	--	-----------

'Underlined in text and "So" written in margin.

PARISH OF DUNBRODY

Dunbrody Parish

THE DESCRIPTION OF ITS MEETES AND BOUNDES

The said Parish lieth from ye Castle of Wexford ve neerest part therof east being the Coole 13 miles : the furthest part of it West is Ballyhack; The Lands wherof extends northwest a myle to ye Castle of Skeroricke. Thence the Lands of ye Nuge & Saltmill to ye Mannor house of Dunbrody a mile; from ye said Mannor house ye lands extends due east, By ye Pill or Inlett to ye Pass Called Keinpoile; from ye said Pass ye Land of Ballyvelick & Tinknicke extends a mile northeast to ye foard of Aghnakerney a mile, from ye said foard due east ye Lands of Coole and Tinknicke extends due east to ye Chapell of Drilstowne about a myle Thence due south and by east about a mile and a halfe; Thence ye Lands of Coole & Shilbeggan, to ye foard of Aghadremerry wch foard meeres wth ve Parish of Feathard south, and wth ve Parish of Keneigh east, From ve said foard, ye lands of Shilbeggan and Battlestowne extends a mile due south, a mile West of this foard about 200 yards, stands ye Castle of Battlestowne and Ballygowe from ye said foard by ye Lands of Battelstowne and Balligowe, south a mile to ye foard Comonly Called Pull-for thence due West by ye Lands of Ballygowe & Clonlard a quarter of a mile thence by ye Lands of Clonlard & Kilbride to Loughnamonymoore north a quarter of a mile Thence north by ye Land of Kilbride about a garter of a mile, to ye Casway of Alrush ; Thence due west to ye Brooke of Ballystraw halfe-Thence to Duncannon a quarter of a mile West, Thence West north west by ye Lands of Mercin to ye Land and Castle of Ballyhack two mile: from whence we begun ye said bounds.

_			DUNBRODY	PARISH	I	1 and		
	The Proprietors names & qualifications	The Denomination of each parcell of Land	The number of Acres by estimation	qual	The ity and itity of ble lands	The unprofitable Lands	The Lessees and mortgagees Interests	The Value in ye yeare 1640
A Large Castle	John Etchingham Engl. Protestant	Dunbrody & Ballyvelick I pl. land	one hundred & twenty Acr.	Mead. Arab. Past. Wood	002:00 067:00 027:00 004:00	Rock 020: 00		20:00:00
41	FIOLESLAIL	Tinknicke I pl. land	One hundred & twenty Ac.	Arab. Past.	050 : 00 020 : 00	Rock 050 : 00		20:00:00
			240 Acr.			1		40:00:00
			DUNBRODY	PARISH		37		2(
		Coole I Pl. land	One hundred & twenty Acr.	Arab Past Bogg	075:00 040:00 005:00	25		25:00:00
		Shilbeggan 1 Pl. Land ½	One hundred & eighty Acr.	Arab. Past Bogg	130 : 00 045 : 00 005 : 00		-	30 : 00 : 00
		Battalestowne 2 pl land	Two hundred & forty Acr.	Arab Past	140 : 00 070 : 00	redmore 30		20:00:00
	Jn ^o Etchingham English Protest ^{nt}	Ballygow ½ pl. Land	Threescore Acr.	Arab Past Bogg	040:00 018:00 002:00	N		05:00:00
	1101651	Kilbride & Clonlard I Pl. land $\frac{1}{6}$	One hundred & forty Acr	Arab Past Bogg	090 : 00 040 : 00 005 : 00	uprof. 05 : 0		21:00 :00

187

		DUNBRODY PA	ARISH	14.			26
The Proprietors names & qualifications	The Denomination of each Parcell of land	The number of Acres by estimation	Th qualit quanti profitable	y & ty of	The unprofitable Lands	The Lessees and Mortgagees Interests	The value in ye yeare 1640
	Duncannon $\frac{1}{2}$ plola and $\frac{1}{4}$	ninty acr		065:00	unprof 05.0		20:00:00
	Clonseragh 1 pl. la & 1	Fourescore & ten Acr.	Past o	00 : 08 00 : 00 00 : 00	unprof o1.0		20 : 00 : 00
	Mersine 1 Pl. la	Threescore Acr		050 : 00 010 : 00			10:00:00
	Bally Hack 1 pl land	Threescore Acr.		20:00 20:00 15:00	unpro 05 :0		10 : 00 : 00
[Jn ^o Etchingham English Protest ^{n‡}]	Nuge 🛔 pl la	Nynty Acr.	Past c	074:00 001:00 005:00	T.F.		15:00:00
Tioust	Grainge 1°Pl. 1 & 1	one hundred thirty five Ac		20:00 10:00	Rock &] 5.0 bogg		
	Saltmill ½ pl. la	Threescore ac		22:00 21:00 10:00	Rock 7,0	-	05 : 00 : 00
	Kilheale I pl land & $\frac{1}{8}$	One hundred & thirty five Acr.	Arab 1	002 : 00 120 : 00 013 : 00			22:00:00
	Coleman I Pl. land	One hundred & twenty Acr		060 : 00 060 : 00		to a constant	20:00:00
		1580 Acr.					223:00:00
		DUNBRODY	PARISH	1			27
	Rowstone I pl. land	one hundred & twenty Acr.		002 : 00 080 : 00 038 : 00			20 ; 00 : 00
Jnº Etabingham	Bodderane 1 pl. land	One hundred & twenty Acr'.		090 : 00 030 : 00	. 57		20:00:00
Etchingham English Protest ¹	Rams=Grainge 2 pl. land	Two hundred & forty Acr'.	Past. o	200 : 00 035 : 00 005 : 00	1 the		40 : 00 : 00
	Corromoore 1 pl. land	One hundred & twenty Acr'.	Arab. c	003:00 080:00 037:00			20:00:00
	Haggard & Ballymadder 1 pl. la 🛓 pt.	one hundred & threescore Acr',	Arab. D Past. c	002 : 00 120 : 00 030 : 00 004 : 00	redmore 04 : 00	·	20:00:00
		760 Acr'					120:00:0

DUNBRODY PARISH

The Aforesaid Lands with the Mannor and Lordshipp of Dunbrody weire in ye yeare 1640 held as ye Inheritance of John Etchingham Esqr English Protest^{nt}

Bounded and meered as in ye Generall description of ye Parish is sett forth.

I AN I I AN IRMAN

PARISH OF DUNBRODY

DUNBRODY PARISH

A Small Castle	Wm Barron Irs. Papist	Killesk Knockagh & Drilstowne 2 pl, la & 1	Three hundr Acres.	Mead Arab. Past.	003:00 200:00 097:00	The results of the	40:00:00
	The second se	2 pl. 14 tt g	300 Acr'.				40:00:00

Killesk Knockagh & Drilstowne are Percells Lying with in ye Parish of Dunbrody with said Lands weire in ye yeare 1640 held as ye Inheritance of Wm Barron Ir. Papist

Bounded on ye West from ye foard of Aghnekarney due North a Mile, to ye foard Called Aghnashancora. Thence further North to ye Place Comonly Called Olivers Parke, Thence south & by east about a mile, to ye Blacke foard. Thence due south about a mile, Thence north west

The number of Acres in this Parish are two thousand whearon Eight hundred and Eightie	Alabie1973Pasture0717Meadow0014Wood0044Rock0082Redmoore0050	
--	---	--

I PRESERVED BALLARS OF BELIEVED SCHAFTER IN TO TRAITING A

separation of a provide as provide support and the same and say it into the state

the second second second and the " second se

A PARTY NAMES

Standard in the local data

he farings

No. of Concession, Name

A GENERALL ABSTRACT OF YE LANDS BELONGING TO IRISH PAPIST IN YE SEVERALL PARISHES; DISTINGUISHING THE QUALITIES THEROF.

Parishes Names	-	Number of Acres Arable & Pasture	Meadow	Wood	The whole number of Acres in each parish	Unprofitable	
dented in second	1-11	a parte a			the state of the s	failt or air field	Page
Templetowne	10.00	0234	003	003	0240	COLUMN AND ADDRESS	03
Hooke		0644	003	000	0647	Same a grade	05
Featherd		0711	0021	000	07131		08
Kenneigh		0298	002	000	0300		12
Clamyne		0594	000	000	0594	OT IT WORK NO THE	16
Kilmakea		0949	010	001	0960	The Residence of the Party of t	18
White Church		0934	019	005	0598	004*	21
Ballybrazell		0295	005	000	0300		23
Carnagh		0053	003	004	0060		24
Dunbody ¹		0297	003	000	0300.300		27
The whole		5009 5009	00501	013	50721 50721	004*	

* unprof. 4.

A GENERALL ABSTRACT OF YE LANDS BELONGING TO ENGLISH PROTESTANTS IN YE SEVERALL PARISHES DISTINGUISHING YE QUALITIES THEREOF.

Parishes names	Number of Acres Ara: & Pasture	meadow	Wood	12 21	The whole number of Acr. in each Parish	unprofitable	1 140
Templetowne Hooke Feathard Tenterne Kenneigh Awenduffe Clamyne Carnagh Dunbrody	 1122 0020 1196½ 1313 0294 2010 0210 0340 2393	018 000 014 005 003 012 000 016 011	000 000 020 011 003 003 000 004 004	rock. 82Ac. Redmore 50 Ac.	1140 0020 1230 1330 0584 2160 0210 0360 2580	016*	Page 03 05 08 10 12 14 16 24 27
The whole	 8898	079	085	rock 82 Ac. redm. 50 Ac.	14587.1	016*	

* unprofita. 16 Ac. [Note. In the text these unprofitable acreages are repeated in the margin].

'Underlined in text and "So" written in margin; should be Dunbrody.

190

INDEX

AN INDEX OF YE NAMES OF IRISH PAPISTS

А.	Page	G., H., I.	Page	Q.	Page
В		T		n	
d		. К.		R. Robert Readmonde	
James Barry	16	Michael Keatinge	04	Thomas Readmond	04, 05
William Barron	27	Richard Keatinge	08	James Rochfort	12, 16
		Arthur Keatinge	20	Mathew Rochfort	16
С.					
The charge		L.		S.	
Thomas Chapman Thomas Cullen	04	Tomas Tais on Tomas		Misheles Sutton	
John Cheevers	··· 15 ··· 16	James Luis or Lewes Michael Laffan	03	Nicholas Sutton James Sutton	07
Edmond Curtes	10	John Laffan	04	Richard Sinnott	12
		Joint During 11		William Sutton	16, 18,
					20, 22,
D.		M.		1	23, 24.
Share and and				Marcus Synnott	16
James Duffe	06	GALERO OLINE MACH		Richard Sutton	16
John Devereux	16	N.		John Sutton	16
Nicholas Devereux James Dulan	16	Dahant Marill	-6	Edward Siggin David Sutton	16
James Dulan	16	Robert Nevill	16	David Sutton	21
				T., V.	
E.		0.		W.	
F.		P.			
		and the second sec		Walter Whitty	07,1
	19	Edmond Pendergast	21	Patricke White	18
	OF THE TO Page		MERLY BE	LONG TO IRISH PA	PISTS. 30 Page
A. Aclare	Page 23	E.		M. N.	
AN INDEX A. Aclare Arckloe	Page 23 16			1 3 4 1 -	
AN INDEX A. Aclare	Page 23	E. F. Feathard severall)		M. N.	
AN INDEX A. Aclare Arckloe	Page 23 16	E. F.	Page	M. N. O. Ould-Court	Page
AN INDEX A. Aclare Aclaman B.	Page 23 16 24	E. F. Feathard severall)	Page	M. N. O.	Page
AN INDEX A. Aclare Arckloe Aclaman B. Ballyveroge	Page 23 16 24 07	E. F. Feathard severall)	Page	M. N. O. Ould-Court P. Portersgate	Page
AN INDEX A. Aclare Aclaman B.	Page 23 16 24 07 07 07	E. F. Feathard severall proprietors } G.	Page	M. N. O. Ould-Court P. Portersgate Price Haggard	Page 21 04 18
AN INDEX A. Aclare Arckloe Aclaman B. Ballyveroge Ballygarrott Ballenegry Boorkstowne	Page 23 16 24 07 07 07 07 07 07 07 07 07 07 07 12	E. F. Feathard severall proprietors } G. Great Graiges	Page 08	M. N. O. Ould-Court P. Portersgate	Page 21 04
AN INDEX A. Aclare Arckloe Aclaman B. Ballyveroge Ballygarrott Ballenegyy Boorkstowne Ballenegy	Page 23 16 24 07 07 07 07 07 07 07 07 07 18	E. F. Feathard severall proprietors } G. Great Graiges Galgeestowne	Page 08 03 04	M. N. O. Ould-Court P. Portersgate Price Haggard Polemaloe	Page 21 04 18
AN INDEX A. Aclare Arckloe Aclaman B. Ballyveroge Ballygarrott Ballygarrott Ballenegyy Boorkstowne Ballentober Ballynemony	Page 23 16 24 07 07 07 07 07 07 07 07 07 18 18 18	E. F. Feathard severall proprietors } G. Great Graiges	Page 08	M. N. O. Ould-Court P. Portersgate Price Haggard	Page 21 04 18
AN INDEX A. Aclare Arckloe Aclaman B. Ballyveroge Ballygarrott Ballenegry Boorkstowne Ballentober Ballentober Ballynemony Ballyverny	Page 23 16 24 07 07 07 07 07 07 07 07 12 18 18 18	E. F. Feathard severall proprietors } G. Great Graiges Galgeestowne	Page 08 03 04	M. N. O. Ould-Court P. Portersgate Price Haggard Polemaloe Q., R.	Page 21 04 18
AN INDEX A. Aclare Arckloe Aclaman B. Ballyveroge Ballygarrott Ballengry Boorkstowne Ballentober Ballynemony Ballynerny Ballyverny Ballykerogbeg	Page 23 16 24 07 07 07 07 07 07 07 12 18 18 18 19	E. F. Feathard severall proprietors } G. Great Graiges Galgeestowne	Page 08 03 04	M. N. O. Ould-Court P. Portersgate Price Haggard Polemaloe	Page 21 04 18
AN INDEX A. Aclare Arckloe Aclaman B. Ballyveroge Ballygarrott Ballygarrott Ballenegry Boorkstowne Ballynemony Ballynemony Ballyverny Ballykerogbeg Ballycally	Page 23 16 24 07 07 07 07 07 07 07 12 18 18 18 18 19 20	E. F. Feathard severall proprietors } G. Great Graiges Galgeestowne Gurtinstowne	Page 08 03 04	M. N. O. Ould-Court P. Portersgate Price Haggard Polemaloe Q., R.	Page 21 04 18
AN INDEX A. Aclare Arckloe Aclaman B. Ballyveroge Ballygarrott Ballenegry Boorkstowne Ballentober Ballynemony Ballyverny Ballykerogbeg Ballykerogbeg	Page 23 16 24 07 07 07 07 07 07 07 07 07 07 07 07 07 07 07 07 18 18 18 18 19 20 20	E. F. Feathard severall proprietors } G. Great Graiges Galgeestowne Gurtinstowne H. Hall	Page 08 03 04 06 05	M. N. O. Ould-Court P. Portersgate Price Haggard Polemaloe Q., R. S.	Page 21 04 18 20
AN INDEX A. Aclare Arckloe Aclaman B. Ballyveroge Ballygarrott Ballygarrott Ballenegry Boorkstowne Ballentober Ballynemony Ballynemony Ballyverogbeg Ballyverogbeg Ballyverogbeg Ballyverogbeg Ballyverogbeg Ballyverogbeg Ballyverogbeg Ballyvoroge Ballyvoroge Ballyvoroge Ballysopp	Page 23 16 24 07 07 07 07 07 07 07 07 07 07 07 07 07 18 18 18 18 19 20 20 20	E. F. Feathard severall proprietors G. Great Graiges Galgeestowne Gurtinstowne H.	Page 08 03 04 06	M. N. O. Ould-Court P. Portersgate Price Haggard Polemaloe Q., R. S. Slade	Page 21 04 18 20
AN INDEX A. Aclare A. Arckloe A. Aclaman B. B. Ballyveroge Ballygarrott Ballygarrott Ballygarrott Ballygarrott Ballynemony Ballynemony Ballynemony Ballynemony Ballynemony Ballynemonge Ballynemoge Ballycally Ballysorge Ba	Page 23 16 24 07 07 07 07 07 07 12 18 18 18 18 18 19 20 20 21	E. F. Feathard severall proprietors } G. Great Graiges Galgeestowne Gurtinstowne H. Hall	Page 08 03 04 06 05	M. N. O. Ould-Court P. Portersgate Price Haggard Polemaloe Q., R. S.	Page 21 04 18 20
AN INDEX A. Aclare Arckloe Aclaman B. Ballyveroge Ballygarrott Ballenegry Boorkstowne Ballentober Ballynemony Ballyverny Ballyverny Ballykerogbeg Ballyvernge Ballykeroge Ballyfernoge Ballyfernoge Ballysopp Ballybrazell Ballybrazell Ballybrazell Ballykerogemoore	Page 23 16 24 07 07 07 07 07 07 07 07 07 07 07 07 07 07 24 18 18 18 18 19 20 20 20 22 22 22 22	E. F. Feathard severall proprietors } G. Great Graiges Galgeestowne Gurtinstowne H. Hall Horswood	Page 08 03 04 06 05	M. N. O. Ould-Court P. Portersgate Price Haggard Polemaloe Q., R. S. Slade T.	Page 21 04 18 20
AN INDEX A. Aclare Arckloe Aclaman B. Ballyveroge Ballygarrott Ballenegry Boorkstowne Ballynemony Ballynemony Ballynemony Ballyverogbeg Ballynemony Ballykerogbeg Ballycally Ballyworoge Ballycally Ballyfernoge Ballyfernoge Ballyfernoge Ballyfernoge Ballyfernoge Ballyfernoge Ballyfernoge Ballyfernoge	Page 23 16 24 07 12 18 18 18 19 20 20 22 20 22 22 22 22 22	E. F. Feathard severall proprietors } G. Great Graiges Galgeestowne Gurtinstowne H. Hall	Page 08 03 04 06 05	M. N. O. Ould-Court P. Portersgate Price Haggard Polemaloe Q., R. S. Slade T. Taylarstowne	Page 21 04 18 20 05
AN INDEX A. Aclare Arckloe Aclaman B. Ballyveroge Ballygarrott Ballenegry Boorkstowne Ballentober Ballynemony Ballyverny Ballyverogbeg Ballyverny Ballykerogbeg Ballycally Ballykerogbeg Ballyfernoge Ballyfernoge Ballyfernoge Ballyfernoge Ballyfernoge Ballysopp Ballybazell Ballykerogmoore Ballykerogmoore Ballykerogmoore Ballykerogmoore Ballykerogmoore	Page 23 16 24 07 07 07 07 07 07 07 07 07 07 07 07 07 07 24 18 18 18 18 19 20 20 20 22 22 22 22	E. F. Feathard severall proprietors } G. Great Graiges Galgeestowne Gurtinstowne H. Hall Horswood	Page 08 03 04 06 05	M. N. O. Ould-Court P. Portersgate Price Haggard Polemaloe Q., R. S. Slade T. Taylarstowne	Page 21 04 18 20 05 12 12
AN INDEX A. Aclare Arckloe Aclaman B. Ballyveroge Ballygarrott Ballenegry Boorkstowne Ballynemory Ballynemory Ballyverny Ballyverny Ballyverny Ballyverng Ballyverny Ballyverng Ballyverng Ballyverng Ballyverng Ballyverng Ballykerogbeg Ballyfernoge Ballybfazell Ballybfazell Ballybrazell Ballykerogmoore Ballykerogmoore Ballykerogmoore Ballykerogmoore Ballykerogmoore Ballykerogmoore Ballykerogmoore Ballykerogmoore	Page 23 16 24 07 07 07 07 07 07 12 18 18 18 18 19 20 22 22 22 22 22 21	E. F. Feathard severall proprietors } G. Great Graiges Galgeestowne Gurtinstowne H. Hall Horswood I. K.	Page 08 03 04 05 18	M. N. O. Ould-Court P. Portersgate Price Haggard Polemaloe Q., R. S. Slade T. Taylarstowne	Page 21 04 18 20 05
AN INDEX A. Aclare Arckloe Aclaman B. Ballyveroge Ballygarrott Ballygarrott Ballygarrott Ballygarrott Ballyveroge Ballyderoge Ballyverny Ballyveroge Ballyveroge Ballyveroge Ballyveroge Ballyveroge Ballyveroge Ballyvoroge Ballyvoroge Ballyvoroge Ballyveroge Ballyvoroge Ballyveroge B	Page 23 16 24 07 07 07 07 07 07 07 07 07 07 07 24 21 22 22 22 22 22 21 05	E. F. Feathard severall proprietors } G. Great Graiges Galgeestowne Gurtinstowne H. Hall Horswood I. K. K.	Page 08 03 04 06 05 18	M. N. O. Ould-Court P. Portersgate Price Haggard Polemaloe Q., R. S. Slade T. Taylarstowne Tuilostowne V.	Page 21 04 18 20 05 12 12
AN INDEX A. Aclare Arckloe Aclaman B. Ballyveroge Ballygarrott Ballenegry Boorkstowne Ballynemory Ballynemory Ballyverny Ballyverny Ballyverny Ballyverng Ballyverny Ballyverng Ballyverng Ballyverng Ballyverng Ballyverng Ballykerogbeg Ballyfernoge Ballybfazell Ballybfazell Ballybrazell Ballykerogmoore Ballykerogmoore Ballykerogmoore Ballykerogmoore Ballykerogmoore Ballykerogmoore Ballykerogmoore Ballykerogmoore	Page 23 16 24 07 07 07 07 07 07 12 18 18 18 18 19 20 22 22 22 22 22 21	E. F. Feathard severall proprietors } G. Great Graiges Galgeestowne Gurtinstowne H. Hall Horswood I. K. K. Kilmanoge	Page 08 03 04 06 05 18 18 20	M. N. O. Ould-Court P. Portersgate Price Haggard Polemaloe Q., R. S. Slade T. Taylarstowne	Page 21 04 18 20 05 12 12
AN INDEX A. Aclare Arckloe Aclaman B. Ballyveroge Ballygarrott Ballentober Ballynemony Ballykerogbeg Ballycally Ballykerogbeg Ballycally Ballykerogbeg Ballyfernoge Ballyferno	Page 23 16 24 07 07 07 07 07 07 07 07 07 07 07 24 21 22 22 22 22 22 21 05	E. F. Feathard severall proprietors } G. Great Graiges Galgeestowne Gurtinstowne H. Hall Horswood I. K. K.	Page 08 03 04 06 05 18	M. N. O. Ould-Court P. Portersgate Price Haggard Polemaloe Q., R. S. Slade T. Taylarstowne V. W.	Page 21 04 18 20 05 12 12
AN INDEX A. Aclare Arckloe Aclaman B. Ballyveroge Ballygarrott Ballygarrott Ballygarrott Ballyenegy Boorkstowne Ballynemony Ballyverny Ballyverny Ballyverny Ballyvernge Ballyvernge Ballyvernge Ballyvernge Ballyvernge Ballyvernge Ballyvernge Ballyvernge Ballyvernge Ballyvernge Ballyvernge Ballyvernge Ballyvernge Ballykerogbeg Ballybrazell Ballykerogmoore Ballykerogmoore Ballykerogmoore Ballykerogmoore Ballykerogmoore Ballykerogmoore Ballykerogmoore Ballykerogmoore	Page 23 16 24 07 07 07 07 07 07 07 07 07 07 07 24 21 22 22 22 22 22 21 05	E. F. Feathard severall proprietors } G. Great Graiges Galgeestowne Gurtinstowne H. Hall Horswood I. K. K. Kilmanoge	Page 08 03 04 06 05 18 18 20	M. N. O. Ould-Court P. Portersgate Price Haggard Polemaloe Q., R. S. Slade T. Taylarstowne V. W. Winingtowne	Page 21 04 18 20 05 12 12 12 12
AN INDEX A. Aclare Arckloe Aclaman B. Ballyveroge Ballygarrott Ballentober Ballynemory Ballynemory Ballykerogbeg Ballykerogbeg Ballycally Ballyverny Ballykerogbeg Ballybrazell Ballybrazell Ballybrazell Ballykerogmoore Ball	Page 23 16 24 07 07 07 07 07 07 07 07 12 18 18 18 18 18 19 20 20 21 22 22 22 22 22 21 05 15, 16	E. F. Feathard severall proprietors } G. Great Graiges Galgeestowne Gurtinstowne H. Hall Horswood I. K. Kilmanoge Killoyne Killeske & Knocagh	Page 08 03 04 06 05 18 18 20	M. N. O. Ould-Court P. Portersgate Price Haggard Polemaloe Q., R. S. Slade T. Taylarstowne V. W.	Page 21 04 18 20 05 12 12
AN INDEX A. Aclare Arckloe Aclaman B. Ballyveroge Ballygarrott Ballenegyy Boorkstowne Ballynemony Ballykerogbeg Ballycally Ballykerogbeg Ballycally Ballykerogbeg Ballyfernoge	Page 23 16 24 07 07 07 07 07 07 07 07 07 07 07 24 21 22 22 22 22 22 21 05	E. F. Feathard severall proprietors } G. Great Graiges Galgeestowne Gurtinstowne H. Hall Horswood I. K. K. Kilmanoge	Page 08 03 04 06 05 18 18 20	M. N. O. Ould-Court P. Portersgate Price Haggard Polemaloe Q., R. S. Slade T. Taylarstowne V. W. Winingtowne	Page 21 04 18 20 05 12 12 12 12

AN INDEX OF THE NAMES OF ENGLISH PROPRIETORS.

А., В.	Page	E.	Page	L.
А., Б . С.		John Etchingham	25	Nicholas Loftus 2, 4, 6, 8, 12
Sr Caesar Colclogh	<pre></pre>	F. Mathew Foord G, H, I, K.	24	O. Earle of Ormond 17

AN INDEX OF THE NAMES OF YE TOWNES BELONGEING TO ENGLISH PROTESTANTS

31

32

Α. E. M. Page Alruiske F. Miltowne 02 TT . . Arckloe pt. Mersine 16 26 . . Aclaman 08 ffeatherd pt. . . 24 N. B. G. Bollybeg Nash 02 14 Battailstowne 26 Grainge Littel 02 Nuge 26 Ballygowe 26 Galgeesetowne 04 Ballyhacke 26 Grainge featherd 06 O. P. Q. Botherane Garrycullen 27 IO . . Ballygarrett Garryduffe R. 07 14 Ballyhackbegg Grange Dunbrody Rath IO 26 06 Ballyculane II Ranageeragh 14 Ballerowane Rathumny II 14 . . Baylistowne H. Rowstone 12 27 Balygo Dunbrody 12 Rams: Grange 27 Hows : land Booly 14 02 . . Ballygaruy 14 Haggards littel 02 S. Ballytarsney 14 Haggard and Ballymader ... [St. Leonard] 10 27 Stonehouse 06 C. Saltmil Tenterne IO Connogh Shilbeggan 06 I. 26 Clonagh Saltmill Dunbo 14 26 Clonsevragh 26 K. Coleman Τ. 26 . . Clamyne pt. Kilclogan 02 Templetowne 15 02 . . Cooleroe Keraine 09 Tenterne II 00 . . Coole Talagh Kenneigh 26 11 10 Corromoore Kilbride Tolleragh IO 26 24 Coromore Dun: Kilheale Tinknick 25 27 26 D. R. W. X. Dunmane 14 L. Dunbrody Y. 25 Duncanan 26 St Leonard IO Yeoltowne .. 14

INDEX

AN INDEX OF CASTLES, WEARES, MILLS, CHURCHES, one ye severall Townes, and lands formerly belonging to Irish Papists, such of ye said Castles, Mills, Weares, &c.: as are not Tenantable and in Repaire are marked with the letter (R) for a Ruine.

		-	Castles	Mills	Weares	Churches	Abbyes		Page
	А.						-		
Aclare			00	OT.			00		22
Aclammay			00	or orR.	00	00	00	00	23
relationay	ae	••	OI	OIR.	00	00	00	00	24
Ballykerogo	B.		01R.	00	00		00	00	TO
Ballyfernog	ebegg	1.30	OIK.	00	00	00	00	00	19 21
Ballysopp		100	oIR.	00	00	00	00	00	22
Ballybrazel		• •	00	00	00	00	00	00	22
Ballykeroge			01	00	00	00	00	00	24
sanykeroge	entore	••	01	00		00	00	00	-4
	С,		1.00						
hurchtown			00	00	00	01	00 07D	00	05
Clamyne	••		02R.	00	oiR.	OI	oiR.	00	15
	D,		The Mark						and shall
Dungulpe		• •	OI	01	00	00	00	00	07
Dunganstov	wne	••	01	00	00	00	00	00	20
	F.	100					-		
Featherd			OI	00	00	01	00	00	08
	G.	100			1				200200
Great Grai	ges		00	OI	00	00	00	00	03
	Н.			1 10					and territ
Hall	n. 		01	00	00	00	00	00	05
Iorswood			00	OI	00	00	00	00	18
	K.		1						1
Kenneigh			00	00	00	OI	00	00	II
Kilbride			00	01	00	00	00	00	26
Killeske			OI	00	00	00	00	00	27
Nash	N.		OI	00	00	00	00	00	14
10.31			01	00					
Oldcourt	О.			00	00	00	00	00	21
Macourt		• •	IO	00	00	00	00	00	
Polemaloe	Р.			00	OI	00	00	00	20
Price Hage	· ·	• •	00	00	00	00	00	00	18
fice hage	and the second second		OI	00	00	00	00	00	10
lada	S.			00	00	00	00	00	05
Slade	••		OI	00	00	00	00	00	05
	T.	a state	ADDRESS OF	Constant of Constant of	A STATE AND A STAT	State of the state		00	12
Taylorstow			01	00	00	00 01R.	00	00	12
Colloweston	ne .,		00	00	00	01	00	00	12

AN INDEX OF CASTLES, Weires, Mills, Churches, one ye severall Townes and Lands belonging to English Protestants, such of ye said Castles, Mills, &c.: as are not in repaire are marked wth ye letter (R) for a Ruine.

			Castles	Mills	Weares	Churches	Abbyes		Page
A.			oi.R	oiR	00	00	00	00	24
В.									
Booley			IO	00	00	OI R	00	00	14
Ballygarvy			orR.	00	00	00	00	00	14
Battals towne			OI	00	00	00	00	00	26
Ballyhacke	••		OI	00	or.R	orR.	00	00	26
D.					the second		distant of	10.21	1
Drilstowne	• •		00	00	00	orR	00	00	27
Dunbrody	• •		OI or lorge	OI	IO	OI	OI	00	25
Duncannon F.			oi large fort ¹	00	00	OI	00	00	26
Feathard r.			07	00		OIR	00		08
H.	••		OI	00	00	ALO	00	00	08
Hows : land			IO	00	00	00	00	00	02
K.									
Kilclogan K.			IO	00	00	00	00	00	02
Kennegh			00	00	00	oiR.	00	00	II
Kilheile]	OI	00	00	00	00	00	26
Killeskeantea			00	00	00	00	00	00	27
Kilbride	••		00	OI	00	00	00	00	26
N.					K X	1	-		1.000
Nash			OI	00	00	00	00	00	14
Nuge	••		01	00	OI	00	00	00	26
R.		100							of and
Rathnageerath			orR.	00	00	00	00	00	14
Rathumny			orR.	00	00	00	00	00	14
Rams : Grange	••		oiR.	00	00	00	00	00	27
Т.								.9	
fempletowne			00	00	00	OIR	00	00	02
Folleraght	••		OI	00	00	00	00	00	24
Fentnicke ²	••		00	OI	00	00	00	00	25
W.		-	3.00 1.00					In	1
White: church			00	00	00	IO	00	00	20

¹Preceding this description there is an uncertain sign (*) or contraction (§); alternatively it might represent the deletion of the figure one.

²The letters *nic* underlined in copy and "So" written in the margin.

INDEX

WEXFORD, JANUARY 29, 1654.

I Doe attest the Aforementioned Survey of Shilbyrne and the Liberties thereof to bee according the neerest Estimate, in each Particular that Could be obteined by us, both from the Jurye and other the Best information and observation wch I had or Could Procure, the same being Carefully examined is returned by me.

Ed. Bradinge.

A true copy. M. J. McENERY,

24th Jan., 1910.

The psons followeing being putt upon the newe Lyst their Claymes are not to be found therefore it is desired these that are their Atturneys will subscribe heereunto¹

Michaell Stanley Godwyn. Elix Gardner Ex^{tx} to Sam: Gardner Richard Covett Swithian Walton Sam Bull Henry Standish ffrancis Barker Capt Richard St Johns John Bootes Maio^{*} John Reade John Humphry Richard Nolles Ex^{*} Mair Blackney Chro: Dopson Oliver Twogood Rich Wheatley Robert Davie W^m Lemmon Major Tho: Hunt Beniamin Lyney John Newland John Mills

Tho: Smericke

¹This statement which has found its way unaccountably into the text would appear to relate to claims to confiscated lands;] it is inserted between pages 3 and 4 and is printed here to preserve the continuity of the Civil Survey of the barony.

EXDEX

in dire between been in Antenio die an and a subserved subserve and the friends of board to be an another the neerest Retinute, in and Particular that Could be attained by us, both from the Jacob and other the Hert intermetion and chargestars will based or found Parson, the same bring Could's exclusived

The particulation of the part upon the news Lyst their Clayman are not to be found

Oliver Twogood Eich Wheatley Robert Davie			Richard Covert Sweltize Walton Henry Standish
Weilland and a state			

"This at streament which has found its way immediately take the last minid appear to make to chains to communicate lands if it is insected between pages 3 and 4 and is privited here to preserve the community of the Oxil Survey of the bacony.

The Barony of BANTRY

The Names of the Severall Parishes and Part of Parishes conteyned therein

ADAMSTOWNE¹

pt. of WHITCHURCH belonging to Shilbyrne BALLYANE OLD ROSSE² TEMPLEUDIGAN³ KILLAGHNEY part of CHAPPLE pt. of CARNAGH⁴ S^t MOOLING⁵ KILLEGNEY

ROSSDROIT⁶

KILCOWAN

DUNONEY

CLONMOORE7

KILURIN⁸

[CORLEGAN part of KILVIN]

WHITCHURCH9

St. JOHNS

BALLYKEOGE¹⁰

 ${}^{1}Cf.$, present parishes of Adamstown and Newbawn. ${}^{2}Cf.$, present parishes of Oldross and Kilscanlan. ${}^{3}Cf.$, present parishes of Templeludigan and Clonleigh. 4 Remainder of parish in barony of Shelburne. 5 Remainder of St. Mullin's parish in barony of St. Mullins county Carlow. ${}^{6}Cf.$, present parishes of Rossdroit 7 Remainder of parish in Shelmaliere barony. ${}^{6}Cf.$, as regards lands of Corleckan the present parish of Whitechurchglynn.

Remainder of parish in barony of Shelburne.

¹⁰Cf., present parish of Ballyhoge.

The Barony of BANTRY

The Names of the Severall Parishes and Part of Parishes conteyned therein

> ADAMSTOWNE' pt. of WHITCHURCH beloning to Shibyne HALLYANE OLD ROSSE' TEMPLEUDICAN' RILLAGHNEY part of CHAPPLE pt. of CARDAGH' S ROCHING'

ROSSDROIT RUSSDROIT RILCOWAN DUNONEV CLONMOORE¹ RILURIN⁴ RILURIN⁴ KILVINJ WHITCHURCH⁴ S JOHNS

BALLYREOGE"

(q. present particles of Advancents and Erschaum. V), present produce of Officien and Efficience. V), present patholes of Templeholigue and Contains. Wantamine of points in Intege of Stationers. Translate of 21, Multin's pathole in testing of 26, Multine specifics of Templetone.

"Or a righten tasks of furingen the privat parter, o

Harmaticity of parise in faring of Spationelly

The General Discription of the Barony of Bantry With the Meetes and Boundes thereof

EOC

The lower most part of ye land of ye Barrony is Bolyanreigh,¹ ye lower meare whereof is wthin a quarter of a Mile to ye Pill of Polhore, whence ye Castle of Wexford lyes eastward foure miles And ajoyneth wth ye barony of Shelmaleere wch lieth part eastward & part southward yr'of leading from thence southward to ye Redd Moore of Davidstowne A mile distant from thence Southward a Mile distant meareth a foard unto Whitchurch from thence halfe a mile distant to ye foard of Glainbolie upon ye Pill Northward, halfe a Mile from Taghmon from thence ye eight part of a mile Distant to ye foard of Brownescastle upon ye same Pill from thence halfe a Mile distant to a knocke called Knocktuder Northward halfe a Mile from ye Castle of Dongeare from thence through a bogg untill it cumeth to a Ditch mearing betweene Kilgarvan and Heystowne called ye ditch of Holmstowne then to ye streame of Kilgarvan a quarter of a Mile from ye church of Kilgarvan Northward And against that streame through a bogg and sinke, northward a mile and a halfe distant to a place and passage called Leapstowne foard from thence a mile and a halfe distant along an Highway wch leadeth southward from ye Castle of Donoine to ye foard called Marnyfoard from thence a mile distant leadeth southward a brooke or streame to ve brooke called Aghnering neere Ballishewan Northward ve eight part of a Mile from ye Castle of Balleshenan from thence halfe a mile distant westward along ye streame from Aghnering aforesaid Then directly southward to ye midd top of Carigburne to a Rock called Cariggogan a Mile distant from thence to the foard of Ballinnakissly, the barrony of Shelmaleere lying and mearing southward from the first mentioned Towne Bolligaureigh to ye said foard of Ballinnakessy, being nine miles distant one from another, from wch foard southward a mile and an halfe distant, Leadeth that streame to a foard called Aghsetogie wch Lieth southward halfe a mile from ye Church of Carnagh,

And in the meare betwixt Bantry and Shelbyrne, from thence the meare leadeth through a little watry moore southward the eight part of a mile, from the wood of Maylers parke untill it cometh to a Double ditch wch lieth directly southward from ye towne of Meylersparke and northward a quarter of a Mile from the Castle of Tolleraight and is a mile distant from ye said Aghsedogie, from thence a quarter of a mile northward to a place called Burniklie wch is ye eight part of a Mile from Tolleraght Castle Northward from thence northward for halfe a mile distant leadeth a littel ditch until it comes wthin a pearch southward to an ould towne called Tingsill, From thence a quarter of a mile distanth leadeth a small ditch to a place called Ballinscalin from thence TT

A mile distant by a littell ditch wch leadeth southward to a littel streame and thence against yt littel streame westward untill it cumeth to a moore called Mointisse from thence ye said streame springeth and is in the north under the foote of Mountaine called Slequelter from thence runeth a springe westward untill it cometh to a foord called Aghnemodan A pearch distant from thence alonge a littel valley wch is betwixt Slequelter and Knockanreigh and from thence northward by a ditch and highway untill it cometh to a place called Barmintober being a spring out of which issueth a little streame wch leadeth westward untill it comes to a place called Barnikly which stands upon ve road betwixt Rosse and Duncannon halfe a mile northward from Slequelter. from thence westward by a littel ditch to a place called Carrygowen a mile distant from Monitikissy aforesaid from thence westward by a small ditch to a place called Foukes mill from which runeth a streame directly westward untill it falleth into a Pill called the Pill of Stokestowne and thence into ye maine River of Barrow being a mile distant from Carrigowen aforesaid, wch Pill lieth a quarter of a mile southward from ye castle of Stockestowne

¹This place-name originally written Bolyganreigh, the letter g being subsequently deleted.

from Ballimakissie foard aforesaid into the River of Barrow, meareth the Barronie of Shelbyrne wth this Barronie, and is in distance about seaven miles, and distant from ve first mentioned Bolvanreigh to ve sd River of Barrow by ve meares about sixteene miles, from ye said Pill southward of Stockestowne ye River of Barrow leadeth to a Pill and Valley called Classoran wch lieth in ye meare betwixt Camlin lands and ye lands of Rosse, and thereunto standeth southward a quarter of a mile ye Castle of Camlin and is a mile and a halfe distant from ye said Pill of Stockestowne from thence eastward to a littell Valley and place called Glamnigloghstoltihie wch lyeth westward about a quarter of a mile from ye Castle of Arnestowne from thence eastward to an old butt of a castle called Finsoke, wch is in ve meare betwixt Ballymakary and Meylersparke from thence leadeth to ye height towards Malersparke called Bohirnyborrow from thence vt Bohir and a ditch to a place called Crossepatricke ye eight part of a mile eastward from Balymakirry land, and from thence westward to a place called Asskinviller, wheare ther is a littel brooke and moore and in ve middle highway betwixt Ballymakary and Relin thence leadeth a ditch eastward within two pearches of Beggeringtowne westward thereof, from thence a great ditch which meareth betwixt Relin land and Beggerin Land and stricketh up directly to ve midd topp of ye high Hill called Knocklegan which standeth a mile and a halfe eastwarde from ye towne of Rosse, and is from Clossoran aforesaid three miles and an halfe distant from thence yr' leadeth a ditch eastward to ye highway wch leadeth from Lekan to Barnickleconew and leadeth directly from thence to the said Barinkliew. from ye sd Barinklinew leadeth a littel brooke untill it strickes in to ye maine River of Barrow III

at a Pill called ye Pill of Polcappill under Aghna in ye meare betwixt Rosse Liberties and Bantry whearunto lieth Rosse Liberties southward along and is a mile distant from them The Barrow leadeth untill it cometh to the Pill of Polmontie three miles distant And out of ye Pill leadeth against the streame towards Polmontie Castle to ye Little brooke which lieth twentie yards eastwards from ye said castle from thence to a place called Ballaghniramsy a mile distant from ye said Pill of Polmontie from thence through the middest of ye Rocks called Carrigvalyhibarnie from thence along through the verie height and midst of ye maine mountaines wch meareth betwixt this countie of Wexford and ye Countie of Catherlagh, untill it cometh to ye spring of the

brooke called Cnakill wch leadeth to the river of Vron under Coollicantowne and is distant from Ballaghniramsie about seaven miles The distance from ye aforesaid Pill of Stokestowne to ye brooke of Cnakill aforesaid in circuit is sixteen miles, from ye said Cnakill leadeth to ye River of Vron until it meetes a small brooke that runeth to Tobridkeigh and from the said Tobrid or well to a place called Barnamocmorcho and from thence to Rahinegam and from thence to ve brooke vt runeth under Bahhelin to a foard called Aghcnokangowre from thence by a ditch yt leadeth to ye highway betwixt Scarwalsh & Bantrie wch leadeth to Glancrosseinpery a place wheare standeth three bigg stones from thence to a cross lane untill it cometh to a beatin highway wheare there is a greate stone called ye Whitestone of Kilteriegh, from thence to a Highway called Cossannesraghmore, from thence to a littel spring wch runeth to anoth^r spring called Aghincooley wch entreth in ye River of Vron, and yt River along leadeth untill it strikes into ye maine River of Slane in ye Pill betwixt Eniscorthie and St Johnes from ye Cnakill aforesaid unto ye river of Slane lieth ye Barrony of Scarwalsh northward ye circuite betwixt Cnakill and Slane about eight miles from ye said Pill of St. Johnes leadeth ye maine River of Slane until it comes to ye Pill of Collirenan betwixt Edermine and Kilgoban and that Pill leadeth to a place called Askjordane upon ye lands and meare betwixt Kaire and Kaleire and from thence to a brooke called Mathewes foard betweene Macmaine and Garinstacoll from yt foard to Askingowre from thence under ye Mill of Keright called Aghnehalin from thence to Corroduffe betweene Corlekan and Shancomleigh, from thence to ye highway betweene Rydmaghland and Corlekan, & from thence to a brooke called Aghmoneere and from thence to a foard called Ballinveller foard & from thence to ye said Bolyarigh first mentioned being the whole circuit of ye Barrony of Bantry from ye Pill of St Johnes to ye sd Bollyganrigh yr is in circuit about seaven miles,

The generall circuit of this whole Barrony by ye meares and bounds as is afore signifide is about forty six miles IV

This Barrony was by Antient custome divided into six divitions or quarters containing in all eighty nine plowe landes. The maine mountaines wch mearest betwixt this barrony and the countie of Catherlagh are comons of pasture, to any of both counties by antient custome The Divitions wth ther Plowelands ye number to each quarter respectively are viz Ould Rosse quarter containing fifteene plowelands, Adamstowne quarter cont^a seaven plowe lands, Monksland guarter conta Twentie two plowe lands, Glan quarter conta fifteene plowe lands, Kaire quarter conta fifteene plowe lands, Killegny quarter conta fifteene plowe lands, In all eightie nine plowe lands In each quarter wherof are severall parrishes and part of other Parishes, whose churches are not in this Barronie itselfe whose names you will find distinctlie sett downe one the outside of this booke, and so of each part of a parish in this Barronie bellonging to churches not in this barronie wth ye number of Plow lands ther qualitie Rent in ye yeare one thousand six hundred and fortie. The then Proprietor, The now Occupier from whom held, for how long and for what rent, or if wast.

The severall Index to the ensuing sirvay are sett downe at the end of this booke as followeth.

In the 38th page of this book is a general abstract of the Number of Acres in each parish belonging to Irish Papists, whearin the qullities of the land is distinguished

In the 39th Page is a generall abstract of the number of Acres in each parish belonging to Protestants, distinguishing the Quality thereof

In ye 40th & 41th page is an Alphabeticall Index of each Irish Papist name

One part of ye 41th & 42th page is ye names of the severall townes and lands belonging to ye said Irish Papists, Alphibetically sett downe.

One ye 43^{4} page is also an Alphabeticall Index of the Protestant Proprietors names and the lands claimed by them.

In ye 44th page is an Index of Castles, Mills, weares &c one ye Towne lands formerly belonging to Irish Papists.

One the 45th an Index of Castles, Mills, weares, &c on the town lands belonging to Protestant Proprietors

Adamstowne Parish

THE DESCRIPTION OF ITS MEETES AND BOUNDES

The said Parish is scituate about eight miles north west from ye Castle of Wexford, the neerest part thereof is commonly called ye foard of Aghcargreen wch meares betwixt the lands of Ballykally and Ballibreman about a mile and a halfe one ye northeast side of the Castle of Adamstowne from thence to a foard called Aughmaddiduffe southward a mile and a halfe from thence southward by a littel streame to a Passe called Aghjoan a mile distant from thence westward to ye topp of the great Rocke called Carrigburne halfe a mile distant from thence, in ye midst of ye same Rock southward to a place and land called Bohirdoran, halfe a Mile distant from thence westward to a foard called Aghmore, halfe a mile distant from thence leadeth a littel streame Northward to a place called Aghbree, being in ye meare betwixt Oldrosse and Courtells land, A mile distant from thence Northward to a place called Crosseani Devereux a mile and a halfe distant from thence Northward leadeth a more and streame to a foard called Aghlemyney a mile distant from thence another boggi more leadeth eastward to a foard called Aghlingloghduffe A mile and a half distant from thence leadeth a streame eastward to a place called Cooliyeran Two miles and a halfe distant from thence southward against a great streame to ye first foard called Aghcarrigeene a mile distant. The whole circuit of this Parish, is twelve miles & a halfe.

ADAMSTOWNE

	The Proprietors names & qualifications	The Denomination of each parcell of land	The Number of Acres by estimacon	The Quality and Quantity of Profitable Land	The Unprofitable lands	The Value in ye yeare 1640
A faire Castle		Towne & lands of Adamstowne one pl. and	Three hundred acres	Mead o6 : oc Moore o10 : oc Past o40 : oc Arab 244 : oc		[£] 46 : 00 : 00
	Nicho Devereux Irish Papist	Templenecroby $\frac{1}{2}$ pl land	One hundred & fifty Ac ^r	Mead 001 : 00 Moore 010 : 00 Past 030 : 00 Arab 109 : 00		12: 00:00

T

-	Templeselin ½ pl land	one hundre & fifty Ac		030:00	- Inco	12:00:00
		ADAMST	OWNE	1	-	2
Proprietors names and qualifications	Denomination of each pcell of land	Number of Acres by estimation	quar	itie and itity of ible Land	Unprofitable lands	Value in ye yeare 1640
	Ballaghniveigh 1/2 pl. land	one hundred & fifty acres	Moore Past Arab	010 : 00 046 : 00 094 : 00		12:00:00
	Ould Court 1 plow la.	one hundred & fifty acres	Moore Wood Arab Past	045 : 00 040 : 00 005 : 00 060 : 00		12:00:00
	Misterin 1 pl. la	one hundred & fifty acres	More Past Arab.	045 : 00 030 : 00 075 : 00		12:00:00
Nicho Devereux Irish Papist	Tomgarrow ¹ / ₂ pl. la.	one-hundred & fifty Ac ^r .	More Past Arab	010:00 030:00 110:00		12:00:00
	Rahinduffe one pl. la	Three hundred Acres	Mead More Past Arab	001 : 00 040 : 00 035 : 00 224 : 00		24 : 00 ; 00
	Ballikally one Pl land	Three hundred Acres	Mead Moore Past Arab	001:00 035:00 055:00 209:00		24:00:00
	Brocurry 1 pl land	one hundred & fiftie Ac ^r	Mead Moor wood Past Arab	001:00 020:00 005:00 035:00 089:00		12 : 00 : 00
	Conoge 1 pl land	one hundred & fifty Acres	More wood Past Arab	015 : 00 005 : 00 050 : 00 080 : 00		12:00:00
	1.1	2100 Acr		111		190:00:00

The said lands weire in ye yeare 1640 held as ye inheritance of Nicholas Devereux Ir Papist The aforesaid lands are bounded one ye south wth Glannoure, Rassillagh and Ballishennan on ye west wth Courthil and Rahineclonigh on ye north wth Raturntin and Tomfarnie and on ye east wth Galballie and Dononie.

A Small Castle	Dist	Court hill one pl. la	five hundred Acres	Mead More Arab Past	001:00 058:00 391:00 050:00	40 : 00 : 00
	Robert Devereux Irish Papist	Rahineclough one pl. land	three hundred Acres	Mead More Past Arab.	001:00 029:00 040:00 230:00	20 : 00 : 00

ADAMSTOWNE

Proprietors names and qualifications	Denomination of each pcill of land	The Number of Acres by estimation	quantity of		Unprofitable Lands	The Value in ye yeare 1640
Robert Devereux Irish Papist	Rahinduffe one pl. and	Two hundred Acres	Mead More Past	001:00 020:00 029:00 150:00	-	10:00:00
		200 Acr'	Arab.	150.00		TT IN THE T

The three last recited villages weere in ye yeare 1640 held as ye inheritance of Robert Devereux Irish Papist of Ballishennan, by knts service in capite

But now claimed by Colonell Nicho Devereux a Protestant

The aforesaid lands of Rahinduffe are bounded on ye south wth Rahinveran one ve west with Ould Rosse Land, one ye north with Templenicrohie and one ye east with Tomgarrow and Balishhenan. The soyle of this parish is Barren and will yield no profitt without improvemt.

The number of Acres contained in this Parish are one thousand ¹ & one hundred whearof	Past & Arable Moore Mead Wood	<pre> 2680 0357 0013 0050 </pre>	In all 3100	
---	---	----------------------------------	-------------	--

Whitchurch Parish

THE DESCRIPTION OF ITS MEETS AND BOUNDS.

to ve Barrony of Bantry lieth about 14 miles east- Ouldcourt and Stockestowne aforesaid. Northward ward from ye Castle of Wexford, the meares to a Pill called ye Pill of Camlin wch entereth into whearof begin at a Pill called the Pill of Strokes- the maine River of Barrow at ve Castle of Camlin town of Strokestowne wch floweth out of ye aforesd. two miles distant, from thence the said maine River of Barrow a guarter of a mile south- River of Barrow leadeth southward to ye first ward from ye Castle of Stokestowne, from which Pill of Stockestowne a mile distant. The whole Pill leadeth ye meare agst a streame eastward Circuit of what part of this Parish lyeth in the said to a foard which lieth from ye Castle of Ould Court Barrony is foure miles and a halfe. a quarter of a Mile eastward A Mile distant from

The said Parish so much thereof as belongeth thence by a ditch wch meareth betwixt ye lands of

			WILLOUGHUL			
Proprietors names & qualifications		Denomination of each parcell of land	The number of Acres by estimation	The quallity & quantity of profitable land	Unprofitable lande	The value in the yeare 1640
A faire Castle Irish Papist	Stokestowne one pl, land	five hundred Acres	Mead 005:00 Moore 015:00 wood 010:00 Arab 100:00 Pasture 370:00		50 : 00 : 00	
	3v-1		500 Acr	- Pasture 370:00		
			WHITCHURCH			4

WHITCHURCH

The last recited village was in ye yeare 1640 held as ye Inheritance of Nicholas Dormer Ir: Papist from ye Crown by free and comon soccage; and had a water mill, a weare wth ye conveniency of ye river of Barrow, and good buildings on ye same, the aforesd. lands of Stockestowne are bounded on ye south side wth Ould Court on ye west with ye River of Barrow on the north wth Crecan and one ye east wth Bellilane. The soyle of this part of ye said parish is Barren and yeilds no corne wthout improvemt

The numb [*] of Acres contained in this part of ye sd. Parish } whearof are five hundred	More Wood Arab & Past		In all 500 Acres.
--	--------------------------------	--	-------------------

¹Quaere, three thousand.

Balliane Parish

THE DESCRIPTION OF ITS MEETS AND BOUNDES

The said Parish lieth about fourteene miles northwestward from ye Castle of Wexford The meare whearof begineth at a place called Barniklinew wch is half a mile eastward from ye Castle of Scarke from thence westward leadeth a little brooke untill it strikes into ye maine River of Barrow at ye Pill called ye Pill of Polcappill two miles distant from thence northward leadeth ye River of Barrow to a pill called Crompandarigan In ye meare betwixt Ballincooligh & Ballinebanog two miles distant from thence eastward leadeth against a littel streame, and by a ditch to ye moore, and foarde Aghivehie, one mile distant, from thence leadeth northward a littel streame to ye bigg foard caled Aghinsclogie halfe a mile distant from thence eastward leadeth a streame to a foard called Aghiskein, two miles distant from thence westward leadeth a littel streame to ye first mentioned Barniklinew a mile and a halfe distant The whole circuit of this parish is nine miles and a halfe

BALLIANE

Proprietors names and Qualifications	of each piece by estimation		The quality and and quantitie of profitable lands		Unprofitable lands	The value in the yeare 1640
The Lord of Mountgarret Ir Papist	Balean and Polcappill one plo. la.	Five hundred Acres	Moore Past Arab.	030 070 400		050 : 00 : 00
		500 Acr.	-			the rund

The said land weire in ye yeare 1640 held as ye inheritance of ye Lord of Muntgarret which lands have ye conveniency of ye River of Barrow, wch said landes bound on ye south with Rosse-land one the west with ye River of Barrow, one the east with Rathgearoge, and on ye north with Ballibanoge

BALLIANE 5								
Proprietors names and Quallifications	Denomination of each pcell of land	The number of Acres by estimacon	The qualitie and quantitie of profitable land		Unprofitable Land	The vallue is in ye yeare 1640		
Bryan Cavanogh Protestant Proprietor	Ballinebanog & Cole backe	Three hundred acres	Mead Moor Wood Past Arab	004:00 015:00 004:00 077:00 200:00		020:00:00		
	≩ pl. land	300 Acrs.		-				

The said lands were in yeare 1640 held as ye inheritance of Bryan Cavanagh of Burris. And hath ye conveighbance of the River Barrow which said landes boundes on ye south w¹⁰ Pollcappill one ye west w¹⁰ ye River of Barrow on ye north w¹⁰ Ballenecoolagh & on ye cast wth Ballean.

Nicho Dormar Ir Papist	Rathgeroge	One hundred & ten acres	Mead Moor Past Arab	001:00 019:00 020:00 070:00	08 : 00 : 00
		110 Acres			

The said lands weire in ye yeare 1640 held as ye Inheritance of Nicho Dormer of Stokestowne.

Which foresaid landes are bounded one ye south wth Scarke on the west wth Ballean on ye north wth Balligoban and on the East with littel Robinstowne.

PARISH OF OLD ROSSE

Morgan Cavanagh Irish Papist	Ballingoban & Ballinvegie two pl. land	Eight hundred & fifty acr	Mead Moor Past Arab,	003:00 150:00 097:00 600:00	50 : 00 : 00
		850 Acr			

The said lands weire in ye 1640 held as ye inheritance of Morgan Cavanagh Ir. Papist.

Which lands were bounded one south with Ballean and Rathgeroge on ye west with Ballileigh on ye north with Ballywilliam and one ye east with Pallas.

The soyle of ye aforesd. Parish is Totallie Barren and yeildes noe corne wth out improvemt.

mber of acres contained in this one thousand seaven hundred	Mead Moor Wood Arable Pasture	0008 0214 0004 }1534	In all 1760 Acrs.	
--	---	-------------------------------	-------------------	--

Old Rosse Parish

THE DESCRIPTION OF ITS MEETES AND BOUNDS.

The said Parish lieth northwestward about twelve miles from ye Castle of Wexford the meare wheareof begineth in ye height of an hill called Knockandash als Bohirinborrow whearunto lieth a quarter of a mile westward an ould butt of a Castle called finsocke from thence directlie northward leadeth a ditch and highway to a place called Barnicklinew three miles distant from thence leadeth a littel streame & boggy moore eastward to a place called Lemyney upon the meare betwixt Templenicrohie and Pallas, Two miles and a halfe distant from thence leadeth a bogg and moore to a place in ye highway in ye meare betwixt Robinstowne & Rahinnikinidie called Crossamdevereux, A mile distant from thence southward leadeth a ditch in ye meare betwixt Ole Rosse and Rahinnikinidie to ye bogg called ye bogg of Rathnering a mile distant woh bogg stands eastward halfe a mile from Old Rosse Castle from thence leadeth a great bogg and streame southward to a foard called Aghcarrigidangin wch meareth betwixt Shilburne & Bantry, Three miles distant from thence leadeth a ditch northward betweene Kilscanlan & Carnaghland to a place called Costrinigh a mile distant from thence leadeth an Highway northward to a foard called Ould rosse foard a quarter of a mile distant from ye Castle of Ould Rosse, a mile Distant from thence leadeth against a streame and bogg to ye foard called Aghmottiduffe wch lies in ye midst of ye great moore called Moingore, and in the meare betwixt

The nur Parish are of and sixtie

> Old Rosse Cussinstowne and Beggerin halfe a mile distant from thence southward directly athwart some moores, to a knock of furrs untill it cume to ye end of ye wood of Neighterparke, at the place called Askinibocke Two miles distant from thence westward towards a littel streame and height, to ve first mentioned height called Knockandash a mile distant from thence westward to an old butt of a castle called Finsoke, a quarter of a mile distant from thence southward by a ditch, streame and bogg, untill it cometh to a moore and bogg called Coraghmoore, wch meareth wth Shelbyrne land, a mile & quarter distant from thence westward in ye midst of ye bogg to ye place called Knockanreigh halfe a mile distant from thence southward to a brooke called Barintober, the eight part of a mile distant from thence westward leadeth a little brooke weh stricketh into ye maine River of Barrow southward about twenty yards from the Castle of Camlin a mile distant from thence leadeth the river of Barrow aforesaid northward to ye Pill called Clossoran a quarter of a mile distant a streame in a valley eastward to a place called Glanigloghscoltihie, whearunto lieth eastward the Castle of Arnstowne. A mile distant from thence eastward close to ye old Castle of Finsoke leadeth a littel ditch against ye height eastward, to the first mentioned hill called Knocklandash three quarters of a mile distant The whole circuit of this parish is about twenty miles

OLD ROSSE

	Proprietors names and qualifications	The Denomination of land	The number of Acres by estimation	Quality & Quantity of profitable land	Unprofitable Lands	The value in ye yeare 1640
A good Castle	Nicho Dormer Ir Papist	Camlin and Crekan	five hundred Acres	Mead 003:00 Moore 017:00 Wood 010:00 Pasture 070:00		30 : 00 : 00
		one pl. land	500 Acres	- Arab 400:00		

OLD ROSSE

The Villages of Camlin and Crekan within mentioned weire in ye yeare 1640 held as the Inheritance of Nicholas Dormer Irish Papst (of Stokestown aforesaid) which said lands are bounded one ye south wth Stokestowne one ye west wth ye River of Barrow, one ye north wth Rosse lands, & on ye east wth Ballilane

Proprietors names & quallifications	Denomination of lands	Number of Acres by estimation	quan	litie & atity of able land	Unprofitable land	The value in the yeare 1640
Edward Sutton Ir Papist	Ballilane two pl. land	One thousand Acres	Mead Moore Past Arab	003 : 00 050 : 00 147 : 00 800 : 00	tion of the second	40:00:00
	and the second second	1000 Acres			in the second	Con Lotio

The said lands weire in ye yeare 1640 held as ye Inheritance of Edw Sutton Ir Papist. which said lands bound one the south wth Acclare on the west with Stoakstowne one the north wth Arnestowne, and one the east with Mealersparke

Pierce Rooth Iri Papist	Rothstowne one Plow land	Three hundred & fifty acres	Moore Past Arab.	040:00 065:00 245:00	23:00:00
	- I the state of the	350 Acrs		and speed of the	1 mm

The said lands weire in ye yeare 1640 held as ye inheritance of Peirce Rooth of New Rosse Irish Papist. wch said lands bound one ye south wth Meylers Parke on ye west wth Ballimakary and on ye north with Beggering and one ye east with Cussinstowne

Richard Duffe Ir Papist	Beggerin halfe a pl. land	One hundred & fifty Ac	Moore Past Arab	050:00 020:00 080:00	20:00:00
----------------------------	---------------------------------	---------------------------	-----------------------	----------------------------	----------

The said lands weire in ye yeare 1640 held as ye Inheritance of Rich: Duffe Irish Papst of New Rosse which said lands bound on ye south wth Rothstowne, one ye west wth Relin, on the north with Lekan and on ye east wth Cussinstowne

PARISH OF OLD ROSSE

OLD ROSSE

	Proprietors names and qualifications	Denomination of land	Number of Acres by Estimation	Quallity & quantity of pfitable land	Unprofitable landes	Value in ye yeare 1640
A Castle	W ^m Plunkett A Protestant Proprietor	Old Rosse two plow- lands	One thousand Acres	Mead oo8:00 Moore 095:00 Past 112:00 Arab 785:00		70:00:00

The said lands weire in ye yeare 1640 held as ye Inheritance of William Plunkett of Dublin Esq., a Protestant Proprietor wch said lands are bounded on ye south wth Cussinstowne & Ballinebollie on ye west with Beggerin and Leakan, one ye north wth the two Robinstownes, and one ye east with Rahineclough and Corteall.

Thomas Fitzharris Irish Papist	Great Robins towne & Pallis one pl land	Five hundred Acres	Meade Moore Past Arab	003:00 057:00 040:00	50:00:00
		500 Acrs	- Alap	400:00	

The said landes weire in ye yeare 1640 held as ye inheritance of Thomas Fitzharris of Kilkeavan Irish Papist, from ye Crowne by Knts service

The foresaid lands are bounded on ye south wth Old Rosse, one ye west wth Littel Robinstowne, one ye north wth Donard & Clonleigh, & on ye east wth Templenecrohie

Nicho: Maler Ir. Papist	Littel Robinstowne one Plo. land	four hundred Acres	Mead Moore Arrab Pastu	001:00 015:00 084:00 300:00	30:00:00
	the survey balled as the	400 Acrs			30:00:00

The said lands weire in ye yeare 1640 held as ye inheritance of Nicholas Mayler of Doncormike Irish Papist. The said lands are bounded on ye south wth Ould Rosse, one ye west wth Scarke and Rathgeroge, on ye north wth Ballenvegie & one ye east wth great Robinstowne

OLD ROSSE						9	
Proprietors names & quallifications	Denomination of land	Number of Acres by estimation	quar	llity & ntity of able land	Unprofitable lands	Value in ye yeare 1640	
John Griffith of London A Protestant	Ballinebolly one plowland	Three hundred acres.	More Past Arab	150 : 00 050 : 00 100 : 00		15:00:00	
it itotostait	providend	300 Acres	-				

The said lands weire in ye yeare 1640 held as ye inheritance of John Griffith of London a Protestant Wch said lands are bounded on the south wth Kilscanlan one the west wth Cussinstowne on ye north wth Ould Rosse and one ye east wth Old Rosse & Corteall

Owen McMorris Ir Papist	Kilscanlan halfe Plo land	One hundred & & eighty acr.	Mead Moor Past Arab.	001:00 030:00 040:00 109:00	24:00:00
		180 Acr			Station of the second

The said lands weire in ye year 1640 held as ye inheritance of Owen meMorris of Kilscanlan aforesaid Ir Papist. Wch said lands are bounded on ye south wth Carnagh, one the west Cussinstowne one ye north wth Ballyneboly and on ye east wth Newbane and Raingeahland

The soyle of ye lands in the aforesaid Parrish of Ould Rosse is barren and will yeild no corne wth out Improvent. & wth improvemt will yeild any. 35----DOTOD

The number of Acres contained in this Parish are foure thousand three hundred &	Moore Wood Arable & Pasture	0504 0010 3847	$\frac{\text{In all Acrs.}}{4380}$	
--	--------------------------------------	----------------------	------------------------------------	--

Temple-U-Digan Parish

IO

THE DESCRIPTION OF ITS MEETES AND BOUNDS.

westward from ye Castle of Wexford. The meare wheareof begineth at a place called Askinikinkisse wch is a streame yt springeth out of ye Great Mountaine called Sleibane and lyeth eastward under ye foote of yt mountaine, web spring runeth eastward to a place called Aghovamie wheare itt meetts with ye River called Owinvorrow, wch river leadeth southward to ye foard called Aghnicorirdie at ye end of ye wood called Oluido half a mile northward from ye castle of Balleborrow, two miles and a halfe distant from thence leadeth a ditch westward to a littel brooke wch lyes about three pearches northward from ye towne of Forstallstowne, from thence a littel ditch and moore leadeth westward to a littel brooke southward from a place called Rahiveran from thence southward by a little streame untill it cometh wthin two pearches eastward to an old Rath called Oulortfean, which stands northward a quarter of a mile from Killoginehouse a mile and a halfe distant from thence southward to a foard called Aghinsilogie, halfe a mile distant from thence

The said Parish lieth about fifteene miles North- westward to a foard called Aghitagirt halfe a mile distant from thence three pearches eastward to a place called Mollanninsly, from thence southward to a place called Cossannigappoll in the midle of ve wood of Flous halfe a mile distant from thence through ye said wood & by a ditch and valley called Glanniheloore untill it cometh to ye litle streame called ye streame of Palis whearunto lyeth southward from it the towne of Palis halfe a mile distant, from thence westward to ye foard of Ballinvegie, a mile and a halfe distant from thence westward leadeth a great streame to ye foard called Aghninmottie, betwixt Ballileighland and Ballywilliam Land, a mile distant from thence northward against a littel streame to ye place from whence it springeth, in ye height of the maine mountaine called Sleybane, two miles distant from thence northeastward through ye very midst of ye said maine mountaine to ye first mentioned place and spring called Askinnikinkisse two miles distant. The whole circuit of this Parish is Thirteene miles and a halfe.

Proprietors Names & qualifications	Denominatiõ of land	Number of Acres by estimation	of Pr	& Quantity ofitable and	Unprofitable Land	Value in ye yeare 1640
Bryan McGriffyth Iris Papist	Three partes of ye towne of Templowdigan one pl. land	Five hundred Acres	Mead moore Past Arrab.	003:00 027:00 170:00 300:00		35:00:00
		500 Acrs			-	

TEMPLE-U-DIGAN

The said lands last within mentioned are bounded one ye south wth Balliwilliam one ye west with Carranroe; one ye north wth the maine mountaines and one ye east wth Downard and Clonleigh wch said lands weire in ye yeare 1640 held as ye inheritance of Bryen McGriffen of Templowdigan Irish Papist

PARISH OF TEMPLE-U-DIGAN

Proprietors names & qualifications	Denomination of Land	Number of Acres by Estimation	quan	litie & titie of ble Land	Unprofitable Lands	Value in ye yeare 1640
Rich Fitzharris Irish Papist	Baliwillan ye 4 th pt of Templow- digan ye halfe of Monimogh &	five hundred Acres	Moore Past Arrab.	030 : 00 170 : 00 300 : 00		35 : 00 : 00
	Askinfarnie I pl la $\frac{1}{2}$	500 Acres			-	

The said lands weire in ye yeare 1640 held as ye inheritance of Richard Fitzharris of Colebacke Irish Papist having comon of Pasture on ye great mountaines

The said lands of Balliwilliam and pt of Templowdigan are bounded on ye south wth Balligobban, one ye west wth ye Carranroes, one ye north wth Templowdigan, and one ye east with Donard The said lands of Monimogh and Askinfarnie are bounded on ye south wth Killegnie one ye west wth Ballindonie and Knockandash, on the north wth Moinmoliny and Tomeing and one ye east wth Forstallstowne and Bellaborrow

Dermot McDowling Cavanagh Iris Papist	Ballendone & Rathpandenboy on pl land	five hundred Acres	mead moor Past Arab.	003 077 112 300	30 ; 00 ; 00
---	--	-----------------------	-------------------------------	--------------------------	--------------

The said lands weire in ye yeare 1640 held as ye inheritance of Dermot m^eDowling Kavanagh of Ballindone and Iris Papist

Haveing comon of pasture one ye maine mountaines which said lands are bounded one ye south wth Downard and Clonleigh one ye west wth Templowdigan one ye north wth ye mountaines, and on ye east Moninynogh and Knokanknayigh

TEMPLE U DIGAN

Quallity & quantity Proprietors names Denomination Unprofitable Number of Acres Value in & of by **ôf** lands ve yeare Qualifications lande Estimation Profitable landes 1640 Moore 010:00 Dermot mcEdmond Cnokanknagigh Seaventy Acres Wood 001:00 5:00:0 one sixth part Past Iris Papist 020:00 of one pl land Arrah. 039:00 70 Acr. .

The said landes weire in ye yeare 1640 held as ye inheritance of Dermett mcEdmond of Fenna in ye County of Kilkenny Irish Papist.

Which landes are bounded on ye south with Kilegnie, one the west wth Rapadenboy on ye north w^{rh} Moinmogh, and on ye east wth Forestallstowne

Bryan m° Cahire Irish Papist	Monimoling two parts of a pl. land	Three hundred & fifty acres	Mead moore Past Arab.	001 : 00 015 : 00 184 : 00 150 : 00	20:00:00
		350 Acres			

The said lands weire in ye yeare 1640 held as ye inheritance of Bryan m^o Cahire of Monimoling aforesd. Irish Papist wch said lands are bounded on ye south wth Ballindonie, one ye west wth ye mountaines on ye north with Ballybane and one ye east wth Tomnieing, and hath comon of Pasture one ye maine mountaines.

209

Morgan m¢ Edmond Irish Papist	Ballybane 2 parts of a pl. land	Three hundred & fifty acres	mead moore wood past arab	001 015 003 181 150		20:00:00
----------------------------------	---------------------------------------	--------------------------------	---------------------------------------	---------------------------------	--	----------

The said lands weire in ye yeare 1640 held as ye inheritance of Morgar meEdmond of Ballibane Irish Papist. which lands are bounded on ye south wth Monimoling, one ye west wth ye mountains on ye north with Grainge lands and one ye east wth Tomineing, and hath Comon of Pasture on the maine mountaines

TEMPLE U DIGAN

13

Proprietors names & qualifications	Denominatio of land	Number of Acres by estimation	Qualli quanti Profitabi	ity of	Unprofitable land	Value in ye yeare 1640
Tirlagh m¢Art Irish Papist	Tomineing two parts of pl land	Three hundred & fifty acres	moore wood past	016:00 009:00 115:00		20 : 00 : 00
		350 Acrs	- Arab.	210:00		

The said lands weire in ye yeare 1640 held as ye inheritance of Tirlagh meArt of Tomyneing afores^d Irish Papist Haveing comon of pasture one ye maine mountaines

Which said lands are bounded on ye south wth Moninimogh on ye west wth Monimoling one ye north with Ballybane and on ye east with Rathmoore.

Wm Esmond Iri: Papist	The moety of Monimogh & Askinfarine } pl. land	One hundred & sixty acres	Mead Moore wood Past Arrab	002:00 018:00 004:00 046:00 090:00		08 : 00 : 00
--------------------------	---	---------------------------------	--	--	--	--------------

The said lands are bounded on ye south wth Killegnie one ye west w^{th} Ballindony one the north with Tomeing and one ye east w^{th} Forstalstowne

The said landes weire in ye yeare 1640 held as ye inheritance of William Esmond of Johns Towne Irish Papist

Bryan Cavanagh of Borris Protestant	Downard & ye two Clonleighs 2 pl. lands	one thousand Acres	Mead Moore Wood Past Arab.	005:00 100:00 040:00 255:00 600:00	70 : 00 : 00
	10 - 2	1000 Acrs	- Alab.	000.00	

The said landes weire in ye yeare 1640 held as ye inheritance of Bryan Cavanagh of Borris Protestt

The impropriate tithes of wch thousand acres belonged to John Itchingham of Dunbrody a protestant and his p^{r} dcessors at and before 1641

Which lands are bounded on ye south wth Palis & Ballivogie on ye west wth Templeudigan, and Balliwilliam on ye north wth the mountaines on ye east with Knocktowne and Rathtartin, hath como of Pasture on ye maine mountaines. The soyle of all ye afores^d Parish is Barren, & yeilds no corne without improvem^t

The number of acres contained in this parish are three thousand seaven hundred & eighty	} whearof	Mead Moor Wood Past & Arab	0015 0308 0057 3400	In all 3780 Acrs.
---	-----------	--	------------------------------	-------------------

Killaney Parish

THE DESCRIPTION OF ITS MEETES AND BOUNDES.

The said Parish lyeth northwestward about fourteene miles from ye castle of Wexford, ye meare whearof begineth under ye Great mountaine and rock called Carrigduffe at a place called Cnakill, from thence to a place called Tobridkiegh, southward from thence to Barnimackmorcho, four miles distant from thence southward to a littel spring w^{oh} runeth betwixt Glangas and Montomer lands, from thence to ye streame called Owrea, a mile distant from thence southward yt streame leadeth to ye river called Owinbarrow, wherunto lyeth southward the Castle of Ballaborrow a quarter of a mile, A mile and a quarter distant from the said Owrea, from thence northward against that river of Owenborrow to a place called Askinikinkisse wch stands by a place called Slade under the foote of the great Mountaine called Slebane. Three miles distant from thence to ye topp of the Rocke called Carrignigolume from thence to ye maine mountaines westward to the Cnakill first above mentioned three miles distant. The whole cumpasse of this Parish is thirteene miles

KILLANEY

Proprietors names & Quallifications	Denominat ^a of each parcell of land	Number of Acres by estimation	of pr	& quantity ofitable and	Unprofitable lands	Vallue in ye yeare 1640
The Lord of Galmoy	Graing two pl. la	One thousand Acres	Mead Moore Past Arrab	005:00 125:00 210:00 660:00		70:00:00
Irish Papist	Rohinduffe & Rohinfensin I pl. land,	Five hundred Acres	Mead Moore Past Arab	003:00 100:00 100:00 297:00		20:00:00
	Killoran one plow land	five hundred Acres	mead moore past Arab.	001 : 00 020 : 00 090 : 00 389 : 00		20:00:00

KILLANEY

15

Proprietors names & qualifications	Denomination of land	Number of acres by estimation	ofpr	& quantity ofitable and	Unprofitable lands	Value in ye yeare 1640
	Coolikan and Grenan one Pl. land	Five hundred Acres	Mead Moore Wood Arab Past	002:00 030:00 040:00 318:00 110:00		20 : 00 : 00
The Lord of Galmoy Irish Papst	Ballinliug & Glanglas one pl. la.	five hundred Acres	Mead Moore Wood Past Arab	002:00 035:00 040:00 100:00 323:00		20 : 00 : 00

Geran one pl. la.	five hundred Acres	Mead Moore Wood Past Arab	001:00 025:00 020:00 100:00 354:00	25:00:00
Rathnure one pl. la.	five hundred Acres	Mead Moore Past Arrab	001:00 040:00 100:00 359:00	25 : 00 : 00
	4000 Acr	-		

The above named lands wth ye three villages last within mentioned weire in the yeare 1640 held as ye inheritance of ye Lord Galmoy Irish Papst which foresaid lands are bounded on the south wth Forstallstowne & Monimogh one ye west with ye maine mountaines on ye north with ye river of Uron, and on the east with Ballikelin and Curtnecudehie having comon of pasture on ye mayne mountaines. The soyle of ye aforesaid Parish is barren and will yeild no corne wthout improvem^t

The number of Acres contained in this whearof parish are fowre thousand	Mead Moore wood Past & Arrab.	$ \left.\begin{array}{c} 0015\\ 0375\\ 0100\\ 3510 \end{array}\right\} $	In all 4000 Acres (
---	---	--	---------------------

Chapple Parish

THE DESCRIPTION OF ITS MEETES AND BOUNDES

The said Parish lieth northwestward about nine miles from the Castle of Wexford the meare whearof beginethat ye foard of Conog, w^{ch} stands northward from the Castle of Adamstowne a mile distant from thence leadeth a streame wch striketh into ye river of Owenvorrow, at a foard called Aghvonrush two miles distant from thence northward directly against ye streame to a foard called Aghnimrahor a mile and a halfe distant from thence

a littel streame leadeth westward to ye foot of an hill called Cnokannicrohie, a mile and a halfe distant from thence leadeth through the midst of ye hill westward to a place called Scaghivoneene halfe a mile distant from thence leadeth an highway and ditch southeastward until it cometh to ye first mentioned foard of Conoge halfe a mile distant. The circuit of this parish is six miles and a halfe.

					Contract differences in the last last
Denomination of land	Number of Acres by estimation	of pr	ofitable	Unprofitable Lands	Vallue in the yeare 1640
Clonrock & Ballinakissy one pl. land.	Five hundred Acres	Mead Moore Pastu Arab.	002:00 075:00 147:00 276:00		30 : 00 : 00
Rahingrough Chaple & * Tomfarnie one pl. land.	five hundred acres	mead moore pastu Arab.	001 : 00 075 : 00 150 : 00 274 : 00		20:00:00
	1000 Acres				
	land Clonrock & Ballinakissy one pl. land. Rahingrough Chaple & * Tomfarnie	land by estimation Clonrock & Ballinakissy one pl. land. Five hundred Acres Rahingrough Chaple & * Tomfarnie one pl. land. five hundred acres	land by estimation of proprint Clonrock & Ballinakissy one pl. land. Five hundred Acres Mead Moore Pastu Arab. Rahingrough Chaple & * Tomfarnie one pl. land. five hundred acres mead moore pastu Arab.	land by estimation of profitable land Clonrock & Ballinakissy one pl. land. Five hundred Acres Mead Moore oo2:00 Moore Rahingrough Chaple & * Tomfarnie one pl. land. five hundred acres mead moore oo1:00 Pastu five hundred acres mead moore oo1:00 Pastu oo1:00 Moore Rahingrough Chaple & * Tomfarnie one pl. land. five hundred acres mead Pastu oo1:00 Pastu	land by estimation of profitable land Lands Clonrock & Ballinakissy one pl. land. Five hundred Acres Mead Moore oo2:oo Moore OO2:oo Pastu Rahingrough Chaple & * Tomfarnie one pl. land. five hundred acres mead moore oo1:oo moore OO Pastu Rahingrough Chaple & * Tomfarnie one pl. land. five hundred acres mead moore oo1:oo moore OO Pastu

CHAPPLE

The said lands weire in [the] yeare 1640 held as ye inheritance of W^m Dorane Irish Papist of Chapple The said lands are bounded on ye south wth Conog & Rahinduffe on ye west wth Coolenikan & Killegnie on ye north wth Balleborrow & Courtincudifrie, and one ye east wth Ballibrenan The soyle of this Parish is Barren & will yield no corne without improvem^t

The number of acres conteinded in this parish }	Whearof	Mead Moore Arrb &)	150	In all 1000 Acres
		Past }	847)	

Part of Carnagh Parish

THE DESCRIPTION OF ITS MEETS AND BOUNDS.

The said Parish (so much thereof as belonegth to ye Barrony of Bantry) lieth westward about thirteen miles from the Castle of Wexford the meare whearof beginneth at an old Butt of a Castle called finsoke wch is on ye lands of Ballimakery a quarter of a mile eastward from the Castle of Arnstowne, from thence southward leadeth a ditch & streame to a place called Ballinscalin a mile and a halfe distant from thence eastward leadeth a ditch to ye midst of ye redd moore the eight part of a mile from ye wood of Malersparke southward a mile distant from thence through ye said redd moore and anoth^r watry moore to a foard called Aghsedogie a mile distant from thence eastward leadeth a little streame untill it stricketh into ve river of Owenduffe, and thence

against ye said River of Owenduffe northward to a foard called Aghcarrigidangin, halfe a mile distant from thence northward to ye foard called Aghboy of Old Rosse, two miles distant from thence westward against a littel streame to ye place in ye midst of ye great moore of Monigore called Mottiduffe a mile distant from thence southward directly athwart ye moore, a knocke of furrs, and by a little streame to ye end of ye wood of Meylersparke to a place called Askinibocke, from thence westward against a littel streame & height to the Pill called Cnockandash, and from thence westward downe in a littel valley to ye first mentioned old Castle of Finsoke. Thence three miles distant from ye sª Mottiduffe The whole circuit of this parish is tenn miles and a halfe.

Proprietors names and Qualifications	Denomination of each percill of land	Number of Acres by estimation	Quallity and quantity of profitable lands		Unprofitable lands	Value in the yeare 1640
Mathew Ford Protestant	Cussinstowne & Carnagh Two pl. land	Nine hundred Acres	Mead Moore Past Arrab.	003 : 00 100 : 00 297 : 00 500 : 00		65:00:00
		900 Acrs.	-			

CARNAGH

The said lands weire in ye yeare 1640 held as ye inheritance of Mathew foard of Dublin a Protestant Proprietor Which said lands are bounded on ye south wth Nash on ye west wth Meylersparke and Rothstowne on ye north with Beggerin and Ould Rosse, on ye east wth Kilscanlan and Rathnegerigh

	i.	18				
Proprietors names and qualifications	Denomination of land	Number of Acres		nd quantity of ble lands	Unprofitable lands	Value in ye yeare 1640
Edw. Sutton Irish Papist	Mylers Parke one Pl. land	Four hundred & fiftie acres	Moore wood Past Arab	050 : 00 010 : 00 140 : 00 250 : 00		30:00:00
		450 Acrs				

The said lands weire in ye yeare 1640 held as ye inheritance of Ed. Sutton Irish Papist.

Which lands are bounded on ye south wth Tolleraght, on ye west with Ballilane on the north with Rochestowne and on ye east wth Carnagh

The soyle of this part of ye said Parish is Barren and yeilds no corne without Improvemt

The number of acres conteined in this Parish are one thousand three hundred and fifty whearof

Meadow		0003	1					
Moore		0150	1					
Wood		0010	5	In	all	1350	Acre.	
Arable	2	1187	É.			00		
Pasture	J		Ĵ					

Part of St Molines

THE DESCRIPTION OF ITS MEETS AND BOUNDS.

The said Parish yt part thereof wch belongeth to this barrony lyeth about foureteene miles northwestward from the Castle of Wexford The meare whearof begineth at a Pill called Crompandarigan wch cometh out of ye river of Barrow in the meare between Ballinebanog and Balineculigh southward from Polmentie Castle a mile and a halfe from thence leadeth the meare eastward to ye moore and foard Aghivehie a mile and a halfe distant from thence northward leadeth a streame to Aghmottiduffe ford and thence against a streame northward to the midst of ye maine mountain called Sleybane two miles and a halfe distant from thence westward through the midst of ye maine mountaines to ye rocke called Carrigvallibonney two miles distant from thence southward to ye littel brooke wch lies about twenty yards eastwards from the Castle of Polmontie from thence westward leadeth a bigg streame to ye Pill of Polmontie wch strikes into ye river of Barrow a mile distant from thence southward leadeth ye same river of barrow untill it cometh to ye first mentioned Pill called Crompandarigan a mile distant.The whole circuit of this Part of ye said Parish is six miles & a halfe

~	-	-	**	-	-	~
St.	M	U	1.1	N	H.R	5

Proprietors names and qualifications	Denomination of land	Number of Acres by Estimation	Quality and quantitie of pfitable land		Unprofitable land	Value in the yeare 1640
Morgan Cavanagh Irish Papist	Ballileigh one plo. land	Five hundred Acres	Mead Moore Wood Past Arrab	003:00 037:00 050:00 160:00 250:00		50 : 00 : 00

The said landes weire in ye yeare 1640 held as ye inheritance of Dowling mac Murrogh Cavanagh of Ballileige Irish Papist.

Which lands are bounded on ye south wth Ballinebanog one ye west wth Ballimacoligh one ye north wth Polmontie and Corranvoes, and on ye east with Balligobban

St. MOLINES

20

Proprietors names and qualifications	Denomination of Land	Number of Acres by Estimation	Qualitie & quantity of Profitable land		Unprofitabke lande	Value in the yeare 1640
Bryan Cavanagh A Protestant	Ballinecooligh Ballinebarny & two Carrances	Foure hundred & ninety Ac ^{rs}	Mead Moore Wood Past	001 : 00 159 : 00 040 : 00 190 : 00		25:00:00
	one pl. land	490 Acr.	- Arrab.	100 ; 00		

The lands weire in ye yeare 1640 held as ye inheritance of Brian Cavanagh Protestant Proprietor of Borris. And the premises have ye Convenience of ye River of Barrow & comon of Pasture one ye maine mountaines. The said lands of Ballincooligh are bounded on ye south wth Ballinebanogg one ye west with the River of Barrow, one ye north wth Polmontie and one ye east wth Balylleigh. The said lands of Ballibarnie and Corrances are bounded on ye south wth Balyleigh & Williamstowne on the west with Polmontie, one ye north wth the mountaines and one ye east wth Templudigan lands. The said lands in this part of ye parish yeilds noe corne without improvemt.

The number of acres conteined in this Parrish are nine hundred and ninetie	wherof	Moore Wood Arab. Pastu	196 090 700	In all 990 Acres
--	--------	---------------------------------	-------------------	------------------

PARISH OF KILLEGNE

Killegne Parish

THE DESCRIPTION OF ITS MEETS AND BOUNDES.

The said Parish lieth about tenn miles northwestwards from the Castle of Wexford. The meare whearof begineth at ye foard called Aghincorordie wch lieth about halfe a mile northward from the Castle of Balleborrow, from yt foard southward leadeth ye river called Ownevarrow to a foard called Aghnimrahor a mile distant from thence westward leadeth a little streame to a high hill called Cnoknocrohie a mile and a quarter distant from thence in ye midest of yt Hill to a place called Skeighleigh halfe a mile distant from thence leadeth an Highway to ye foard of Conogh wch lieth northward a mile from Adamstowne Castle half a mile distant from thence westward leadeth a littel streame to a place called LemIney two miles distant, from thence westward to a valley called Glanihilorie half a mile distant from thence eastward through ye wood called Foris and the way called Cossaningappall to a place called

Molaninisly a mile distant from thence northward leadeth a runing water three pearches long to a place called Aghitagirt, from thence eastward directly to a place called Owlortfean a mile and a half distant and lies a quarter of a mile distant northward from Killegnie house, from thence leadeth a littel streame northward to ye meare of Rohiveran and Forstalstowne three pearches 21

southward/ from Rahiveran aforesaid a quarter of a mile distant from thence eastward leadeth a littel ditch to a littel streame wch lyeth about a pearch from the towne of Forstalstowne southward thereof halfe a mile distant from thence eastward to the first mentioned foard called Aghnicorirdy about halfe a mile distant

The whole circuit of this parish is about nine miles.

Proprietors names & Qualifications	Denomination of Lands	Number of Acres by Estimation	Qualitie & quantity of profitable lands		Unprofitable Lands	Value in the yeare 1640
White	Rathurtin one pl. land	Three hundred Acres	Mead Moore wood past	002 : 00 038 : 00 060 : 00 050 : 00		20:00:00
		300 Acrs	- Arab.	150:00		

The said lands weire in the yeare 1640 held as the Inheritance of White of Dublin, a Protestant. Which lands are bounded on the south wth Palis, and Templenecrohie one ye west wth Clonleigh on ye north wth Crokston, & one ye east wth Chapel Parish.

James Butler Irish Papist	Killegnie one pl land	five hundred Acres	Mead Moore Past Arrab.	003:00 100:00 097:00 300:00	24 : 00 ; 00
		500 Acrs	initab.	300.00	

The said lands weire in ye yeare 1640 held as the inheritance of James Butler of Tennihensie in ye County of Kilkenny Irish Papist. Which lands are bounded one ye south wth Cnockston on the west wth Donard one ye north wth Askfarine, and on ye east wth Tomnearlye & Tomfarine

KILLEGNE

						44
Proprietors names and qualifications	Denomination of each parcell of Land	Number of Acres by Estimation	Quality & quantity of pfitable land		Unprofitable land	Vallue in ye yeare 1640
	Cnokston One pl. land	foure hundred Acres	Mead Moore Wood Past Arrab,	003:00 097:00 030:00 030:00 240:00		20:00:0
James Butler Irish Papist	Tomnearly one pl. land	five hundred Acres	Mead Moore Past Arrab.	002:00 098:00 080:00 320:00		20 : 00 : 0
	Bellabarrow & Seancoligh one pl. land	five hundred Acres	Mead Moore Wood Past Arrab.	002 : 00 055 : 00 010 : 00 030 : 00 403 : 00		25:00:00
	Forstalstowne one pl. land	five hundred Acres	Mead Moore Pasture Arrab.	003 : 00 050 : 00 020 : 00 427 : 00		20 : 00 : 00
		2400 Ac				÷

KILLEGNE

The said lands weire in ye yeare 1640 held as ye inheritance of James Buttelr of Tininyhinsy in the County of Kilkenny Irish Papist.

Which said lands are bounded one ye south wth Rathurtin & Tomfarnye one the west with Killegnye, on ye north wth Rathnemvre and Garran and on the east wth Courtni cudihie and Mointinory

The soyle of this Parish is barren and yeildeth no Corne wthout improvem⁴ Mead 0015 The number of acres conteined in this Parish Whearof Moore 0438 are two thousand & seaven hundred Wood 0100 In all 2700 Ac

Rossdroite Parish

Arab

Pastu

2147

THE DESCRIPTION OF ITS MEETES AND BOUNDS

The said parish lyeth northwestward about nine miles from the Castle of Wexford The lowermost part whereof eastward begineth at a foard yt meareth betweene the lands of Ballinepeirse and Balligilsney called Aghdremeriboy, and from thence through the lands of Ballengilsley. Leaving the wood of Balligilsney about tenn acres belonging to the parish of Clonmore, and to the streame of Davidstowne, whear the water gathereth to the Mill of Kayer, southward of the said foard a quarter of a mile and againe ye streame westward about a quarter of a mile and out of that streame southward through firme ground being the meare between Ballielane and Balliknockan, till it cometh to an highway at a place called Crosse Gerrott vt meareth betweene ve three townes called

Ballielane Ballybane and Balliknockan, halfe a mile distant southward from ve said streame of Davidstowne and from yt highway to a sincke and littel issue of water being the meare between Ballyadne and Ballyelan wch issue falleth into the River of Barrow a small distance above the weare of Cornwall westward therunto, and a mile distant from the said highway southward and from above the said weire of Cornewall upon the said river of Barrow and againts yt River westward Three miles distant to a ford called Aghnehallendag wch is northward a quarter of a Mile from the Castle of Bellaborrough and from thence out of that river against a brooke that falleth thereunto called Own Rea two miles northwest to the ford above the Garra called Askinkiller, being a sincke

22

and issue of water and against the same to the Spring therof and thence to a highway leading a mile distant to Barr-mona-mac-murchoe northward on hard ground betweene the lands of Monksland & Ballyhelin, and from thence along the said Monamacmurchoe being a moore to an issue that springeth from the same and runeth eastward to a foard called Agh-knockannegowre. and out of that foard northward to a place called Glean-Crossenvpyerus and thence to a great stone called the whitestone of Kiltereogh, and thence to Aghnecooligh in ve meare between the Dufferie and Bantry untill it cometh to a small streame yt falleth into the river of Vron a mile and a halfe from Aghknockangowre aforesaid northw] and halfe a mile distant from the Castle of Moingarte,

and along the river of Vron afores⁴ a mile and a halfe eastward under the rocke called Carrikbrowse southward thereunto and out of ye river of Vron against a littel streame that falleth thereunto southward till it cometh to the spring thereof neere the bigg stone called Cloghfin being a quarter of a mile from Vron river aforesaid and the meare betweene Thomduffeland and the land of Cloghcassie and thence the meare betweene St Johnsland and Cloghassie aforesaid to the foard betweene Monighjerie and Balligilsney and along yt streame southward a mile distance from the spring aforesaid to the foard called Aghdremereboy first mentioned The whole circuit of the afores⁴ Parish is thirteene miles & a quarter.

		ROSS-DR	OITE	*****	24	
Proprietors names and qualifications	Denomination of each parcell of land	Number of Acres by estimation	Quar	lity & atity of ble lands	Unprofitbale lands	Value in the yeare 1640
	Ballihelin & Monigtumer one pl. land	five hundred Acres	Mead Moore Wood Past Arab	004 : 00 030 : 00 006 : 00 056 : 00 404 : 00		
Peirce Butler	Courtnecudie two pl. land	One thousand Acres	Mead Moore Wood Pastu Arrab	010:00 020:00 010:00 180:00 780:00		40:00:00
Irish Papist	Monighoare & Cloghaden one pl. land	five hundred Acres	Mead Moore Wood Past Arab.	010:00 010:00 125:00 010:00 345:00		40 : 00 : 00
	Tin rahen & Coolemorey one pl, land	Three hundred Acres	Mead Moore Wood Past Arab	006:00 004:00 010:00 010:00 270:00		30 : 00 : 00
	Templescobie one pl. land	five hundred Acres	Mead Moore Wood Past Arrab.	010:00 020:00 125:00 040:00 035:00		80 ; 00 : 00
	Clocassia one pl. land	Three hundred Acres	Mead Moore Past Arrab.	003:00 050:00 060:00 187:00		13:00:00
	Balligilsney & Davidstowne 1 pl. land ½	Seaven hundred Acres and fourtie	Mead Moore Past Arrab.	003:00 040:00 060:00 673:00	-	30:00:00

ROSS-DROITE

	Bollibane & Bollinknochan one pl. land.	five hundred Acres	Mead Moore Pastur Arrab.	002:00 020:00 080:00 398:00	40:00:00
--	---	-----------------------	-----------------------------------	--------------------------------------	----------

ROSS-DROIT

Proprietors names and qualifications	Denomination of each percell of land	Number of Acres by Estimation	Quan	litie & atitie of able land	Unprofitable lands	Value in the yeare 1640.
Dairan Duttiar	Monigtucker one pl. land	Five hundred Acres	Mead Moore Wood Past Arab.	005:00 030:00 005:00 070:00 390:00		30:00:00
Peirce Buttler Irish Papist	Balliaden one pl. land	Five hundred Acres	Mead Moore Past Arab.	002:00 020:00 080:00 398:00		20:00:00
1.000		5340 Acr	A 20 E		-	

The said lands with the last within mentioned lands weire in ye years 1640 held as the inheritance of Peirce Buttler of Clough Irish Papist by Knts servis in capite

All which foresaid lands are bounded on ye south wth Clonrock & Ballimakas on ye west with Garran and Rahinfoinsin¹ on the north wth Moniglasse & Monigrite and one the east wth St Johns and KayerThe soyle is barren and yeilds no corne without improvem t being covered over wth heath and firrs, but is adorned wth goodly woods for maine Timber fitt for building and for pipe staves hogghead and barrell staves.

The number of Acres contained in this Parish are five thousand three hundred and fortie	Past 2 4760	
	Arrab. J	

Kilcoan Parish

THE DESCRIPTION OF ITS MEETES AND BOUNDS

Castle of Wexford about nine miles, the lower part Redmillers foard and thence to the place wheare whearof eastward begineth at a foard called the said streame falleth into the said River of Aghmoren, & against that streame westward, and through a moore southward of the towne of Raghennehoran, to a littel ford called Garveagh and from thence westward halfe a mile distant to ye meare betweene the land of Galballie and Rua betweene ye mountaine of Ballybrittas west-Ballibrenan till it cometh to a passage called ward and ye mountaine of Kayer Eastward and Bealaghboy eastward of Dunaconie a mile from thence to Monigbroder & Rahinicilonan & thence to the foard of Aghmoren aforesd. and from thence a moren first above spetified being two miles distant northward through a sincke and moore untill it from ye said foard of Balligiblin southward. cometh to a runing streame called the streame of The whole circuit of that parrish is six miles.

The said Parish lieth northwestward from the Ballikilly and along yt streame to a foard called Barrow. Two miles distant from Bealoghbog aforesaid northward, and along the river of Barrow, a mile distant eastward to ve foard of Balligiblin and out of ye River southward to a vally called Glean

¹As written, after an erasure, this place-name could be read as Rahinformsin or foursin.

218

26

PARISH OF DONNONE

KILCOAN

Proprietors names and qualifications	Denomination of each percill of land	Number of Acres by Estimation	Qualitie & Quantity of profitable land		Unprofitable lands	Value in the yeare 1640,
Thomas Fitzharris Irish Papist	Ballibrenan Carriggenjnane ¹ & Thomíarine Two pl land	One thousand Acres	Mead Moore Wood Past	002:00 190:00 008:00 200:00		40 : 00 : 00
		1000 Acrs	- Arrab	600 : 00		

The above mentioned landes are bounded one ye south wth Galbally & Dunowny on ye south west with Adams Towne on ye west with the Parish of Chapel on ye north with the River of Barrow and one ye east wth Clonemore & Keareaght wch said Ballibrennan is furnished with the conveniency of the River of Barrow, and hath a weare thereupon for Salmon, troutes and eeles. The soyle of the aforesaid lands is barren & yeilds noe corne without improvem⁴.

Which foresaid lands weire in the yeare 1640 held as ye inheritance of Thomas Fitzharris of Kilkeyvan Irish Papist By Knights servis in capite.

		27			
Proprietors names and qualifications Denomination of each pcell of land		Number of Acres by Estimation	Quality & quantitie of profitable land	Unprofitable lands	Value in the yeare 1640
Luke Keating Irish Papist	Ballibrittas one pl. land	five hundred Acres	Mead 003:00 Moore 040:00 Past 152:00 Arab. 303:00		30 : 00 : 00

Which said lands weire in the yeare 1640 held as ye Inheritance of Luke Keyting of Kilcowan

The aforesaid lands are bounded one the south wth Garrigen-eynane, on ye south west with Ballibrenan, on the north wth the River of Barrow, on ye east wth Clonemore and one the west with the wood of Cornewall The soyle of this Parish is barren & yeilds noe Corne wthout improvement

The number of acres conteined in this Parish are fifteene hundred.	}	Whearof.	Mead Moore Wood Past. Arrab	0005 0230 0008 1257	1500 Acres.
---	---	----------	---	------------------------------	-------------

Donnone Parish

THE DESCRIPTION OF ITS MEETES AND BOUNDES.

Castle of Wexford about seaven miles The lower part wherof eastward begineth at ve farthest part eastward of a bogg called Colenegrov, & through that bogg westward, & thence against a sinke and issue of water untill it cometh to a passage or highway called Barsilloige a mile westward And thence leadeth an high way north west untill it cometh to the foard of Marney halfe a mile from Barsilloige aforesd. & from Marney foard runeth a small streame through a sinke and bogg till it

The said parish lieth Northwestward from the cometh to a foard called Aghcoller; a mile northward of the former foard and from thence along ye streame northward a quarter of a mile to ye meare betweene Dunnawny & Ballikelly and from thence a quarter of a mile, through a moore southward to a passage or highway called Bealaghboy and thence a quarter of a mile to Colenegroy first above mentioned eastward. The whole circuit of this Parish is three miles and the eight pt of a mile

¹Quaere present Carrigunane.

DONNONEY

Proprietors names and Qualifications	Denomination of each percell of land.	Number of Ac. by estimation			Unprofitable lands	Value in ye yeare 1640
Jo: Devereux Irish Papist	Dunnawnie one pl: land	foure hundred Acres	Mead Moore Wood Past	001 : 00 100 : 00 010 : 00 089 : 00		24:00:00
		400 Ac.	Arrab	200:00		

Which said lands weire in the years 1640 held as the inheritance of Jno Devereux of Dipps Irish Papist. The said lands are bounded on the south wth Rathcoyle in Shelmaleere Barrony on the west with Adamstowne, one the north wth Ballikelly and on the east with Barmonie and Galbally.

Ed Scurlocke Irish Papist	Bolganreogh one pl. land	foure hundred Ac.	Mead Moore Wood Past Arrab.	001:00 099:00 009:00 091:00 200:00	30:00:00 30:00:00
		400 Ac.	-		

The said lands weire in the years 1640 held as the inheritance of Edward Scurlocke of Bolganreough aforesd. Irish Papist, from the Mannor of Kayor by certaine cheefe rent and sute of Court.

Which said lands lies in the foresaid Barrony of Bantry but in the parrish of Killurein in the Barrony of Shelmaleere and are bounded one the south with Bragurtine and Davids Towne, one the west with Lambs Towne on the north wthCorleckin and Killurein and one ye east with Bollibane and Bollibulloge

The number of Acres conteined in this Parish are eight hundred Whearof	Mead Moore Wood Past Arrab.	002 199 019 580	800 Acres
--	---	--------------------------	-----------

Clonemore Parish

THE DESCRIPTION OF ITS MEETES AND BOUNDS.

The said Parish (so much thereof as lyeth in this barrony of Bantry) is and lyeth northwestward from the Castle of Wexford about twelve miles, The lower most part whereof eastward begineth at a foard called Aghcoolteig, whear cometh together the meares of three townes vidz Killegrey in Shelmaleere Barrony & Clonmoore and Garrinstackill in Bantry, and against yt streame westward to a foard called Aghmoren And out of vt streame northward to Rathincilonan and thence to Barmoingbroder being a mile distant from Coolteig abovesaid and from thence Northward to a valley called Glenrua betweene the mountaine of Kayer eastward and the mountaine of Ballibrittas westward untill it falleth into the River of Owenbarrow at a foard called Balligiblin a mile distant from Moingbroder northward, and from Balligiblin foard against ye sd river of Owenborrow westward till it cometh a littel distance above the weare of betweene St Johns and Edermine in Bantry &

Cornewall a mile distant from the former foard and out of that river against a littel issue of water that falleth thereunto unto an highway leading to a place called Crossgerrott that meareth betweene three townes, Ballybane, Ballyaden, & Bollyeland a mile distant from the said river northward and thence the meare betweene Ballyelane and Ballinknockan till it falled to the streame of Davidstowne, and along the same to the head of the mill pound of Kayer a mile and a quarter from Crossgerrott aforesaid eastward And from the said Milpound out of that streame northward through the land of Ballygilsley to a foard called Aghdremereboy a quarter of a mile distant from the said Millpond and from the said foard along the streame southward untill it falleth into the river of Owenborrow, And along that river a mile eastward until it falleth into the River Slany

28

CLONEMORE

ronan and against the pill westward The meere betweene Macmayne & Kayer till it cometh to a a mile to the foard or meare first above mentioned sinck called Askenjordane being the meare betweene Killerey and Kayer a mile from ye river that lyeth in Bantry is eight miles and a halfe

GilGibbon in Shelmaleere called the Pill of Calli- of Slany aforesd. And from that sinke the meere between Killerey and Clonmoore northward halfe

The whole circuit of this part of ye said Parish

	Proprietors names and qualifications	Denomination of land	Number of Acres	Profitable land	Unprofitable land	Value in the yeare 1640
A Castle		Kayer two pl. land	one thousand Acres	Mead oo6 : oo Moore oo6 : oo Wood too : oo Past 194 : oo Arab. 694 : oo		70:00:00
	Peirce Butler Irish Papist	Edermine one pl. land	Three hundred Acres	Mead 004 : 00 Moore 010 : 00 Wood 060 : 00 Arrab 226 : 00	135	38 : 00 ; 00
		Clonmore on pl. land	five hundred Acres	Mead 003 : 00 Moore 100 : 00 Past 040 : 00 Arrab. 397 : 00		45 : 00 : 00
		Ballilane Two pl land	One thousand Acres	Mead 010:00 Moore 200:00 Arrab. 790:00		40 : 00 : 00
			2840 : Ac:			

The said lands weire in the yeare 1640 held as the inheritance of Peirce Buttler of Kayer Irish Papist By Knts Cervise in Capite from ye Crowne.

The premises have one them a goodly castle with divers houses of office or conveniency slated, a good water Mill, a Conyborrow, and have runing thorough them the river of Barrow and other streames and by their side the River of Slane, by which they are well furnished with salmon, troutes and eeles.

The above mentioned lands are bounded on ye south wth Galballie and Garriastackill, one the west with Balliaden and Bollibane, on the north with Balligilsley and Davidstowne, & on ye east with ye river of Slany.

The number of Acres conteined in this part of ye said partish are Two thousand eight hundred & fourtey }	Whearof	Mead Moore Wood Arrab Past }	0023 0316 0160 2341	In all 2840 Ac.	
---	---------	--	------------------------------	-----------------	--

Corlegan part of Kilvin

THE DESCRIPTION OF ITS MEETES AND BOUNDS.

The said Parish so much thereof as lyeth within this Barronie of Bantry is and lyeth northwestward from ye Castle of Wexford about five miles The lowermost end whearof is a foard yt runeth from under the towne of Corleckan called Aghmoghan¹ from thence westward the meare betweene ye same and Lambstowne till it cometh to a littel streame vt runeth from under Lambstowne And along yt streame northward Through a bogg and sinke that falleth to the foard of Agh-sleniske under Ballintlea

a mile from the first said foard, and from Aghsleniske along the streame eastward a littel under the foard of Aghnebogie halfe a mile eastward and out of yt streame through a bogg called Curraghduff betweene Sean-Conileagh in Shelmaleere Barrony and Corleckan aforesaid and thence the meere betweene Roddenigh in Shelmaleere, and Corleckan aforesaid till it cometh to the foard first above spetifide a myle distant from Aghnebogie aforesaid

'Owing to a point or dot over the letter m it could be read as ni or in.

221

30

PART of KILVRINE

Proprietors names and qualifications	Denominatio of land	Number of Acres	Profitable land	Unprofitable land	Value in the yeare 1640.
Peirce Buttler Irish Papist	Corleckan one pl. land	five hundred Acres	Mead ooi : oo Moore 030 : oo Pastu 069 : oo Arrab 400 : oo		40:00:00

The said lands weire in the yeare 1640 held as the inheritance of Peirce Buttler of Kayer Esgr Irish Papist from ye crowne by Knts Service in Capite which said lands are bounded on ye south wth Lambstowne, on the west with Ballintlea on the North with Keiright & one ve east wth Killurin & Cornwall.

$ \begin{array}{c} 001\\ 030\\ 469 \end{array} $ In all 500 Acr.	
	un joo 1101.

Whitchurch Parish

THE DESCRIPTION OF ITS MEETES AND BOUNDS.

The said parish so much therof as belongeth to this Barrony of Bantry lyeth northwest from the Castle of Wexford about five miles The lowermost part wherof eastwards begineth at ye east end of the redd moore of Davidstowne and through that moore to the meare on hard ground betweene the land of Davidstowne aforesaid and Thomcoole in Shelmaleere Barrony till it cometh to a spring under Whitchurch a small distance southward thereunto and a mile eastward from Redd moore aforesaid and from that spring southward the pathway that leadeth to a foard called Aghgleanneboly being the meare betweene the land of Harristowne in Shelmaleere and Wilkinstowne and Brickstowne in Bantry halfe a mile from the said foard, and from that foard along yt Pill to ye foard of Brownse Castle, And thence to the head water course, whear the water gathereth to the Mill of Dungeare halfe a mile from Gleanneboly foard aforesaid westward And out of that Pill the mear betweene Bricketstowne and Dungeare within a flightshott eastward of ye Castle of Dungeare and the meare so along through Knocktwoder northwest to the meare towne first above mentioned

betweene Kilgarvan land & Heistowne called the ditch of Helinestowne till it falleth to the streame of Kilgarvan a quarter of a mile distant northward of the Church of Kilgarvan and a mile northwest of the pill aforesaid, and against the said streame northward and through a great bogg to an highway or road called the leape of Stoniford being the distance of a mile and from thence through a sinke and bogg to a streame yt runeth to Aghneferboige and thence one that streame to Aghskeniske, under Ballintlea, A mile from the said leap of Stoniford eastward. And from Aghskeniske southward through a bogg and against a small streame and out of vt streame the meare betweene Lambstowne and Corleckan eastward to a foard called Aghinoghane a mile from the former foard and from thence along the streame till it cometh to the meare on firm ground betweene Lambstowne and Bolganreagh halfe a mile southward to the streame of Davidstowne under the foard of Skrogviller eastward thereunto and thence allong the streame till it cometh under the wood of Davidstowne a mile distant to the east end of Redmore of Davids-

PARISH OF WHITECHURCH

		WHITCHU	RCH			33
Proprietors names and quallifications	Denominatio of land	Number of Acres		Profitable land		Value in the yeare 1640
	Ballintlea & Barmony one pl land	five hundred Acres	Mead moore Arrab.	003 : 00 100 : 00 397 : 00		20:00:00
Pearce Butler Irish Papist	Balleivilken on pl land	five hundred Acres	mead moore arrab.	001 : 00 003 : 00 496 : 00		40:00:00
misii rapist	Ballibricket one pl land	five hundred Acres	moore past Arrab.	003 : 00 007 : 00 490 : 00		30:00:00
	Heistowne on pl. land	five hundred Acres	mead moore Arrab.	003 : 00 010 : 00 487 : 00	0	30 : 00 : 00
		2000 Acr	_			
Christopher Furlonge Irish Pap st	Davidstowne one pl. land	Three hund ^b Acres	Mead Moore Wood Past. Arrab.	001:00 050:00 009:00 040:00 200:00	*	24:00:00
		300 : Ac ^{rs}	-			
The said lands we of Kayor, by a cert Ballyvulkin one the	eire in ye yeare 1640 h taine cheefe rent & north w ^{tn} Lambstov	sute of Court bo	unded on th	e south wth	ge] Irsh Pap st fro ¹ Thomxoole, on	m the mannor ye west wth
		WHITCHUR	CH			34
Proprietors names	Denomination ofland	Number of Acres		itable ind	Unprofitable land	Value in the yeare 1640
Edmond Hire	Lambstowne	Six hundred Acres	Mead Moore Past Arrab	003 : 00 030 : 00 167 : 00 400 : 00		40 : 00 : 00
Irish Papist	Blackhall on pl. land	foure hundred Acres	Mead Moore Past Arrab.	001 : 00 026 : 00 173 : 00 200 : 00		20:00:00

The said landes weire in the yeare 1640 held as the inheritance of Edmond Hire of Wexford Irish Papist, from ye Crowne by Kn^{ts} Servis in Capite Which said lands are bounded on the south with Ballyvulkin & Bellaborrow one the west wth Barmonie, one the

north wth Corleckan and on the east wth Bollganreagh The soyle of this parrish is barren & yeilds no corne without improvem^t

The number of Acres contained in this part of the said Parish is Three thousand three hundred Whearof	Mead 0012 Moore 0222 Wood 0009 Arrab. 3057 Pastu 3057	3300 Acrs in all
--	---	------------------

1000 Acrs

St Johns Parish

THE DESCRIPTION OF ITS MEETS AND BOUNDS.

The said Parish lieth northwestward from the Castle of Wexford about eleaven miles ye meare whearof begineth at ye Pill & end of the River Vron wch strikes in ye maine river of Slane, wch Pill lyeth a quarter of a mile southward from the Castle of Eniscorthy from thence leadeth the said river of Slaine southward to the Pill of Owinvorrow a mile distant from thence the said Owinvorrow leadeth westward to the foard called Aghdremeriboy : wc^h lies halfe a quarter of a mile northward from the Castle of Kaire two miles distant from thence a littel streame westward to a littel streame called Aghismetan a quarter of a mile distant from thence leadeth a littel streame through a bogg called Coraghinsaskie westward to a bigg stone called Cloghfein in ye meare betwixt St Johns and Cloghassie a quarter of a Mile distant from thence westward athwart ye highway to a place called Tuberingranogie, and to a foard called Aghsaligh And from that to the river of Vron halfe a mile distant from thence along with the said river of Vron northward to the first above mentioned pill wch stricketh into the said river of Slayne a quarter of a mile distant. The whole circuit of this Parish is five miles.

C .	-	0	777	TCL
St	ы.	o	н	NN.
20	0	~		

Proprietors Names	Denomination of land			Unprofitable land	The Value in ye yeare 1640
Sr Gerrard Lowther Knt a Protestant	The Mannor of St. Johnes two pl. la.	one thousand Acres	Mead 006 : Moore 070 : Past 030 : Arr 894 :	00	120:00:00

The said lands and manno^T weare in ye yeare 1640 held as the inheritance of S^T Gerrard Lowther Kn^t a Protestant Which manor and lands are bounded on the south wth the river of Owinborrow on the west wth Clohassie, on the north wth Eniscorthy, and on the east wth the river Slaney. The premises have one them a faire stone house, out of repaire and a water mill, and are furnished with ye conveniency of ye Rivers of Owinborrow Slany and Vron, and have three draught places for salmon

The number of Acres in this Parish are one thousand Whearof	Mead Moore Arrab Pastu }	006 070 924	1000 Acres in all.
--	-----------------------------------	-------------------	--------------------

Ballikeyog Parish

36

THE DESCRIPTION OF ITS MEETES AND BOUNDES.

The said Parish soe much thereof as lyeth in this Barrony of Bantry lieth from the Castle of Wexford northwestwards about seaven miles. The lowermost p^t whearof eastward begineth at a foard called Aghinhalin Upon the streame of Keiright betweene the mill of Keright and the wood of Ballinusigh from thence against a streame & moore westward, To a passadg called Bellaghboy eastward of the Castle of Dononie, and two miles and a halfe distant from the same, from thence northward through hard ground in the meare betwixt Ballibrennan & Galbally to a moore called Corraghinbolie halfe a mile distant from

thence springeth an issue of water wch leadeth to the foard called Aghmorreen eastward halfe a mile distant, from thence eastward leadeth a streame betweene the lands of Garrinstacoll & Macmaine to the foard under the mill of Mac maine called Mathewes foard a mile distant And out of that river against a littel issue of water & sincke called Askengoir, And from thence through firme ground in the meare betweene the lands of Keright and Ballikeoige untill it falleth into ye foard of Aghinhalin first above mentioned a mile distant. The whole circuit heareof is five miles.

PARISH OF BALLIKEYOG

Proprietors Names	Denomination of land	Number of Acres		fitable and	Unprofitable lands	Value in the yeare 1640.
Dudlie Colclogh I ^{rh} Papis [‡]	Keiright Galbally & Garrinstacoll	one thousand Acres	mead moore Arrab.	008 : 00 100 : 00 892 : 00		60 : 00 : 00
	2 plow land	1000 Acr	-			

BALLIKEYOG

The said land are boundeth one the south wth Ballintlea & Corlekan on ye west with Dononie and Ballibrennan on the orth with Killerea and one the east with Ballikeoge Wch landes weire in ye yeare 1640 held as the inheritance of Dudly Colclough of Moynart Esqr Irish Papist

The number of acres in this part of the said } Parrish are one thousand Whearof

Mead	008)	and and and
Moore Arab Past }	100 892	1000 Acres in all

A GENERALL ABSTRACT OF THE LANDES BELONGING TO IRISH PAPISTS IN THE SEVERALL PARISHES IN BANTRY BARRONY. DISTINGUISHING THE QUALITIES THEREOF.

37 & 38

The Pa Nam	rishes	-	Number of Acres Arable & Pasture	Meadow	Wood	Moore	The whole number of Acres in each Parish	In the page hereunder named each parish is cast up
			1					Page
Adamstowne			2680	013	050	0357	3100	03
Whitchurch	**		0470	005	OIO	0015	0500	04
Ballyane	* *		1257	004	000	0199	1460	05
Ould Rosse			2800	OII	010	0259	3080	09
Temple Udigan	n		2545	010	017	0208	2780	13
Killaney	T		3510	015	100	0375	4000	- 15
Chaple	442		0847	0.03	000	0150	1000	16
Carnagh			0390	000	010	0050	0450	18
St. Mulleen	1.1		0410	003	050	0037	0500	20
Killaney			1947	013	040	0400	2400	22
Ross droit			4760	055	281	0244	5340	23
Kilcowan			1257	005	008	0230	1500	27
Dunnawny .	4		0580	002	019	0199	0800	28
Clonmoore			2341	023	160	0316	2840	30
Corleckan			0469	001	000	0030	0500	31
Whitchurch			3057	012	009	0222	3300	34
Ballikeoge		• •	0892	008	000	0100	- 1000	36
The whole			30212	183	764	3391	34550	

A GENERALL ABSTRACT OF THE LANDS BELONGING TO ENGLISH PROTESTANTS IN SEVERALL PARISHES DISTINGUISHING THE QUALITIES THEREOF.

Parishes Names		Number of Acres Arra and Pasture	Meadow	Wood	Moore	The whole number of Acres	Page	
Ballyane			0277	004	004	015	0300	05
Ould Rosse			1047	008	000	245	1300	09
Temple u digan			0855	005	040	100	1000	13
Carnagh			0797	003	000	100	0900	13 18
St. Mulleene			0290	001	040	159	0490	20
Killegney			0200	002	060	038	0300	22
St Johnes			0924	006	000	070	1000	35
The whole			4390	029	144	730	5293	

5

INDEX

-

AN INDEX OF THE NAMES OF IRISH PAPISTS, &c.

					40	
А.		E.	-	К,	D	
Tirlagh McArt B.	Page 13	Dermot m ^e Edmond Morgan m ^e Edmond William Esmond	Page 12 12 13	Luke Keatinge L.	Page 27	9
James Buttler	21, 22					
Peirce Buttler	24, 25, 30,	- F.		М.		
С.	31, 33	Thomas Fitzharris Richard Fitzharris Christopher Furlong	08, 26 11 33	The Lord of Mount Nicholas Mayler Owen m ^c Morish	garret 04 08 09	
Morgan Cavanagh DermotmedowlingCav Bryan meCahyre		G.		N, O, P, Q.		
Morgan Cavanagh	19	Bryan me Griffith	10	R.		
Dudly Colclough	36	The Lord of Galmoy	14, 15	Peirce Rooth	[Page] 41	
D.		н.		S.		
Nicholas Devereux Robert Devereux Nicholas Dormer Richard Duffe	oI, 02, 03 02, 03 3, 5, 6 7	Edmond Hyre	·· 34	Edward Sutton Edward Scurlocke	07, 18 28	
William Deerane John Devereux	16 28	I.		T, V., W., &c.		

AN INDEX OF THE TOWNES NAMES BELONGING TO IRISH PAPISTS

А.					B.			D.			
			Page				Page				Page
Adamstowne			I	Ballibrittas			27	Davidstowne		24,	33
Askinfarny		1	1, 13	Balganreogh			28	Dunnnawny			28
				Ballilane			30	Davidstowne			33
				Ballintlea)		33				
В,				Barmony			33				
				Balliwilken			33	. E.			
Ballaghnineigh ¹			2	Ballikricket			33				
Ballikally			2	Blackhall			34	Edermine			30
Brocurry			2				54				30
Ballean			4								
Ballingoban)	0.0				C.	[Page]	42	F.			
Ballinvegie	• •	• •	5	Conoge		10-1	2				
Ballilane			7	Courtell			2	Forstalstowne			22
Balliwilliam			11	Camlin			6	roistaistowne	••		44
Beggerin			7	Crekan			6				
Ballendony			II	Cn[o]kanknaki			12				
Ballibane			12	Coolikan			15	G.			
Ballinliug			15	Clonroch			16				
Ballymakissy			16	Chaple			16	Grainge			14
Ballileigh			10	Cnokstone			22	Glanglas			15
Bellabarrow			22	Courtnecudie			24	Greenan	• •		15
Ballihelin			24	Cloghaden			24	Geran			15
Balligilssney			24	Coolemorey			24	Garrinstacoll			36
Ballybane			24	Clocassia			24	Galbally			36
Balliknockan			24	Carriggeninany			26				
Balliaden			25	Clonemore			30				
Ballibrenan			26	Corleckan			31	H, 1	Γ.		
				1							

¹The second n underlined in text; quaere a mistake for v.

INDEX

-

43

B	τ.	-		N.	1	S.		
		Page			Page			Page
Kilscanlan		 9		Ο.		Stokstowne		 3
Killoran		 14				Shaincoligh		 22
Killegny		 21	Ouldcourt		 2			
Kayer		 30						
Keiright		 36		Р.				
			Polcapill		 4			
			Pallis		 4 8	Τ.		
I								
~				Q.		Templenecroby		 OI
Lambstowne		 34		14.		Templeselin		 I
		54		R.		Tomgarrow		 2
						Templowdigan		10, 11
			Rahinduff		 2	Tomineing		 13
N	ſ.		Rahineclou	gh	 2	Tomfarny		 16
			Rahinduff		 3	Tomnearly		 22
Misterin		 2	Rathgeroge		 5	Timrahen		 24
Monimogh		 II	Rochestown		 7	Templescobie		 24
Monimoling		 12	Great Robi	instowne	 8	Tomfarny ¹		 26
Monimogh		 13	Littel Robi	instowne	 8			
Meylarsparke		 18	Rathpender	nboy	 II			
Monigtumer		 24	Rahinduffe		 14			
Monighore		 24	Rathnure		 15			
Monigtuker		 25	Rahinegrou	igh	 16	V, W	7.	

AN INDEX OF THE NAMES OF PROTESTANT PROPRIETORS IN BANTRY

А.	Page	F. Mathew Ford	Page 17	P. W ^m Plunkett	Page
B. Bryan Cavanagh	5. 13. 20	G. John Griffith	9		
C, D, E.		L. S ^r Gerrard Lowther	35	W. — White	21

AN INDEX OF THE NAMES OF THE TOWNES BELONGING TO PROTESTANT PROPRIETORS in BANTRY

А.		Page		D.		Page		N.	Page
В.		0	Downard	••	••	13		0.	
Ballinabanoge	 	5							
Ballinboly	 	9				-	Ouldrosse		8
Balline cooligh	 	20	E, F, G	, H.					
Ballinbarny	 	20							
								P, Q.	
C.				Ι.					
Coldbacke	 	5						R.	
2 Clonleighs		13	St. Johns			35			
Cullinstowne	 	17					Rathurtin		21
Carnagh	 	17							
2 Carranroes	••	20		L.				S, &c.	

¹Thomfarine in text

AN INDEX OF CASTLES, WEARES, MILLS, CHURCHES one the severall Townes & Lands formerly belonging to Irish Papists such of the said Castles mills weares &c as are not Tennantable & in repaire, are marked with this Letter R for a Ruine.

	Castles	Mills	Weares	Churches	Abbyes	Page
Adamstowne	 OI	00	00	00	00	01
Bellaborrow	 OI	00	00	00	00	22
Ballibrennan	 00	00	OI	00	00	26
Courtell	 OI	00	00	00	00	2
Camlin & Crekan	 or	00	00	00	00	6
Kayer	 OI	01	00	00	00	30
Stokestowne	 OI	01	10	00	00	3

AN INDEX OF CASTLES, WEARES, MILLS, CHURCHES, &c. on ye severall Town lands belonging to Protestant Proprietors.

Ouldrosse		01	00	00	00	00	8
-----------	--	----	----	----	----	----	---

45

WEXFORD, JANUARY 29th 1654

I doe attest the afforementioned Survey of the Barrony of Bantry and the Liberties thereof to be according to the neerest Estimate in each particular that could bee obteined by us both from the Jurye and other the best information and observation wch We had or could procure The same being carefully examined is returned

By me

E^d Bradinge

A true copy.

M. J. McENERY,

16th July, 1908.



ROSSE: TOWNE & LIBER[TIES]



The Generall Description of the Towne of Rosse

The said towne is scituated upon the side of a hill meareinge with a River of Barrowe, which towne lyeth westward from the Castle of Waxford ffifteene miles in the north from the harbour Mouth of towrehooke twelve mile which tower formerlye belonged unto the said towne wth seaven Accers of Arable land next adiovneinge unto the said towne And the said River Barroue which partes the said towne from the County of Kilkenny runneth northwards navigable for Boates, ffifty Milles uppon which River stands the towne of Timolingue five Milles distant from the said towne of Rosse and thereunto ebbs and fflowes from which lyeth the towne of Graige distant three Milles from which lyeth the towne of Laghlinbridge tene miles destant from which lyeth the towne of Carloe, five Milles distant from which lyeth the towne of Athy distant seaven miles ffrom which lyeth the towne of Munstereven tenne miles distant And from thence to the of Eskermore tenne miles where the navigation for Boates ends, Then theire is another River called the Nowre which lyeth norwarde of the said towne meeteinge the said River Barrow a mile distant from the said towne of Rosse wch is navigable for Boates fouerteene miles distant uppon which lyeth the towne of Enisteage five Miles distant whereunto itt ebbes & fflowes ffrom which lyeth the towne of Thomas towne three miles distant ffrom which lyeth the Towne of Gerpund one mile distant thence to the towne of Bennettsbridge two miles distance, ffrom thence lyeth the Citty of Kilkenny three miles distant which River Nowre runeth west norwest from the said Towne Rosse And the navigation thereof for boates endes att Kilkenny

aforesaid, likewise the River of the said towne of Rosse meetes five miles in the south wards the River of Shure which runes navigable for boates twenty five Miles from the said towne, westwards uppon which lyeth the Cittie of Watterford eight miles distant, thence lyeth the towne of Carrige twelve mieles distant, firom thence lyeth the towne of Clonmell, eight miles distant, firom thence

to the towne of Cahire five miles distant, where the navigacon of the said River of Shure ends the meares and boundes of the said Towne extend in Breadth from the Streame runinge by Classoranwood in the south unto the Streame that runneth by the land of Poulcapple in the North beinge distant two miles And in length from the said River Bannow in the west To the land called Rathgirroge in the East beinge about two miles and a halfe distant:

The said towne is incompassed with a faire stone wall with severall halfe Moones and Turretts there uppon which wall is about an English mile in Compasse and hath three gates on the landside & seaven gates on the Watterside which towne is included in one Parrish dedicated & called St Maries Parish And the towne within devided into three severall quartes or wards namely the Marie Quarter, the northquart^{*} and south quarter to which towne belongeth two faire stronge keys maid of lime and stone wth severall stronge posts for the meareinge of Shippinge, to one of which keyes a shipp of three hundred tune Burthen may safelie ride within twelve floot distant att low watter.

ROSS TOWN AND LIBERTIES

Maries Parish

Proprietors Names	Present Tannant	Denomination of houses or lands	Value in the yeare
William White Irish Papist	Richard Hunt Impostmaster	A slate house Joyneinge upon the key	[£] 10:00:00
Edward fz : Harris Irish Papist	Edward Davis	A wast yeard adioyneinge unto the southward	04 : 00 : 00
Edward fz: Harris Irish Papist	Wast	A thatch house with a loft an Sellar	10:00:00
Edward fz : Harris Irish Papist	Wast	A new buildinge two Stories high and unroofed	05:00:00
Petter Archer Irish Papist	Edward Hartley	A Slate house	04 : 00 : 00
Edward fitz : Harris Irish Papist	Edward Hartley	A Slate house	05 : 00 : 00
Barnaby Domar Irish Papist	Wast	A Slate House	03 : 00 : 00
Thomas White Irish Papist	Barnabas Webb	A Slate house	05 : 00 ; 00
Thomas White Irish Papist	Wast	A Slate house	03: 00:00
	Barnabas Webb	A Slate house kitchen and Basecourt	07 : 00 : 00
The heires of Paule duffe	Wast	A Slate house	04 : 00 : 00
Edward fz: Harris Irish Papist	Wast	A Slate house	05 : 00 : 00

MARIES PARISH

Proprietors Names	Present Tennant	Denomination of houses or land	Value in the yeare 1640
Edward Harris Irish Papist	Edward Davis	A Slate house	08 : 00 : 00
Edward fz Harris Irish Papist	Edward Davis	A Slate house Kitchin and Backside	04 : 00 : 00
Irish Papist	William White	Three slate houses and one BaseCourt	08 : 00 : 00
Math: fitz Harris Irish Papist	Hutton Trooper	Aa Slate house with a narow long Backside	05:00:00
Thomas White Irish : Papist	John Jenninge	A Stronge Slate house Backside and Garden	10:00:00

3

Matth: fitz Harris Irish Papist	Lieutenant John Bishopp	A wast house Roome two slate houses kitchin Base court and Kill house	19:00:00
Edward fz : Harris Irish Papist	Leift John Bihsopp	A great wast with old walles and little Garden plott	00:00:00
James Delahide Irish Papist	Wast	A decayed Slate house	10:00:00
Goughe Heires Irish Papist	Wast	A wast Roome	01:00:00
James delahide Irish Papist	John Cullin	[T]wo Chaffe Cabbins	02 : 00 : 00
Nicholas. Dormer Irish Papist	John Jenninges	A slate house and Backeside	03 : 00 : 00

	MARYES I	PARISH	
Proprietors Names	· Present Tannant	Denomination of houses or Lands	Value in the yeare 1640
James Delahide Irish Papist	Waste	A garden	00 : 10 : 00
James Rooth Irish Papist	William White & Oge ¹ Keahoe	Two Chaffe houses and Tan pitts	02 : 10 : 00
William Bennitt Irish Papist	John Cullinge	A Slate house and Garden	02:00:00
Edward fz : Harris Irish Papist	Boale Wale	A Small Cabbin and a small Garden Plott	00:05:00
James Cromwell Irlsh Papist	Waste	A garden plott	00 : 10 : 00
Thomas Lary Irish Papist	Waste	A Garden Plott	00 ; 10 : 00
The Corporation	Morrish Donnell	A small Chaffe Cabbine and a small Garden plott	00:05:00
Thomas Clarke Protestant	Waste	Austines Abbie orchard & three small Gardens	03:00:00
James Cromwell Irish Papist	Waste	, A Waste Roome	01:00:00
James Rooth Irish Papist	Comon Wealth	A Chaffe House with a Garden	03:00:00
Edward Com'ford Irish Papist	Comon wealth	A great Slate house and Kitchen with a Base Court and Garden	00:00:00

¹The first two letters underlined and "So" written in margin.

.

MARIES .	PARISH
----------	--------

Proprietors Names	Present Tannants	Denomination of houses or Lands	Value in the yeare 1640
Edward Com'ford Irish Papist	Comon Wealth	Tw[o] slate houses with a waste Roome	06 : 00 : 00
Edward fz. Harris Irish Papist	James Keaghe	One chaffe house with two small Gardens	02:00:00
Thomas Lary Irish Papist	James Rooth	A Slate house with a chaffe kitchen and Backside	04 : 00 : 00
James Duffe Irish Papist	Comon Wealth	Great Slate house with a base court & small Garden plotte	10:00:00
James Rooth Irish Papist	William Wh tting ¹	A Slate house with a waste	05:00:00
Edward Rooth Irish Papist	Salomon Bolger	A Slate house wth a Chaffe kitchen and Backeside	05 : 00 : 00
Edward fz Harris Irish Papist	Waste	A Slate house wth a small Backeside	05:00:00
Edward Comerford Irish Papist	Thomas Neuell	A great Slate house Kitchen backehouse and small garden plotte	15:00:00
Edward fz Harris Irish Papist	Wast.	A garden	10 : 00 : 00
Edward Harris Irish Papist	Thomas Neuell	A Chaffe house and garden	01:00:00
Mary Neuell Irish Papist	Thomas Neuell	A Chaffe house & garden	02:05:00

MARIES PARISH

Proprietors Present Denomination Value in Names Tennants of houses or lands the year 1640 William Bennett Waste A wast and garden 00:10:00 Irish Papist Mary Neuell Waste A wast and Garden plott 01:10:00 Irish Papist Thomas Duffe A wast and Garden plott waste 01:00:00 Irish Papist Lt Brodhurst George Bartlet A Castle house and garden 01:00:00 & his wife Anstas White Waste A waste Roome and Garden Irish Papist plott 00:10:00 Two waste plottes & two Thomas duffe Waste Irish Papist Gardens 01:00:00 Clement Goffe Edmond Mallae A chaffe house and garden plott OI:00:00 Irish Papist

¹There is space between the letter h and the first t; "So" in margin.

236

6

James Delahide Irish Papist	William Murphy	A chaffe house and Garden plott	00 : 10 : 00
Thomas duffe Irish Papist	James Dillan	A Chaffe house and Garden	01:00:00
Phillip Kenedy Irish Papist	Phillip Kenedy	A Chaffe house and Garden	00: 10:00

MARYES PARISH

Proprietors Names	Present Tannants	Denomination of houses or land	Value in the yeare 1640
John Roth Irish Papist	Mary Neuell	A decayed Chaffe house and small backside	01:00:00
James Rooth Irish Papist	Jame: Rooth	A wast Roome	00 : 10 : 00
Thomas duffe Irish Papist	Waste	A wast Roome and small Cabbin	00 : 00 : 00
Anstas: White	Anthony Andrewes	A Chaffe House and wast Roome *	00 : 00 : 00
James Delahide Irish Papist	Waste	Waste	00:05:00
Thomas Duffe	Teige Phelan	A Chaffe House Backeside and small Cabbin	00:00:00
William White Irish Papist	Waste	A Wast Roome	00 : 10 : 00
ffrancis Dormer Irish Papist	Lt Davies	A Chaffe House and backeside	01 : 00 : 00
Thomas White Irish Papist	Comon wealth	A chaffe house and backeside	00 : 00 : 00
Thomas White Irish Papist	Waste	A waste Roome	00:10:00
Thomas White Irish Papist	John Jordan	A Chaffe house and Backeside	00 : 10 : 00

MARIES PARISH

Proprietors Names	Present Tannants	Denomination of houses or lands	Value in the yeare 1640
Thomas Duffe Irish Papist	Waste	A wast Roome	00 : 10 : 00
Thomas Duffe Irish Papist	Waste	A wast Roome	00 : 10 : 00

237

8

Edward fz Harris Irish Papist	Waste	A wast Roome	00 : 10 : 00
Anstace White Irish Papist	Waste	A wast Roome	00 : 02 : 00
Edward fz. Harris Irish Papist	Waste	A waste Roome	00 : 03 : 00
Nicholas Duffe Irish Papist	William Coffie	A small Cabbin and Garden plott	00:07:00
The Corporation	Wast	A waste roome	00 : 00 : 00
Thomas Lary Irish Papist	Wast	A garden plott	00 : 03 : 00
Mary Neuell Irish Papist	John dolany	Three chaffe Cabbins	00 : 18 : 00
Marcus Blake Irish Papist	Richard Phelan	A Chaffe house out seate ¹ and Garden plott	00:10:00
Marcus Blake Irish Papist	Wast	A Chaffe house	00 : 10 : 00

MARIES PARISH

Proprietors names	- Present Tannants	Denmoination of houses or lands	Value in the yeare 1640
ffrancis Dormer Irish Papist	Hugh Kelly	A Chaffe house	00:15:00
Michael Archer Irish Papist	Wast	A Chaffe house and two small wastes	02:00:00
The Church : Wardens	John Warren	A garden	00 : 10 : 00
Thomas duffe Irish Papist	Pat ^r : Smith & John Warren	Two Chaffe houses	01 : 10 : 00
Capt. Tho. Weldon Protestant	Wast.	Two wast : houses Roomes & garden plott	04 : 00 : 00
Thomas Duffe Irish Papist	Wast.	A wast house Roome with 2 garden plotts	00 : 06 : 00
Nicholas Dormer Irish Papist	Thomas Oge	A Chaffe house with a Garden plott	01:10:00
Nicholas Dormer Irish Papist	John Kennedy	A Chaffe house wth a Garden plott	00 : 00 : 00
Thomas duffe Irish Papist	John Cullen	A chaffe house and Garden plott	00 : 00 : 00
John Rooth Irish Papist	John kennedy	A Chaff house w th a Garden plott	01:00:00
Clement Gouffe Irlsh Papist	Morrish Morrish	A Chaffe house wth a garden plott	01:00:00

The letters a t underlined in text and "So" written in the margin.

238

MARIES PARISH

Proprietors Names	Present Tannants	Denomination of houses or lands	Value in the yeare 1640
Mary Neuell Irish Papist	Edmond Comman	A Chaffe house with a garden plott	01:00:00
James Duffe Irish Papist	Phillip Kendey	A Chaffe house with a garden plott	00:00:00
James Delahide Irish Papist	Pillip Kendey	A Chaffe house with a garden plott	02:00:00
Edward fz Harris Irish Papist	Wast.	A waste house Roome	00:05:00
The Corporation	The Comonwealth	· A Slate house next adioyneing	. 03:00:00
James Delahide Irish Papist	Nicholas Lynch	A Chaffe house next adioyne	01 : 00 : 00
Thomas Duffe Irish Papist	Waste	A waste house Roome	00 : 00 : 00
William Bennett Irish Papist	Phell ¹	A Chaffe house and garden plott with a backeside	01:10:00
Michall Hore Irish Papist	Waste	Two waste house Roomes	00 : 10 : 00
Michaell Archer Irish Papist	Wast.	A waste house Roome & Garden	01:00:00
Trinity Hospitall	Mary Samson	A Chaffe house and Backside	00:10:00
James Duffe Irish Papist	Luke Lowes	A Chaffe house and backside	00:12:00

MARIES PARISH

Proprietors Present Denomination Value in Names Tennants of houses or Lands the yeare 1640 Mary Neuell foure Chaffe Cabbins Lt Davies & 03:00:00 Irish Papist Darby Murphy The Corporation Edward Hartley A small shop 02:00:00 William Bennett Edward Hartley A. small shop 02:00:00 Irsh Papist William Bennett William Whitinge A Slate house with threeshop 09:00:00 Irish Papist Roomes ffrancis Dormer John Towgood Two Slatehouses a base court 15:00:00 Irish Papist ward house stables and kill house Thomas Duffe Robert Norfolke A slate house Back side and 05:00:00 Irish Papist kitchin Thomas Duffe William Dormer A Slate house backeside backe 07:00:00 Irish Papist Chamber and a little Garden

¹ Underlined in text and "So" written in margin.

239

II

George Dormer Irish Papist	Waste	A slate house kitchen Garden & a small Chaffe house	05:00:00
Thomas Duffe Irish Papist	Waste	A Slate house & Garden plott	06 : 00 : 00
James Rooth Irish Papist	James Rooth	A Slate house backeside kitchen two backe sides wast and chaffe house	08 : 00 : 00
Thomas Duffe Irish Papist	Andrew Browne	Two slate houses a base Court and a sma'l Garden	05:00:00
Marcus Blake Irish Papist	David denn	A Slate house Backeside and small Gardén.	03 : 00 : 00

	MARIES PAR		13	
Proprietors names	Present Tannants	Denomination of houses or lands	Valuein the yeare 1640	
Mary Neuell Irish Papist	Rich. Whitinge	A slate house Backeside and three small Gardens	o6 : oo : oo	
James Archer Irish Papist	Petter Iemes	A slate house Backeside kitchen and small garden	05 ; 00 : 00	
John Rooth Irish Papist	Walter Dauies	A slate basecourt backside and small garden plott	07 : 00 : 00	
Mary Nauell Irish Papist	Walter Dauies	A slate house kitchen and garden	o6 : oo : oo	
James Archer Irish Papist	William Walsh	A slate house Backe house Garden and backeside	04 : 00 : 00	
Mich: Archer Irish Papist	M ^r Baricke *	Two slate houses Backside and Gardinge	05:00:00	
Pattericke doyle Irish Papist	Wast	A wast house Room & Garden	01:00:00	
Lord Mountgarrett Irish Papist	Edmund Cullon	Two chaffe houses with a backe- side	02 : 00 : 00	
William Bennett Irish Papist	Petter Joyce	A Chaffe house and Garden	01 : 10 : 00	
Lord Mountgarrett Irish Papist	Waste	A waste Roome	00 : 10 : 00	
Mary Neuell Irish Papist	George Bartlet	A slate house and backeside	05 : 00 : 00	

MARIES PARISH

MARIES PARISH

Proprieto rs Names	Presents tennants	Denomination of houses or lands	Value in the yeare 1640
Mary Neuell Irish Papist	Lt: Master ¹ ffell	A Slate house base court and Garden	06:00:00
Lord Mountgarrett Irish Papist	William Waper	A Slate house and one wast Garden	04:00:00
ffrancis Dormer Irish Papist	Wast	A Wast Roome and Garden	00:10:00
ffrancis Dormer Irish Papist	Wast	A chaffe house and Garden plott	00:00:00
Mary Neuell Irish Papist	Wast.	A Wast Roome and Garden plott	01:10:00
Edward Commerford Irish Papist	Wast.	A Chaffe house and Garden	01:10:00
Dolany Irish Papist	Wast.	A Chaffe house and Garden plott	01:10:00
ffrancis Dormer Irish Papist	John Rawkins	A Chaffe house and Garden plott	03:00:00
Richard Phelan Irish Papist	John Rawkins	A slate house Garden and Chaffe Kitchen	05 : 00 : 00
Lord Mountgarrett Irish Papist	The Comonwealth	A slate house kitchen and Garden	04:00:00
Petter Phelan Irish Papist	Eusebeiu Cotton	A Slate house kitchin backe side and Garden	05 : 00 : 00

MARIES PARISH

15

Proprietors Names	Present Tannants	Denomination of houses or lands	Value in the yeare 1640
William fz Harris Irish Papist	Edmond Cullen	A Chaffe house	00 : 14 : 00
Andrew Barricke Irish Papist	Elizabeth Moore	A Chaffe house and Backeside	03 : 00 : 00
Andrew Barricke Irish Papist	Nicho. Sinnott	A Chaffe house and Backeside	03 : 00 : 00
Lord Mountgarrett Irish Papist	James Me Daniell	A Chaffe house Backeside and small Garden	03 : 00 : 00
James Nasy Irish Papist	Henry Samon	A Chaffe house backeside and small garden	00:00:00
Mary Neuell Irish Papist	Wast.	A Chaffe house Backeside and Garden	00:00:10
Mary Neuell Irish Papist	Wast	A wast house Roome & Garden	01:00:00

¹ Underlined in text and "So" written in the margin.

James Duffe Irish Papist	Wast.	A Chaffe house Backside and Garden	01:04:00
Thomas White Irish Papist	Wast.	A chaffe house and Garden	01 : 10 : 00
Thomas White Irish Papist	Robt Kelly	A Chaffe house and Garden	01:04:00

	MARIES	PARISH	16
Proprietors Names	Present Tannants	Denomination of houses or lands	Value in the yeare 1640
Nicholas duffe Irish Papist	Waste	A waste Roome and Garden	01:04:00
James delahide Irish Papist	Waste	A Chaffe house and Garden	00:00:00
James Delahide Irish Papist	Waste	A Chaffe house two waste Roomes three small Gardens	02:00:00.
James Duffe Irish Papist	Waste	Butts Parke	01:00:00
Thomas White Irish Papist	Waste	Three waste roomes and three small Gardens	01 : 10 : 00
James Delahide Irish Papist	Waste	A waste Roome and Garden	00 : 10 : 00
Michell Archer Irish Papist	Waste	Two wast Romes and two small Gardens.	00 : 00 : 00
Clement Geogche ¹ Irish Papist	Waste	A waste Roome and Garden	00:00:00
ffrancis Dormer Irish Papist	Waste	A waste Roome and Garden	00 : 10 : 00
Barnaby Dormer Irish Papist	Waste	A waste Roome and Garden	00:12:00

MARIES	PARISH
--------	--------

17

Proprietors Names	Present Tennants	Denomination of houses or lands	value in the yeare 1640
James Delahide Irish Papist	Wast.	A Wast Roome and Garden	00:12:00
James Dormer Irish Papist	Waste	A Wast Roome and Garden	00 : 12 : 00
Thomas White Irish Papist	Wast.	A Wast Roome and Garden	00 : 08 : 00
Clement Geoghe Irish Papist	Waste	A wast Roome and Garden	00:12:00

¹ This name underlined in text and "So" written in the margin.

.

James Rooth Irish Papist	Waste	Two waste Roomes and Two Gardens	00:00:00
ffrancis Dormer Irish Papist	Waste	Three waste house Roomes and three Gardens	01 : 10 : 00
Edward fz Harris Irish Papist	Waste	A waste and Garden	00:12:00
James Duffe Irish Papist	Waste	Three wast house Roomes and three Gardens	01:10:00
James Delahide Irish Papist	Waste	A waste Roome and Garden	00:08:00
Edward Comerford Irish Papist	John Neale	A Chaffe house and a small Garden	00 : 10 : 00
Edward Comerford Irish Papist	Edward Shignan	A Chaffe house and a small Garden	00 : 15 : 00

MARIES PARISH

Proprietors Names	Present Tannants	Denomination of houses or lands	value in the yeare 1640
James Archer Irish Papist	Thomas Harvey	Three Chaffe houses and three small Gardens	02 : 00 : 00
Edmond Birne Irish Papist	James Daniell	A Chaffe house A waste Roome & two small Gardens	02 : 00 : 00
Mandevill Irish Papist	James Daniell	Two Gardens	00:12:00
John Dormer Irish Papist	Anstas Dormer	A Chaffe House	00:10:00
lames Rooth Irish Papist	Waste	Two waste houses Roomes and a Garden	02:10:00
Edward Harris Irish Papist	Waste	A small waste and Garden	00:05:00
francis Dormer Irish Papist	William Samon	A wast and Two Chaffe houses & Garden	02:00:00
Barnaby Dormer Irish Papist	Nicholas Kealy	A Chaffe house wth a waste Roome and Garden	02 : 00 : 00
ohn Rooth Irish Papist	Mr Maynard Trooper	A slate house backeside & Garden	03 : 00 : 00
lemen White Irish Papist	Mr Maynard Trooper	A Slate house Base Court backeside & Garden	03 : 00 : 00
Nicholas Lynch Irish Papist	Vrias Dodd	A Chaffe house small backeside and Garden	01:04:00
lames Rooth Irish Papist	James Nasy	A Chaffe house backeside kitchen & Garden	01 : 10 : 00

243

Proprietors names	Present Tannants	Denomination of houses or lands	value in the yeare 1640
Edward fz. Harris Irish Papist	Edward fz. Harris	A great slate house Backehouse and Garden	05:00:00
Edward fz. Harris Irish Papist	Edward fz. Harris	Three slate houses and base court two backesides two backe houses and three Gardens	20 : 00 : 00
Barnaby Dormer Irish Papist	Lr. Conall Stephens	Two slate houses two Backehouses one Wasthouse and Garden	08 : 00 : 00
Barnaby Dormer Irish Papist	Waste	Two wast houses Roomes on Thatcht : Backehouse and Garden	10 : 00 : 00
Mary Neuell Irish Papist	Mich': Neuell	A great Slatehouse a Backeside three Gardens and two Chaffe houses	10 : 00 : 00
Edward fz Harris Irish Papist	Richard Whitinge	Two Slate houses two backe- sides & two small Gardens	07 : 00 : 00
James Rooth : and two Orphants, Irish Papists	Rogers-Gunner	A great longe slate house with a garden	15 : 00 : 00
Matthew Dormer Irish Papist	Parson Wilson & John Towgood	A slate house Backeside and Garden	04 : 00 : 00
Michaell Archer Irish Papist	John Sylvester	A chaffe house wth a small Garden	02:00:00
The Comonwealth	Wast	The great waste Roomes	00:00:00
The Corporation		A1	00 : 00 : 00
William Mottley Irish Papist	Richard Whitinge	A Slate house and a small Scale	05 : 00 : 00

MARIES PARISH

MARIES PARISH

Proprietors Names Denomination Present The value of houses or lands Tannants in the yeare 1640 ffrancis knoules Waste A slate house kitchen Backeside 10:00:00 Irish Papist and Garden A slate house wast Roome & Thomas Costelly James Dillan 06:00:00 Irish Papist Garden Widd Wilson A slate house kitchen and small James Dormer 05:00:00 garden Irish Papist John Mottley Captaine Abell Warren One slate house, little Backe-10:00:00 house kitchen Backeside and Irish Papist garden A slate house Backeside and small Garden Edward fz. Harris Mary Dormer 04:00:00 Irish Papist

¹ Remainder of description not in text.

244

19

Michaell Archer Irish Papist	John Bisshop	A wast Roome slate house, kitchen kill house & Garden	10 : 00 : 00
Marcus Blake Irish Papist	Xpofer fitz Pattericke	A wast Roome a small slate house and Garden	02 : 00 : 00
Clement Goegh Irish Papist	Clement Goegh	A slate house kitchen Backeside & Garden	05 : 00 : 00
Joane White Irish Papist	Waste	A Chaffe house Backeside and small Garden	00:00:00
Thomas Duffe Irish Papist	Corporall Andrewes	A Chaffe House Backeside and two Gardens	03:00:00
James Cuffe Irish Papist	Waste	Two chaffe houses and two Gardens	02 : 00 : 00
Thomas kenedie Irish Papist	Marcus Browne	A small slate house Basecourt Chaffe kitchen and Garden	04 : 00 : 00
Ann Cottle Protestant	Ann Cottle	Two Chaffe houses two wast houses Romes and one longe garden	04 : 00 : 00

MARIES PARISH

21

Proprietors names	Present Tannants	Denomination of houses or lands	Value in the yeare 1640
Edward fz Harris Irish Papist	Wast.	A Chaffe house and Garden	01 : 04 : 00
James Rooth Irish Papist	William Cahill	A Chaffe house Backeside and two Gardens	02:00:00
Mary Neuell Irish Papist	Darby Nowlan	A Chaffe house wth a small Roome & Garden	01:04:00
Morrish Neale Irish Papist	Nich: Wilson	A Chaffe house with a Garden	01:00:00
James Rooth Irish Papist	Waste.	A wast house Roome and Garden	00:14:00
Edward fz: Harris Irish Papist	L [‡] Thomas Shephard	Three Chaffe houses with two Gardens.	03 : 00 : 00
Barnaby Dor me r Irish Papist	Edmond Madocke	A Chaffe house with a Garden	00:00:00
francis Dormer Irish Papist	Wast.	A wast house Room with a Garden	00:00:10
James Delahide Irish Papist	Waste	A Chaffe house and Garden	00 : 00 : 00
James Archer Irish Papist	Waste	Two Chaffe houses and two Gardens	02 : 00 : 00
Nicholas Dormer Irish Papist	L ^t Thomas Shephard	Three Chaffe houses and three Gardens	04:00:00

Thomas Costollogh Irish Papist	Waste	A Garden	00:05:00
Niclolas Duffe Irish Papist	Waste	A wast house Roome and two Gardens	00 : 00 : 10
	MARIES	PARISH	22
Proprietors Names	Present Tannants	Denomination of houses or lands	Value in the yeare 1640
Edward fz: Harris Irish Papist	Waste	One waste house Roome and Garden	00 : 10 : 00
ffrancis Dormer Irish Papist	Waste	Two Chaffe houses and two Gardens	02 : 00 : 00
Michaell Archer Irish Papist	Waste	A Chaffe house and Garden	00:00:00
John Rooth Irish Papist	Waste	A Chaffe house and Garden	00 : 00 : 00
Michaell Archer Irish Papist	John Puckle	A wast Roome two Chaffe houses and three Gardens	02 : 10 : 00
Clement Goegh Irish Papist	Jesp Stanton	A wast house Roome a Chaffe house & Garden	00:00:00
Clement Goegh Irişh Papist	Wast :	Two Chaffe houses with a Garden	00:00:10
ffrancis Dormer Irish Papist	James Currin	Three Chaffe houses and two Gardens	01 : 10 : 00
ffrancis Dormer Irish Papist	Nich' Phelan & James Denn	three Chaffe houses Backeside and Garden	02:00:00
William Baricke Irish Papist	Waste	A Garden	00 : 10 : 00
Robert Shea Irish Papist	Edmond Keatinge	A wast house Roome and Garden	00 : 00 : 00

MARIES PARISH

Proprietors Names Value in the yeare 1640 Denomination Present Tannants of houses or lands Edward fz: Harris Irish Papist Edmond keatinge A Chaffe house and Garden 01:00:00 Thomas Duffe Irish Papist Waste A wast house Roome and Garden 01:00:00 A Slate house and wast with a large Garden 00:00:00

William Bennett Irish Papist	L ^t Thomas Shephard	A Chaffe house and Garden	00:00:00
ffrancis Abbie Irish Papist	Wast :	A wast house and Garden	00:10:00
Lawrance fferry Irish Papist	Waste	A wast house and Garden	00:05:00
Matthew Bennett Irish Papist	Wast	A chaffe house and Garden	00:00:00
John Mottley Irish Papist	Nich': Wilson	A Chaffe house and Garden	02:00:00
Thomas White Irish Papist	Waste	A wast house Roome and Garden	00 : 10 : 00
francis Dormer Irish Papist	Nich: Whitty	Three chaffe tenements a wast house Roome and fower Gardens	01 : 10 : 00
Edward fz: Harris Irish Papist	Wast	A wast house Roome and three Gardens	00:00:00

MARIES PARISH

Proprietors Names	Present Tannants	Denomination houses or lands	Value in the yeare 1640	
ffrancis Dormer Thomas Cony Irish Papist		A Chaffe house and Garden	00 : 00 : 10	
Edward fz: Harris Irish Papist	Waste	Two Garden Plotts	00:10:00	
Edward Com'ford Irish Papist	Waste	A house Roome and Garden	01:00:00	
		Thre wast houses Romes & three small Gardens	00 : 10 : 00	
William kealy Irish Papist			01 ; 00 : 00	
William Barricke Irish Papist	Waste	A Garden	00 : 10 : 00	
Pattericke Neuell Irish Papist	Waste	A Garden	00 : 10 : 00	
George Dormer Irish Papist	Waste	A Garden	00 : 04 : 00	
Michaell Archer Irish Papist	Waste	A small Garden	00:00:00	
Edward Harris Irish Papist	Waste	A waste house Roome and Garden	00:00:10	
Richard Delahide Irish Papist	Edm ^d Howlod & James Whelan	Two chaffe tenements with one Garden	01 : 10 : 00	
Edward Com'ford Irish Papist	Waste	A Chaffe house and Garden	00:12:00	

MARIES	PARISH

Proprietors Names	Present Tannants	Denominations of houses or lands	Value in the yeare 1640
Matthew fz: Harris Irish: Papist	John Hackett	Two Chaffe tenements with two Gardens	02 : 00 : 00
Thomas White Irish Papist	Wast	Two wast houses Roomes and two Gardens	01:00:00
Clement Goegh Irish Papist	Wast :	A Chaffe house wast and two Gardens	01 : 10 : 00
Margarett Thicknes Irish Papist	Wast.	Two wast houses Roomes and three Gardens	01 : 10 : 00
Cottle Protestant	Wast	A decayed Abbie and Garden	00 : 00 : 00
francis Dormer Irish Papist	William Whitinge	A Chaffe house and Garden	00 : 00 : 00
John Mottley Irish Papist	Wast	A Chaffe house and Garden	00 : 00 : 00
William Bennett Irish Papist	Wast.	A wast and Garden	00 : 08 : 00
Michaell Archer Irish Papist	John Buttler	A little Chaffe house & Garden	00 : 10 : 00
James Delahide Irish Papist	Wast:	A Garden	00 : 10 : 00
Paul : Duffe Irish Papist	Edmond : Halod	A Chaffe house and Garden	01 : 00 : 00
James Archer Jamss Archer Irish Papist		A great wast inclosed with a wall wherein is tanpitts and a Chaffe house	02:00:00

MARIES PARISH

Proprietors Names	Present Tannants	Denomination of houses or lands	Value in the yeare 1640
Edward fz Harris Irish Papist	Peirse Pursell	A Chaffe house a garden & butt of an old Castle	
Pattericke Neuell Irish Papist	Henry Cooke	A Chaffe house and Garden	
John ffery Irish Papist	John Griffith	A Chaffe house and Garden	
Mathew Dormer Irish Papist	Wast	A Chaffe house Backeside and Garden	

25

Nicholas fz: George Dormer Irish Papist	Wast	A Chaffe house	
Edward fz: Harris fz Richard Irish Papist	Wast.	A slate house two wast house Roomes and large Garden	
Pattericke Doyle Irish Papist	Wast.	A garden	
Jesper Hore Irish Papist	Wast.	A wast house Roome and Garden	
Walter Cottle Irish Papist	L ^t . Tho: Shephard	A great slate house waste Roome Backeside and Garden	
Thomas : Kenedy Irish Papist	L ⁴ : Coll' John Puckle	A Chaffe house and Garden	
Dannell Duffe Irish Papist	Lt. Coll' John Puckle	A Slate house Backeside and Garden	

MAR[I]ES PARISH

Proprietors Names	Present Tennants	Denomination of houses or lands	Value in the yeare 1640	
James Duffe Irish Papist	Wast	A Chaffe house and small backeside	00 : 00 : 00	
James Duffe Irish Papist	Esmond Keatinge	Two wast houses Roomes and a Chaffe house	01 : 10 : 00	
Morish Neale Irish Papist	John Bonbry	A Chaffe house wast house Roome and a slate stable	02 : 00 ; 00	
hn Boinbry Protestant John Rakins		A slate house base Court backe- side and Garden	10 : 00 : 00	
Jerom' Stanton Irish Papist	Rich: Bell	A slate house two backesides a slate kitchen and small Garden	05 : 00 : 00	
Anthony Barricke Irish Papist	M ^x Wolfe	A wast house Roome and a Slate house	05:00:00	
Jerom' Stanton Irish Papist	Rich: Bell	A Chaffe house with a small backeside	00 : 10 : 00	
John English Irish Papist Jo: English & Jo: Connicke		Two Chaffe houses	02 : 00 : 00	
Pattericke Neuell Irish Papist	Jo: Connicke & Edmond Duffe	A Slate house large wast house Roome & two Chaffe houses	10 : 00 : 00	
Clement Goegh Irish Papist	James Neale & Mich- Madocke	A wast house roome a garden plott one slate house and a Chaffe house	05 : 00 : 00	
Nicholas Dormer fitz Georg e Irish Papist	Wast:	A Slate house and Backeside	03:00:00	
Paule Duffe Irish Papist	Wast:	A wast house wth a small Garden	02 : 00 : 00	

249

MARIES PA	ARISH
-----------	-------

Proprietors Names	Present Tennants	Denomination of houses or lands	value in the yeare 1640	
Marcus Shea: Irish Papist	Wast:	A small house	00 : 00 : 00	
Anthony doyle Irish Papist	John Warringe	John Warringe Two slate houses with two backesides		
Clement Goegh Irish Papist	Wast: Two wast house Roomes backe- side and small slate house			
ames Delahide Irish: Papist	Wast	A Slate house and small back side	06 : 00 ::00	
		A great Slate house called the towne hall		
farcus Blacke Irish Papist	Barnaby Webb	A wast house Roome	00:00:00	
		Two Slate houses with two backeshouses and a wast Room	15:00:00	
Thomas knowles Irish Papist	Comonwealth	A Slatehouse	06 : 00 : 00	
lames Rooth and Will' Bennett Irish Papists		The fferry	14 : 00 : 00	

Rosse Liderties

ffirst begineth att the parish of lassoran¹ whereunto lyeth southward one quarter of a mile into the said Barronie the Castle of Camlinge ffrom thence there leadeth a valey eastward untill itt cometh to a place called Glanyglogh Skolty which stands one eighth part of a mile westward ffrom the Castle of Arnestowne in the Liberties aforesaid from thence to and old Butt of a Castle called ffinsocke which standes in the meare betwixt the lands of Ballymokary : in the said Liberties And lands of Maylers Parke in Bantrie ffrom thence leadeth to the height toward Maylers Parks aforesaid called Bohirniborow ffrom thence leadeth the said Bohir to a place called Crosse Pattrick which stands aboute the eighth part of a mile eastward from Ballymakary Towne, from thence Leadinge westward to a place called Askenviler where there is a little Brooke and Bogge, And lieth in the high and middle way betweene Ballymakary and Reylin: thence from that Brooke leadeth a dicth forty pearches longe betweene Reylin and Beggarin and within two: pearches of Beggarin towne Wastward : from :

² The letter k is underlined in text and "So" written in the margin.

thence a great dicth which lyeth westward from Beggerintowne, and meareth betwixt itt and Reylin and stricketh upp directlie to the very height and Midle topp of the mountaine or hill called knocklekan : which stands eastward from the said towne of Rosse A mile and a halfe ffrom thence leadeth a dicth eastward to the high way which goeth to Lekan towne, and Barniclanow and leadeth diretly to the said Barniclanow ffrom thence a little Brooke leadeth eastwarde alonge untill itt stricketh into the Mane River of Barrow whereunto lyeth the Castle Ckarke² with a quarter of a mile to the said Barniclanow southward to the said Brooke which Brooke stricketh in the Barrow att a place called the pill of Poulcapill under Aghvea : And is the meare betwixt Rosse Liberties and Bantrie. from thence southwards the Barrow leadeth to the first mentioned Pill of Clasoran the compasse in all is about seaven miles and a halfe.

The parish of Rosse is meared as followeth first att Classoran Wood thence westward to Glanglogh Skoltihy: Thence to a butt of a Castle: called ffinsocke thence runeth by a streame to Lorkans ¹ The first four letters are underlined in text and "So" written in margin; quaere Pill of "Clasoran"; see below.

Mill, thence goeth by a ditch which goeth to the height of the hill called Knocklecan thence leadeth by a ditch to Rathgonyerd thence leadeth by a Streame which springeth to the south ward of the same untill it goeth to Skarke floord thence leadeth the said streame to Aghlgran¹: thence to Aghna Mill And thence to the maine River of Barrow And thence southward runnes the said Barrow to the first menconed place called Classuran : And is in Compasse about five miles the meare of Balymakary beinge of the Parish of Old Rosse, And of the Libertyes of New Rosse is as ffolloweth first begineth att ffinsocke, from thence to the highway called Boherniborrow from thence to Crosse Pattericke, from thence to Askinviler :

14

ffrom thence to forstalls ffoord, from thence leadeth a little Streame and Bogge southward to the first mentioned place called ffinsocke and is nowe in compasse about two Milles The meare of Skarke beinge of the Parish of Bally-Ian, And of the Liberties of Rosse is as ffolloweth Itt first begineth att a ffoord called Skarke ffoord from thence a high way leadinge southward to Rathgongerd And from thence the said high way leadeth to Monmoyden : from thence to Barneclonce : from thence to Bane Ryagh : ffrom thence Runneth a Streame to Leyrane the said Streame Runnes from thence to the first mentioned place called Skarkefford and is compassed about one mile.

Proprietors Names	Denonination of Lands	Number Profittable of Accrs. Lands		Unproffittable Land	Value in the yeare 1640
Nich: Dormer Irish Papist	Arnestowne t of plovled ² land 30: Accers	Thirty Acces	Accers & 022 : 00 Past Bogg 004 : 00	Rock 004:00	£ 16 : 00 : 00
William Bennett Irish Papist	Stone house $\frac{1}{2}$ of a ploudland	Threescore Accers	$\left.\begin{array}{c} \text{Pastr,}\\ \text{Bogge}\\ \text{Meadd} \end{array}\right\} \begin{array}{c} 40:00\\ 03:00\\ 03:00 \end{array}$	Rock 014:00	18:00:00
Edward fz Harris Irish Papist	Cnockmill : 2 ploudlands 240 Accers	Two hundred and florty Accers	$\left. \begin{array}{c} Arab \\ Pastr \\ Bogg \\ Medd \end{array} \right\} \begin{array}{c} 220:00 \\ 05:00 \\ 05:00 \end{array} \right.$	Rock 12:00	100 : 00 ; 09
The Corporation	Madler Skarkbegg and Knocknaw $\frac{1}{2}$ a ploud: 60 Ac.	Threescore Accers	$ \left. \begin{array}{c} \operatorname{Arab} \\ \& \\ \operatorname{Pastr.} \\ \operatorname{midd.} \end{array} \right\} \begin{array}{c} \operatorname{o50:oo} \\ \operatorname{oo3:oo} \end{array} $	Rock 07 : 00	o6 : oo : oo
Edward fz: Harris Irish Papist	Iland ½ of a Plold : 60 Ac	Threescore Accers	$\left. \begin{array}{c} \operatorname{Arab} \\ \& \\ \operatorname{Pastr} \\ \operatorname{Bogg} \end{array} \right\} \begin{array}{c} \operatorname{o50:oo} \\ \operatorname{oo5:oo} \end{array}$	Rock 05:00	15:00:00
Edward fz Harris Irish Papist	Teylin 1 of a ploudland 60 Accers	Threescore Acces	Arab Pastr Bogg 002:00	Rock 004:00	15 ; 00 : 00
The Corporation	ffyas ‡ of A plodland 20 : Accers	Twenty Accers	$\left. \begin{array}{c} Arab \\ \& \\ Pastr \\ Medd \end{array} \right\} \begin{array}{c} old : oo \\ oo5 : oo \end{array} \right.$	Rock 005:00	07:00:00

ROSSE LIBERTIES

¹ The letters 1 g underlined and "So" written in margin.

2 " So" in margin

Proprietors Names	Denomination of Lands	Number of Accers	Profittable Lands	Unprofittable Land	Value in the yeare 1640
Clement Gouffe Irish Papist	South Cnock & Tomer $\frac{1}{5}$ of a plodld 24 : Ac:	Twenty floure Accers.	Arab Pastr Medd: 003:00	Rock : 04:00	[£] 12 : 00 : 00
Marcus : Blake Irish Papist	Blakes knock 1/40 pt. of a ploudland 3 Accers.	Three Accers One hundred & twenty Accers	Arable 3:00	Rock : 00 : 00	01:00:00
Richard : Lord Mountgarrett Irish Papist	Mountgarritt 1 plould land 120 Accers.	Arab & Past Mead 005:00 Wood 020:00 shrub 020:00 Bogg 010:00	A 020 : 00	Rock 020 : 00	04 : 00 : 00
James Delahide Irish Papist	Castle Moyle & White Rath : 1 of a plodland 30 Accers	Thirty Accers	Arab Past } 029:00	Rock oo1:00	15:00:00
Michael Archer Irish Papist	Archers land 1/40 pt of a plod land : 3: Accers	Three Accers	Past 03 : 00	Rock oo : oo	02 : 00 : 00
Edward Com'ford Irish : Papist	Conwayes land 1/60 pte. of a plod : land : 2 Acc'	Two Accers	Paster 02:00	Rocke oo: oo	03 : 10 : 00
James Rooth Irish Papist	Archers land \$ pte of a ploland	Twenty five Accers	$\left. \begin{array}{c} Arab \\ Past: \\ Mead \end{array} \right\} \begin{array}{c} o16:o\frac{1}{2} \\ o03:oo \end{array}$	Rock $004:0\frac{1}{2}$	16 : 00 : 00
	25 : Acc:		195 Acc:'	-	1

ROSSE LIBERTIES

ROSSE LIBERTIES

Proprietirs Denomination Names of lands			Denomination of lands	Numbers of Accers		ittable and		ofittable .and	value in the yeare 1640
ffrancis knowles Irish Papist	Staffordsland 1/60 pt. of a plo:land : 2Ac.	Two Accers	Arað Medd:	$001:0\frac{1}{2}$ $000:0\frac{1}{2}$	Rock	00 : 00	02 : 00 : 00		
Nicholas Dormer Irish Papist	Dormers land & k 1/30 part of a plo:land 4 Ac	ffower Accers	Arab Medd:	003:00 001:00	Rock	00 : 00	04 : 00 : 00		

252

3

Mary Neuell Irish Papist	Baggotts land & kippinge 1/30 part of a ploland	flower : Accers	Arrab Past }	04 : 00	Rock	00 : 00	07:00:00
Thomas Duffe Irish Papist	Ormonds : Lands $\frac{1}{2}$ of a plo : land 60 Acc':	Threescore Accers.	$\left. \begin{array}{c} \text{Airab} \\ & \\ & \\ \text{Past} \end{array} \right\}$	32:00	Rock	028 : 00	10:00:00
Pattericke : Doyle Irish Papist	Dinish Parke 20 pte of a plo : land	One Accer:	Past:	001 : 00	Rock	00 : 00	02:00:00
William Barike & James Duffe Irish Papists	Bremagams lands	Twenty Accers.	Arað & Past	020 : 00	Rock	:00:00	04 : 00 : 00
Edmond Prendergast Irish Papist	Prendergast Lands 1/120 pt of a ploudland	one Accer	Past :	001:00	Rock	00 : 00	01:10:00
Dormer Irish Papist	Barnaby Dormer land 1/120 pte of a plo:land 1 Acc':	One Accer:	Past	001:00	Rock	: 00 : 00	01 : 10 : 00
Joane Sutton Widdow : Irish Papist	Ballymacarry 1 plo : land 120 Ac.	one hundred & twenty Accers 214 : Ac':	Arab & Pasture } Bogg	095 : 00 015 : 00	Rock	010:00	15:00:00

ROSSE LIBERTIES

Unprofitable Land Proprietors Denomination Number Proffitable Value in of Accers Land the yeare 1640 Names of Lands Nich. Mayler Irish : Papist Skarke I plo: one hundred Past: 95:00 and twenty land : 120 : Acc Bogg: 15:00 Rock : 10:00 16:00:00 Accers Bennetts Lands 1/60 pte of a Plodld Two : Accers Past Rock 002:00 OI: IO: 00 00:00 2 Acc. 122 : Acc':

253

INDEX

A GENERALL ABSTRACT OF THE SEVERALL LANDS BELONGINGE TO IRISH PAPISTS WITHIN THE LIBERTIES OF ROSSE, DISTINGUISHING THEIRE QUALITIES.

Liberties of Rosse	The numbers of Accers Arab & Pastr.	Meadow:	Bogg :	Rock :	Wood :	The whole number of Accers :
The Liberties of Rosse :	800 :: ::	025 ::	:: 059 ::	: 127 ::	:: 040 ::*	: 1062.

AN INDEX OF THE NAMES OF IRISH PAPISTS

D. Α. Page Page M. Page Michaell Archer Patterick Doyle ... Richard Lord Mountgarrett .. 03 .. 03 .. 04 Michaell Dormer +. 02 Nicholas Mayler 05 James Delahide Thomas : Duffe 03 . . 04 N. . . Nicholas : Dormer ... Mary Neuell .. 04 .. 04 . . B. Richard : Dormer 04 P. Marcus Blacke 02 Edmond Prendergast 04 G. R. Clement Gouffe .. 03 ... James Rooth 03 • • ÷ • C. K. S. Jane Sutton Corporation of Rosse 04 02:02 . . 03 Edward Comerford ffrancis Knowles William Bennett 02 .. 03 . .

AN INDEX OF THE TOWNES NAMES BELONGINGE TO IRISH PAPISTS.

А.			Page	ff.			Page	Р.			[8]
Arnestowne : Archers : Land	::	::	02 03	ffyas			02	Prendergasts lan	d		02
				I.				R.			
B. Blakes : knocke			03	Island		••	02	Reylin			02
Buggotts : Land Ballymurrey ¹ : Bennetts : Land			04 04 05	К				S.			
C.			0,	Knockrew	••		02	Stoneheues Southknocke Staffords Land		•••	02 02 04
Cnockmill			02	М				Skarke		••	05
Castle Moyle : Conwayes Land		•••	03 03	Madlerkarke ffery		11	[02] 02	T.			
D.				Mountgarrett			03	Tomore	••	••	03
Dormers : Land Dinnish : Parke			02	0			2	[W	.]		
Dormers Land			03 03	Ormonds Land			03	White Rath			03
				1 Ourgana	Ballama	OTTV.					

¹Quaere Ballymacarry. ²Quaere, p. 4.

4

6

INDEX

Wexford January 29th 1654


I doe attest the aforementioned survey of Rosse and the Libertyes thereof to be accordinge to the nearest Estimate (in each particular) that could be obtained both from the Jurye and other the best Information & observation which we Had or Could procure The same being carefully examined is Returned by $me.^1$

Ed: Bradinge.

¹ This certificate appears after the "General Abstract" on p. 6 of text.

A true copy, M. J. MCENERY,

8th Decr. 1909.



CO. WEXFORD

The Barony of SCARWELLSH

The names of the severall Parishes & part of Parishes conteyned therein

PART OF MOCOYNE 1

KILRUSH

PART OF CARNOE²

ROSSEMENOG 3

PART OF KILLINHUE 4

FERNES⁵

CLOUNE

PART OF TEMPLESHANON 6

KILCOMBE


PART OF TOMBE 7

TEMPLESHANVOUGH⁸

ENNISCORTHY TOWNE AND LIBERTYES

¹ Cf., modern parish of Moyacomb ; remainder of parish in barony of St. Mullins, co. Carlow and barony of Shillelagh, co. Wicklow.

- Wicklow.
 ² Cf., modern parish of Carnew; remainder of parish in Gorey barony and in that of Shillelagh, co. Wicklow.
 ³ Cf., present parish of Rossminoge, barony of Gorey.
 ⁴ Quaere remainder of parish in Gorey barony.
 ⁵ Cf., present parishes of Ferns, Kilbride, and Ballycarney; remainder of parish of Ferns in barony of Gorey.
 ⁶ Remainder of parish in Ballagheen barony.
 ⁷ Cf., modern parish of Toome; remainder in Gorey barony.
 ⁸ Cf., present parishes of Templeshanbo, Monart, and St. Mary's, Newtownbarry.



The Generall Description of the Barrony of Scarwallsh &c

The Description of its meats and bounds Sc.

THE SAID BARRONYE lyeth norwest from the thence directly to the topp of Sleginge & thence Castell of Wexford and the nearest parte of itt distant 8 miles Begininge att the pill of Saint Jones alias called the River Ourune from thence upp the said Ourune till the ffoord of Tomduffe, the said River leading upp the little streame of Kiltighreagh along the said streame leading upp to Barmunge & from thence leadinge (a Pathwave) to the lands of Kimnespirine thence leadinge a little bogge, beetweene Minghore and Kemnespirine and from thence directlye to the streame of Baliheline and leadinge the said streame alonge till itt comes to the boundes betwixt Rahinurighfine & Glanglas from thence leadinge straightway through a Crocke of furres till itt comes along to the place called Toberidreighe, & leadinge alonge the streame till itt comes to the Orune aforesaid, and from thence leadinge the said Orune to the Brooke Cnacille & from thence the said Brooke Cracile leading to the place of the said brooke of Springe in the Mountaines Carriggduffe thence to Loggarrey & from thence to the toppe of Carriggduffe leadinge along the toppe of the Mountaine to Culintrigh & thence to the brooke of Aghuunchile leadinge alonge the saide brooke to Askenemingane and from thence to the topp of Stowleinbegg & thence to the Stowleinmore Toppe & downe descendinge the hill to Bareclodge, thence the said River Clodigh till the River Slane the Slane alonge up to Bunderve ; & upp the River Derve to Bunure & from thence directlye to the meare betwixt Culmilagh and Bolingattybegge thence along Askinningane to the topp of Sleartigh descending downe to the toppe that meares betwene Kiltilly & Bolingat aforesaid and thence through that Bogg directlye to Aghvalighnancrine and leadinge that streame to the River Muine, and thence the River Muine

To Aghsolishe and thence northward a ditch that meares betweene Vumringar & Muney to till the streame alonge that runes Downe ffrom Balielish & leadinge that streame till the towne of Bolimoriscime, and Carrinmeilderrigge leaveinge Carrane & Boly in the Barronye of Scarwalsh &

to Mongorime and thence to the streame leadinge to the Bann & the River Bann alonge till the ffoord of Belaghisg, then leaveinge the Bann & Crosseinge upp directly to the Bogg of Leingh to the meare that leades betwixt Baloghtirye & balimore leaveinge Ballimore in the Barronve of Scarwalshe, & thence the meare leades directlye to the topp of a hill, from thence a dicth alonge till the river of Kildudye & along that River till the streame of Kilcolsve & thence the said streame till the Deiz & the Deiz : along to Mahagh & from thence a little streame to Skagh Balidunigane from thence the meare leades direclye to Moncaliduffe & thence to Monegire & then Ellards dicth & from thence followeinge the little valley betwixt Corebally & Kilpirce till itt leades to Owneduffe, & raiseinge from Owneduffe in a Bigg dicth that leades alonge to Monegorigge & thence to Aghcrahine & from thence to Owneduffe, & then the Owneduffe along downe to the River Slane, the Slane downe alonge till itt comes to the pill of Saint Jones Alias called the River Ourne where wee begune The Corporacon of the towne of Eniscorthye being excepted

The severall Index to the ensueinge Survey are sett downe at the end of this Book as followeth.1

In page 54 a generall abstract of the lands belonginge to Irish Papists with its qualities.

In page 55 a Generall Abstract of the landes belonging to English Protestants with its Qualities

In page 57 An Index of the townes names belonging to Irish Papists.

In page 58 An Index of English Proprietors Names.

In page 56 An Index of the names of Irish Papists In page 59 An Index of the Townes names belonging to English Protestants

In page 60 An Index of the Castles Weares Mills Slate Houses belonginge to English Protestants In Page 60 An Index of Castles Weares Mills

Bridges Slate houses and formerly belonging to Ierish Papist.

'The textical pagination given here is incorrect; at page 53 of text appears the first "General Abstract"; see Table of Contents at beginning of vol.

BARONY OF SCARAWALSH

Part of Mocoyne Parish

THE DESCRIPTION OF ITS MEATES AND BOUNDS

That parte of the said Parish wch lyeth in the Barronye of Scarwalshe is meared from Bunderrye & upp the said Derry till the meare betwixt Bolingatt & Garrihastine, & from thence a streame alonge to the River Slane upp the Slane till Bunderrye where wee begune And bounded likewise with the Slane in South the River Derrye in the west, the lands of Baltimore on the east and Silela in the North

PART OF MOCOYNE PARISH

Proprietors names and qualifications	The Denomination of each parcell of land	The number of Accers by estimation	The qualitie & quantyty of profitable land	The unprofittable lands	The value in the yeare 1640
Dudley Colclough Rich Shortall Edw Masterson	Balisonige Balinesrahy Carrihasten	Fifteene hundred Accres	Wood 1000 : 00 Arable 0500 : 00		[£] 100:00:00
Irish Papist	& Logencye	1500	-		100:00:00

The said lands were in the yeare 1640 held as the inheritance of the said Dudley Colclough Richard Shortall & Edward Masterson in right of theire wives the daughters of Pattricke Esmonde a Protestant about the yeare 1638 Bounded as in the above description

The solyle wth Improvement will yield Rye Barley and Oates

 The number of Accres in this Parrish are fifteene hundred
 whearof
 wood 1000:00 \

 Accers
 Arrb 0500:00 \

Parish of Kilrush

The Description of its Meetes and Bounde

[3]

The parish of Kilrush begineth att Tombalicaden & thence the toppe of Carriggbracke, & thence downe descendinge to Ardgrenge & from thence directlye to the Wood of Boliboye & thence directlye from Boliboye to the River Slane upp the Slane till Cahirnenenige & then leaveinge And crossinge upp in the little streame to Askay, thence directlye to the toppe of Sleartigh & thence the topp of a hill alonge Pill Lemmondally & from thence the streame downe along Pill Aghmotye & then crossinge upp Pill Tombalicaden where wee begune

In all 1500:00

PARISH OF KILRUSH

	Proprietors names and qualifications	The denomination of each parcell of land	The number of accers by estimation	The qualitie & quantity of profitable land	The unprofitable land	The value in the yeare 1640
A faire Castle and Mill	Lord Baltimore English Protestant	Clohamon Balineparkye Cragmore Cragbegge & Bolifrancagh	fifteene hundred Accers	Wood 0500:00 Arab 1000:00		100 : 00 : 00
		Culmilaghe Corry and oulort of	five hundred hundred Accers	Wood 250:00 Arab. 250:00		40 : 00 : 00
		Corrye	2000			140:00:00

PARISH OF KILRUSH

The said [lands] were in the yeare 1640 held as the Inheritance of the Lord Baltimore from the Crowne Bounded with the River Slane att Sragheart & upp the Slane till a little streame comeing through Curraghnegattye & the said streame till a high way & thence to meare of Carihasten thence directlye to the toppe of the hill & thence directlye to the streame of Kilrush & the said streame along till the meare betwixt Rahine & Bolifrancagh & thence the said meare along till the River Slane where wee begune Bounded likewise with the Slane in South Farrinoneale in the west Mannor of Boliboy on the east and Culmilagh in the north

The soyle with improvement will yeild wheat rye barley oates

		PARISE	I OF KILRUSH			5
	Proprietors Names	Denomination of land	Number of Accers	Profitable land	Unprofitable land	Value in the yeare 1640
A smalle broken Castle a Church a ruined Mill and a meare	Borresh Kiltyle . Cnockneloure Balibernye & Balicaden	One thousand Accers	Wood 003:00 Arab 997:00		20 : 00 : 00	
upon a small brooke			1000			20:00:00

Bounded at the River of Aghskenisge & thence upp the said River alonge till the topp of the hill; & thence the toppe of the hill alonge Vill¹ Lembond alve & thence a little streame to Aghnemoty & thence another streame till Glancakye & thence to the topp of the hill along till Sraghlea thence downe along till the streame of the Mill and upp the said stream till Aghmensely thence directlye to Knocnaghy thence to Baremungane & thence directlye till Aghskenisg where wee beegune (The said lands were in the yeare 1640 held as the Inheritance of the said Edward Masterson fitz Rowland Irish Papist.

The soyle with improvement will yeild Rye Barley & outes.

Henry Kenny Protestant	Balirobigge & Balishane	Three hundred Accers	Arab	300 : 00	10:00:00
		300 Ac			10:00:00

The said lands were in the yeare 1640 held as the inheritance of Henry Kenny Protestant Bounded at Amanselly & thence to the toppe of Cnocnahye & from the said toppe till Rahingey & thence the streame upward till Aghmansely where wee begune : Boundeth likewise with Balibernye on the west Curraghlahine on the east Curraghduffe on the south & Kiltillye on the north : The soyle with improvement will yeld wheat rye barley & outes.

PARISH OF KILRUSH						
Proprietors Names	Denomination of Land	Number of Accers	Profitable Land	Unprofitable	Value in the yeare 1640	
Edward Masterson fitz Robert Irish Papist	Curraglahine & Baliamene	ffoure hundred. Accers	Wood . 10:00 Arab. 390:00		10:00:00	
	-	400 Ac.			10:00:00	

The said lands were in the yeare 1640 held as the inheritance of the said Edward Masterson Irish Papist held from the Crowne.

Bounded at Aghmulline & thence directly to the topp of Glanmore and thence directly to Cloghgranye thence to Ardgreny & from thence to Belaghrimnesar from thence to Balimorogh foord upp the said streame till where wee begune The soyle with improvement will yeild Rye & small Oates.

¹ Underlined in text and "So" written in margin.

BARONY OF SCARAWALSH

Thorentone Richa Wale Both Protestants. Bartho Breine Irish Papist	Rahinkilday	One hundred Accers	Arab	100:00	05:00:00
Irish Papist		100 : Ac:	-		05:00:00

The said lande were in the yeare 1640 held as the inheritance of the said Thorentone, Richard Wale Protestant & Bartho Breine Irish Papist

Bounded at Baremungane & thence downe along the Aska till the streame of Aghskenisge & from thence down the said streame till the meare betwixt Bolifrancagh & the aforesaid Rahine from thence to the meare of Boliboye & thence to Belaghnemide and thence Baremungane where wee begune. The soyle with improvement will yield rie & small oates

to belagimentide and thence barchungane where wee begune.	The soyle with	improvement	will yield the	a sman oa
The number of accers in this Parish are three thousand and eight hundred whereof	Arable past Wood	3037 0763 In	all 3800 Ac.	

Part of Carnoe Parish

THE DESCRIPTION OF ITS MEATES AND BOUNDS.

The parte of the said parish which lyeth in the Barrony of Scarwalsh is meared from Aghvelaghaancrine alonge that streame till Aghsolishe in the River Munge & thence leaveinge the munge & crosseinge northward in a ditch along to a streame, the streame alonge till Monganehoure & thence to the toppe of a hill descendinge downe the said hill directlye to Tometarrye and thence the high way to Aghvaltovarell, from thence to the meare betwixt Baliconrane & Mongormine & thence the toppe of the hill along till Barnefiberye & thence crosseinge downe directly till the streame of Aghmoty & thence to another Crosse streame, upp the said crosse streame till the said Aghvalaghnancrine where wee begune Carnoe west, Balicaden South & the hill of Sleboye East.

The soyle with improvement will yeilde Rye & small oates

Proprietors Names and Qualifications	The denomination of each pcell of land	The number of Accers by estimation	& qua	quality antity of able land	The unprofitable	The value in the yeare 1640
reine Kavanagh a Protestant	Monesleboye Toberbride Ascamore &	eighteene hundred Accers	Arab	1800 : 00		40 : 00 : 00
	Kilsanecane	1800	-			40:00:00

PART OT CARNOE PARISH

The said lands were in the yeare 1640 held as the inheritance of Breine Kavangh a protestant Boundeth att the foord Aghsolish in the Munge, from thence crosseing in a ditch to the streame of Balielish & thence the streame betwixt Toberbride and Baliconrane from thence to the toppe of the hill, thence to the toppe of Sleboy & thence westward descending the hill till Aghascanegare & thence to Aghdunisile thence to Aghesolish where wee begune. Bounded likewise wth the lands of Carnoe on the west, the lands of Balielish on the north the lands of Muntnorish on the east & the land of Balitarsney on the south

PARISH OF CARNOE

PART OF CARNOE PARISH

Proprietors Names	The Denomination of Land	Number of Accers	Profitable land	Unprofitable land	Value in the Year 1640
Henry Kenny Protestant	Baliconrane	One hundred and sixtye Accers	Arab 160 : 00		03 : 00 : 00
		160			03:00:00

The said lands were in the yeare 1640 held as the Inheritance of Henry Kenny Protestant

Bounded att the foord of Balilesh meareing with Toberbride & thence uppwards the streame till itt comes to the foord of Baltonarell and from thence the bogge directlye to the foord wheare we begune

Bounded likewise with the Barronye of Gorrye in the north the lands of Balilesh on the weast the lands of Toberbride the east side and the lands of Muney on the south

The soyle with improvement will yeild Rye & Oates.

M ^r Clebrocke a Protestant	Balielishe	Eight hundred Accers	Arab	800 : 00	20:00:00
		800			20:00:00

The said lands were in the yeare 1640 held as the inheritance of M^I Clebrocke a Protestant. Bounded att Monganehoure & thence to a streame the said streame till the River Munge, thence through the Bogge till Aaghvalttovarelle thence to the Tometilrush & thence the highway till Monganehoure where wee The soyle with Improvement will yeilde Rye barley and small Oates

Nicho Loftus a Protestant	Balitarsney	One hundred Accers	Arab.	100:00	05:00:00
		100 Ac.		1	05:00:00

The said lande were in the yeare 1640 held as the Inheritance of Nicho: Loftus a Protestant. Boundeth att Aghdunisaile & from thence to the toppe of Sleboye & thence to Toberilericlagh & thence to Aghedunisile wheare wee begune Bounded also with the land of Ascamore on the north, The Sleboye hill one the east Bolinrush West & Balicaden south The soyle with improvement yeild rye & small oates.

PART OF CARNOE PARISH

Proprietors Names	Denomination of land	Number of Accers	Profitable land	Unprofitable land	Value in the yeare 1640
Morish Kavanagh Irish Papist	Bolinrush	Seaven hundred Accers	Arable 700:00		15:00:00
		700			15:00:00

The said lands were in the yeare 1640 held as the inheritance of the said Morish Kavanagh Irish Papist Bounded att Aghvaleghnenchrine, and thence the streame thereof till Munge & thence leaveinge the Munge & crossinge till the meare beetwixt the Ballytarsney and the foresaid Bolinrush & thence to the meare that leades betwixt Balicaden & the foresaid lands, thence the said meare till Aghmetye & thence crosseing upp the said streame till Lembondallye and thence directlye till Aghvelaghnenchrime were wee begune Bounded with Knocneloure on the west Balicaden South & east & Balitargney¹ on the north The soyle with Improvement will yeild Rve and Oates

west Balicaden South & east & Balitargney¹ on the north. The soyle with Improvement will yeild Rye and Oates The number of Accers in this parish are three thousand & foure hundred & sixty all all arable and pasture —In all 3460 Ac.

¹ The letter g underlined in text and "So" written in the margin.

263

8

BARONY OF SCARAWALSH

Part of Rosminoge Parish

[T]HE DESCRIPTION OF ITS MEATES AND BOUNDS

That parte of the said parish wch lyeth in the Barronye of Scarwalsh bounded with the River of Carrane & upp the River along till the place that

crosseth to Sleglinge & thence the meare directlye to Conemanaghmore & from thence the River alonge till where wee beegune

Proprietors Names	Denomination of lands	Number of Accers	Profitable lands	Unprofitable lands	Value the yeare 1640
Henry Masterson Protestant	Clonemanagh	One hundred and twenty Accers	Arab. 120 : 00		05:00:00
		120			05:00:00

The said lands weare in the yeare 1640 held as the Inheritance of Henry Masterson Protestant The number of Accers in this parish are one hundred & twenty Accers all arable-120.

Part of Killinhue Parish

IO

THE DESCRIPTION OF ITS MEATES AND BOUNDS

The parte of the Parish of Killinhue, which lyeth Askateiglea from thence to a streame the streame in the Barroney of Scarwalshe, begineth att along till Aghcarane where wee begune Bounded Aghcarane, & thence the streame till the Toppe of with the Parish of Rosminoge one the south Parish Slebane & thence through Slebanes side till itt of Killinhue one the east Kilikile North mone directes betwixt the River & the Leir & thence to side west.

Propretors Names	Denomination of lands	Number of Accers	Profitable Land	Unprofitable Land	Value in the yeare 1640
S ^r Edward Winkfild Protestant	Bolimorisrime & Garaninilderigg	ffoure hundred Accers	Arab. 400 : 00		12:00:00
		400 : Ac	-		12:00:00

The said lands weare in the yeare 1640 Held as the Inheritance of Sr Edward Winkefild Protestant Bounded likewise as above said

The soyle with Improvement will yeild Rye Barley & small Oates

The number of Accers in this parish are foure hundred Accers : All arable and Paster-In all 400 Ac.

Parish of Fearnes

THE DESCRIPTION OF ITS MEATES AND BOUNDS.

The said parish begineth att the Bridge of Fearnes & from thence the Highway till Ashstucke: The River Deir from thence till the meare betwixt Balintogher and ffearnes from thence the Bann along upp till the little streame of Bolinasbove thence to Knockrahingey & from thence to Barnehimsane & from thence to the Toppe of a

Glaghicanve & from thence directly to Ardgrenve and from thence BelaghcimueSacke to the foord of Balimorogh and thence to the meare betwixt Boliboye and Rahine the said meare alonge till the River of Slane the Slane downe alonge till Bunbange upp the said Bann till the foord of Fearnes alias the Bridge of Fearnes where wee begune : Bounded with the Slane in South the deir on the east the parish of Kilrush on the West and the Parish of Kilcoime on the north.

hill alonge till the toppe of Sleboye Hill And from the toppe of Sleboye Hill along till the

-	Proprietors Names & qualifications	Denomination of each parcell of land	The numbe of Accer by Estimation	The quantity and quality of profitable land	The unprofitable land	The value in the yeare 1640
A large stone house two milles & two wears uppon the river Slane	Thorentone Eng: Protestant Richard Wale Eng: Protestant Bartho Breine Irish Papist	Bolliboye Castle Ormond Balingeille Balimorogh Balicarnye Tombracky & Guraghduíe	Seaventin Hundrede Accers	Wood 300:00 Arab 14 0 0:00		50:00:00
			1700			50:00:00

PARISH OF FEARNES

The said land weare in the yeare 1640 held as the Inheritance of the said Thorentone Richa: Wale, Protestants, & Bartho Breine Irish Papist Bounded att Aghneroe & upp that little streame till a dicth & thence to the wood of Balinrahine thence the meare leades till Aghtimbrak and thence to the meare of Bolicahir & from thence to the 1

Theire beinge 1700 hundred in this page and 200 in the other in joynt possession betwixt 3 wherof 2 are protestants & the other a papist : Wee have in drawing out the extract distinguisht the severall Titles : Estimatinge 2 thirds as protestants land & the other amongst the a fore feited² lands

PARISH OF FEARNES

12

From thence to the River of Baliamen & upp the said River till the meare of Rahine & thence the meare leades directlye to the meare of Bolifrancagh and thence the said meare alonge till the River Slane the river Slane alonge downe till Aghneroe where wee begune Bounded likewise with the Slane south the landes of Tincurrye one the east, the lands of Baliamen on the north Ballimores land on the west.

The soyle with improvement will yeild wheat Rye Barley & small oates

Proprietors Names	Denomination of lands	Number of Accers	Profitable lands	Unprofitable Lands	Value in the yeare 1640
Thornetone Eng: Protestant, Richa: Wale Eng. protestant, Bartho Breine Irish Papist	Balilughye	Two hundred Accers	Arab. 200 : 00		05:00:00
		200			05:00:00

The said land weire in the yeare 1640 held as the inheritance of the said Thorentone & Richard Wale Protestants & Bartho: Breine Irish Papist Bounded att Aghencynellee & thence upp the River Bann till the River of Crorge the said River along till Kimruane & thence along an Aisky till wheare wee begune. Bounded with the River Bann East Crory North Tincurry South and West.

The soyle with improvement will yeild Rye & small Oates.

 1 For remainder of boundary description see beginning of p. 12 of text. 3 Underlined in text and " So " written in the margin.

11 & OI

BARONY OF SCARAWALSH

William Turner Irish Papist	Tincurrye	Eight hundred Accres	Arab	800:00	20:00:00
		800			20:00:00

The said lands weare in the yeare 1640 held as the inheritance of William Turner Irish Papist.

Bounded att Aghneroe thence to Belaghboye thence an Asky till the River Bann the Bann alonge till the Slane the River of Slane upp till the Aghneroe wheare wee begune Bounded likewise with the River Slane the South the River Bann on the east the land of Balilugh on the north & Balicarny on the west

PARISH OF FEARNES

	Proprietors Names	Denomination of land	Number of Accers	Profittable lands	Unprofittable lands	Value in the yeare 1640
A castle one mill in repaire and another ruined Mill two ruined bridges upon the river of Bann, one church and an abbey and two	Edward Masterson Fitz Robert Irish Papist	Uperfearnes Crorye Monedurloge Aghnemoe Bolinedroome Kavanasland	Six hundred Accers	Wood 100:00 Arab. 500:00		100 : 00 : 00
weares			600 : Ac	-		100:00:00

The said land were in the yeare 1640 held as the inheritance of Edward Masterson Irish Papist, the above mentioned lands though itt usally paied but for six hundred yett is by estimation att least 2000 Accers boundeth att the Mill of Fearnes upp from thence directly till the toppe of Knockemalight from thence to the streame of Aghnegorpe the said streame to Cloghgranye thence to Ardgrenye & from thence the meare alonge till the foord of Tombracke from thence directlye till the streame of Crorry the said streame then downewards till the River Bann the Bann upp till the place wheare wee begune. Boundeth likewise wth the River Bann in the East Balilugh on the south Balicarney weast & Muntnorish estate one the North

The soyle with Improvement will yeild wheat Rye Barley & Oates

Edward Masterson Irish Papist	Balimore Ballifollye Baliregan Bolicreene Kilkesane Balinekillye Balinmulline & Balintogher	Six hundred Accers	Arab	600 : 00	100 : 00 : 00
		600 Ac	-		100:00:00

The said land weare in the yeare 1640 Held as the Inheritance of Edward Masterson Irish Papist the above mentioned lands though it usually epaied but for six hundred yet is by estimation att least two thousand Accers begineth meareinge att the Bridge of Bullinmulline, & thence upp the Bann till Tobernattinge & from thence to the Lagh, from thence to a little streame beyond Balimore & thence to the River of Balifoyle,¹ The last mentioned land beinge six hundred Accers were Antiently A.B.² the lands and comonly reputed a parish of it selffe & the tyeths whereof did belonge to Edward Masterson Proprietor in 1640.

¹ Boundary description continued on next page.

² Quaere reference to Abbey lands vide p. 295, Pat Rolls Jas. I.

266

PARISH OF FEARNES

And from thence to the streame of Kilcolsye and thence to Kemruane from thence directly to the River Bann up the said River till the Bridge of Ballinnulline where wee begune. Bounded alsoe with the Deir on south Brakenigh on the East, The River Bann on the west Muntnoris Estate on the North, The soyle with improvement will yeilde Rye and Oates. The Loertwone of Fearnes & the lande therunto belonging vizt Kilborow, *vide in libro episcopali* Kilthomas, & Bolinasboge being pt of the said parish being bishops Land.

Proprietors Names	Denomination of Land	Number of Accers	Profittable Land	Unprofitable Land	Value in the yeare 1640
Edward Masterson fitz Roulant Irish Papist	Balibegsleboy	One thousand Accers	Arab 1000:00		40:00:00
IIIsh Papist		1000			40:00:00

The said land were in the yeare 1640 held as the inheritance of Edward Masterson Fitz Roulande Irish Papist. Bounded at Aghnesgaligge the streame from thence till Cloghrapye thence directly till the toppe of Carriggbracke & thence the toppe of the hill along to Barnehimsane and thence to Asranegirigh¹ the said Asra hill till Aghnesraliggy where wee begune Bounded with Clony on the east Kilthomas South Curraghlahime west and Balitarsney one the North. The soyle with Improvement will yeild Rye, Wheat Barley & small Oates

S ^r Henry Walloppe a Protestant	Iffernoge	Seaven hundred Accers	Arab	700:00	15:00:00
		700 Ac			15:00:00

The said land were in the yeare 1640 held as the Inheritance of S^r Henny Walloppe Protestant Bounded att doranes Bridge and the Bann from thence till the Mill of Fearnes thence meareinge alonge with Balintogher till itt comes to the Deir & thence the Deir along till Aghstucke the highway from thence to Doranes Bridge where wee begune Bounded likewise with the River Deir on the east Balintogher on the north the Bann weast & Tomsallagh South

The soyle with improvement will yeild Rye and Oates The number of Accers in this parish are five thousand six hundred whereof

rab	5200]	In all
Vood	0400 }	5600

Part of Cloune Parish

M

THE DESCRIPTION OF ITTS MEATES AND BOUNDES.

The said Parish begineth att the Slane where the Bann runes therein and thence upp the saide Bann alonge till Doranes Bridge from thence the Highway till Aghstucke thence the Deir along till you leave Mahagh within the Parish of Cloune abovesaid & thence Balidanigane to the Moore of Moncaliduffe and soe to Monegire and thence following Ellard Dicth till you come to Cloghlouris thence the highwaye till you come to Barneboye & from thence to follow the little streame called the Owneduffebegge till you come to the Slane upp the Slane till itt comes to the place where wee begune, Boundeth likewise with the Barrony of Belaghgeene on the east The barronye of Gorrye on the north the manner of ffearnes on the west the River Slane on the South.

0	
CLOUNE	PARISH

Proprietors names and qualifications	The Denomination of each parcell of land	The number of Accers by estimation	Profitable Land Eighteene hundred Accers	The unprofitab Land	Value in the yeare 1640
S ^r Hennry Walloppe Protestant	Cloune Kilibegg & Tomsalagh	Eighteene hundred Accers	Arab 1800 : 00		30:00:00
		1800			30:00:00

¹ The letters sr underlined in text and "So" written in the margin.

267

14

BARONY OF SCARAWALSH

The said land were in the years 1640 held as the inheritance of Sr Henry Walloppe Protestant

Bounded Roundlye with the River Slane in south the River Bann weast the landes of Fearnes on the north the River Deir alonge one the east

The soyle with improvement will yeilde Rye Barley & Oates

		CLOUNE PAR	ISH		16
Proprietors names	Denomination of land	Number of Accers	Profitable Land	Unprofitable Land	Value in the yeare 1640.
S ^r Henny Walloppe Protestant	·Oulortarde	One hundred & twenty Accers	Arab 120:00		05:00:00
Trococallt		1100013			05:00:00

The said lands were in the yeare 1640 held as the inheritance of Sr Henny Walloppe Protestant

Bounded with a little brooke upp from the Deir till Aghnecarta & thence to Cliroe & from thence the same dicth alonge till Kildeis & thence to an ould kill by the more and from thence to a little foord under the meare of Garisinnott & thence the Deir alonge till you come to the place where wee begune Bounded likewise with the lands Tomssallagh west Knockduffe East Garrisinnott north and Carrane south

Sr Hennry Walloppe Protestant	Carrane and Balisonige	One hundred & forty Accers	Underwood 05 Arab 130:00	06 : 00 : 00
		140 :		06:00:00

The said lands weire in the yeare 1640 held as the inheritance of Sr Hennry Walloppe Protestant

The soyle with improvement will yeild Rye Barley & Oates

Bounded with a brooke from the Deir upp to Aghnecarta alonge to Kasaduffe comeinge directlye to the more of Ballisoniges streame and the said streame meareinge with Garriduffe till you come to Knocknemucke & soe downe the littly Valley to the Deir the River Deir alonge upp till where wee begune Bounded alsoe with the lands of Gariphelim one the east side the land of Tomnemaghtirye south the land of Oulortard north & the land of Tomsallagh weast

CLOUVE PARISH [CLOUNE PARISH]

17

Profittable Unprofittable Proprietors Denomination Number Value in lands Names of land of land the yeare Accers 1640 Sr Henry Walloppe Monegire Three score and Arab 02:00:00 70:00 tenn Accers Protestant 7001 02:00:00

The said land weire in the yeare 1640 Held as the Inheritance of Sr Hennry Walloppe Protestant

Bounded from Skaghleagh to Molanegilly & from thence to a peece of an ould ditch, on the side of a Knocke, & so directlye to the More of Monegire thence followeing that Moore till you come that side of Kilcombe & thence directly upp to the said Skaghleagh where wee begune.

Bounded likewise with the lands of Knockliduff northwest the Barronye of Belageene east Balinesimonagh South

A small Castle a Mill and a weare upon a small River	Edwa Synnott Irish Papist	Tomnemaghtiry & the third part of Balisonige	One hundred Accers	Underwood 10:00 Medd 03:00 Arab 87:00	05:00:00
Small Alver			100 : Ac		
			and a series		05:00:00

PARISH OF CLOUNE

The said land weare in the yeare 1640 held as the inheritance of Edward Synnott Irish Papist

Bounded att Owneduffebegge & thence to a ditch betwene the Rahine & the same & soe followinge the meare betwixt Carrane & itt till you come in the brooke under Balidamore, & followeinge the said Brook alonge till the Owneduffebegge where wee begune Bounded likewise with Carrane on the North the land of Balimortagh east the lands of Balinebarnye South the lands of Rahine weast

The soyle with improvement will yeild wheat barley & oates

CLOUVE PARISH [CLOUNE PARISH]

Proprietors Names	Denomination of land	Number of Accers	Profitable land	Unprofitable land	Value in the yeare 1640
Edward Synnot Irish Papist	Balinesimonagh	One hundred thirty Acres	Arab. 130:0		05:00:00
	1/1	130 Ac			05:00:00

The lands weare in the yeare 1640 held as the inheritance of Edward Synnott Irish Papist

Bounded att Aghneharye upp the brooke as itt dropes till Molanegullye and soe to Skaghleagh from thence the Moore of Monegire & soe Ellards dicth thence upp to Skaghbunye, thence downe the dicth till yow come to a little brooke and thence to Aghneharye where wee begune Bounded likewise wth Balimoretagh on the south Gariphelim west, Monegire North & Ellard dicth east

The soyle with Improvement will yeild Rye Barley & Oates.

David Synnott Irish Papist	Rahine	One hundred & twenty Accers	Unwood Arab	06:00 114:00	06:00:00
	1	120 : Ac			06:00:00

The said land weare in the yeare 1640 held as the Inheritance of David Synnott Irish Papist.

Bounded from the Slane upp alonge the Deir till you come to Knocnemuke from thence directlye to Owneduffebegge thence the said River to the Slane The River Slane upp till Bundeir beinge the place where wee begune. Bounded likewise with the River Slane on the West, the Deir North Tome east and Owneduffe begge South

The Soyle with Improvement will yeild wheat, Rye & Barley & Oates.

CLOUVE PARISH [CLOUNE PARISH]

Proprietors Denomination Number Profitable Value in Names ofland of Accers Land the yeare 1640 David Synnott Ballidamore One hundred & Arab 140:00 10:00:00 Irish Papist forty Accers 140 Ac 10:00:00

The said land were in the yeare 1640 held as the Inheritance of David Synnott Irish Papist

Bounded from the Killine streame upp to Cloughlouris, from thence to Ellards dicth and thence to Jonas dicth till yow come in the meare of Corebally thence to Barneboye and thence downe the Brooke to Clomine and thence upp the said streame or brooke to Killine where wee begune

Bounded likewise with Balimortagh in the east Core Bally South Balinebarny weast Tome on the north.

The soyle with Improvement will yeild wheat Barley and Oates.

IS

BARONY OF SCARAWALSH

Daniell Kavanagh Irish Papist	Balimortagh & Gariphelim	Two hundred Accers	Arab	200 : 00	05:00:00
		200 Ac			05:00:00

The said land weare in the yeare 1640 held as the Inheritance of Daniell Kavanagh Irish Papist.

Bounded from Aghneharye upp the streame till you come to Ascaduffe and thence followe the same till you come in the midest of the moore betwixt Balisonige and the same, thence alonge till you come in the streame of Balidamore, thence upp the said streame till Cloughlouris from thence the highway of Ellardes Dicth and from thence to Skebony and thence downe the valley till you come to the streame of Aghneharrye where wee begune Bounded alsoe with Knocliduffe North Balinesiminagh east Balidamore South and Carrane weast

The soyle with Improvement will yeild Rye Barley & Oates.

Proprietors Names	Denomination of land	Number of Accers	Profitable land	Unprofitable land	Value in the yeare 1640
Daniell Doyle Irish Papist	Garri-Synnotte Killdeishe Knockliduffe &	Foure hundred Accers	Underwood 04:00 Arab 396:00		10:00:00
	Moncaliduffe	400 : Ac	-		10:00:00

The said land weare in the yeare 1640 held as the inheritance of Daniell Doyle Irish Papist.

Bounded with the River betweene Mahagh & Garrisynnott till it comes to Åghgaranboye soe the meare leades directly to the Toope of the hill of Balidunigane & from the floord under the Grange & thence the moor of Caliduffe till you come in the meare of Monegire which beinge'a peece of an ould dicth & thence directlye from that to Purrloggmore, thence to Ascaduffe & thence to follow the Clighroe alonge till you come to the streame of Kildeis & thence the streame dicth to the outside of a bogge & thence directly to the foord under the weare thence upwards the Deir till you come where wee begune, Bounded likewise with the landes of Tomsallagh west, The Barrony of Belaghgeene East, The lands of Balinesimonagh South, & Mahagh North

The soyle with improvement will yeild rye, barley & Oates

Richa ^d Ellard Irish Papist	Ballidunigane	Foure score & tenn Accers	Arab	90:00	03:00:00
		90: Ac			03:00:00

The said lands were in the yeare 1640 held as the inheritance of Richard Ellarde Irish Papist Bounded from Skaghbalidunigane to Knocnebrone and soe to a floord under the Grange thence directlye in the

Mountayne called Firked thence directlye to the Crosse of Aghgaranboye thence Skaghbalidungan where wee begune Bounded likewise wth Kildeis south and weast the Barrony of Belaghgeene east & the barrony of Gorry on the north The number of Accers in this Parish are three and Arab areas

The number of Accers in this failsh are three (niau	3202		
thousand three hundred and tenn whearof	Wood	0025 >	In all 3310	
	Medd	0003		

Part of Tampeelsane Parish

21

THE DESCRIPTION OF ITS MEATES AND BOUNDES

The parte of the parish which lyeth in the Barronye of Scarwalshe begineth meareinge from the River Owneduffe upp to Monegorigge and thence to Agheraghine from thence the streame downe to the River Owneduffe from thence the Owneduffe to the Slane, the River Slane upwards to the streame Owneduffebegge, thence upp the

said streame to Barneboye and soe the meare betweene Balidamore and itt till yow come to Jonas dicth & thence the little brooke downe along till the River Owneduffe where wee begune

Situated with the Barrony of Belaghgeene south and east The River Slane weast Balidamore on the north

PARISH OF KILLCOIMB

PART OF TAMPELLSANEN PARISH

Proprietors names and Qualifications	The Denomination of each parcell of land	The number of Accers by estimation	The quality & quantity of profitable land	The unprofitable land	The value in the yeare 1640
5" Henry Walloppe Protestant	Tomnefonsoge Balinebarny And Coreballye	Seaven hundred & three score Accers	Underwood 08:00 Arab 752;00		20:00:00
		760 Ac	-		20:00:00

The said landes weare in the yeare 1640 held as the inheritance of S^z Henny Walloppe Protestant Bounded as above said

The soyle with Improvement will yeld wheat rye barely	& oates		
The number of Accers in this parish Seaven	Wood	0087	In all 760
hundred three score whearof	Arab	752 5	

Killcoimb Parish

THE DESCRIPTION OF ITS MEATES AND BOUNDES

The said parish begineth meareinge att Aghcaraneece & upp thence the said streame till the toppe of the Mountayne & thence the toppe of the mountayne along till the meare of Mingbea & Carrigglegane and from thence to Aghtelsane thence to the River of Culclorane and from thence to the toppe of Cnowahingeye from thence to Barnehimsane thence directlye to the toppe of Skerrigge The said Toppe alonge till Ascabalinekillye thence descendinge downe the hill the said Ascabalinekillye till Aghcaraneece where wee begune.

Bounded with the lands of Balibegsheboye south and west Toberbride North and the Bann East.

	Proprietors names and qualifications	the denomination of each parcell of land	The number of Accers by estimation	The qualitity & quantitye of profitable land	The unprofitable land	The value in the yeare 1640
A Castle	Lord Muntnorish	Baliduffe Monesoutagh Rahine	One thousand Accers	Wood 300:00 Arab 700:00		50 : 00 : 00
A small stone house & a church	Protestant	Carriglegane & Culneline Culclorane & Cnocangarrow	Six hundred Accers	Wood 10:00 Arab 590:00		06:00:00
			1600 Ac	-		56:00:00

KILCOIMB PARISH

The said landes were in the years 1640 held as the Inheritance of Lord Muntnorish a Protestant

				23		
Proprierors Names	Denominatiõ of land	Number of Accers	Profit La:		Unprofitable Land	Value in the yeare 1640
Lieut. Ansloe Protestant	Clonye	five hundred Accers	Wood Arab	10:00 490:00		10:00:00
		500 : Ac				10:00:00

The said landes were in the years 1640 held as the inheritance of Lieut Ansloe Protestant The within boundeinge boundeth the whole Parish in generall

The soyle with Improvement will yeild Rye, Barley and oates.

The number of Accers in this Parish are two	2 Arab	1780:002	In all 2100:00
thousand and one hundred	f Wood	0320:00 5	

Part of Toume Parish

THE DESCRIPTION OF ITS MEATES AND BOUNDES.

The said parte of the said Parish begineth meareinge att an Asca runeinge into the River Banne & from thence to the meare betwixt Melsoige and Cloroige and from thence the meare leades to the streame beyond the towne of Ballimore from thence the meare leades directly to the bogg of Leinagh from thence to the foord of Aghbelaghisgye, thence upp the River Bann till it leaveth the same and crosseth in the meare betwixt Cnockangarrow & Camoline from thence to the River of Culclorane & thence downe the said River till the Bann, upp the Bann till the Asca where wee begune, Situated with the landes of Cloloige the lands of Balimore East and South, The Bishopes landes of ffearnes on the west side and the Barronye of Gorrye on the North

24

PART OF TOUME PARISH

Proprietors The Denomination The number The quality & The Value The names and of each parcel quantity of unprofitable of Accers by in the yeare Qualifications ofland estimation Profitable land land 1640. Camolne Nine hundred A stone Lord Mountnorish Melsoige & thirty Arab 930:00 40:00:00 house a Protestant Cranecrenecty Accers mill & a 8 bridge Tullobegg 930 Ac 40:00:00

The said land were in the yeare 1640 held as the inheritance of Lord Muntnorish Protestant

The aforesaid boundeinge boundeth that part of the parish in general

The soyle with improvement will yeild wheat Barley and oates

In this Parish Arab 930 Ac.

Tempellsanvogh Parish

THE DESCRIPTION OF ITTS MEATES AND BOUNDES

The said Parish begineth from Buneclodye downe to the River Slane downe the river to Scarwalshe the Slane alonge & thence to Aghene Sallye and from thence the said streame of Aghnesallye to Aghgilirarigh and from thence to Aghvalighbea, and thence along that streame till it comes to the Uron in the ford of Tomeduffe and from thence the meare of the Barronye beinge Scarwalsh aforesaid leading along till you come to Bunclodye where wee begune Beeinge likewise situated wth the River Slane east side the Barronye of Bantry South and weast the River Clodigh on the North.

TAMPELLSANVOGH PARISH

Proprietors Names and Qualifications	The Denomination of each parcell of land	The Number of Accers by estimation	The qualititye & quantitye of profitable land	The Unprofitable land	The value in the yeare 1640
Dudly Colclough Pierce Butler Irish Papist	Remnespirine Kiltireagh Monglas Mongane & Tincurrye	Two Thousand Accers	Wood 300:00 Arab 1700:00		40 : 00 : 00
		2000			40:00:00

The said landes weare in the yeare 1640 held as the inheritance of the said Dudly Colclough and Pierce Butler Irish Papist

Bounded at Aghneglare and thence that streame along till you come in the meare betwixt Barmungye & Kiltireagh crosseinge from thence downe the woode till Kemnespirine & thence the meare betwixt Kemnespirine & Cloaden, & from thence to the streame of Balihelline and thence to the meare betwixt Rahinririghfine & Glanglas, from thence to a knocke of Furres hill Toberidcheigh, & from thence to the River Ourune till where wee begune, att Aghneglare, situated with the River Ourne on the weast & north The Barronye of Bantry south and east

The soyle with improvement will yeild Rye, Barley & oates.

TAMPELLSANVOGH PARISH							
Proprietors Names	Denomination of land	Number of Accers		fittable and	Unproffitable land	Value in the yeare 1640	
Dudley Colclough S ^r Morgan Kavanagh and Will Boy Irish Papists	Reclane	Twelve hundred Accers	Wood Medd Arab	600 : 00 07 : 00 593 : 00		12:00:00	
		1200 : Ac	_			12:00:00	

The said lands weire in the yeare 1640 held as the inheritance of Dudley Colclough S^T Morgan Kavanagh and William Boy Irish Papists Bounded att the River Clodighe alonge till Aghrosnegare, & thence the highway of Derynebuegh. thence to Caranbaliduffe, & from thence to Rahinreagh, thence to the Slane, the River Slane upp till Clodighe where wee begune aforesaide. Situated with the River Slane North the River Clodigh on the West the lands of Culleattine South and East

The soyle with improvement will yield wheat rye barley & oates

Garrald O Breine Irish Papist	Culeattine	One hundred & fifty Accers	Arab	150:00	10:00:00
		150 : Ac			10:00:00

The said lands weire in the yeare 1640 held as the inheritance of Garrald O Breine Irish Papist The soyle with improvement will yeild wheat rye barley & oates

Hennry Kenny Protestant	Balidonoghreagh	Two hundred Accers	Wood Arab	20:00 180:00	05:00:00
		200 : Ac	-		05:00:00

The said lands weire in the yeare 1640 held as the inheritance of the said Hennry Kenny Protestant The soyle with Improvement will yeild Wheat rye barley & oates 25

TAMPELLSANVOGH PARISH

Proprietors Names	Denomination of land	Number of Accers		fittable and	Unprofitable Land	Value in the yeare 1640
Thirlagh O Breine Irish Papist	Cureduffe	Two hundred Accers	Wood Arab	20:00 180:00		06:00:00
		200: Ac				06:00:00

The said landes were in the yeare 1640 held as the Inheritance of1

The meares & boundes of the three afore specifyed valladges are jointely sett downe as followeth vizt. Culeattine Balidonoghreagh and Cureduffe bounded at Bunglassyroe and upp the said streame untill itt comes to a broadestor e that meares betwixt CloneIbrine and the towne Balidonoghreagh, from thence to the toppe of the Hill Cnockbane from thence to an off Springe of the said Bunglassyroe, thence the meare leades betwixt Reilane and Culleattine and thence Bunglasse alonge to the Slane the River Slane upp till Glassimore the Glassimore upp till the place where wee begune Bounded likewise with Reilane on the north, Drimeree on the weast the quarter of Church South and the River Slane East

Lewis Breine Irish Papist	The one halfe of Balinehalline	Two hundred Ac	Arab Wood	170:00 030:00	06:00:00
Garrald OBreine Irish Papist	a part of the other halfe of the same	three score & six accers	Arab	066 : 00	02:00:00
Hugh OBreine Irish Papist	Another part of ye same halfe	three score & six accers	Arab	066 : 00	02:00:00
Joseph Farrell Irish Papist	and another part of the same halfe	three score & eight accers	Arab	068 : 00	02:04:00
		400 Ac	-		12:04:00

The said lands were in the yeare 1640 held as the inheritance of Lewis Breine, Garrald OBreine, Hugh OBreine & Joseph ffarrell Irish Papist off the said Balinehalline there did belonge two hundred Accers to the Lewis Breine to Garrald OBreine three score and six Accers.

TAMPELLSANVOGH PARISH

To Hugh OBrien three score and six acers and to Joseph Farrell three score and eight accers Bounded att Glassimore from thence to Ascanemogh from thence to Margery Crosse and thence to Ascancarrane and thence to Glassimore and the said Glassimore downe till where wee begune Bounded with Kilcullen South Glassimore north and west Caranroe on the east

The soyle with improvement will yeild Rye Barley & small Oates

Proprietors names	Denomination of land	Number of Accers		fittable and	Unprofittable lands	Value in the yeare 1640
S ^r Morgan Kavanagh Irish Papist	Bolinevor crane	Five hundred Accers	Wood Arab	025 : 00 475 : 00		20:00:00
		500 Ac	-			20:00:00

The said lands were in the yeare 1640 held as the inheritance of Sr Morgan Kavanagh Irish Papist

Bounded att Bunglasynecehye from thence to Aghenlighbane, thence to Clinefoly, from thence to Glasybalihenry and thence to the mountayne Carrigduffe from the descent of the Hill to Monefelye & thence the streame along till the River Clodigh and thence the Clodigh till Glassinecehye where wee begune Bounded likewise with Killvogane land on the north, the Carriggduffe on the west Clone Ibrine land south & Bolipracas east

The soyle with improvement will yeild rye barley & small oates.

¹ Quaere, Thirlagh O Breine.

27

Sr Morgan Kavanagh	Carane-	Three score	Wood	01:00 ¹	12:00:00
Irish Papist	Kiltenure	Acres	Arab	50:00	
		60 Ac			12:00:00

The said lands weire in the yeare 1640 held as the inheritance of Sr Morgan Kavanagh Irish Papist.

Bounded with Bareclodye & thence the streame along to the streame of Baremonefekye & from thence to Bareclodye where wee beegune bounded likewise with Kilbranis on the north Carriggduffe weast Bolineur rerane east and south The soyle with improvement will yeild Rye & small oates

	TAMPELLSANVOG	H PARISH			29
Denomination of land	Number of accers			Unprofitable land	Value in the yeare 1640
CloneIbrine Bolibracas	Eight hundred Accers	Wood Arab	300 : 00 500 : 00		30:00:00
	of land CloneIbrine	Denomination of land Number of accers CloneIbrine Eight hundred	of land of accers land CloneIbrine Bolibracas Eight hundred Accers Wood Arab	Denomination of landNumber of accersProfittable landCloneIbrine BolibracasEight hundred AccersWood Arab300 : 00 500 : 00	Denomination of landNumber of accersProfittable landUnprofitable CloneIbrine BolibracasEight hundred

The said lands weare in the yeare 1640 held as the inheritance of Sr Morgan Kavanagh Irish Papist Bounded with Aghrosnegare & thence the highway to the church of Kilmasell, from thence the right meare to Clinefollye, from thence to Aghculighbane, that streame of Culighbane alonge to the River Clodigh the River Clodigh alonge down till Aghrosnegare where wee begune bounded likewise with the County of Catherloe North Bolinevorcrane weast, Balidonoghreagh south and the Reilane east.

A Castle A Mill two	Dudley Colclough Irish Papist	Moynert Coregrage Culcarny ffaringea Culevane Curragduffe Kilteillye	Five thousand Accer '	Wood 1500:00 Mont 0500:00 Medd 0010:00 Arab 2990:00	200;00:00
bridges & a weare		Dowinne Moycorye Balivreene & Balineminagh	5000 Ac		200 : 00 : 00

The said lands were in the yeare 1640 held as inheritance of Dudley Colclough Irish Papist

TAMPELLSANVOGH PARISH

30

Bounded from Bunglassye to the Mill of Moinart and from thence to Leaghnienekillimore from thence to the highwaye betwixt Corgrage & Mongbegge thence crosseinge that highway to Kilcondie & from thence to Polanemolighy and from thence the highway leadeinge to Mungemore & thence to the Brooke of Ballindegane & leadeing the same brooke Aghnenaw, & along that streame to the springing well of the same from thence leadinge the meare to the topp of Carrigcleven called Farbrigey and from thence alonge to a little Bogge bewtixt Balimore & Culneneane & from thence the River Urron, downe the Urron to a little Baracke betwixt Curaghdubolye and Curraghduffe leaveing the same meare till it goes to a ditch betweene Cloroige and Curagduffe, & from thence straight to the topp of Slevemeile, & thence downe the descent of the hill to a foord called Aghnebricke, and from thence to the toppe of Culintrigh thence to the toppe of Carriggduffe, from thence to Loughcarey from thence to Bareknakille & from thence along to Uron, thence downe the Uron alonge till Bunelaskye where wee begune.

The soyle with improvement will yeld wheat rye and barley & oates 1"So" in margin, quaere an error for 10 acres.

BARONY OF SCARAWÁLSH

Proprietors Names and Qualifications	The Denomination of each parcell of land	The numbr. of Accers by Estimation	& q1	quality uantity table land	The Unprofitable Land	The value in the yeare 1640
oseph Farrell Irish Papist	Kiliseagh	Three Score Accers	Wood	60 : 00		02:00:00
		60 Ac.	-			02:00:00

The said lands were in the yeare 1640 held as the inheritance of Joseph Farrell Irish Papist Bounded in the aforesaid boundeinge beinge a parcell of wood within the composes of the landes aforesaid

	1	AMPELLSANVOGH	PARISH			31
Proprietors Names	Denomination of land	Number of Accres		fitable ands	Unprofitable lande	Value in the yeare 1640
Sir Morgan Kavanagh Irish Papist	Balimore Curraghnegree & Balicristell	Eight hundred Accers	Wood Mount Arab.	10:00 100:00 690:00		20:00:00
		800 : Ac	_			20:00:00

The said landes were in the yeare 1640 Held as the Inheritance of Sir Morgan Kavanagh Irish Papist

Bounded att Bareurrone, & from thence downe the said Urron to the Streame of Culneneane & Bolimore, the streame alonge to the fountaine thence to a crosse, & from thence crosse the highway to a place called Darke & from[? thence] to Bareaskefiltane from thence to Askeboliclohamon & from thence to the toppe of the Mountayne Carriggduffe, and from thence down the descent of the mountayne to Bareuron where wee begune ; Bounded likewise with Balliloskye on the est side the landes of Cloroige on the weast, the lands of Culneneane on the south and the landes of Balidonoghreagh on the north.

The soyle with Improvement will yeild Rye barley & small oates

Sr. Morgan Kavanagh Irish Papist	Clorogbegge	Three hundred Accers	Wood Mont Arab	20:00 60:00 220:00	10:00:00
		300 Ac			

The said landes were in the yeare 1640 held as the Inheritance of Sr Morgan Kavanagh Irish Papist Bounded att Bareuron, and thence downe the Urone to a little brooke meareinge betwixt Clorogbegge & Clorogmore, the same brooke leadeinge stright to Stowleinbegge, and thence downe the descent of the mountayne to Bareuron where

TAMPELLSANVOGH PARISH

32

Bounded likewise with the lands of Bollimore one the cast side the lande of Camedowne one the west side the landes of Culneneane on the South and the landes of Curraghnegree on the North side. The soyle with Improvement will yeild Rye & small oates.

Proprietors Names	Denomination of Land	Number of Accer	Profittable Land	Unprofitable Lande	Value in the yeare 1640
Callough M¢William OBreine Irish Papist	Clorogemore	Three hundred Accers	Wood 030:00 Mont. 0100:00 Arab 0170:00		06 : 00 : 00
	-	300		-	

wee begune :-

The said landes weare in the yeare 1640 Held as the Inheritance of Callough MeWilliam Irish Papist. Bounded at the Uron & Raiseinge from the same through the Channell of a bogg to a dicth upon the drye lande

and straight from thence upp to the toppe of Slevemeile and from thence straight to the of Springe of a streame, that is betweene the two Cloroiges & downe the streame to the Uron, & then downe the Uron till you come to the place where wee begune, Bounded likewise with Barenehaske on the weast, The landes of Fillaghgoure on the east side, the landes of Kilteily on the south and the landes of Curraghnegree on the north

The soyle with improvement will yeild Rye & small oates.

Dudley Colclough Hugh OBreine & Joseph Farrell Irish Papist	Carigg Brasye	Three hundred Accers	Medd Wood Moore Arab.	003:00 006:00 006:00 285:00	10:00:00
		300	_		

The said landes weare in the yeare 1640 Held as the Inheritance of Dudley Colclough Hugh OBreine & Joseph Farrell Irish Papist

TAMPELLSANVOGH PARISH

Bounded in the Uron & thence upp the Uron to Bunlaskye from thence to Aghnecoultragh, thence to Agilicaragh, from thence to Aghnalivea and from thence followinge a dicth on the right hand of the Highwaye untill you come into the outside of the same dicth and then crosse the highwaye alonge to the little channell untill you come to a dicth and from thence through a little bogge untill you come Aghvelaghvea aforesaid then followe the streame untill you come into a dicth that meareth betwene S^r Henny Walloppes land, and the landes of the aforesaide Carrigg Brusye thence followeinge the same dicth untill you come to the end thereof & thence into the Uron aforesaid where wee begune. The landes of Eniscorthy on the east Tempelscoby on the weast Tomeduffe on the south Tintore Killalegane on the north side

The soyle with improvement will yeild wheat, Rye Barely & Oates

Propritors names	Denomination of land	Number of Accers	0.50	fitable and	Unprofitable land	Value in the yeare 1640
Hugh OBreine Irish Papist	Moynbegge	foure hundred Accers	Wood Pastr Arab	010 : 00 010 : 00 380 : 00	-	10:00:00
		400 Ac				

The said landes were in the yeare 1640 held as the Inheritance of Hugh OBreine Irish Papist.

Bounded in Laskye thence to Leihankillmore thence to Kilcondie thence to Baremoynemore thence to the stream of Ballindegane thence downe the same to Laskye, thence downe the Laskye till the place where wee begune, Culcarny west, Ballindegan North, Clonejordaine East, Moinartewood South.

The soyle with improvement will yeild Rye Barley & Oates

*		TAMPELLSANVOGH	PARISH	*	34
Proprietors Names	Denomination of land	Number of Accers	Profitable Land	Unprofitable Land	Value in the yeare 1640
Callough m¢Will O Breine & Hugh OBreine Irish Papist	Three Moedyes	One hundred Accers	Wood 04:00 Arab 96:00		03:00:00
		100 : Ac		Í.	

The said landes were in the yeare 1640 Held as the Inheritance of Callough m^oWilliam & Hugh OBreine Irish Papist Bounded att Ascancarane till the Glassye thence downe the Glassye till the River Slane, thence a dicth leaveing the Slane to the toppe of Molanreagh, thence directly betwixt Moedy & Tombricke to Ascancarane where wee begune Bounded likewise with the River Slane east Kilmakedermottroe weast, Tombrick on the south & Glassye on the north

side

The soyle with improvement will yeild wheat Rye Barley & Oates

BARONY OF SCARAWALSH

A Stone house	Hugh Breine Irish Papist	Tomebricke	Foure hundred Accers	Wood Arab	0200:00 0200:00	20:00:00
weare			400 : Ac			

The said landes were in the yeare 1640 Held as the Inheritance of Hugh OBreine Irish Papiste

Bounded att the streame of Ballinturnor, where itt runes into the Slane and thence to an Askay that is betwixt Carranroe & Tombricke thence to the toppe of the wood in the meare betwixt Carranroe and Tombricke till you come in Ascanecarane thence to Molanreagh thence to the Slane, the River Slane downe till you come into the streame of Ballinturnor where wee begune

Bounded likewise wth Ballinturnor on the South Caranroe weast Moedy on the north and the River Slane one the east.

The soyle with improvement will yeild Wheat Rye Barley & oates

		TAMPE	LLSANVOGH PAR.	ISH		35
	Proprietors Names	Denomination of land	Number of Accers	Profittable land	Unprofitable Land	Value in the yeare 1640
A Stone house two mills two weares	Breine M®Daniell oure Breine, Lisagh M®Morogho Breine Garrald o Breine, & S ^r Morgane Kavangh Irish Papist	Baliduffe Ballinturnor Monfine Culcleierre & Tomgarrow	One thousand two hundred & three score Accers	Wood 0100:00 Arab 1160:00		60:00:00

The said landes weare in the yeare 1640 held as the Inheritance of Breine M^o Daniell oure Lisagh m^o Morrogh Garralt OBreine and Sr. Morgan Kavangh Irish Papist.

Of which theire did belonge to Breine m⁶ daniell oure 315 Accers to Lisagh m⁶ Morrogh 515 Accers to Garrald OBreine 315 Accers to Sr Morgan Kavangh 115 Accers, Bounded att the streame of Anagh where itt entereth into the River Slane & up a longe the same streame till the pointe of the parke which is part of the lands of Baliwilliamroe thence to the dicth of Balinenane, & the same round till the streame aforesaid, the same streame to Aghnehemerye aforesaid thence to Aghnaringe, thence to Agh Balinturnor, thence to the River Slane the Slane downe to the streame of Anagh, where wee begune, Bounded likewise with the River Slane on the east ; Ballywilliamroe on the weast Tombricke on the North & Anagh on the South

The soyle with improvement will yeild wheat rye barley & oates.

Liseagh mc Morogh O Breine dudley Colclough Morish Mc Daniell Oure OBreine,	Tomnedillye Tomefflough Tomnegippine & Anaghe	ffoure hundred Accers	Underwood 15:00 Arab 385:00	20:00:00
Garrald OBreine Edmond McHugh & ¹ OBreine Joseph Farrell		400 Ac		-

The said landes weire in the yeare 1640 held as the inheritance of Liseagh mc Morogh O'Dudley² Colclough Morish m^c daniell oure Garrald O'Breine Edmond M^o Hugh & Joseph ffarell Irish Papists.

¹ "So " in margin.

² Quaere O Breine.

TAMPELLSANVOGH PARISH

Of which theire did belonge to Lisagh m^c Morogh one hundred & fiftye Accers, to Dudly Colclough 40 Accers to Morish Mc Daniell oure forty Accers, to Garrald O'Breine in Tomeflough & Tomnegipine one hundred Accers To Joseph Farrell forty Accers Bounded in the streame betweene Portnesanagh & the Anagh wher itt goes into the River Slane & upp the said streame to Agheneghane & thence the same streame that meareth betweene the woods of Baliwillyamroe and Tomnedilly & the to the offspringe thereof thence acharroll pitt & thence to a greate ocken tree comonly called Crandrileir : Thence crose the woods till you come downe to Aghnegarrye, thence a little streame till the bogge that meareth betweene Tomcorrye & Tomnedillye aforesaid from thence to the springe called Tometarey & thence downe the same till a white thorne tree, & thence directly to the Slane Upp the River Slane till where wee begune, Bounded likewise with the Slane on the east side Balidae weast, Baliwilliamroe Tomcory

The soyle with Improvement will yeild wheat rye Barley & oates

Propretors Names	Denomination of lande	Number of Accers	Profitable land	Unprofitable Land	Value in the yeare 1640
Derby Kavanagh Morrish Mc Daniell OBreine and Callogh mc William OBreine Irish Papist	Tomcorrye	Foure hundred Accers	Arab 400:00		20 ; 00 ; 00
		400 Ac			

The said Tomcorrye were in the yeare 1640 held as the inheritance of Derby Kavanagh Morrish mc Daniell & Callogh mcWilliam Irish Papist.

Of the said Tomcory there did belonge to Derby Kavanagh 133: Accers to Morish me Daniell 133: Accers and to Calogh me William 133: Accers bounded att the streame of Allindowne where itt goeth into the River Slane thence upp the said streame till the meare betwixt Tomnedillye and Tomcorye aforesaid from thence to a springe called Tometarey and thence downe the same springe straight way till a white thorne theire & from thence straight way to the River Slane, and then downe till where wee begune

The soyle with improvement will yeild wheat Rye Barley & oates

TAMPELLSANVOGH PARISH

The River Slane till you come to the streame of Allinedowne where wee begune; Bounded likewise with the River Slane on the east side; The landes of Balinarskall on the west Culogenish on the south and the landes of Tomnedillye on the north side

Proprietors Names	Denomination of land	Number of Accers	10 10 10 10	itable and	Unprofitable land	Value in the yeare 1640
Edmond Hire & Liseagh m ^e Morogh Breine	Balinekillye Baliwilliamroe & Tomnenole	Nine hundred Accers	Woodd Medd Arab.	360 : 00 003 : 00 537 : 00		29 : 00 : 00
Irish Papist		900 Ac				

The said landes were in the yeare 1640 Held as the inheritance of Edmond Hire Lisaugh me Morogh OBreine Irish Papistes

Off them did belonge to Edmond Hire

To Liseagh me Morogh alias Breine

800 Accers: 100 Accers:

Bounded att the poynt of the Parke (beinge parte of the landes of Balliwilliamore, the streame that meares at the landes of Tomeflough and upp the said streame that is betweene the landes of Tomnedilley & the landes of Balliwillyamore aforesaid to Aghinghane and thence upp the streame that meareth with Tomnedilly aforesaid to the place where itt begineth from thence by the tichkett of the wood to a greate oacken tree with three armes comonly called Crandrileir, from thence to the highway that is without the wood that meareth with the landes of Ballidae, thence to a pathway that leadeth from Clone Jordoune to the Wood of Ballinekillye, thence to an ewe tree that standeth in the wood and from thence to a greate stumpe of an oaken tree; that is in the way cross over till you come to a pitt that is in Correduffe, & straight way through a knockes of furres to aghneglough : thence to Aghgarraltsugagh thence to the same streame againe and downe the streame till you come to the poynt of the Parke land where wee begune Bounded likewise with Tomgarrow on the east, Clonejordain weast Caranroe & Balliduffe north Tomnedilly South .

The soyle with Improvement will yeild wheat Rye Barley & Oates.

BARONY OF SCARAWALSH

TAMPELLSANVOGH PARISH

Proprietors names	Denomination of land	Number of Accers	Profitable Land	Unprofitable land	Value in the yeare 1640
Edward Synnott Irish Papist	Caranroe	Five hundred Accers	Wood 200:00 Meadd 002:00		20:00:00
		500 Ac.	- Arab 298:00		

The said landes weare in the yeare 1640 held as the Inheritance of Edward Synnotte Irish Papist

Bounded att the three Hillockes that meareth beetweene the landes of Balliwilliamore, Knockduffe and Caronroe from thence to Rahinderye & thence to an oaken tree with both itts endes in the ground & thence in the meare beetweene Knockduffe and Caranroe aforesaid to the highway in the toppe of the hill, and downe the descent of the hill to a heape of stones that meareth wth the lands of Ballinelahalline, and from thence crosse the little Cnocke of furres to a springe called Tobernesillocke thence through another knockes of furres to kissanegirigh, thence Barecarane Balinehaske Raiseinge from thence, cresseinge the wood till you come to a springe that meareth betweene the landes of Tombricke and Caranroe from thence to a spring that meareth betweene the lands of Balliduffe and Caranroe (aforesaid) and upp the same streame till you come to Aughnedeere, from thence to Agheglough, & from thence upp to the three hillockes where wee begune) Bounded likewise with Baliduffe & monefine on the east, Knockduffe on the weast Ballwmroe & Balinekilly South Coulegarrow & Tombricke on the north side

The soyle with Improvement will yeild rye barley & oates

TAMPELLSANVOGH PARISH

Proprietors Names	Denomination of Land	Number of Accers	Profitable Lande		Unprofitable land	Value in the yeare 1640
Callough m ^e Will OBreine Thirlagh M ^e Daniell OBreine & Hugh OBreine Irish Papist	Keilmacdermot- teroe & Culgarrow	Two hundred Accers		100 : 00 100 : 00		10:00:0

The said landes were in the yeare 1640 Held as the Inheritance of Callough mcWilliam Thirlagh mcDanill and Hugh OBerine Irish Papist

off which there did belonge to Callogh meWilliam 50 Accers to Thirlagh meDaniell 50 Accers & to Hugh OBreine 100 Accers) Bounded att Buneascancarane, and upp the same till you come to Cosannegirighe, from thence to Tobernesilloge, thence to Bareaskynegonigh & thence that Askye to Glassimore, downe till where wee begune, Tombericke beinge on the east Balinelahalline, weast Caranroe South Glassimore North.

Edward Synnott Irish Papist	Balihumelty	Two hundred Accers	Wood Arab	50 : 00 150 : 00	10:00:00
		200 : Ac			

The said landes were in the yeare 1640 held as the Inheritance of Edward Synnott Irish Papist

The soyle with improvement will yeild Rye Barley & small oates.

Bounded att the Foord Aghtnaghty, uppwards from the said floord to a pitt and from thence to Ascaroe, and from thence to a crosse upon the Hill of Carnigh; thence alonge till youe come to a springe and that Runeinge springe upward till wheare wee begune, Sraghmore on the weast, Ballinehalline North, Caranroe east and Balinekilly South.

38

TAMPELLSANVOGH PARISH

Proprietors Names	Denomination of Land	Number of Accers	Profitable Land	Unprofitable land	Value in the yeare 1640
Dudley Coleclough & Edmond Hire Irish Papist	The one halfe of Knocduffe and the other halfe thereof	Two hundred Accers	Wood 010 : 00 Arab 190 : 00		10:00:00
		200 : Ac:			

The said landes weare in the yeare 1640 Held as the Inheritance of Dudly Colclough and Edmond Hire Irish Papists The soyle with improvement will yeild wheat rye & oates

Bounded att Fastruhane springe thence the hill of Carnigh to the meare of Caranroe, thence to a great oak tree that lyeth upon the way to Sigillmore thence the springe till where wee begune

Dudly Colclough Irish Papist	Farindonoghfine	One hundred Accers	Arab	0100:00	00:00:00
	the second	100 Ac			01:00:00

The said landes were in the yeare 1640 held as the inheritance of Dudly Colcough Irish Papist. Bounded with Balihumelty on the North side ; thence a ditch; and from thence a runeinge springe till where wee begune.

Joseph Farrell and William Jordaine Irish Papists	Moneleye	One hundred & fifty Accers	Wood Arab	50:00 100:00	40 : 00 : 00
		150 Ac			

The said landes were in the yeare 1640 held as the inheritance of Joseph Farrell and William Jordaine, Irish Papists

TAMPELLSANVOGH PARISH

The one Moyety of the within village Monelcye belongeth to the said William Jordaine and the other Moyety to Joseph Farrell aforesaid.

Bounded with Farindonoghine aforesaid and thence leadeinge to away and from thence to a heape stones, thence to a streame thence to the wood, thence the highway of Kil Arte : and thence a path way and crossinge the highway, and thence a springe till where wee begune Clonejordaine beinge on the south Aghtnaghty north Moynbegge west Farrindonoghine east.

Proprietors Names	Denomination of Land	Number of Accers	Profitable Land	Unprofitable Land	Value in the yeare 1640
Teig m ^c Donogh & + Jordaine ¹ Art Jordaine Irish Papist	Keilart and Kilteig	One score and tenn Accers	Arab. 030 ; 00		00 : 10 : 00
Insu Papist		30 : Ac			

The said landes were in the yeare 1640 held as the Inheritance of Teige m^e Donogh and Art Jordaine Irish Papists being joyned partners (Bounded with toberide CarinBalidonogh, and thence one Ewee tree in Culroe and thence a tree comonly called Crandrileir thence till where wee begune Bounded with Moneleye East Culroe weast Carinbalidonogh north and Clone Jordaine South)

The soyle with Improvement will yeild Rye & small oates.

1" So" in margin.

40

BARONY OF SCARAWALSH

Daniell Jordaine Dudly Colclough & Will Jordaine Irish Papists	Clone Jordaine	Three hundred & fiftye accers	Downe Wood Arab 040:00 310:00	05:00:00
		350 : Ac		

The said lands were in the yeare 1640 held as the Inheritance of Dudly Colclough Daniell Jordaine & William Jordaine Irish Papists.

TAMPELLSANVOGH PARISH

42

43

Off the said landes belongeth to William aforesaid the one halfe of the said Clone Jordaine, & the other halfe thereof is equally devided betwixt the said Dudley & Daniell. The soyle with improvement will yeld wheat barley and oates (Bounded with a little way by the wood of Balinekillye and thence to the streame of Laskagh thence the meare to Keilart thence to Moneley & thence to the wood of Ballinekillye, Moynart wood South Moynebegge west Monely north and Balinure East.

The soyle with improvement will yeild wheat rye Bareley & oates.

Proprietors Names	Denomination of Land	Number of Accers	Profitable land	Unprofitable Land	Value in the yeare 1640
William Jordaine Irish Papist	Mortaghduffs Land	One hundred Accers	Arab 100 ; 00		00:15:00
		100 : Ac		1	

The said land were in the yeare 1640 held as the Inheritance of the said William Jordaine Irish Papist.

Bounded with ye meare along from Clone Jordaine to Balinekilly wood and thence a dicth till where wee begune, situated with Clonjordaine on the south Monely west Balihumelty north & Knocslea on the east.

Dudley Colclough Daniell Jordaine Teig m ^e Donogh Jordaine Art m ^e Mortagh Jordaine William Jordaine & Joseph Farrell Irish Papist	Caranbalidonogh	Three score Accers	Arab	60 : 00	00:15:00
		0060 Ac			

The said landes were in the yeare 1640 held as the Inheritance of the said Dudly Colclough Daniell Jordaine Teige m^e Donagh Art m^c Mortagh William Jordaine and Joseph Farrell Irish Papists.

TAMPELLSANVOGH PARISH

Off the within Carin Ballidonogh there did belong to Dudly Colclough twenty accers to Art mc Mortagh & Teig mcDonnogh, twenty accers, to Joseph ffarrell and William Jordaine twenty accers:)

Bounded with the Foord of Aghtnaghtye thence the Highway to Sraghmore & from thence crosseinge to Keilart till a spring that runes meareinge with Moneley and thence uppward another streame till where wee begune) Bounded likewise with Culroe South Sraghmore weast Balihumelty north and Moneley east The soyle with improvement will yeild Rye Barley & small oates

Proprietors names	Demoniatio of land	Number of Accers	Profitable Land	Unprofitable Land	Value in the yeare 1640
William Jordaine & Joseph Farrell Irish Papist	Grenane	Two score and tenne Accers	Arab 50 : oc		01:00:00
		50 : Ac			

The said lands were in the yeare 1640 held as the Inheritance of the said William Jordaine and Joseph Farrell Irish Papists.

Bounded with the lands of Clonejordaine on the north and east the landes of Ballinure on the south & Jordaines Brooke west the soyle with Improvement will yelld Rye Barley & oates

TAMPELLSANVOGH PARISH						44
Proprietors Names	Denomination of Land	Number of Accers		ofitable Land	Unprofitable land	Value in the yeare 1640
Dudly Colclough & Joseph Farrell Irish Papist	Balinure	One hundred & fifty Accers	Arab	150 : 00		06:00:00
msn rapist		150 : Ac				

The said lands were in the yeare 1640 Held as the Inheritance of the said Dudly Colclough and Joseph Farrell Irish Papist being Joyned partners of the same

Bounded with Crossnekally and from thence to Knocrahinlaster uppwards thence itt comes to the meares of Grenane uppon Alinure then leadinge alonge till itt comes where wee begune Bounded likewise with the wood of Moinart South the landes of Clone Jordaine on the west Balihumelty north and Davidstowne on the east. The said land with Improvement will yeild Rye barley and small oates.

Dudly Colclough Daniell Jordaine Art m ^e Mortagh Jordaine & Teig mcDonogh Jordaine Irish Papist	Knokselea	Three score Accers	Arab	60 : 00	00:15:00
Irish Papist		60 : Ac			

The said landes were in the yeare 1640 Held as the Inheritance of the said Dudly Colclough Daniell Jordaine, Art m^e Mortagh & Teig m Donnogh being joyned partners of the same.

TAMPELLSANVOGH PARISH

45

Bounded with Mortagheduffe landes on the north side Balinekilly lands on the east side Farindonoghfine on the west side and the land of Culnelaraghbane on the South

The soyle with Improvement will yeild Rye Barley & small oates

Proprietors Names	Denomination of land	Number of Accers		fitable and	Unprofitable land	Value in the yeare 1640
Hugh OBreine Irish Papist	Marshall Town	Foure Hundred Accers	Wood Arab	010 : 00 390 : 00		08:00:00
		400 : Ac				

BARONY OF SCARAWALSH

The said lands were in the yeare 1640 held as the Inheritance of Hugh OBreine Irish Papist

Bounded with the springe of Davidtowne thence to Ascabolart thence to a little knocke of furres till the stumpe of an oake tree and thence to the springe where wee beegune, Boundeth likewise with Davidstowne on the South Tomnedilly in the North Ballinekilly west and Baliarell East:

Derby Kavanagh Donnogh OBreine Garrald OBreine Morish m ^o Daniell OBreine	Culoghenishe	Foure Hundred & fifty Accers	Arab.	450 : 00	40:00:00
Irish Papist		450 : Ac	-		

The said land were in the yeare 1640 held as the inheritance of the said Derby Kavanagh Donnogh OBreine Garrald OBreine Morish McDaniell Irish Papistes

TAMPELLSANVOGH PARISH

46

Bounded with the River Slane & the same Slane alonge till Aghnesallye from thence to the toppe of the Hill & thence to the streame of Alighdowne & thence to the River Slane where wee begune. Bounded likewise with Tomrory¹ weast & north Farrinuarsy south and east

The soyle with Improvement will yeild wheat rye Barley & oates

Proprietors names	Denomination of land	Number of Accers		fitable .and	Unprofitable Land	Value in the year 1640
Dudly Colclough Irish Papist	Baliarrell	Foure hundred Accers	Wood Arab.	004 : 00 396 : 00		30:00:00
		400 : Ac	3			

The said landes were in the yeare 1640 held as the Inheritance of Dudly Colclough Irish Papist

Bounded with the channell of a bogge till Aghgillycarigh, thence the meare leades alonge betwixt Balliarell aforesaid & Killalegane & thence to & ould oake tree from thence to the toppe of the hill & from thence to Keimnemungye & thence to the channell of the bogge where wee begune situated with Killalegane South, Culogenish North Marshallstowne west and Minge on the east

The soyle with Improvement will yield Rye Barley & Oates.

Dudly Colclough Hugh OBreine & Joseph Farrell Irish Papist	Killalegane	Foure hundred Accers	Arab	400 : 00	20:00:0
Insh Papist		400 Ac			

The said landes were in the yeare 1640 held as the Inheritance of Dudly Colclough, Hugh OBreine and Joseph Farrell Irish Papist.

TAMPELLSANVOGH PARISH

47

Off wich number of accers in the village Killalegan within named there did belonge to Dudly Colclough Irish Papist two hundred Accers to Hugh OBreine one hundred Accers and to Joseph Farrell one hundred Accers Bounded with AgheCultra thence to the foord of the Mill of Moynoirt thence a streame meareinge betwixt Killalegane and Askinfinsen thence to Barenemungye from through a Channell of a bogge till you come to the streame meareinge betwixt Balliarrell and Killalegane that streame downe along till Aghgilicarigh and thence till where wee begune

Bounded likewise with Baliarell north Eniscorthy east Davidtowne west and Tomkile South

The soyle with Improvement will yeild Rye Barley and oates

1" So" in margin.

Proprietors Names	Denomination of Land	Number of Accers	Profitable Land		Unprofitable Land	Value in the yeare 1640
Teige m°Donnogh Jordaine Art M°Mortagh Jordaine & Mortagh m°Cahir Jordaine	Tomacmorish Monganbegge Knocanlaster & Cargine	Foure hundred Accers	Arab.	400 : 00		08 : 00 : 00
Irish Papist		400 : Ac	-			

The said lands were in the yeare 1640 Held as the Inheritance of the said Teig mcDonnogh, Art mcMortagh & Mortagh mcCahir, Irish Papists.

Off which theire did belonge to Art m⁶ Mortagh two hundred Accers to Teig m⁶ Donnogh one hundred Acceres and to Mortagh m⁶Cahir one Hundred Accers, Bounded with the springe that meares with Balinure and from thence to the meare of Clone Jordain & from thence to Glanbohy and from thence Cossancurikoge thence leading downe a highwa y to the meare of Askinfinsen, and from thence, to the Butt of a crabb tree the Lascagh along till where wee first begune, Bounded with Davidstowne north Balinure west Lascugh South and Killalegoine east

The soyle with Improvement will yeild Rye Barley & oates

TAMPELLSANVOGH PARISH

48

Proprietors Names	Denomination of Land	Number of Accers		fitable and	Unprofitable Land	Value in the yeare 1640
Dudly Colclough Irish Papist	Askinfinsene	One hundred and fifty Accers	Arab.	150:00		07:00:00
		150 : Ac				

The said landes were in the yeare 1640 held as the Inheritance of Dudly Colclough Irish Papists.

Bounded with Baremony and from thence the high way to Aghmulline Lascagh thence along till Cargen thence to Crossegilinarigide and thence to Baremony where wee begune bounded likewise with Moynart on the weast Tomkile South Killalegane east & Cargine north.

The soyle with improvement will yeild wheat rye barley & small oates

Dudly Colclough & Daniell Jordaine Irish Papist	Rahincullen & Davidstowne	Four hundred Accers	Arab.	400 : 00	08:00:00
misii i apist		400 : Ac			

The said landes were in the yeare 1640 Held as the Inheritance of the said Dudley Colclough and Daniell Jordaine Irish Papist.

The one moiety of the said Rahin Cullen belongeth to the said Dudly and the other Moyetey thereof to the said Daniell.

Bounded att the ende of Knocleslea with Balihumelty wood thence the meare of Killallegane from thence the highway to Crossegilinariggide, thence leadinge a highwaye Cosancurikogighe thence to Tomacmorish land till it come to the meare of Knocnelaskye and then to the place where wee begune Bounded with Balinekilly on the south Tomacmorish west Marshallstowne north & east.

The soyle with Improvement will yeild wheat Rye barley & small Oates

BARONY OF SCARAWALSH

TAMPELLSANVOGH PARISH

Proprietors Names	Denomination of Land	Number of Accers	20.02	fitable Land	Unprofitable Land	Value in the yeare 1640
Hugh OBreine Irish Papist	Kilcullen	Forre Hundred Accers	Wood Arab,	015:00 385:00		07:00:00
		400 : Ac				

The said landes were in the yeare 1640 Held as the inheritance of Hugh OBreine Irish Papist.

Bounded att Aghenockdarmine, thence upp the Lascagh till you come in the meare betwixt the Church and Killcullen, the said meare in the Channell of a little Bogge, that Channell alonge untill you come to a heape of stones, crosseinge from thence downwarde to a little valley and straightly from thence till you come to the streame Glassimore thence downe the same till where wee begune, Bounded likewise with Monganbegge on ye east Balindegan west, Balinehalline north & Sraghmore South

The soyle with improvement will yield wheat rye barley & oates.

Dudly Colclough Irish Papist George M ^e Morogh Jordaine Irish Papist	Sraghmore	Two Hundred Accer	Wood Arab	100:00 100:00	06:00:00
	1	200 : Ac			

The said land were in the yeare 1640 held as the inheritance of Dudly Colcough Irish Papist & George m Morogh Irish Papist

The one moytey of the said land did belong to Dudley and the other halfe or moyetye to George

Bounded in the streame of Ascaroe from thence the foord of Aghnaghty, from thence to the Lascagh, that streame alonge till where wee begune, Bounded likewise with the landes of Balindegane weast Balihumelty on the north Moynebegge South and Carin Balidonogh on the east.

The soyle with Improvement will yeild wheat rye & barley & oates

		TAMPELLSANVOG	H PARISH		50
Proprietors Names	Denomination of Land	Number of Accers	Profitable Land	Unprofitable Land	Value in the yeare 1640
Dudly Colclough Irish Papist	Ballindegane	Five hundred Accers	Wood 004 : 00 Arab 496 : 00		12:00:00
÷		500 : Ac			*

The said landes were in the yeare 1640 Held as the Inheritance of the said Dudly Colcough Irish Papist. Bounded att Bunglassyroe and upp¹

Bounded atta floord called Aghcnordarmine from thence to another foord called Aghnenane from thence to Farbregye, & from thence to the streame Lascah, and the said Laskagh along till where wee begune

Bounded likewise with Monglegg lands on the west Culneneane on the south the church on the North & Sraghmore East The soyle with improvement will yeild Rye and oates

Dudly Colclough Irish Papist	Gurttine	Five Hundred Accers	Wood Arab	150 : 00 350 : 00	10:00:00
		500 Ac			

The said land were in the yeare 1640 Held as the Inheritance of the said Dudly Colclough Irish Papist.

Bounded att Bunglassyroe and upp that streame alonge untill you come to the meare leadinge to Rahincullenbogh, from thence to the Glassye & the Glassye downe till where wee begune Bounded likewise with the landes of Bolibegge on the east side the land of Rossard on the weast the lands of

Bounded likewise with the landes of Bolibegge on the east side the land of Rossard on the weast the lands of Balidonnogh on the north and the landes of Killcullen on the South.

The soyle with improvement will yeild wheat rye barley & sm' oates.

1" So" in margin.

TAMPELLSANVOGH PARISH

Proprietors Names	Denomination of Land	Number of Accers		fitable and	Unprofitable Land	Value in the yeare 1640
Nicholas Farrell Irish Papist	Tomleagh	One hundred Accers	Wood Arab	04:00 96:00		03:00:00
		100 : Ac	-			03:00:00

The said landes weire in the yeare 1640 Held as the inheritance of Nicholas Farrell Irish Papist.

Bounded att the Marall from thence the Highwaye leadinge to the Glebe land, from thence in the meare betwixt Bollbegge and Tomleagh untill you come to ye Glassimore upp straight from the Glassye untill you come to the Marall, where wee begune Bounded likewise with the Church on the cast side, Bollibegge on the west, Gurtine Land on the north side and Killcullen on the south, The soyle with Improvement will yeild Rye & small oates

Edmond Hire Joseph Farrell & Knoghor m ^c Teige Jordaine	Cromoke	Five Hundred Accers	Arab.	0500:00	12:00:00
Irish Papists		500 : Ac	1		

The said lands were in the yeare 1640 held as the inheritance of the said Edmond Hire Joseph Farrell and Knoghor mcTeige Irish papistes.

Off the said Cromoke there did belong three hundred Accers to Edmond Hire one hundred and fifty accers to Joseph Farrell, and fifty accers to Knoghor me Teige Irish Papists, Bounded att Aghfrickell, from thence to Clighnefoallye, from thence in the meare betwixt Gurtine and Cromake from thence to a place called Rahinkeilbogh and from thence to Aghfrickell where wee begune. Bounded with Rossard on the east side with the land of Balineuorcrane on the west Balidonnoghreagh on the north & Gurtinphillipe on the south

TAMPELLSANVOGH PARISH							
Proprietors Names	Denomination of Land	Number of Accers	Profitable Land	Unprofitable	Value in the yeare 1640		
Dudly Colclough Sr Morgan Kavanagh Joseph Farrell Nicholas Farrell Henry Kenny* & Hugh m ^c Morish ffarrell Luich Papiete	Bollibegge Rossarde Mongperson Baliloskye Ballidorroghe and Kilrosly	Fifteene Hundred Accers	Wood & 500:00 bogg f Arab 1000:00		50:00:00		
Irish Papists		1500 Ac			14		

* [There is the following textual note in margin opposite name of Henry Kenny] Protestant claims a 1000 Acin this place. Sharl

Protestant claims a 1000 Ac in this place

The said landes were in the years 1640 held as the inheritance of the said Dudly Colclough Sr Morgan Kavanagh Joseph Farrell, Nicholas Farrell and Hugh Mc Morish Irish Papistes and Hennry Kenny Protestant

Bounded att Bareglassy Balihenrye leadeinge that streame alonge till you come to a heape of stones from thence until you come to the Church in the meare betwixt Balibegge and the Church of Tampelsenvough leadeinge from thence to the toppe of a hill called Carrigg Cleven, from thence leadeing in the meare until you come to the streame of Bollymore that streame alonge untill you come to the toppe of a hill called Carrigduffe & from thence to BareGlasye balihenryc where wee begune (Bounded likewise with the land of Culneneane on the east side with the hill Carrigduffe on the west the land Gurtinphillippe on the north & Cillcullen on the south

The soyle with Improvement will yeild Rye Barley and Oates

The number of Accers in this parish are foure and twenty thousand five hundred and foure score	}	whereof		Arab Wood Moore Mountaine Medow	18922 04857 00006 00770 00025	In	all	24580	
--	---	---------	--	---	---	----	-----	-------	--

287

Parishes Names	Number of Accers Arab & past	Meadow	Woods	The whole number of Ac in each Parish	Page
Mocoyne	00500	0000	1000	01500	03
Killrush	01420	0000	0013	01433	06
Carnoe	00700	0000	• 0000 °	00700	09
Fearnes	03433	0000	0200	03633	14
Cloune	01157	0003	0020	01180	20
Tamplesanvogh	19012	0031	4337	23380	52
The whole	26222	34	5570	31826	

A GENERALL ABSTRACT OF THE LANDS BELONGINGE TO IRISH PAPISTS IN THE SEVERALL PARISHES, DISTINGUISHING THE QUALITIES THEREOF.

54

53

A GENERALL ABSTRACT OF THE LANDS BELONGING TO ENGLISH PROTESTANTS IN THE SEVERALL PARISHES, DISTINGUISHING THE QUALITIES THEREOF.

Parishes Name	s	Number of Accers Arāb and Pasture	Meaddow	Wood	The whole Number of Accers in Parish	Page
Killrush		1617	0000	0750	2367	06
Carnoe		2760	0000	0000	2760	09
Rosminoge		0120	0000	0000	0120	09
Killinhue		0400	0000	0000	0400	10
Fearnes		1767	0000	0200	1967	14
Cloune		2125	0000	0005	2130	20
Fampelsanen		0752	0000	0008	0760	21
Killcoimbe		1780	0000	0320	2100	23
roume		0930	0000	0000	0930	24
Fampelsanvogh		0680	0000	0520	1200	52
The whole		13031	0000	1803	14734	

INDEX

AN INDEX OF THE NAMES OF IRISH PAPISTS

D.

Page

Page

	В.		
Bartholomew	OBreine		06
Pierce Butler			25
William Boy			26
Garrald OBre	ine :	26, 27,	35,45
Thirlagh OBr	eine		27
Lewis OBrein			27
Hugh OBrein	(39,	32, 3	3, 34, 16, 49
Callough me V	Vill OBre	ine $\begin{cases} 3 \end{cases}$	2, 34,
Breine m Dan OBreine			25
Lisagh M Mor	rogh OBre	eine	25
Edmond Me H	Iugh OBr	eine	35
Morish Mº Da	anell OBr	eine	36, 45
Rhirlagh mcD	aniell OF		39
Donnogh OB	reine	• •	45

A.

С.

Ŧ

(03, 25, 26, 29, Dudly Colclough 32, 35, 40, 41, 42, 44, 46, 48, 49, 50, 52

Daniell Doyle		20
E.		
Richard Ellward.		20
F.		
Joseph Farrell	27, 30, 32 40, 42, 43	2, 35, 3, 44,
Nicholas Farrell	40, 51, 52	51. 52

Hugh McMorish Farrell .. 52

G.

H.

Edmond Hire .. 37, 40, 51

J.

William Jordaine 40, 41, 42, 43, 44 44Teig Me Donogh Jordaine41, 42,44, 47Daniell Jordaine41, 42, 44, 48Mortagh Me Cahir Jordaine47Georg me Morogh Jordaine49Knoghor me Teig Jordaine51

Morish I Daniell				·· 09 ·· 19
Morgan 1	Kava	nagh	{ 26,	28, 29 35, 52
Derby K			L31,	36, 4
	N	1.	ſP	age] 56
Edward	fitz	Rou	land	
Edward Master Edward	son			05, 14

0 [OBreine. See under B]

S.

Richard Shortall Edward Synnott .. 03 .. 17, 18 David Synnott 18 Edward Synnott ... 19, 38, 39

Τ.

William Turner 12

55

Pag_

INDEX

AN INDEX OF THE TOWNES NAMES BELONGEINGE TO IRISH PAPISTS :-

-	6	
5	n	
э	~	

		-						
А.		Deri	С,		-			-
		Page			Page			Page
Aghnemoe		13	Carankillenure		28	Killalegane	4.4	46
Askinfinsen		48	Clone Ibrine		29	Knockanlaster		47
			Coregrage		29	Killcullen		49
			Culecarney		29	Kilrosley		52
В.			Culevan		20			~
			Curraghduffe		29			
Balisonigg		03	Curraghnegree		31			57
Balinsraghy		03	Cloroggbegge		31	L.		
Borresh		05	Clorogmore		32	and an and a second		
Balibernye ,.		0.5	CarriggBrusy		32	Logency	4.4	03
Ballicaden		05	Coole Clgher		35			
Balliamen		06	Caranroe		38			
Bolinrush		09	Culegarow		39			
Boliboy a 3d pat		II	Clonjordaine		41	M.		
Balingeil a 3 ^d pat		II	Carinbalidonagh		42	and a second second		
Balmorogh a 3 ^d pt		II	0.1		45	Monedurlogge		13
Balicarney a 3 pt		II	0			Moncaliduffe		20
Ballilughy 3 pt		12			47	Monglas		25
Bolinedroome	• •	13	Cromoke		51	Mongane		29
72 112	• •					Moinart		29
		13	D.			Moycorye		29
Ballifollye	••	13	D.			Mongbegg		33
Baliregane	• •	13	D			Moedves three		34
Bolicreene		13	Downine		29	Monfine		35
Balinekilly		13	Davidtowne	• •	48	Moneley		40
Ballinturner		35				Mortaghduffesland		42
Ballinmulline		13				Marshallstowne		
Balintogher		13	F.			Monganbegg		45
Balibeggsleboy		14				31		47 52
Balsonig 3 ^d pt		17	Fearnes		13	Moneperson		54
Balinesimonagh		18	Faringea		29			
Balinekillye		37	Farindonodh fine		40			
Baliwillamroe		37				R.		
Balihumelty		39						
Ballinure		44	G.			Rahinkilday 3 pt.		06
Baliarrell		46				Rabin		18
Balindegane		50	Garihastine		03	Reilane		26
Bolibegge		52	Garriphelin		19	RahinCullen		48
Baliloskye		52	Garrisynnott		20	Rossard		
Balidoroghy		52	Grenane		43		• •	52
Balimortagh		19	Gurtine		50			
Balidunigane	.,	20			5			
Balinehalline		27				S.		
Bolinevorcrane		28	К.					
Bolibracas		29				Sraghmore		49
Ballivreene		20	Killtillye		05			49
Bolineminagh		29*	Knockneloure		05			
Bolimore		31	Kavanghslane		13			
Balicristell		31	Kilkesane		13	Т.		
Baliduffe		-	Kildeish		20	1.		
Sandanie		35	Knocliduffe		20	Tombracker a pt		
						Tombracky 3 pt	• •	II
С.					25	Tincurrey	• •	12
·			Kiltiregh	• •	25	Tomnenaghtiry		17
Currachlahine		06	Kilteilye	• •	29	Tincurry		25
Curraghlahine	+	06	Kilisagh	2.2	30	Tombricke		34
Castle Bemond 3ª p		II	Keilmardermot	1.4	39	Tomgarrow		35
Curraghduffe 3 pt	• •	II	Knockduffe	**	40	Tomcorrye	• •	36
Crory		13	Keilart and		41	Tomnenole		37
Cullattine		26	Anteig J			Tomleagh		51
Coreduffe	• •	27	Knoeskelea	1.1	44	Tomacorish		47 /

INDEX ·

AN INDEX OF ENGLISH PROPRIETORS NAMES

А.	Page	K.	Page	Т.	Page
Lieutenant Ansloe	23	Hennry Kenny	05, 08, 26	Thorintone of	, 11, 12
В.		L.			
Lord Baltimore	04	Nicholas Loftus	08	W.	
C. Mr Clebrocke	08	M. Hennry Masterson Lord Muntnorish	., og ,, 22, 24	Sr Edward Winkefield	$ \begin{array}{cccc} & 11, & 12 \\ & & 10 \\ & & 15, & 16, \\ & & 17, & 21 \\ \end{array} $

AN INDEX OF THE LANDES BELONGE TO ENGLISH PROTESTANT

4

А.			1				1	А.		Page
		Page			I	Page				
Askemore		07	Cloune			15	Monesleboye			07
			Carran			16	Monegire			17
			Corebally			21	Monesouthagh			22
В.			Carrigglegan			22	Melsoige			.24
			Culneline			22			••	. ~ 4
Balineparkye		04	Culclorane			22	N			
Bolifrancagh		04	Cnocangarrow	•••	••	22		1		
The second secon	• •		Clonye	• •	••		0			
TO P 1	••	05		•••	••	23	0.	1		
Balishane	• •	05	Camolne	• •	••	24	0.1.4			
Baliconrane	• •	08	Cranecrenecty	• •		24	Owlart	1.1		04
Balielish		08					Owlartarde	• •	• •	16
Balitarsney		08	1	-			2.2			
BalimorishKeine		09	D, E,	F.			P. 1	Q.		
Boliboy 2 pts		11								
Bolingeil 2 ptts		II	G.				R			
Balimorogh 2 ptts		II								
Balicarney 2 pts		II	Grage Moore			04	Rahinkilday			06
Balilugly 2 pts		12	Grag Begg			04	Rahine			22
Ballisonigge		46				T.T.				
Balinebarnye		21					S.			
Baliduffe		22	H.							
Balidonoghreggh		26					T			
Dancionoguressi		20	I.							
			1.				Toberide			07
С.			Iffernock					· · ·	• •	07 11
С.			mernock	• •		14	Tombracky 2		**	
C1 1							Tomsallagh	••	**	15
Clohamon	•••	04	K.				Tomnefinsoige		• •	21
Coolmilagh	1.1	04					Tullobegge			24
Clonenemanagh		09	Kilsenegan			07				
Caranemeilderigg		10	Kelly begg			15	V in the second			
Castlebemond 2 pts		II					V, W, X,	Y, Z.		
Curraghduffe 2 pts		II	L.							

INDEX

AN INDEX OF CASTLES, WEARES, MILLS, CHURCHES, on the severall townes and formerly belongeinge to Irish Papists, such of the said Castles Milles weares and as are not tenantable and in repaire are marked with this letter (R:) 59

	Cas	stles	Milles	Weares	Churches	Bridges	Slatte Houses	Page
А.								
В.								
Damaah	. oi	: R	01 : R	01	or:R	00	00	05
F.								
D.		I	02	02	01 : R	01 : R	00	13
M. · ·								1
	. 01	: R	01 : R	01 : R	00	02 R	00	29
т.								
	. 01	: R	01 : R	OI : R	00	00	00	17
T		0	02 : R	02 : R	00	00	OI R	35
		00	00	or:R	00	00	OI R	34

AN INDEX OF CASTLES, WEARES, MILLS, CHURCHES on the severall Townes, and lands formerly belongeinge to English Protestants such of the said Castles, Milles, Weares, and, as are not tenantable and in repaire are marked with this letter (R) for Ruine.

	Castles	Milles	Weares	Churches -	Bridges	Slatte Houses	Page
1							
							1
		1. 1. 1.	-				1
	00	02 : R	02 R	00	00	OI	II
					·		1
	or R	01 : R	00	00	00		04
	00	00	00	00	00	01 : R	[22]
	OF R	00	00 .	TO	00	00	22
							24
		00 01 R 00 01 R				OO O2:R O2 R OO OO OI R OI:R OO OO	OO O2:R O2 R O0 O0 OI OI R OI:R OO OO OI:R OI:R

60

WEXFORD JANUARY 29, 1654.

I doe attest the aforementioned Survey to be accordinge to the neerest estimate (in each particular) that could be obtayned by us both from the Jurye and other the Best information and observation which we had or could procure, The same beinge carefully examined & is returned by me

Ed Bradinge

Eniscorthy & Liberties

THE DESCRIPTION OF ITS MEATES AND BOUNDS

about 8 miles from Wexford and is scituated on the west side of the River Slane where is a faire Castle a faire slate house, besides other handsome slate houses The said town was antiently a Corporation & the Bounds thereof may be thus described, from the Pill of Saint Jones alias the River Ourune where iit Runes into the River Slane and uppward the said River Ourune along, of Saint Jones alias the River Ourune where southwards to the foord called Aghtomeduffee wee begune :) from thence westward and English mile to the

The said towne of Enischortye lyeth norwest foord called Aghvalighvea, meareinge alonge with the lands Carriggbrusye and Killalegane and from thence directly meareing in the Channell of a Bogge with the lands Balliarell and Culogenishe south west two miles to the foord called Aghnesally thence downe the streame of the said Aghnesally northward alonge to the River Slane, the River Slane downe alonge noreast three miles to the pill

ENISCORTHY & LIBERTIES

Proprietors Names and Qualification	The Denomination of each parcell of land	The number of accers by Estimacon	quant	alitye & ity of table nd	The unprofitable land	The value in the yeare 1640
	Demesne land of Eniscorthy	Two hundred fourscore & thirteene	Arab	0293 : 0		29:06:00
		0293				29:00:00
	The Stone Parke and the Mill Parkes	Thirtye Accers	Arab.	030 : 00		07:00:00
		0030				07:00:00
	Black Stoopes	One hundred Accers	Arab.	0100:0		10:00:00
		100 : Ac				10:00:00
Sr Hennry Walloppe	Jordaines parke Furlonges parke	One hundred & twenty two accers	Arab. 122 ; 00			00.00.00
English Protestant	Murphyes parke	122 : Ac				09:00:00
	The Moyne	Three hundred Accers	Arab & Pasture	}300:00		20:00:00
		0300 : Ac				20 00.00
	Clovarse	Three Score Accr	Arab & Pasture	}00:00		10:00:00
		0060 Ac				10:00:00
	Kilcannan & Balinehalin	Five Hundred Accers	Wood - Arab	0010:0 0490:0		30.00:00
		500 : Ac				

293

61

Proprietors Names	Denomination of Land	Number of Accers	Profitable land	Unprofitable Land	Value in the yeare 1640
	The Iland of Eniscorthy	Seaven teene Accers	Mdd 17:00		04 : 00 : 00
		17:Ac			04:00:00
r Hennry Walloppe Idem	The moore & pt of Carigbrusy	Three score & tenne Accers	Arab & }070 Pasture		• []

The said lande and the with in parcells of the towne Lybertyes [] and Parish of Eniscorthy were beelonging to the Corporation of Eniscorthy aforesaid, and were so reputed and held in the yeare 1640 And likewise Tennants of all and every parcell thereof did sute and serve in the Courte Leete and Court Barron Held by the Agents of Sr Hennry Walloppe, then Lord of the said Manor.

WEXFORD JAN 29. 1659

I doe attest the afore mentioned Survey of Eniscorthy and the Liberties thereof to be accordinge the neerest estimate (in each particular) that could be obtayned by us both from the Jurye and other the best Information & observation which wee had or could procure the same being carefully examined is Returned by me

Ed Bradinge

A true copy

M. J. MºENERY,

5th Jan. 1910


APPENDIX A

(CIVIL SURVEY VOL. IX)

BARONY OF FORTH

(EXTRACT FROM THE WEXFORD BOOK OF SURVEY AND DISTRIBUTION)

.



BARONY OF FORTH, COUNTY WEXFORD

NOTE: As has already been noted in the Introduction, the barony of Forth is not included in the Civil Survey text now published for Co. Wexford. The Civil Survey text was, however, used in the compilation of the Books of Survey and Distribution; in order to provide the maximum information about the missing barony, an extract from the Wexford volume in the Q.R.O. series, P.R.O., is here given and the missing text in a measure restored. The columns whose captions are taken from elsewhere in the same series give the number of the plot in the Down Survey maps, the proprietors in the year 1641, the names of denominations of land, and the admeasured number of profitable and unprofitable acres. With the exception of the valuation of lands in 1641, the information here supplied is almost as full as that given in the columnar sections of the Civil Survey.

The extract is from pages 69 to 93 (inclusive) of the Wexford *Book of Survey and Distribution*; the original pagination is shown on the extreme right of the printed page. Each page of the text carries a note that it had been examined by F. Guybon, Deputy Clerk of the Quit Rents. An index to proprietors and an index to denominations of land have been prepared for this Appendix and in both cases reference is to the pagination of the original text.

PARISHES IN THE BARONY OF FORTH

		Page	in text			Page	in text
St. Peter's		 	69	Ballibrenan	 		82
Rahaspicke		 	70	St. Michael's	 		83
Drynagh		 	71	Killcorranne	 		83-84
Killiane		 	72	Tecomshane	 		85-86
Rathmacknee	·	 	73	St. Iberions	 		87
Kildewan		 	75	Island	 		87-88
Maglass		 	76-77	St. Margaret's	 		88
Ballimoor		 	77-79	Carne	 		89
Killinick (part)		 	79-80	Kilrane	 		90-91
Killinick (part)		 	81-82	St. Ellens	 		91
Shartmond		 	80-81	Roslahir	 		92-93

ABBREVIATIONS

a			•	acres
₿				Bishop's land
Bõpp				Bishop
ŧ				Church land
C.S.				Civil Survey
I.P., I	r.P., Ir.	pt. etc.	•	Irish Papist
pceles		•		parcels
pt., pt	test			Protestant
pld.				plowland

County Wexford-Forth Bar^o

		ST.	PETER'S PARISH		(69)
[Nº of ye Plott in ye Down Survey]	[Proprietors in Anº 1641 and their Qualifications]		[Denominations]	[Nº of unprofit- able acres by the Down Survey]	[Nº of profitable acres by ye Down Survey]
1			Killekoge		121:3:34
2	Patr: Synnot Ir: Pa.	••	Mollgannon		025:3:06
			Of the same		080 : 0 : 00
3	Nicholas Sutton Ir: p ^{s1}		White Rocke		077:1:27
4	Id	r	Pembrockestown		080:3:30
5	Id	1	Wind Mill Newtowne		
		$\langle $	and Carrow parkes }		075:1:39
6	Id	11	Ballinegeeth		087:0:00
7	Id.	4	Ballylare and Killeene		109:0:00
8	Id .	•••	Great Clonard		098:1:08
9	John Roch Ir: papst		Little Clonard		078:1:27
10	Td'		Newbane		198:1:30
10			The Abby called the ffryanhay		007:0:00
			In St John Street Cows Street, 7		
			Rennings Parke, Greenehay,		027:0:00
			Waddings Parke, Moligsgarden		
		1	ffeigh and Bride Street		041:2:26
		-	Stanfield and Whitewell		(70)
	1	RA	HASPICKE PARISH	1	(70)
1	Robt Roch Ir: past		Lattimorestowne		124:2:16
2	The Description Topological		Cowans Towne		054:0:14
3			White's Towne		094:2:08
4		{	Johns Towne		185:2:15
5	John Wadding Ir: pa:		Waddings Land		029:1:12
6 7	Wm Esmond aforesd	•••	Skamolane		057:2:16
7		•••	Little Hayestowne		153:3:34
8 9		•••	Great Hayestowne		$240:0:00 \\ 070:1:18$
		••	Redmondstowne		070:1:10
10 : C	Gleabe Land		Rahaspecke		012:0:39
A			Rahaspicke & Ballykelly 3 plds	in Civil Survey	
		D	RYNAGH PARISH		(71)
	Date Date Lawrent	1	Deserved	1	100 . 1 . 09
$\frac{1}{2}$	Rob [†] Roch Ir: pa ^t Nico Hay Ir: pa st	•••	Drynagh Rochestowne		129:1:08 065:1:08
4	Comon belonging to the adjacent	+	Rochestowne		000.1.00
-	Townes	-		-	055:1:28
5	Richard Cheevers I: P:		Paullbrean		033:1:33
6	Nic & Wm Rochford I: P:		Part of Reystowne		027:2:37
7	John ffurlong I: P:		Levitstowne	1	021:0:30
8	Ničo & Wm Rochford I: P:		The other pt of Reystowne		062:2:29
9		•••	The other p ^t of Killeane		017:3:22
10	Take Gentleman	• •	Part of Begganstowne		018:3:10
12	Deht Deeh T. D.	•••	Whites Towne		044:0:34
13 11	Defen Valle Ter D.	* *	Jackets Towne		$069:0:00 \\ 032:1:04$
14	Wm Dechford In D.	•••	The athen at of Demonstration		032:1:04 020:1:12
3 5	W ^m Rochford and	il	Classellate		046:3:28
3	James Devereux	3	Sinnotistowne	-	010.0.20
		-			040:0:00

.

		KILLIANE PARISH			(72
Nº of ye lott in ye Down Survey]	[Proprietors in Anº 1641 and their Qualifications	Denomination	ns]	[Nº of unprofit- able acres by the Down Survey]	[Nº of profitabl acres by y ^e Down Survey]
$\begin{array}{c}1\\2\end{array}$	George Cheevers I: P: Richard Whitty and William Lampert }	Great Killiane Little Killiane			200:2:02 142:1:27
3 4 5	W ^m Browne Phillip Lampert and	Ballykelly Ballycullen alias Bally	 Williams		$114:2:10\\122:1:08$
5 L	George Cheever f Ničo: ffrench	Much a Meadow			018:0:10
	RA	THMACKNEE PARISH			
1	Tho: Rossetor Ir: P:	Shortals Towne			063:1:14
2	Wm Esmond	Tingtowne			055:0:04
3]	The Deserter strend	Owenstowne	•• ••	(I I I	054:2:14
4	Thom: Rocesstor aforesd {	Hobbinstowne Welsh Towne			060:1:31 069:1:19
•)		Weish Towne			009.1.19
					(73
6 7	Robert Hay I: P:	Great Ballynasse			054:0:00
7 5	1	Little Ballynasse			024:0:00
8 1	The Deserter	Ringaheene	·		044:1:30
9	Tho: Rosseter	Rathmacknee Gregriestowne	•• ••		224:2:25 017:1:04
11 1	Math Hay Ir: Pa:	Knockrouth			044:3:06
12	}	Hodges Mill			024:1:04
13	Marcus Esmond	Peircestowne		1 C C C C C C C C C C C C C C C C C C C	043:2:20
14	W ^m Esmond Ir: Pa:	Great Poolesallagh			059:3:00
$ \begin{array}{c} 14 \\ 15 \\ 16 \end{array} $	Rob ^t Rosseter	Little Pooleseallagh Knockkangall			$\begin{array}{c} 043:2:14\\ 036:2:28 \end{array}$
17	Rob- Rosseler	Newtowne			057:0:24
18	Rob ^t Esmond	Dath Tamana			070:2:00
*c	Gleabe Land .	Dethuselous			013:0:00
]				1	1
		ILMACKREE PARISH		1	(74
1	Walts Beak In	Grange		/	096:2:32
2 3 4 5	Walt: Roch Ir: pa:	Orrestowne	•• ••		056:1:11 120.2.22
4	Thomas Rosseter	T 1/11 TD 11 Carana	** **		120:2:32 084:1:35
	Marcus Cheevers	Tallbotts Towne			059:2:00
6	George Turner .	Creat Dallafanora			120:0:02
7	Walter Roch .	Killmackree			064:0:37
8	James Rochford	pt of Great Ballyfinoge			006:0:07
***C	Gleab	Kilmackree	•• ••	100	008 : 0 : 00
		KILDEWAN PARISH			
$\begin{pmatrix} 1\\2 \end{pmatrix}$	Tho: ffitz Harris I: P:	Staplestowne Killdowan		050:2:00	118:2:38 190:0:04

		KILDEWAN PARISH			(75)
[Nº of ye Plott in ye Down Survey]	[Proprietors in Anº 1641 and their Qualifications	[Denominations]		[Nº of unprofit- able acres by the Down Survey]	[Nº of profitable acres by y ^e Down Survey]
3 4 5 6 7 8 9 10	* Marcus Esmond I: P: John Danke Ir: Pa: John Sinnott Ir: Pa: Rich ^d Danke Math: Hay Ir: pa: Rob ^t Rosseter Ir: pa: Richard Cheevers I: P: Christopher Turner I: P:	Mill Towne Deanes Towne Mooreanstowne Gurchin Manoge flardestowne Ablinstowne	•••	050:0:00 070:0:00	$\begin{array}{c} 023:0:00\\ 121:2:32\\ 055:2:00\\ 092:2:17\\ 122:2:02\\ 234:2:39\\ 101:1:14\\ 040:0:00\\ 089:1:30\\ \end{array}$
		MAGLASS PARISH			(76)
1 2 4 3 5 6 7 8 9 H C H B H B	Richard Wadding { W ^m Rosseter, Rich ⁴ Wadding and Walter Nutt Ir: Papists Rich: Wadding Richard Whittee Garrt Browne & Rich ⁴ Wadding John Devereux Rich ⁴ Wadding Gleabe Garrett Hay Hugh Rocbford Hugh Rochford	Leaches Towne Bally Cogley I performance of North Randallstowne Coullagher South Randallstowne pt. of North Randallstowne pt. of North Randallstowne pt. of Maglass Woodtowne Brase Towne Brase Towne Hardigragan Tagunane Great Loghganon Ballydoyle In Maglasse Granuske Cornelstowne Damtowne Severall pceles of Maglasse		020 : 0 : 00	$\begin{array}{c} (0.6)\\ 0.69:1:10\\ 1.66:2:32\\ 0.80:0:14\\ 0.56:0:10\\ 0.76:3:10\\ 0.39:1:27\\ 2.94:0:00\\ 0.44:1:10\\ 0.18:0:02\\ 0.08:0:00\\ 0.51:2:30\\ 0.08:0:00\\ 0.51:2:30\\ 0.21:3:39\\ 1.31:1:10\\ 0.56:3:10\\ 0.59:0:00\\ 0.48:0:14\\ 0.08:0:32\\ 0.64:1:10\\ 0.26:1:36\\ 0.27:0:16\\ 0.29:0:01\\ \end{array}$
					(77)
6B 4 7B 4 8B		The Sixty Acres Sherewood Mackinstowne			044:2:10 025:1:24
9B		Lamerstowne			034 : 2 : 09 034 : 0 : 14

301

* Blank in text,

[N° of ye Plott in ye Down Survey]	[Proprietors in Anº 1641 and their Qualifications	[Denominations]		[Nº of unprofit- able acres by the Down Survey]	[Nº of profitable acres by y ^e Down Survey]	
10B		Busherstowne				036:1:20
11B		The same				009:0:09
14B		Clonne				044:1:38
16	Hugh Rochford	Pittitts Towne		7.5		041:1:03
121B	$\left. \begin{array}{c} \text{Alexander Devereux or Bishops} \\ Quaere \end{array} \right\}$	Great Gardemus	••	• •		112:0:00
15B	Wm. Russell p ^t Leassee	Grage Towne				031:1:03
13B	The Same Walter Nutts Ir: pap ⁴	Little Gardemus Nutts Randlestowne ½	pld.			059:2:05 030:0:00 C.S

MAGLASSE PARISH

BALLIMOOR PARISH

1]	Denter d. Condenter	∫ Ballybegg	• •.	 	080:0:15
2 }	Rowland Scurlocke	2 Voltowne	•••	 	068:1:00

BALLIMOORE PARISH

(78)

3 082:0:00 Garrehacke Ballygubbough or Gibbocks Towne 4 015:1:15 Grage Lough 5 Rowld Scurlocke 093:3:31 67 Little Bridge of Bargie ... 074:0:00 Hill Towne ... Ionocks Towne Church Towne .. 034:3:20 . . 8 Jasp. Stafford I: P: 084:0:18 - 1214 039:0:01 9 114:2:14 10 Rowld Scurlock 鹿 Graykearoge ... Bannough ... Chaple ... Crelough ... 059:2:00 12 040:0:32 11 13 074:3:20 034:3:32 The same Scurlocke 14 Great & Little Ballygregon Little Codstowne 060:0:22 15 16 053:0:38

	1	1			5 1	
17)	the second s	5	Great Codstowne			068:3:14
18			fferveys Towne			035:0:38
18 19 20			Gragine			032:2:20
20	Rowland Scurloke I: pa:	3	Little Ballyboher		4.4	036:2:26
21		- 11	Linchestowne			035:2:13
$\begin{bmatrix} 21 \\ 22 \\ 23 \end{bmatrix}$	1 Pr. 1		Ballyboigh			080:0:09
23			Rathnedan			048:1:19
-	The Same		Gallmoorstowne	· · · ·		008:0:00 C.

302

	K	ILLINICK PARISH parte			
[Nº of ye Plott in ye Down Survey]	[Proprietors in Anº 1641 and their Qualifications	[Denominations]		[Nº of unprofit- able acres by the Down Survey]	[Nº of profitable acres by ye Down Survey]
	George Cheevers Paule Turner I: P: John Cheevers Ir : p	Little Ballynenan Great Ballymenan Horsetowne p ^t of the same	•••		$ \begin{vmatrix} 032:1:22\\042:0:12\\049:1:26\\008:3:22 \end{vmatrix} $
				. '	(80)
$ \begin{array}{c} 5\\ 6\\ 7\\ 8 \end{array} \right\} $	Phill Lambert Ir: p. Walt Talbott pt	Coulekerane Much Rath Little Ballycorboy Great Ballycorboy			$\left \begin{array}{c} 034:2:36\\041:1:10\\024:1:08\\054:0:02\end{array}\right $
		SHARTMOND PARISH			
1 2 3 4		Butlers Towne Hill Towne Ballygollick p ^t of Lingstowne	•••		060:0:00 025:0:01 026:3:30 027:2:38
5C 6	Rich ^d Rosseter Ir: P: . Allexand ^r Rositer I: P: .	Grange p ^t of Lingstowne			060 : 1 : 36 073 : 3 : 12
		and the set of the set			(81)
7 { 8 { 9	Phillipp Devereux and Walter Rositer Jasper Codd and Rich ⁴ Rossit ⁷ Ir: P: John Roch Ir: pa: Nico Stafford I: F:	Cross Linches Towne Walshes Towne Ballyboher & Paradice Knockhowling			048:0:18 073:1:00 061:0:30 045:2:06
	PAR	T OF KILLINICK PARISH			
1 2 3	John Sinnott I: P: . Paule Turner I: P: . John Sinnott afores ⁴ .	D. Harberry	 		$\begin{array}{c} 053:0:27\\094:0:39\\064:0:30\end{array}$
		T OF KILLINICK PARISH			(82)
456 % C	'Allexand [‡] Roch I: P: Rich ^a Sinnott I: P:	Asally	•••		116:0:00013:1:30019:1:32006:2:10
	BA	ALLIBRENAN PARISH			
$ \left.\begin{array}{c} 1\\ 2\\ 3\\ 4\\ 5\\ 6\\ 7 \end{array}\right\} $	Niĉo Synnott I: P: Jasp Sinnott I: P:	Loughard	· · · · · · · · ·		$\begin{array}{c} 033:0:38\\ 214:0:08\\ 024:3:03\\ 070:0:20\\ 047:3:01\\ 107:3:06\\ 064:1:10 \end{array}$

 \star Text repeats parish name with the note "See forward for the other p^t"

.

	S	. MICHAELS PARISH		(83)
[Nº of ye Plott in ye Down Survey]	[Proprietors in Anº 1641 and their Qualifications	[Denominations]	[Nº of unprofit- able acres by the Down Survey]	[Nº of profitabl acres by y ^e Down Survey]
1 2	W ^m Welsh I: Pa	Ballyknockane		050:2:24
2 5		Poulerannecane		054:2:00
3 4	Simon Sinnott Ir: P: Tho: Welsh Ir: Pa:	The F		030:0:10 053:0:10
		LLCORRANNE PARISH		1
Ĩ	1	1	1	1
1A	Nico: White ptest	Tromer		080:0:00
2A	Rich ^d Whitty I: P:	Ballymorogh		018:0:00
3A {	ffrancis Talbott	The later of		060:0:00 072:0:00
. 2	The same ffrancis Talbott 1 &	Ballygarvy 126:0:26	forfeited pt. is	063:0:26
4 {	Henry Talbott 1	3.631.05-	I	
5	Rowland Scurlocke .	Mill Towne	••1	070:0:00
				(84)
6	Patrick ffitz Nichols .	Ballycowan		075:2:22
7	Walt Whitty Ir: P: .	Part of Shilmane		029:0:00
8	Mathew Hay Ir: P:			007:0:08
9	The Same		• •	098:2:06
10	Walt. Whitty Ir: P:		• •	137:1:13 054:1:26
11 12	W ^m Browne ir: P: Simon Synnott .	1 C d saladar		012:0:00
	W ^m . Browne Ir: P:			073:0:00
$\begin{bmatrix} 13 \\ 14 \end{bmatrix}$	1	Ballydungan		031:2:20
15	Nico: Codd i: p: .	Codsballyell		036:0:00
17	James Pierce i: p:		•••	027:2:20
16	John Sinnott I: p:	1.35		042:3:30
18 19	Rob ^t Hay I: p James Hay I: p:	C1 1 C D 11		026:0:00 170:2:20
	James Hay I: p:	Sleade & Ballyringe		170:3:20
★ C	Gleabe	In the same		004:3:20
	T	ECOMSHANE PARISH		(85)
1	Allex ^r Devereux	Ballysamson		090:1:00
2]	finer Determine (The state of the s		059:0:38
3	the second s	Contemportoreno		041:0:20
4 }	Nichō: ffrench	Muckstowne, Coulblaw &	13	048:0:14
-		Coulcan	. 5	000 1 10
6 1	}	Tittlatowno	•••	$\begin{array}{c} 023:1:10\\ 030:3:12 \end{array}$
5 6 7	Nico Stafford Ir: Past	Dellisellene		053:1:05
8 1		Ringe		055:2:35
9]	John Hay, Wm Rositor & John	Churchtowne & Two Islands		060:2:18
10 2	Whitty, I: P: J Edw ⁴ Siggins I: P: .			106:0:00
11	Lough of	The second secon	245:0:00	100.0.00
		D.11		065:0:00
7.50	1	Grogan		070:0:00
$\left\{ \begin{array}{c} 12\\ 13 \end{array} \right\}$		Rostonstowne		051:3:11
	Nico Stafford		••	
$\left\{ \begin{array}{c} 12\\ 13 \end{array} \right\}$	Nico Stafford . The Same .			041:1:36
$ \begin{array}{c} 12 \\ 13 \\ 14 \\ 15 \end{array} $	The Same .	Bungargett		041:1:36
		Bungargett		

.

	TECOM	SHANE PARISH [Continued]		(86)
[Nº of yº Plott in yº Down Survey]	[Proprietors in Anº 1641 and their Qualifications	[Denominations]	[Nº of unprofit- able acres by the Down Survey]	[Nº of profitable acres by yº Down Survey]
19 20 21A 22 23 24 25A	Ničo ffrench Ir: Pa: Robt Ellyott Ir: Pa: Robert Hay pt Edw ⁴ Siggin Ir: pa st Ničo Stafford Ir: Pap st { The Same	Rathsheland	r 300:0:00	$\begin{array}{c} 174:1:26\\ 054:1:10\\ 075:2:08\\ 044:2:08\\ 043:1:12\\ 046:2:22 \end{array}$
★ C	Gleabe	Churchtowne		002:0:00
	S	T. IBERIONS PARISH		(87)
1 2 3 4 5 6 7 8	Nichol: Turner Ir: Pa ^t Rewland Scurlocks I: P: The Same Jn ^o Devereux Ir: P: Nichol: Turner Ir: P: The Same The Same The Same Robert Elliott Ir: Pap ^t	Butlerstowne Teerane St Iberions Grange Graglemore and Blackhale . Reaghmoore Killshogh		$\begin{array}{c} 144:3:06\\ 080:2:20\\ 012:1:22\\ 046:0:35\\ 068:0:35\\ 053:3:20\\ 046:2:26\\ 061:1:10\\ 020:0:00\ C.S. \end{array}$
		ISLAND PARISH		
1 2 3	Wm Browne Ir: Pa: The Same The Same The Same	Ladies Hand	:	123:3:22 012:0:02 068:0:20
		Mingana Arrange		(88)
4 5 KC	William Browne The Same Gleabe Land	Ballycushine & Gray Robin .	:	043:0:13 069:1:24 002:0:00
	ST	. MARGARETS PARISH		
1 2 3 4 C	John Sheevers Ir: p ^t The Same The Same The Same Gleabe Land	Sumerstowne & Ballyknockane . Bally Culloone		$\begin{array}{c} 053:1:02\\ 070:1:24\\ 110:1:12\\ 032:2:02\\ 002:0:00\\ \end{array}$
		CARNE PARISH		(89)
1 2 A	James Barry I: P: The Same Nicholas Codd p ^t	Ballyamphan, Ballygare and Cokemony Ballyfray ½ plowland	}	066 : 0 : 06 110 : 1 : 06
4589 H C H C	James Codd Ir: p ^t The Same Jn ^o Stafford Ir: p ^t Rich: Whittee Ir: p ^t	Ringe	}	$\begin{array}{c} 118:0:00\\ 072:0:10\\ 073:2:24\\ 053:2:00 \end{array}$
C	Gleabe Land	In Churchtowne		007:0:26
č	Gleabe Land	In Buncarricke		003:0:00

305

U

	CARNE	P/	RISH [Continued]				
[Nº of yº Plott in yº Down Survey]	[Proprietors in Anº 1641 and their Qualifications		[Denomination	15]		[Nº of unprofit- able acres by the Down Survey]	[Nº of profitable acres by y ^e Down Survey]
6 }	Doubtful Lands claimed by Nichol Codd protestant	5	Tahedward Tahyer				007:1:00 012:1:16
		2	Balliosk 1 pt. pld				010:0:00 C.S
	James Codd Ir: papist	11	Quoans pk a house &	с.			002:0:00 C.S
		[]	Castletowne & Moliordo	ox ½ pld			060:0:00 C.S 060:0:00 C.S
		11	Nethertowne ½ pld Bonarge		•••		008:0:00 C.S
			Bush 11* & 9*				020:0:00 C.S
	Nich: Codd Fas	1	St. Vakes				006:0:00 C.S
	Nich: Codd Esq. Engl. protestant	11	Ringsheran Chowre 12 pld & 1ª				001:0:00 C.S 011:0:00 C.S
	Dog. processare]	C 11				008:0:00 C.S
		il	Barnewheele, Hiltowne	& .			
		11	Mooretowne i pld. & Cowlas	2ª	• •		022:0:00 C.S 004:0:00 C.S
		11	Sumertowne 8ª & 3ª				011:0:00 C.S
		U	Ballytra ½ pld				060:0:00 C.S
		1	KILRANE PARISH				(90)
		1					1
1	John Stafford Ir: p ^t Tho: Roach Ir: pa ^t	••	Hilltowne		• •	-	062:3:38 053:2:00
$\frac{2}{3}$			Ballytrent				096:0:24
4 5	The same Patrick Lampert Ir: pa	it	Ballyrelly				038:0:00
5	The Same		Ballyrongon				039:0:00
6 A:7			Harristowne Ballytod	••	••	1	124:2:12060:0:00
8:A	The CL of 1 T	::	Ballytod Little Ballyconer				063:1:14
9	The Same		Great Ballyconer				103:3:30
10 11	Nichol Dermor I: p ^t		Churchtowne	••	• •		101:1:02 024:0:00
12	Talbott & Turner Ir: p ^t Robert Hay Ir: pa ^t		Churchtowne Haysland				008:0:00
13	Simon Sinnott Ir: pt		Ballygerry				185:3:22
14	Busher & Talbott Ir: p ^{ts}		Ballygillane				080:0:39
14 HB 15B	Bopp Land		The Same				060 : 0 : 00
15B	The Same		Balliknockane				054 : 2 : 29
16B	The Same		Ballyadragh				064:0:00
17	Nichol Stafford Ir: p ^t	•••	ffasagh	••	• •		025:0:25
		1	KILLRANE PARISH				(91
18	Richard Wadding I: pt		Waddingsland				036:0:00
19	The Same		Part of ffassagh				005:2:37
a:C	A parcell of Gleabe		In Churchtowne		••		003 : 1 : 25
b:C	Another pcell of ye Same		In the same				001:3:20
c:C	Another pcell Nich : Codd of Castletowne Engl: protest	;}	In the Same Ballyhoote $\frac{1}{2}$ a pld	 			001 : 1 : 06 060 : 0 : 00

BARONY OF FORTH

307

	8	T. ELLENS PARISH		(91) [contd.
[Nº of yc Plott in yc Down Survey]	[Proprietors in Anº 1641 and their Qualifications	[Denominations]	[Nº of unprofit- able acres by the Down Survey]	[Nº of profitabl acres by yº Down Survey]
1 2 3 4 5 6 7 8 9 H C	$ Jn^{\circ} Cheevers Ir: pa^{t} \\ Patrick ffz: Nichol Ir: p^{t} \\ Jn^{\circ} Cheevers \\ Pat: ffz: Nicholas \\ Phillip Lampert I: p^{t} \\ Rob^{t} Hay & James Peirce Ir: P^{t} \\ Phillip Lampert \\ Harmen \\ The Same \\ Gleabe Land \\ $	The other part of Killelan		$\begin{array}{c} 023:0:00\\ 024:2:00\\ 034:0:00\\ 011:1:00\\ 010:0:00\\ 007:2:00\\ 100:0:00\\ 124:3:12\\ 047:0:00\\ 003:1:02\\ \end{array}$
	1	ROSLAHIR PARISH		(92)
$ \left.\begin{array}{c} 1\\ 2\\ 3\\ 4\\ 5\\ 6\\ 7\\ 8\\ 9\\ 10\\ 11\\ 12 \end{array}\right\} $	Rowland Scurlock I: ptJames KeatingRowland ScurlockThe SameThe SameJames KeatingThe Same[Rowland Scurlocke]{	Graycormacke Streamestowne Ballyrdane Meathtowne Kill of Sea & Hamonstowne pte of Ballibroe pte of Ballibroe & Drumagh pte of Moorestowne In the same Welshestowne & part of Moorestowne PartofMoorestowne and Rowstowne		$\begin{array}{c} 076:0:22\\ 034:3:22\\ 034:3:22\\ 080:2:04\\ 045:0:20\\ 028:0:00\\ 123:0:05\\ 022:2:00\\ 021:0:00\\ 003:2:00\\ 030:3:00\\ 028:2:00\\ \end{array}$
				(93)
13 14 15 16 17 18 19C	Rowland Scurlocke	Whitehouse & Whitehoult Grange Beartagh Woodtowne Islan : land part of Beartagh Commons of Roslahir Churchtowne Barrystowne Lake Jowisholt $\frac{1}{6}$ pld	401 : 0 : 00	120:0:19 115:2:00 169:1:31 056:2:08 006:0:00 002:0:00 007:0:00CS 020:0:00 CS
	Rich: Connick, George White, Math: & Symon Joyce Ir: pap ^{ts} John Joyce Ir: pap ^t	Lackin sevil pcells Knockan ‡ pld	•	025 : 0 : 00 C.S 020 : 0 : 00 C.S

INDEX TO PROPRIETORS

(An asterisk indicates more than a single reference on the page)

		, Page of te	4.1		Daga of tout
	B.	, rage or ce		Р.	Page of text
Barry, James			* Pierce, James		
Browne, Garrett			6		
Browne, William Bryan, Elizabeth	* *	72, 84*, 87*, 8		R.	00
Duchen			0 Roach, Thomas 0 Roch, Allexander	** **	$ \dots $
Busher,			, John		
	C.		" Robert		
Cheever, George		· · · · · · · · · · · · · · · · · · ·	2 Walter		74*
Cheevers, George		72,	9 Rochfor, William		71
" John		69, 79, 9		· · · · · · · · · · · · · · · · · · ·	76*, 77
,, Marcus Biehard	••		4 ,, James		74
,, Richard		71,	William		71*
Codd, James		8			71*
" Jasper			1 Rossestor, Rossi		
" Nicholas		70, 84, 89*, 90,			80
Connick, Richard			3 ,, Richard	1	
	-		" Robert		73, 75
Danka John	D.		" Thomas		70, 72*, 73, 74
Danke, John ,, Richard			5 ,, Walter 5 ,, William		
Dermor, Nicholas	•••		1 Russell, William		
Devereux, Alexander		77,		••	77*
" James			1	S.	
,, John		76, 80,		e, Scurlocks, S	curloke,
" Phillip			1 Rewland, R	owland, 77	7, 78*, 79*, 80, 82, 83,
Dorom, William			0		87*, 92*, 93
	E.		Sheevers, John		88*
Elliott, Robert	12.		57 Siggin, Siggins, Ed		
Esmond, Marcus					
" Robert		an in	3 ,, John		75, 81*, 84
" William		70*, 72,	3 ,, Patrick		
	-		,, Nicholas	**	82
FitzHarris, Thomas	F.		,, Richard		82
FitzNichols, Patrick	••	01.0	* Stafford, Jasper		83, 84, 90
French, Nicholas			C Toba		00 00+
Furlong, John			* Nicholas		81, 85*, 86*, 90
			Sutton, Nicholas		69
	H.		Synnot, v. Sinnott		
Hay, Hey, Garrett	* *		6		
,, James John	• •		5 Talbott. —	Т.	
" Mathew		70, 73, 75, 8			0.04
" Nicholas			1 , Henry		83*
" Robert	70, 73,	76, 84, 85, 86*, 90,			80
Hey, v. Hay			Turner, —		90
	T		,, Christophe	er	75
Lowce Lohn	J.		,, George	•• ••	74
Joyce, John Mathew			3 ,, Nicholas 3 ,, Paule		
,, Richard			3 ,, 1'aute	•• ••	
" Symon			3	W.	
			Wadding, John		70, 71
Westing Inc.	K.		,, Richard		76*, 80, 91*
Keating, James	••	9	a construction of the second s		83
	L.		William White, George	•• ••	83
Lampert, Phillip	.4.	72, 80, 9	* "Nicholas	•• ••	00
", Patrick		9		** **	83
• ,, William			2 " David		93
			,, John		85
Nutt Nutto Walter	N.	20	,, Richard		72, 76, 83, 89
Nutt, Nutts, Walter	••	76,	7 " Walter	11 11	,. 84*

INDEX

INDEX TO DENOMINATIONS OF LAND

(An asterisk indicates more than a single reference on the page)

				Page of	f text					Page of	of text
		A.						В.			
Ablinstowne					75	Ballyraine		••	• •	• •	81,82
Allenstowne				· • •	87	Ballyrdane		••			92
Asally					82	Ballyrelly		• •			90
Atlistowne	+ ÷.	1.5			86	Ballyringe		• •	••		84*
		-				Ballyrongon			**		90
Dalli a Dallar		В.				Ballysamson		••	• •	• •	85 81
Balli- v. Bally-					92*	Ballysheene Ballyshitts	••		• •	••	87
Ballibroe Ballicheene		• •			89	Ballytra	**		• •	••	89
Balliknockane v. I	Rollylond	···		••	05	Ballytrent	••				90
			• •	• •	89	Ballywilliams (alias	Bally C	ullen)			72
Balliosk Balltorry			• •	**	86	Ballywith					91
Bally- v. Balli-		••		• •	00	Bannough					78
Ballyadragh					90	Barnewheele					- 89
Ballyamphan		••			89	Barrystowne					93
Ballyamphan Ballyane . Ballybegg . Ballyboher .					88	Bearlagh	**				93
Ballyhegg					77	Beartagh					93
Ballyboher					81	Begganstowne				1.	71*
Ballyboher Little				¢	79	Begganstowne Bennetstowne					85
Ballyboigh					79	Beting					86
Ballybrenan Comn					82	Bin (alias Windmil	1)		11		91
Ballybrenane					82	Bindstowne					88
Ballybrenane Ballycarrane					82	Blackhale					87
Bally Cogley					76	Bonarge					89
Ballyconer great					90	Brass Towne					76
,, little					90	Bride Street, St. P.	eter's p	arish			69
Ballycorboy great					80	Brittas					83
,, little					80	Buncarricke			1.4		89*
Ballycowan					84	Bungargett					85
Bally Cullen (alias	Bally	Williams)			72	Bush					83, 89
Bally Culloone, Ba	allycullc	one			88*	Busherstowne					77*
Ballycushine					88	Butlers Towne, Bu	tlerstow	/ne		**	80, 87
Ballydonskar					81			~			
Ballydoyle	**	1 e e .			76			C.			
Ballydungan		4.4	• •		84	Carrow parkes Castletowne		• •	• •		69
Ballyfinoge great	• •				74*			••	• •		89
little					74	Castletowne (addres	ss)	**	• •	••	91
Ballyfod	2.20	• •			90	Castletowne (addres Chaple Chowre	••		• •		78, 83 89
Ballyfray				• •	89 89	Clohheast		•••	• •	• •	89
Ballygare					83	Church Towne, Chur			95 96	* 00*	
Ballygarvy	•••		•••		90	Church rowne, chu	chrown	ie 70,	00, 00, 1		92, 93
Ballygerry Ballygillane	••	••	• •	•••	90*	Clonard, great					69
Ballygollick	• •		•••		80	,, little					69
Ballygregon great	•••				78	Clonne					77
little					78	Cobblow					87
Ballygubbough or					78						84
Ballyhikene					86	Codstown, great					79
Ballyhire					91*	,, little					78
					91	Cokemony					89
Ballykelly					70,72	Commons, Ballybre	enan				82
Ballykerrin					82	,, , Drynagl	1				71
Ballyknockane, Ba	alliknocl	kane		83, 8	88, 90	,, , Roslahu					93
Ballylave					69	Conignistowne					85
Ballymackane					86	Cornelstowne			••	**	76
Ballymacushin					84	Coulblaw		**	**		85
Ballymaikane					86	Coulcan			* *		85
Ballymenan, great					79	Coulekerane		•••	• •		80
little					79	Coullogher		• •	• •		76
Ballymorogh					83	Coussinetowne	1.11	• •			88
Ballymurry	• •	• •			85	Cowans Towne	ting T	e	• •	• •	70
Ballynasse, great				• •	- 73	Cows Street, St. Pe				• •	69
,, little					73	Cowlas		••	• •		89


INDEX

		с.		Pag			I.		Pag	ge
Crelough				7	Ionocks Towne				7	78
Crossland				8						33
Cross Linches Town				8						
Cullentowne				8].			
					Jackets Towne				7	71
		D.			Johns Towne				7	7()
Damtowne				7	Jowisholt, Lake				9	93
Deanes Towne				7						
Drumagh				9	2	1	К.			
Drynagh				7	Kellys Towne		**			71
,, , commons				7	Killdowan				74, 7	
					Killeane		• •	• •		71
		E.			Killeene	+ *	**			39
Earetowne, great				87, 8	8 Killekage 8 Killelane				01	69 1*
,, little				87, 8				• •		
"					Killiane, great	• •				72 72
		F			Killmackree					4*
Tradactore		F.			17711-11					87
Fardestowne	•••		• •		TT:11 1.			••		91
Fasagh		••	• •	90, 9	9 Knockan					93
Feigh Ferveys Towne	••	• •	••		Knockhowling					81
Foord					2 Knockkangall					73
Fryanhay Abby			• •		9 Knockrouth					73
Furzye Towne					6					
i diajo zonito							L.			
		~			Lackin					93
Callenanteres		G.			Ladies Iland					87
Gallmoorstowne			• •		9 Lake Jowisholt		· ·	5.4		93
Gardemus, great little		· · ·	• •		7 Lamerstowne					77
Garrehacke	•••	• •	• •		7 Lattimorestowne		1.+	* *		70
Gibbocks Towne (F	allya	ubbourb)	• •		o Leaches Towne	÷ -	*.e			76
Gleabes		73, 74, 76	3 89 8	4 86 88* 8	1 LOVILSLOWING					71
Grage Lough			, 02, 0		o Linchescowite	• •	• •			79
Grage Towne					Lingstowne	• • -	• •			30*
Gragine					DILICICIOWIC	+	• •	• •	4.6	85
Graginhoane					5 Loghganon, grea		• •	• •		76
Graglemore					7 Loghinsheare				1.2	76 89
Grange		+ + 1			3 Loghtogher		• •			86
Granuske					6 Loughard					82
Graycormacke					2 Loughtowne					87
Graycorniack					8					
Graykearage					8	,	М.			
Gray Robbin					8 Mackinstowne					77
Greenehay		• •	11.1		9 Maglass					76*
Gregriestowne	**	• •	• •		³ Martins Towne					82
Grogan Gurchin Managa	• •	• •	• •		5 Meathtowne					92
Gurchin Manoge Gurtynchrine		••			5 Mill Towne				75,	83
Gurtynchrine	• •	• •	• •	· ·	Mocranstowne					84
		**			Mollgannon				6	i9*
TT		H.			Moligs garden	• •	11			69
Haggart			• •		6 Moliordox		1.11			89
Hamonstowne		• •	• •		2 Mooreanstowne		1. A.			75
Hardiglasse	• •	• •	• •		5 Moore of Skalru			1.1		71
Hardigragan Harristowne	•••	••	• •		6 Mooretowne, Mo 0 Morling			* *	89, 9	
Havestowne, great		••			00 Morling 70 Much	••	••	• •		83
,, little			• •		0 Much Rath	••	* *	••		80
33 110110					0 Muckstowne				**	85
					4			14	3.4	00
Haysland Hill							N.			
Haysland Hill					12 1		INA			
Haysland			•••		02 00 Nethertowne	1				89
Haysland Hill Hill of Sea			•••	78, 80, 89,			 		::	
Haysland Hill Hill of Sea Hill Towne, Hilltow	ne, H	liltowne		78, 80, 89,	0 Nethertowne				69,	89 69 84

INDEX

					Page						Page
		O.						S.			
Orrestowne					74	St. Iberions					87
Owenstowne					72	St. John's Street					69
					199	St. Vakes					89
						Sherewood					76
						Shilmane	11				84*
		Р.				Shortals Towne				••	72
Paradice	4.4				81	Sigginstowne				• •	85
Paullbrean					71	Sinnotts Ballyell			•••	• •	84
Peircesballyell					84	Sinnottstowne		••	••	• •	
Peircestowne					73		••	• •		• •	71
Pembrockestown					69	Sixty Acres, The	1.1	• •			77
Pittitts Towne					77	Skalrush, moore of		• •		4.4	71
Poolesallagh, great					73	Skamolane	**				70
little					73	Sleade .					84*
Poulerannecane	1				83	Stanfield					69
1 outeranneeune					00	Staplestowne					74
						Steevenstowne					74
						Stonyford					84
		Q.			1.2	Streamstowne	2.				92
Quoans					89	Sumerstowne, Sume					88, 89
~						oumerstowne, oume					00, 00
							1	Τ.			
		R.				Tagunane		·			76
Rahaspecke, Rahas	miolio				70*	Tahedward				• •	89
		***	• •	••	88	Tahyer	••			• •	89
		**	• •			Tallbotts Towne	•••	••	• •		
Randallstowne Nor		• •			76*				• •		74
" Sou					76	Tecomshane	**				85, 86
,, Nut	tts				77	Tecrane			• •		87
Rathdowne					82	Tingtowne					72
Rath Jervey					73	Tromer					83
Rathlonan					75	Two Islands		2.6			85
Rathmacknee					73*						
Rathnedan					79		1	W.			
Rathsheland					86	Waddings Land, W	addings	land			70, 91
Rathtowne					90	Waddings Parke					69
Rathtrollane					85	Wallis Towne					82
Reaghmoore					87	Walshes Towne					81
Redmondstowne	• •	•••	• •		70	Welsh Towne					72
		• •			86	Welshestowne		**		• •	92
Redstowne			• •		69		• •				93
Rennings Parke						Whitehoult				• •	
Reystowne					71*	Whitehouse	••		• •		93
Ringaheene				••	73	White Rocke		• •	• •		69
Ringe				2	35, 89	Whites Towne					70, 71
Ringsheran					89	Whitewell					69
Rochestowne					71	Wind Mill, Windmi	11				69, 91
Rochland					86	Woodtowne					76, 93
Roslahir commons					93						Carlos Constant
Rostonstowne					85		-	Y.			
Rowstowne					92	Yoll Towne, Yoltov				77,	82, 86


311



APPENDIX B

(CIVIL SURVEY VOL. IX)

List of MSS. Hore Collection



APPENDIX B HORE COLLECTION

LIST OF MSS.

NOTE: The Hore collection has been described by competent authority as "forming a mass of material for local history as yet rarely approached in Ireland."¹ It represents the life-work of Herbert F. Hore and many years of fruitful labour by his son, Philip. Both were more than indefatigable collectors as their published works testify. To the *Journals* of the Kilkenny and Ulster Archaeological Societies Herbert Hore was a zealous contributor and with the Rev. James Graves joint-editor of an extra volume of the former Society: "The Social State of the South-East Counties of Ireland in the 16th century." After his death in 1865, at the early age of 48, the collection begun by him was added to by Philip H. Hore in the desire to complete his father's work. The final outcome of their combined research amongst the public and private collections of this country and of England was the "History of the Town and County of Wexford" edited by Philip H. Hore and published in six volumes over the years 1900–11.

The careful preservation of the collection was also at the hands of Philip Hore by whom a very considerable section of the MSS. was assembled in volumes and bound; a catalogue likewise was prepared by him and printed. From a copy presented in 1877 to the library of the Royal Dublin Society—now in the National Library of Ireland—the reprint forming this appendix has been made by the courtesy of the Director.

It is also gratifying to record that the present custodian of the collection, The Very Rev. The President (Father O'Byrne), St. Peter's College, Wexford has kindly permitted the micro-filming of the entire collection, bound and unbound, by the National Library, Dublin.

The "List" or catalogue is divided into two sections, the first comprising the bound volumes numbered I to 67; the second describes the unbound MSS. contained in separate bundles and numbered I to 64.

It is not however to be assumed that all the documents forming the collection have been catalogued; much, if not most, of the research of Philip Hore post-dated the original "List." Nor is it to be assumed that all those specified are now available; some were loaned from the family residence at Pole-Hore, county Wexford, and never restored.

Such features are indicated partly by the text itself,² but more particularly by National Library staff annotations these revealing the existence of seven additional bound volumes thus bringing the total in this classification from 67 to 74. Within this revised numeration bound volumes I-74 are stated by the authority quoted to be in St. Peter's College "except 3, 43, 63-7" of the catalogue.

Of these numbers 64-7 have been restored to St. Peter's College by the National Library, to which institution they had been presented by a private collector in 1929.

² See items 35 and 36 "Bound Volumes."

¹ The late Mr. James Mills, I. S. O., Deputy-Keeper, P. R. O. I. (1899-1914) : "Accounts of the Earl of Norfolk's estates in Ireland 1279-94"; *Journal R. S. A. I.* vol. xxii (1892) p. 50.

HORE COLLECTION

The additional volumes *not catalogued* would appear to be the continuation of a series of five volumes indicated at items 6–10 of the catalogue; the contents of the former are noted by the National Library authorities thus:

(No. of vol.) "68 . . . 6th, vol. of transcripts from the Memoranda Rolls, 1405-71, 739 pp. indexed. illustr.

-1.2	69 7th.	
	70 8th.	
	71 9th. 1635–66.	
**	72 Ministers Accts. of the lands of t with trans. and notes.	the Earl of Norfolk. Latin
33	73 Co. Wexford Petitions 1697-1800.	
	74 Extracts from Great Roll of the I	rish Exchequer, 1273-1483."

We are likewise indebted to the National Library for particulars relating to the "Unbound MSS."

Of the 64 separate and numbered bundles in the catalogue, relating to the history of Ireland in general, 25 are indicated as wanting :

"In St. Peter's College marked as missing are Nos. 5, 7, 11, 13, 15, 17, 18, 20, 24, 31 32-all lent to Sir T. Esmonde, Ballynastragh, 3 Novr., 1904.

"No trace of the following numbers: 36, 38, 45, 48, 49, 52, 53, 55, 56, 57, 58, 59, 62, 63."

In connection with the latter items it may be mentioned that in the *Journal* of the R. S. A. I., 1893 (p. 213) there is a note intimating that Philip Hore was then desirous of disposing of his father's general collection and having "placed in hands able to make good use of them," the Wexford material to be reserved for the projected history of the county.

It is thought however that if any of the MSS, were then sold there would be some record of the transaction. While it is feared that some of the MSS, are beyond recovery, it is hoped with regard to others that the republication of the catalogue will stimulate inquiry as to their present location.

In the second introduction to the present volume reference is made to particular documents closely contemporaneous with the period of the Civil Survey, printed by Philip Hore in the course of his monumental work on Wexford. It should be noted that in addition to his six published volumes, being in the nature of regional surveys, it was also Mr. Hore's intention to contribute a further volume on the general history of Wexford county which, however, he did not live to carry out, dying in 1931, at the venerable age of 90.

For the voluminous material accumulated by both father and son students ever will be grateful and it is further hoped that the particulars here given of their MSS., in conjunction with the present volume, will facilitate the completion of the work these untiring investigators had in mind.

R. C. S.

LIST OF MANUSCRIPTS' HORE COLLECTION BOUND MANUSCRIPTS

1. The Book of Survey and Distribution, royal folio, 372 pages, Cromwellian. The Cromwellian Survey of the entire County of Wexford, shewing the old proprietors and their successors, with their exact possessions, and the amounts allotted to each. Fully indexed. Also contains a Summary of Grants.

2. Book of Sir William Petty's Down Survey Maps of every Barony and Parish in the County Wexford, traced from the Maps in the Public Record Office, Dublin, and painted in fac-simile. Fully indexed. 200 pages. Elephant folio.

3. The Second Volume in preparation. (These Maps are used in connexion with the Book of Survey and Distribution.)

4. Book of Elizabethan Survey, or Rent Roll of Queen Elizabeth's reign in County Wexford, shewing the monastic and other forfeitures after O'Neil's rebellion. It also contains, in Appendix, the Crown Rental of James I., (1613) folio, 100 pages.

5. Book of Survey of the Towns of WEXFORD, FETHARD, and BANNOW. Demy 4to., 60 pages.— Contains a description of those towns, with exact dimensions of the houses, streets, walls, quays, &c., their values, proprietors, and to whom allotted. (Cromwellian). Indexed, with notes and appendices.

6. First Volume "Wexfordiana." Royal 8vo. 800 pages. A Collection of all Acts, Summonses, Attainders, Forfeitures, Grants, &c., made, issued and recorded in the Revenue and Equity Exchequer Order Books, relating to the undermentioned gentry and places in the County :--Duke of Albermarle, Allen, Annesley, Archer,

Aylmer, Baggot, Blundel, Bossher, Brian, Bruncker, Buller, Butler, Browne, Cavenagh, Codd, Carpenter, Cheevers, Colclough, Cholmondeley, Cole, Conway, Clifton, Cox, Cusack, Cutler. Devereux, de Samford, de la Hav, de Loundres, Dormer, de Hastings ; ENNISCORTHY : Esmonde, Fitz-Henry, Flood, Furlong; FERNS: French, Gough, Hervey, Hay; HOOKE: Hore, Ireton, Itchingham, Ivory, Keating, Kenny, Kildare (Earl of); LEIGHLIN: Leigh, Lambert, le Brun, le Hunte, Loftus, Mainwering, Mountgarret. Masterson. McMorish, McKeigho. McMurtagh, Meiler, Neville, Norton, Noell; O'MORROWES' COUNTRY : O'Brian, ; OLD Ross : Parsons, Phipps, Piers, Peppard, Petty, Plunkett, Prendergast, Ram, Redmond, Roche, Rochford ; Ross: Sayntloo, Spaniagh, (Donnell of the Kavanaghs), Stafford, Southwell, Shrewsbury and Talbot (Earl of), Stoddard, Stopford, Strange, Springham, Synnott, Sutton, Talbot ; TINTERN : Tottenham, Tallent, Travers, Wallop, Wadding, Walshe ; WEXFORD : Wheeler, Whitty, Winckworth, Wingfield, White, Wogan, Wolseley, York (Duke of). Irish Statutes, Collections from the Memoranda and Patent Rolls ; Decrees of Innocents; Journal of Acts of the Council; Collections from the O'Donovan Ordnance MS. (Royal Academy); Appointments, Dignities, and Offices; List of Ancient Proprietors ordered to transplant by Cromwell, with number of their attendants, acres, flocks, &c.; List of Adventurers for Land and Sea Service satisfied in County Wexford; Pay and Equipment of the Wexford Militia, with facsimile signatures of the Officers, receipts, &c., &c., in 1660, with Tracings of Speeds and Petty Ancient Maps,

¹TITLE-PAGE OF CATALOGUE: "List of Manuscripts, original and copies. Bound Manuscripts, Pedigrees and Papers, on Historical Subjects principally relating to the county of Wexford and its past and present landed gentry, compiled and collected from the State Papers, various Public Libraries Record Offices, and Private Collections in England and Ireland, by the late Herbert F. Hore, Esq., and his son Philip, now at Pole-Hore, county Wexford." "Wexford : Printed at the 'Independent' Office." (No date).

Sketches of Hook Tower and Slade Castle, &c., &c. Indexed.

7. Second Volume "Wexfordiana." Extracts from the Calendar of the Memoranda Rolls of the Exchequer relating to the County Wexford. Written in the original abbreviated Latin, with translations and tracings of handwriting, from 6 Edward I. to 6 Edward III. Indexed. With Appendix and List of Officers appointed to positions of trust and responsibility in the County. Royal 8vo. 800 pages.

8. Third Volume "Wexfordiana." Continuation of the Calendar, from 5-6 Edward III., to 29-30 Edward III. Royal Svo. Fully Indexed. 800 pages.

9. Fourth Volume "Wexfordiana." Continuation of the Calendar from 29-30 Edward III., to 6 Richard II. Royal 8vo. Fully Indexed. 800 pages.

10. Fifth Volume "Wexfordiana." Continuation of the Calendar. From the 7th Richard II. (In preparation.)

11 to 27 (inclusive). Seventeen Volumes of Miscellaneous Collections for a History of the County. Crown Svo. 400 pages each. These volumes the collections of many years' patient and diligent inquiry and research in the Lambeth, Bodleian, Harleian and Imperial (Paris) Libraries, The British Museum, The Tower (now the Public Record Office, Fetter Lane), and the State Paper Office, England; Trinity College, The Record Office at the Four Courts, The Wills Office, and King's Inn Library. The Royal Academy, and the Ulster Office Collection at Dublin Castle, besides many other private collections, which were most liberally placed at the disposal of the late Mr. Hore, embrace genealogical and historical notices of nearly every person connected with the past and present history of the County. They also contain extracts from Wills, Deeds, Depositions, Inquisitions, &c., &c.

28 & 29. Two Books, of 200 pages Crown 8vo., of the late Mr. Dalton's MS. Collections for Wexford, from the library of the late Sir John Esmonde, of Ballynastra. (Copies.)

30. A Book of 100 pages, 12mo. Key to Dalton's MSS. (From the same.)

31. A Book marked "Pedigrees of Anglo-Irish Families." 1st Volume, 500 pages, Royal 4to., contains the Pedigrees of the undermentioned families, viz., Aylmer, Bathe, Barnewell, Barry, Brien, Butler, Browne, Bealing, Barron, Blanchville, Bourke, Balfe, Cusack, Codde, Colclough, Chevers, Cruse, Coppinger, Dowdall, Devereux, Dormer, Delahide, Duffe, Esmonde, Finglas, Fitzgerald, Fitzhenry, Furlong, Fleming, French, Hay, Hollywood, Hussey, Hervey, Isham, Itchingham (de Ecchyngham), Kavenagh, Keating, Lutterell, Lacy, Lamport, Masterson, Meyler, Mandeville, Neville, Nugent, Power, Plunkett, Prendergast, Preston Peppard, Redmond, Roche, Rochfort, Rosceter, Russell, Sarsfield, Segrave, Stafford, Sutton, Synnott, Skurlock, St. John, Talbot, Tatton, Turnour, Taite, Verdon, White, Walsh, Whittey, Waddyng, and Woodlock. Indexed.

32. A Book marked "Pedigrees of Anglo-Irish Families." 2nd vol. 400 pages. Royal 4to. (Outside No. 22). Contains pedigrees of Archer, Barron, Barnell, Busher, Barrett, Bellew, Begge, Bret, Browne, Bonneville, Boleyn, Calfe, Comerford, Caunteton, Code, Cullen, Devereux, Donellan, Donavan, Denne, Delamere, Exeter, Esmonde, Eustace, FitzGerald, Fitz-Simon, Fitzhenry, Fitz-Eustace, Fitz-Michael, Grace, Goulding, Hore, Hynde, Harper, Laffan, Lyneham, Lowe, Lynet, Lenfaunt, Morres, Nangle, Neville, Piers, Roche, Redmond, Rooth, Stanley, Seix, Savage, Sutton, St. Leger, Stafford, Tyrrel, Turner, Tobyn, Talbot, Verdon, Walle, Wellesley, Whittev. (Indexed.)

33. A Volume marked "16 Vol. of Collections for a History of the County." Royal 4to. 350 pages. Contains Pedigrees of Allen, Barrington, Bolger, Bolton, Boyse, Clifford, Cornock, deRinzy, Doyne, Ivory, Kenny, Knox, Maher, Moore, Murphy, O'Toole, Phaire, Row, Richards of Rathaspeck; Saunders, Scott, Wallis, and Wilson. (Indexed.) 34. A Volume marked "1 Vol. of Collections for a History of the County." About 320 pages. Royal 4to., and written on both sides. "WEXFORD" printed on the back of this and preceding volume. Contains pedigrees of Cromwellian families and others settled in the County within the last 200 years. Is much mutilated, many pages missing.

35 and **36**. Two Red Books., 3rd and 4th vols. of Collections of Hore family. Royal 4to. 400 pages each. (Indexed.) Baptisms, Christenings, Marriages, Burials, Wills, &c.

(N.B.—1 and 2 vols. described as having been lent to Mr. Edward Hoare, of Cork, and having been lost.)

37. First Volume "PEDIGREES OF COUNTY WEXFORD FAMILIES." Royal 4to. 350 pages. Pedigrees of Browne, Butler, Chevers, Codde, Devereux, FitzHenry, Furlong, Hay, Hore, Keating, Meyler, Neville, Rauceter, Roche, Stafford, Sutton, Synnott Talbot, Whitty, White, and Waddyng; with several sketches of Coats of Arms, List of Sheriffs, and Collectors of Customs, &c., &c. (Indexed.)

38. Second Volume do., do. Royal 4to. 350 pages. Pedigrees of Lambert, Jacob, Drake, Grogan, Flood, Symes, Coote, &c. (Unfinished.)

39. Third Volume do., do. Royal 4to. 350 pages. Pedigrees of Wallop (Earl of Portsmouth), Ludlow, le Gros, Fitzgerald, Petty (Earl of Shelburne), Loftus (Marquis of Ely), Tracings of Courtstown Castle, Sketches, &c. (Unfinished.)

40. A Book marked "10 Vol. of Collections for a History of the County." Folio. About 500 pages. This important book contains an account of every ancient Castle or Seat of historical interest in the County, with sketches of castles and various antiquities, cuttings from the Dublin Penny Journal, and the compiler's contributions to the Wexford papers between 1830 and 1840 on those subjects. Anecdotes of families of Whitty, Devereux, Colclough, Hore, &c. List of hereditary Lords of Wexford, Senechals, and other officers, &c. (Indexed.) Since has been added to this book the celebrated "Description of the Barony of Forth," with Colonel Solomon Richards' letters, 1682. (Trin. Coll.)

41. A Volume marked "Index," which contains, after the Index, the Pedigrees of Hore of Pole-Hore; Shandon, Ballyshelane, Killsallaghan, and Harperstown; de Geynville, de Loundres, Gormanston, de Cadurcis, or Chaworth, &c., with many curious and interesting particulars of those families. Royal 4to. 350 pages.

42. A Volume of "Collections," marked "13 Vol." Royal 8vo. 250 pages. Pedigrees and Coats of Arms of Keatinge, Furlong, Synnott, and Kavanagh. (Indexed.)

43. A Volume of "Collections" marked "9 Vol." Crown 8vo. About 400 pages. Contains copies of papers relating to general History of Ireland, the Hore and Hoare family, &c. Laws of descent and dignities, &c. Some particulars also of the families of Prendergast, de Vere, Gifford, le Poer, together with some old sonnets, sketches of arms, &c.

44. A Square Book (letter size), about 350 pages, written on both sides. Contains a miscellaneous assortment of pedigrees. Extracts from Inquisitions and MSS. in British Museum. Coats of Arms, &c., &c., (Indexed).

45. A Volume marked "No. 4." 400 pages, folio. Contains extracts from Inquisitions. Pedigrees of the Lords of Wexford, with some fine Coats of Arms. Copies of Correspondence 1650–6. Sonnets, &c., &c., somewhat mutilated. (Indexed.)

46. An unmarked Volume, nearly blank, 200 pages, folio. Contains a portion of the pedigree of Hore of Pole-Hore, Wexford, and Kilsallaghan, co. Dublin.

47. A Volume marked "2 Volume of Wexford Collections," 300 pages, Royal 4to. Contains extracts from Mr. Lynch's Repertory to the Inquisitions post mortem, with pedigree notices. (Indexed).

48. A Volume marked " 3 Volume," 300 pages, Royal 4to. Continuation of the above Repertory, marked "WEXFORD" on the back. Somewhat mutilated. (Indexed).

49. An unmarked Volume, 300 pages, Royal **4to.** Contains some genealogical information relating to the Hore family.

50. A Volume marked "BARGY," Imperial folio, 500 pages. Contains statistical and Historical Notices, alphabetically arranged, of every place of interest in that Barony.

51. Ditto. "FORTH." Ditto.

52. Ditto. "BANTRY." Ditto.

53. Ditto. "Ballagheene & Wexford town." Ditto.

54. Ditto. "SCARAWALSH & GOREY." Ditto.

55. Ditto. "SHELMALIER." Ditto.

56. Ditto. "SHELBURNE." Ditto.

57. A Volume marked "30," folio, 400 pages. Contains a complete Index to the abovementioned seven Barony Books.

58. A Book marked "CROMWELLIAN PETITIONS, WEXFORD." Demy 4to, 200 pages. Contains petitions from the landed gentry and merchants of Wexford to the Lord Protector and Council during the Commonwealth (Indexed).

59. A Book marked "MISCELLANEOUS PETITIONS, WEXFORD." Royal 4to, 200 pages.

Contains various petitions from the above, mostly during and after the Restoration. Many petitions undated (Indexed).

60. A Book called "REFERENCES TO PETITIONS, WEXFORD." Compiled from the Collections in the Ulster Office, Dublin, the originals having been destroyed in the fire in 1711 (In course of preparation).

61. A Book marked "DEPOSITIONS," folio, 200 pages. Depositions made during the late rebellions in Ireland, relating to the Co. Wexford. From the Collection in Trinity College.

62. A Book called "PHILADELPHIA MSS. ROYAL LETTERS, JAMES 1." Copies of letters relating to the plantation in Wexford, &c., in the reign of the above King, with many facsimiles of original signatures. 223 pages, folio. (Indexed).

63. A Book called "Collections from the MSS. IN MARSH'S LIBRARY." (Unfinished).

64, 65, 66 and 67.* Four large folio Volumes marked "IRELAND," containing Biographical and Genealogical notices of distinguished Irishmen, with many anecdotes, verses, and curiosities collected from various sources. Each Volume contains about 500 pages, and is indexed.

UNBOUND MANUSCRIPTS

THESE APPARENTLY RELATE TO THE GENERAL HISTORY OF IRELAND, AND ARE FASTENED UP IN SEPARATE BUNDLES.

1. Irish tenants (causes of poverty of) compared to those of England and Scotland.

2. Tanistry.

3. Land Tenure Question.

(About 1,500 pages each.)

4 Old Peerages.

5. Lake Fastnesses.

6. M'William Leigh papers.

7. Irish Septs.

8. Letters from Dr. Ferguson, Dr. J. O'Donovan, Mr. Prendergast, Mr. Graves, and others respecting the Public Record Office and other matters, marked "Correspondence."

9. Wars of the Roses. I.

10. Wars of the Roses, II. & III.

11. Kilkenny, Catherlough, Raleigh, Stukeley, Carew, Wellesley.

12. Tyrone. The alleged massacre.

13. Sir P. O'Neill.

14. Duke of Ormonde, 1641 to 1688. 2000 pages.

15. Talbot, Duke of Tyrconnel.

16. Wexford townlands. Correspondence. 800 pages.

* As to volumes 68 74 see introductory note to this catalogue; likewise as to bound and unbound MSS, missing.

17. Irish celebrities, Countess of Desmond, Fair Geraldine, Sir Turlough and Lady Agnes O'Neill, Dame Alice Kytelar, The Bruces in Ireland, Grainue O'Mailley, The O'Connors and Cowleys, Wellesleys, Sir H. Wallop's letters, Stukeley, Edmund Spenser, Drawings and letters from eminent men.

18. Lady M. O'Donell, Count Hanlan, Wood Kerne, Castle Thieves, Woods and Fastnesses.

19. Drawings, Maps and Views. About 800 pages.

20. Earl of Tyrone. 800 pages.

21. More about Earl of Tyrone and O'Neill's rebellion. *800 pages.

22. Maps, Views and Sketches of Old Paris. No. 800.

23. The Ossianic Age.

24. The Muster Roll of Ulster.

25. Fairy Women.

26. Kildare Rental Book, Plate and Jewels, (account of).

27. Causes of the Insurrection.

28. The Penal Laws.

29. Lady Strabane.

30. The Old Bards of Leinster. 1000 pages.

31. British Origins.

32. Miscellaneous. The Earls of Clancarty and Tyrone. 800 pages.

33. Scandinavian Scots and Ossians. 1000 pages.

34. Correspondence Irish State Paper Office, 1581, to Rebellion. 500 pages.

35. Sir Philip Sydney Memoirs.

36. Causes of Insurrection, 1641.

37. Carrigaline.

38. Pedigree of the Desmonds.

39. M'Cartie More's Rents and Exactions.

40. Desmond's Revolt.

41. After Kilkenny.

42. Irish Early History, Origins, Picts and Scots.

43. Feudal and Clan Systems.

44. New Ross and Tintern.

45. Kilkenny Statues, Fostering.

46. Depositions from Trinity College.

47. Ferry Carrig Tower, Wexford. The last five Numbers are marked "Kilkenny."

48. A Bundle of papers relating to the early history of Civilization in Ireland. Inferiority of arms, &c. and Invasion of 1169. Marked "Sydney" and "Invasion of 1169."

49. Spenser, from State Paper Office.

50. The Slaughter of the Birmingham family.

51. The Kavanaghs, O'Byrnes and O'Tooles, and their depredations. The Graces. Records of the O'Brien's of the Duffry. Marked "Kavanaghs, O'Byrnes and O'Tooles."

52. Superstitions, War Cries and Gaelic Domestics.

53. Desmond Papers. Marked "Desmond."

54. The Plantation of Ulster. Marked "Ulster."

55. Walpoleana. Marked "W."

56. Kildare Rental Book. Dress of the Irish. Marked "K.R.B."

57. The Lord of the Loughs. Marked "Claneboy."

58. Irish Zoology, Hunting, Mines, Manufactures, Insurrection of 1641, with maps; Sir E. Butler, Architecture, Life in Old Ireland. About 300 pages.

59. The Britons, Irish Nobility, Period from the Statutes of Kilkenny to the Reformation. Marked "Brehon Law and Irish Peerage."

60. Papers relating to Duke of Tyrconnel.


61. Genealogical Papers of Talbot of Malahide.


62. Ancient Irish Bards. About 400 pages.

63. Ancient Irish Church, Matrimony, Perkin Warbeck, Shane Shamrock.

64. Roll of Original Signatures of the Gentry and Merchants in the County of Wexford, who voted for and against the Union of England and Ireland,







PRINTED BY THE WOOD PRINTING WORKS, LTD., WOLFE TONE STREET, DUBLIN

-

5

(5079).S3304.1735/772.4.4.250.9/52.Est.571

.

-







